Te Aroha

Tree Evaluation Score Sheet

Existing Tree Number: 271

Name of Tree: Tilia × europaea (Lime)
Property Address: 102 Stanley Ave, Te Aroha

Legal Description: Lot 1 DP 5177

Assessment: 8558 Parcel: 21142

Condition Evaluation

Points	3	9	15	21	27	Score
Form	Poor	Moderate	Good	Very good	Specimen	9
Occurrence	Predominant	Common	Infrequent	Rare	Very Rare	15
Vigour/Vitality	Poor	Some	Good	Very good	Excellent	15
Function	Minor	Useful	Important	Significant	Major	9
Age (years)	10+	20+	40+	80+	100+	21
					Subtotal:	69

Amenity Evaluation

Points	3	9	15	21	27	Score
Stature (m)	3 to 8	9 to 14	15 to 20	21 to 26	27+	21
Visibility (km)	0.5	1	2	4	8	3
Proximity	Forest	Parkland	Group 10+	Group3+	Solitary	21
Role	Minor	Moderate	Important	Significant	Major	15
Climate	Minor	Moderate	Important	Significant	Major	9
					Subtotal:	69

Notability Evaluation

Points	3	9	15	21	27	Score
Feature	Local	District	Regional	National	International	0
Form	Local	District	Regional	National	International	0
Age 100+	Local	District	Regional	National	International	0
Association	Local	District	Regional	National	International	0
Commemoration	Local	District	Regional	National	International	0
Remnant	Local	District	Regional	National	International	0
Relict	Local	District	Regional	National	International	0
Source	Local	District	Regional	National	International	0
Rarity	Local	District	Regional	National	International	0
Endangered	Local	District	Regional	National	International	0
					Subtotal:	0

Total Points 138

Notability Comments: Note: Only trees with particular values are awarded points under the

notability evaluation criteria.

General Comments
Height (in metres): 24
Canopy Spread (in metres): 16

GBH (Girth at Breast Height in metres): 4.62 @ 1 metre



Tree Evaluation Score Sheet

Existing Tree Number: 272

Name of Tree: Juglans regia (Waltnut)
Property Address: 102 Stanley Ave, Te Aroha

Legal Description: Lot 1 DP 5177

Assessment: 8558 Parcel: 21142

Condition Evaluation

Points	3	9	15	21	27	Score
Form	Poor	Moderate	Good	Very good	Specimen	15
Occurrence	Predominant	Common	Infrequent	Rare	Very Rare	15
Vigour/Vitality	Poor	Some	Good	Very good	Excellent	21
Function	Minor	Useful	Important	Significant	Major	9
Age (years)	10+	20+	40+	80+	100+	21
			-		Subtotal:	81

Amenity Evaluation

Points	3	9	15	21	27	Score
Stature (m)	3 to 8	9 to 14	15 to 20	21 to 26	27+	21
Visibility (km)	0.5	1	2	4	8	3
Proximity	Forest	Parkland	Group 10+	Group3+	Solitary	21
Role	Minor	Moderate	Important	Significant	Major	15
Climate	Minor	Moderate	Important	Significant	Major	9
		•		•	Subtotal:	69

Notability Evaluation

Points	3	9	15	21	27	Score
Feature	Local	District	Regional	National	International	0
Form	Local	District	Regional	National	International	0
Age 100+	Local	District	Regional	National	International	0
Association	Local	District	Regional	National	International	0
Commemoration	Local	District	Regional	National	International	0
Remnant	Local	District	Regional	National	International	0
Relict	Local	District	Regional	National	International	0
Source	Local	District	Regional	National	International	0
Rarity	Local	District	Regional	National	International	0
Endangered	Local	District	Regional	National	International	0
					Subtotal:	0

Total Points 150

Notability Comments: Note: Only trees with particular values are awarded points under the

notability evaluation criteria.

General Comments • Height (in metres): 16

Canopy Spread (in metres):

• GBH (Girth at Breast Height in metres): 4.33



Tree Evaluation Score Sheet

Existing Tree Number: 207

Name of Tree: Phoenix canariensis (Phhoenix Palms)

Property Address: 102 Stanley Road South, RD 1, Te Aroha 3391

Legal Description: Lot 7 DPS 86335

Assessment: 33454 Parcel: 32891

Condition Evaluation

Points	3	9	15	21	27	Score
Form	Poor	Moderate	Good	Very good	Specimen	21
Occurrence	Predominant	Common	Infrequent	Rare	Very Rare	9
Vigour/Vitality	Poor	Some	Good	Very good	Excellent	15
Function	Minor	Useful	Important	Significant	Major	9
Age (years)	10+	20+	40+	80+	100+	15
					Subtotal:	69

Amenity Evaluation

Points	3	9	15	21	27	Score
Stature (m)	3 to 8	9 to 14	15 to 20	21 to 26	27+	27
Visibility (km)	0.5	1	2	4	8	9
Proximity	Forest	Parkland	Group 10+	Group3+	Solitary	9
Role	Minor	Moderate	Important	Significant	Major	21
Climate	Minor	Moderate	Important	Significant	Major	3
					Subtotal:	69

Notability Evaluation

Points	3	9	15	21	27	Score
Feature	Local	District	Regional	National	International	0
Form	Local	District	Regional	National	International	0
Age 100+	Local	District	Regional	National	International	0
Association	Local	District	Regional	National	International	0
Commemoration	Local	District	Regional	National	International	0
Remnant	Local	District	Regional	National	International	0
Relict	Local	District	Regional	National	International	0
Source	Local	District	Regional	National	International	0
Rarity	Local	District	Regional	National	International	0
Endangered	Local	District	Regional	National	International	0
					Subtotal:	0

Total Points 138

Notability Comments: Note: Only trees with particular values are awarded points under the

notability evaluation criteria.

General Comments • Height (in metres): 11.9

• Canopy Spread (in metres): 8

GBH (Girth at Breast Height in metres): 2.12



Tree Evaluation Score Sheet

Existing Tree Number: 53

Name of Tree: Dacrydium cupressinum (Rimu)

Property Address: 108 Wairongomai Loop Road, RD 1, Te Aroha 3391

PSc: 1 Blk: XII SD: AROHA Legal Description:

Assessment: 7243 Parcel: 19827

Condition Evaluation

Points	3	9	15	21	27	Score
Form	Poor	Moderate	Good	Very good	Specimen	15
Occurrence	Predominant	Common	Infrequent	Rare	Very Rare	9
Vigour/Vitality	Poor	Some	Good	Very good	Excellent	15
Function	Minor	Useful	Important	Significant	Major	9
Age (years)	10+	20+	40+	80+	100+	15
			•	-	Subtotal:	63

Amenity Evaluation

Points	3	9	15	21	27	Score
Stature (m)	3 to 8	9 to 14	15 to 20	21 to 26	27+	15
Visibility (km)	0.5	1	2	4	8	3
Proximity	Forest	Parkland	Group 10+	Group3+	Solitary	21
Role	Minor	Moderate	Important	Significant	Major	15
Climate	Minor	Moderate	Important	Significant	Major	9
		•		•	Subtotal:	63

Notability Evaluation

Points	3	9	15	21	27	Score
Feature	Local	District	Regional	National	International	0
Form	Local	District	Regional	National	International	0
Age 100+	Local	District	Regional	National	International	0
Association	Local	District	Regional	National	International	0
Commemoration	Local	District	Regional	National	International	0
Remnant	Local	District	Regional	National	International	0
Relict	Local	District	Regional	National	International	0
Source	Local	District	Regional	National	International	0
Rarity	Local	District	Regional	National	International	0
Endangered	Local	District	Regional	National	International	0
					Subtotal:	0


Total Points 126

Note: Only trees with particular values are awarded points under the **Notability Comments:**

notability evaluation criteria.

General Comments Height (in metres): 13 Canopy Spread (in metres): 7

GBH (Girth at Breast Height in metres): 2.32 @ 1m



Tree Evaluation Score Sheet

Existing Tree Number: 265

Name of Tree: Cupressus sempervirens (Italian Cypress)
Property Address: 11 First Avenue South, RD 3, Te Aroha 3393

Legal Description: Lot 101-104 DP 60

Assessment: 39090 Parcel: 29061

Condition Evaluation

Points	3	9	15	21	27	Score
Form	Poor	Moderate	Good	Very good	Specimen	21
Occurrence	Predominant	Common	Infrequent	Rare	Very Rare	15
Vigour/Vitality	Poor	Some	Good	Very good	Excellent	21
Function	Minor	Useful	Important	Significant	Major	9
Age (years)	10+	20+	40+	80+	100+	15
					Subtotal:	81

Amenity Evaluation

Points	3	9	15	21	27	Score
Stature (m)	3 to 8	9 to 14	15 to 20	21 to 26	27+	21
Visibility (km)	0.5	1	2	4	8	3
Proximity	Forest	Parkland	Group 10+	Group3+	Solitary	21
Role	Minor	Moderate	Important	Significant	Major	15
Climate	Minor	Moderate	Important	Significant	Major	3
					Subtotal:	63

Notability Evaluation

Points	3	9	15	21	27	Score
Feature	Local	District	Regional	National	International	0
Form	Local	District	Regional	National	International	3
Age 100+	Local	District	Regional	National	International	0
Association	Local	District	Regional	National	International	0
Commemoration	Local	District	Regional	National	International	0
Remnant	Local	District	Regional	National	International	0
Relict	Local	District	Regional	National	International	0
Source	Local	District	Regional	National	International	0
Rarity	Local	District	Regional	National	International	0
Endangered	Local	District	Regional	National	International	0
					Subtotal:	3

Total Points 147

Notability Comments: Note: Only trees with particular values are awarded points under the

notability evaluation criteria.

General Comments • Height (in metres): 23.8

Canopy Spread (in metres):

• GBH (Girth at Breast Height in metres): 1.92



Tree Evaluation Score Sheet

Existing Tree Number: 269

Name of Tree: Quercus robur (English Oak)
Property Address: 12A Hikutaia Street, Te Aroha

Legal Description: Lot 1 DP 344456

Assessment: 32503 Parcel: 35926

Condition Evaluation

Points	3	9	15	21	27	Score
Form	Poor	Moderate	Good	Very good	Specimen	21
Occurrence	Predominant	Common	Infrequent	Rare	Very Rare	9
Vigour/Vitality	Poor	Some	Good	Very good	Excellent	15
Function	Minor	Useful	Important	Significant	Major	9
Age (years)	10+	20+	40+	80+	100+	21
					Subtotal:	75

Amenity Evaluation

Points	3	9	15	21	27	Score
Stature (m)	3 to 8	9 to 14	15 to 20	21 to 26	27+	21
Visibility (km)	0.5	1	2	4	8	3
Proximity	Forest	Parkland	Group 10+	Group3+	Solitary	21
Role	Minor	Moderate	Important	Significant	Major	21
Climate	Minor	Moderate	Important	Significant	Major	9
	•	•	•	•	Subtotal:	75

Notability Evaluation

Points	3	9	15	21	27	Score
Feature	Local	District	Regional	National	International	
Form	Local	District	Regional	National	International	3
Age 100+	Local	District	Regional	National	International	0
Association	Local	District	Regional	National	International	0
Commemoration	Local	District	Regional	National	International	0
Remnant	Local	District	Regional	National	International	0
Relict	Local	District	Regional	National	International	0
Source	Local	District	Regional	National	International	0
Rarity	Local	District	Regional	National	International	0
Endangered	Local	District	Regional	National	International	0
					Subtotal:	3

Total Points 153

Notability Comments: Note: Only trees with particular values are awarded points under the


notability evaluation criteria. An exceptional specimen.

General Comments

• Height (in metres): 17.29
• Canopy Spread (in metres): 22.65

GBH (Girth at Breast Height in metres): N/A Multi Stemmed

Picture Reference: 269a



Tree Evaluation Score Sheet

Existing Tree Number: 76

Name of Tree: Quercus robur (Oak)

Property Address: 148 Baker Road, RD 1, Te Aroha 3391

Legal Description: PSc 3 Blk VI SD WAIRERE

Assessment: 7071 Parcel: 30103

Condition Evaluation

Points	3	9	15	21	27	Score
Form	Poor	Moderate	Good	Very good	Specimen	9
Occurrence	Predominant	Common	Infrequent	Rare	Very Rare	9
Vigour/Vitality	Poor	Some	Good	Very good	Excellent	15
Function	Minor	Useful	Important	Significant	Major	9
Age (years)	10+	20+	40+	80+	100+	15
					Subtotal:	57

Amenity Evaluation

Points	3	9	15	21	27	Score
Stature (m)	3 to 8	9 to 14	15 to 20	21 to 26	27+	27
Visibility (km)	0.5	1	2	4	8	9
Proximity	Forest	Parkland	Group 10+	Group3+	Solitary	21
Role	Minor	Moderate	Important	Significant	Major	21
Climate	Minor	Moderate	Important	Significant	Major	9
	•				Subtotal:	87

Notability Evaluation

Points	3	9	15	21	27	Score
Feature	Local	District	Regional	National	International	0
Form	Local	District	Regional	National	International	0
Age 100+	Local	District	Regional	National	International	0
Association	Local	District	Regional	National	International	0
Commemoration	Local	District	Regional	National	International	0
Remnant	Local	District	Regional	National	International	0
Relict	Local	District	Regional	National	International	0
Source	Local	District	Regional	National	International	0
Rarity	Local	District	Regional	National	International	0
Endangered	Local	District	Regional	National	International	0
					Subtotal:	0

Total Points 144

Notability Comments: Note: Only trees with particular values are awarded points under the

notability evaluation criteria.

General Comments • Height (in metres): 22.1

Canopy Spread (in metres): 30GBH (Girth at Breast Height in metres): 4.36

Page 503





Tree Evaluation Score Sheet

Existing Tree Number: 267

Name of Tree: Metrosideros robusta (Northern Rata)

Property Address: 16 Rata Street, Te Aroha Legal Description: Sec 37 Blk: LIII Twn: Te Aroha

Assessment: 8304 Parcel: 20888

matamata piako district council

Condition Evaluation

Points	3	9	15	21	27	Score
Form	Poor	Moderate	Good	Very good	Specimen	15
Occurrence	Predominant	Common	Infrequent	Rare	Very Rare	15
Vigour/Vitality	Poor	Some	Good	Very good	Excellent	15
Function	Minor	Useful	Important	Significant	Major	9
Age (years)	10+	20+	40+	80+	100+	21
					Subtotal:	75

Amenity Evaluation

Points	3	9	15	21	27	Score
Stature (m)	3 to 8	9 to 14	15 to 20	21 to 26	27+	15
Visibility (km)	0.5	1	2	4	8	3
Proximity	Forest	Parkland	Group 10+	Group3+	Solitary	15
Role	Minor	Moderate	Important	Significant	Major	21
Climate	Minor	Moderate	Important	Significant	Major	9
					Subtotal:	63

Notability Evaluation

Points	3	9	15	21	27	Score
Feature	Local	District	Regional	National	International	9
Form	Local	District	Regional	National	International	0
Age 100+	Local	District	Regional	National	International	0
Association	Local	District	Regional	National	International	0
Commemoration	Local	District	Regional	National	International	0
Remnant	Local	District	Regional	National	International	0
Relict	Local	District	Regional	National	International	0
Source	Local	District	Regional	National	International	3
Rarity	Local	District	Regional	National	International	0
Endangered	Local	District	Regional	National	International	0
					Subtotal:	12

Total Points 150

Notability Comments: Note: Only trees with particular values are awarded points under the

notability evaluation criteria.

Uncommon in the urban area. Used as a seed source for regeneration

projects (discussion with resident).

General Comments • Height (in metres): 19.5

• Canopy Spread (in metres): 17.7

• GBH (Girth at Breast Height in metres): 4.12



Tree Evaluation Score Sheet

Existing Tree Number: 50

Name of Tree: Quercus robur (Oaks)

Property Address: 240 Strange Road, RD 2, Te Aroha 3392

Legal Description: Part Lot 1 DP 33429

Assessment: 42965 Parcel: 17121

matamata piako district council

SUPERSEDED

Condition Evaluation

Points	3	9	15	21	27	Score
Form	Poor	Moderate	Good	Very good	Specimen	15
Occurrence	Predominant	Common	Infrequent	Rare	Very Rare	9
Vigour/Vitality	Poor	Some	Good	Very good	Excellent	15
Function	Minor	Useful	Important	Significant	Major	15
Age (years)	10+	20+	40+	80+	100+	21
					Subtotal	75

Amenity Evaluation

Points	3	9	15	21	27	Score
Stature (m)	3 to 8	9 to 14	15 to 20	21 to 26	27+	27
Visibility (km)	0.5	1	2	4	8	9
Proximity	Forest	Parkland	Group 10+	Group3+	Solitary	15
Role	Minor	Moderate	Important	Significant	Major	21
Climate	Minor	Moderate	Important	Significant	Major	15
					Subtotal:	87

Notability Evaluation

Points	3	9	15	21	27	Score
Feature	Local	District	Regional	National	International	0
Form	Local	District	Regional	National	International	0
Age 100+	Local	District	Regional	National	International	0
Association	Local	District	Regional	National	International	0
Commemoration	Local	District	Regional	National	International	3
Remnant	Local	District	Regional	National	International	0
Relict	Local	District	Regional	National	International	0
Source	Local	District	Regional	National	International	0
Rarity	Local	District	Regional	National	International	0
Endangered	Local	District	Regional	National	International	0
					Subtotal:	3

Total Points 165

Notability Comments: Note: Only trees with particular values are awarded points under the

notability evaluation criteria.

This line of oaks was planted in memory of the Boer war. Trees planted

prior to the start of WW1.

General Comments • Height (in metres): 25.5

Canopy Spread (in metres): 32

• GBH (Girth at Breast Height in metres): 5.15

TELARC REGISTERED

Picture Reference: 50b



Tree Evaluation Score Sheet

Existing Tree Number: 50

Name of Tree: Quercus robur (Oaks)

Property Address: 240 Strange Road, RD 2, Te Aroha 3392

Legal Description: Part Lot 1 DP 33429

Assessment: 42965 Parcel: 17121

Condition Evaluation

Points	3	9	15	21	27	Score
Form	Poor	Moderate	Good	Very good	Specimen	15
Occurrence	Predominant	Common	Infrequent	Rare	Very Rare	9
Vigour/Vitality	Poor	Some	Good	Very good	Excellent	15
Function	Minor	Useful	Important	Significant	Major	15
Age (years)	10+	20+	40+	80+	100+	27
					Subtotal:	81

Amenity Evaluation

Points	3	9	15	21	27	Score
Stature (m)	3 to 8	9 to 14	15 to 20	21 to 26	27+	27
Visibility (km)	0.5	1	2	4	8	9
Proximity	Forest	Parkland	Group 10+	Group3+	Solitary	15
Role	Minor	Moderate	Important	Significant	Major	21
Climate	Minor	Moderate	Important	Significant	Major	15
					Subtotal:	87

Notability Evaluation

Points	3	9	15	21	27	Score
Feature	Local	District	Regional	National	International	0
Form	Local	District	Regional	National	International	0
Age 100+	Local	District	Regional	National	International	9
Association	Local	District	Regional	National	International	0
Commemoration	Local	District	Regional	National	International	3
Remnant	Local	District	Regional	National	International	0
Relict	Local	District	Regional	National	International	0
Source	Local	District	Regional	National	International	0
Rarity	Local	District	Regional	National	International	0
Endangered	Local	District	Regional	National	International	0
					Subtotal:	12

Total Points 180

Notability Comments: Note: Only trees with particular values are awarded points under the

notability evaluation criteria.

This line of oaks was planted in memory of the Boer war. Trees planted

prior to the start of WW1.

General Comments • Height (in metres): 25.5

Canopy Spread (in metres):

• GBH (Girth at Breast Height in metres): 5.15

ISO 9001

Page 509

Picture Reference: 50b



Tree Evaluation Score Sheet

Existing Tree Number: 50

Name of Tree: Liriodendron tulipifera (Tulip)

Property Address: 240 Strange Road, RD 2, Te Aroha 3392

Legal Description: Part Lot 1 DP 33429

Assessment: 42965 Parcel: 17121

Condition Evaluation

Points	3	9	15	21	27	Score
Form	Poor	Moderate	Good	Very good	Specimen	15
Occurrence	Predominant	Common	Infrequent	Rare	Very Rare	15
Vigour/Vitality	Poor	Some	Good	Very good	Excellent	15
Function	Minor	Useful	Important	Significant	Major	9
Age (years)	10+	20+	40+	80+	100+	21
					Subtotal:	75

Amenity Evaluation

Points	3	9	15	21	27	Score
Stature (m)	3 to 8	9 to 14	15 to 20	21 to 26	27+	27
Visibility (km)	0.5	1	2	4	8	9
Proximity	Forest	Parkland	Group 10+	Group3+	Solitary	21
Role	Minor	Moderate	Important	Significant	Major	21
Climate	Minor	Moderate	Important	Significant	Major	9
	•	•		•	Subtotal:	87

Notability Evaluation

Points	3	9	15	21	27	Score
Feature	Local	District	Regional	National	International	3
Form	Local	District	Regional	National	International	0
Age 100+	Local	District	Regional	National	International	0
Association	Local	District	Regional	National	International	0
Commemoration	Local	District	Regional	National	International	0
Remnant	Local	District	Regional	National	International	0
Relict	Local	District	Regional	National	International	0
Source	Local	District	Regional	National	International	0
Rarity	Local	District	Regional	National	International	0
Endangered	Local	District	Regional	National	International	0
					Subtotal:	3

Total Points 165


Notability Comments: Note: Only trees with particular values are awarded points under the

notability evaluation criteria.

General Comments • Height (in metres): 30.5

Canopy Spread (in metres): 28

• GBH (Girth at Breast Height in metres): 6.62



Tree Evaluation Score Sheet

Existing Tree Number: 49

Name of Tree: Podocarpus totara (Totara)

Property Address: 242A Rawhiti Road, RD 2, Te Aroha 3392

Legal Description: Lot 5 DP 7035

Assessment: 1447 Parcel: 14031

Condition Evaluation

Points	3	9	15	21	27	Score
Form	Poor	Moderate	Good	Very good	Specimen	15
Occurrence	Predominant	Common	Infrequent	Rare	Very Rare	9
Vigour/Vitality	Poor	Some	Good	Very good	Excellent	15
Function	Minor	Useful	Important	Significant	Major	9
Age (years)	10+	20+	40+	80+	100+	15
					Subtotal:	63

Amenity Evaluation

Points	3	9	15	21	27	Score
Stature (m)	3 to 8	9 to 14	15 to 20	21 to 26	27+	15
Visibility (km)	0.5	1	2	4	8	3
Proximity	Forest	Parkland	Group 10+	Group3+	Solitary	9
Role	Minor	Moderate	Important	Significant	Major	9
Climate	Minor	Moderate	Important	Significant	Major	3
	•	•	•	•	Subtotal:	39

Notability Evaluation

Points	3	9	15	21	27	Score
Feature	Local	District	Regional	National	International	0
Form	Local	District	Regional	National	International	0
Age 100+	Local	District	Regional	National	International	0
Association	Local	District	Regional	National	International	0
Commemoration	Local	District	Regional	National	International	0
Remnant	Local	District	Regional	National	International	0
Relict	Local	District	Regional	National	International	0
Source	Local	District	Regional	National	International	0
Rarity	Local	District	Regional	National	International	0
Endangered	Local	District	Regional	National	International	0
					Subtotal:	0

Total Points 102

Notability Comments: Note: Only trees with particular values are awarded points under the

notability evaluation criteria.

General Comments • Height (in metres): 17.34

• Canopy Spread (in metres): 8

• GBH (Girth at Breast Height in metres): 2.65



Tree Evaluation Score Sheet

Existing Tree Number: 49

Name of Tree: Cedrus deodara (Deodar Cedar)

Property Address: 242A Rawhiti Road, RD 2, Te Aroha 3392

Legal Description: Lot 5 DP 7035

Assessment: 1447 Parcel: 14031



IPERSEDE Condition Evaluation

Points 3 9 15 21 27 Score **Form** Poor Moderate Good Very good Specimen 15 Very Rare **Occurrence** Predominant Common Infrequent Rare 15 Vigour/Vitality Poor Some Good Very good Excellent 15 **Function** Useful Significant Major 9 Minor Important Age (years) 10+ 20+ 40+ +08 100+ 15 Subtotal: 69

Amenity Evaluation

Points	3	9	15	21	27	Score
Stature (m)	3 to 8	9 to 14	15 to 20	21 to 26	27+	21
Visibility (km)	0.5	1	2	4	8	3
Proximity	Forest	Parkland	Group 10+	Group3+	Solitary	9
Role	Minor	Moderate	Important	Significant	Major	9
Climate	Minor	Moderate	Important	Significant	Major	3
					Subtotal:	45

Notability Evaluation

Points	3	9	15	21	27	Score
Feature	Local	District	Regional	National	International	0
Form	Local	District	Regional	National	International	0
Age 100+	Local	District	Regional	National	International	0
Association	Local	District	Regional	National	International	0
Commemoration	Local	District	Regional	National	International	0
Remnant	Local	District	Regional	National	International	0
Relict	Local	District	Regional	National	International	0
Source	Local	District	Regional	National	International	0
Rarity	Local	District	Regional	National	International	0
Endangered	Local	District	Regional	National	International	0
					Subtotal:	0

Total Points 114


Notability Comments: Note: Only trees with particular values are awarded points under the

notability evaluation criteria.

General Comments Height (in metres): 22

> Canopy Spread (in metres): 20

GBH (Girth at Breast Height in metres): 2.4



Tree Evaluation Score Sheet

Existing Tree Number: 49

Name of Tree: Cedrus deodara (Deodar Cedar)

Property Address: 242A Rawhiti Road, RD 2, Te Aroha 3392

Legal Description: Lot 5 DP 7035

Assessment: 1447 Parcel: 14031

Condition Evaluation

Points	3	9	15	21	27	Score
Form	Poor	Moderate	Good	Very good	Specimen	15
Occurrence	Predominant	Common	Infrequent	Rare	Very Rare	15
Vigour/Vitality	Poor	Some	Good	Very good	Excellent	15
Function	Minor	Useful	Important	Significant	Major	9
Age (years)	10+	20+	40+	80+	100+	15
	_				Subtotal:	69

Amenity Evaluation

Points	3	9	15	21	27	Score
Stature (m)	3 to 8	9 to 14	15 to 20	21 to 26	27+	21
Visibility (km)	0.5	1	2	4	8	3
Proximity	Forest	Parkland	Group 10+	Group3+	Solitary	9
Role	Minor	Moderate	Important	Significant	Major	9
Climate	Minor	Moderate	Important	Significant	Major	3
	•	•	•	<u> </u>	Subtotal:	45

Notability Evaluation

Points	3	9	15	21	27	Score
Feature	Local	District	Regional	National	International	0
Form	Local	District	Regional	National	International	0
Age 100+	Local	District	Regional	National	International	0
Association	Local	District	Regional	National	International	0
Commemoration	Local	District	Regional	National	International	0
Remnant	Local	District	Regional	National	International	0
Relict	Local	District	Regional	National	International	0
Source	Local	District	Regional	National	International	0
Rarity	Local	District	Regional	National	International	0
Endangered	Local	District	Regional	National	International	0
					Subtotal:	0

Total Points 114

Notability Comments: Note: Only trees with particular values are awarded points under the

notability evaluation criteria.

General Comments • Height (in metres): 22

Canopy Spread (in metres): 20GBH (Girth at Breast Height in metres): 2.4

Tree Evaluation Score Sheet

Existing Tree Number: 59

Name of Tree: Quercus robur (Oaks)

Property Address: 27 Gordon Avenue, Te Aroha 3320

Legal Description: Lot 1 DPS 59588

Assessment: 12115 Parcel: 24699

Condition Evaluation

Points	3	9	15	21	27	Score
Form	Poor	Moderate	Good	Very good	Specimen	15
Occurrence	Predominant	Common	Infrequent	Rare	Very Rare	9
Vigour/Vitality	Poor	Some	Good	Very good	Excellent	15
Function	Minor	Useful	Important	Significant	Major	9
Age (years)	10+	20+	40+	80+	100+	15
					Subtotal:	63

Amenity Evaluation

Points	3	9	15	21	27	Score
Stature (m)	3 to 8	9 to 14	15 to 20	21 to 26	27+	21
Visibility (km)	0.5	1	2	4	8	3
Proximity	Forest	Parkland	Group 10+	Group3+	Solitary	15
Role	Minor	Moderate	Important	Significant	Major	15
Climate	Minor	Moderate	Important	Significant	Major	3
				•	Subtotal:	57

Notability Evaluation

Points	3	9	15	21	27	Score
Feature	Local	District	Regional	National	International	0
Form	Local	District	Regional	National	International	0
Age 100+	Local	District	Regional	National	International	0
Association	Local	District	Regional	National	International	0
Commemoration	Local	District	Regional	National	International	0
Remnant	Local	District	Regional	National	International	0
Relict	Local	District	Regional	National	International	0
Source	Local	District	Regional	National	International	0
Rarity	Local	District	Regional	National	International	0
Endangered	Local	District	Regional	National	International	0
					Subtotal:	0

Total Points 120

Notability Comments: Note: Only trees with particular values are awarded points under the

notability evaluation criteria.

General Comments • Height (in metres): 16

Canopy Spread (in metres): 22GBH (Girth at Breast Height in metres):





Tree Evaluation Score Sheet

Existing Tree Number: 160

Name of Tree: Sequoiadendron gigantium (Giant

Redwood)

Property Address: 35 Burgess Street, Te Aroha

Legal Description: Lot 1 DPS 61248

Assessment: 7384 Parcel: 19968

Condition Evaluation

Points	3	9	15	21	27	Score
Form	Poor	Moderate	Good	Very good	Specimen	15
Occurrence	Predominant	Common	Infrequent	Rare	Very Rare	15
Vigour/Vitality	Poor	Some	Good	Very good	Excellent	15
Function	Minor	Useful	Important	Significant	Major	9
Age (years)	10+	20+	40+	80+	100+	15
	-	-	-	-	Subtotal:	69

Amenity Evaluation

Points	3	9	15	21	27	Score
Stature (m)	3 to 8	9 to 14	15 to 20	21 to 26	27+	27
Visibility (km)	0.5	1	2	4	8	9
Proximity	Forest	Parkland	Group 10+	Group3+	Solitary	21
Role	Minor	Moderate	Important	Significant	Major	21
Climate	Minor	Moderate	Important	Significant	Major	3
				•	Subtotal:	81

Notability Evaluation

Points	3	9	15	21	27	Score
Feature	Local	District	Regional	National	International	3
Form	Local	District	Regional	National	International	0
Age 100+	Local	District	Regional	National	International	0
Association	Local	District	Regional	National	International	0
Commemoration	Local	District	Regional	National	International	0
Remnant	Local	District	Regional	National	International	0
Relict	Local	District	Regional	National	International	0
Source	Local	District	Regional	National	International	0
Rarity	Local	District	Regional	National	International	0
Endangered	Local	District	Regional	National	International	0
	•	•	•	•	Subtotal:	3

Total Points 153

Notability Comments: Note: Only trees with particular values are awarded points under the

notability evaluation criteria. Largest specimen in Te Aroha.

General Comments • Height (in metres): 27.7

Canopy Spread (in metres): 11.1GBH (Girth at Breast Height in metres): 4.2





Picture Reference: 160a,



Tree Evaluation Score Sheet

Existing Tree Number: 45

Name of Tree: Magnolia grandiflora (Evergreen

Magnolia)

Property Address: 371 Eastport Road, RD 3, Te Aroha 3393

Legal Description: Lot 12A DP 4354

Assessment: 5350 Parcel: 17934

Condition Evaluation

Points	3	9	15	21	27	Score
Form	Poor	Moderate	Good	Very good	Specimen	15
Occurrence	Predominant	Common	Infrequent	Rare	Very Rare	9
Vigour/Vitality	Poor	Some	Good	Very good	Excellent	15
Function	Minor	Useful	Important	Significant	Major	9
Age (years)	10+	20+	40+	80+	100+	15
					Subtotal:	63

Amenity Evaluation

Points	3	9	15	21	27	Score
Stature (m)	3 to 8	9 to 14	15 to 20	21 to 26	27+	21
Visibility (km)	0.5	1	2	4	8	9
Proximity	Forest	Parkland	Group 10+	Group3+	Solitary	21
Role	Minor	Moderate	Important	Significant	Major	15
Climate	Minor	Moderate	Important	Significant	Major	9
	•				Subtotal:	75

Notability Evaluation

Points	3	9	15	21	27	Score
Feature	Local	District	Regional	National	International	0
Form	Local	District	Regional	National	International	0
Age 100+	Local	District	Regional	National	International	0
Association	Local	District	Regional	National	International	0
Commemoration	Local	District	Regional	National	International	0
Remnant	Local	District	Regional	National	International	0
Relict	Local	District	Regional	National	International	0
Source	Local	District	Regional	National	International	0
Rarity	Local	District	Regional	National	International	0
Endangered	Local	District	Regional	National	International	0
					Subtotal:	0

Total Points 138

Notability Comments: Note: Only trees with particular values are awarded points under the

notability evaluation criteria.

General Comments • Height (in metres): 13.21

Canopy Spread (in metres):

• GBH (Girth at Breast Height in metres): 4.36



Tree Evaluation Score Sheet

Existing Tree Number: 268

Name of Tree: Quercus robur (English Oak)
Property Address: 38 Ritchie Street, Te Aroha

Legal Description: Lot 3 DPS 64676

Assessment: 12387 Parcel: 24971

Condition Evaluation

Points	3	9	15	21	27	Score
Form	Poor	Moderate	Good	Very good	Specimen	9
Occurrence	Predominant	Common	Infrequent	Rare	Very Rare	9
Vigour/Vitality	Poor	Some	Good	Very good	Excellent	15
Function	Minor	Useful	Important	Significant	Major	9
Age (years)	10+	20+	40+	80+	100+	21
			-		Subtotal:	63

Amenity Evaluation

Points	3	9	15	21	27	Score
Stature (m)	3 to 8	9 to 14	15 to 20	21 to 26	27+	21
Visibility (km)	0.5	1	2	4	8	9
Proximity	Forest	Parkland	Group 10+	Group3+	Solitary	15
Role	Minor	Moderate	Important	Significant	Major	15
Climate	Minor	Moderate	Important	Significant	Major	3
			•	•	Subtotal:	63

Notability Evaluation

Points	3	9	15	21	27	Score
Feature	Local	District	Regional	National	International	0
Form	Local	District	Regional	National	International	0
Age 100+	Local	District	Regional	National	International	0
Association	Local	District	Regional	National	International	0
Commemoration	Local	District	Regional	National	International	0
Remnant	Local	District	Regional	National	International	0
Relict	Local	District	Regional	National	International	0
Source	Local	District	Regional	National	International	0
Rarity	Local	District	Regional	National	International	0
Endangered	Local	District	Regional	National	International	0
					Subtotal:	0

Total Points 126


Notability Comments: Note: Only trees with particular values are awarded points under the

notability evaluation criteria.

General Comments • Height (in metres): 24

Canopy Spread (in metres):

• GBH (Girth at Breast Height in metres): 5.28



Tree Evaluation Score Sheet

Existing Tree Number: 47

Name of Tree: Podocarpus totara (Totara)

Property Address: 393 Strange Road, RD 2, Te Aroha 3392

Legal Description: Lot 1 DPS 23374

Assessment: 4542 Parcel: 17126

Condition Evaluation

Points	3	9	15	21	27	Score
Form	Poor	Moderate	Good	Very good	Specimen	9
Occurrence	Predominant	Common	Infrequent	Rare	Very Rare	9
Vigour/Vitality	Poor	Some	Good	Very good	Excellent	15
Function	Minor	Useful	Important	Significant	Major	9
Age (years)	10+	20+	40+	80+	100+	21
					Subtotal:	63

Amenity Evaluation

Points	3	9	15	21	27	Score
Stature (m)	3 to 8	9 to 14	15 to 20	21 to 26	27+	15
Visibility (km)	0.5	1	2	4	8	3
Proximity	Forest	Parkland	Group 10+	Group3+	Solitary	15
Role	Minor	Moderate	Important	Significant	Major	9
Climate	Minor	Moderate	Important	Significant	Major	3
	•	•		•	Subtotal:	45

Notability Evaluation

Points	3	9	15	21	27	Score
Feature	Local	District	Regional	National	International	0
Form	Local	District	Regional	National	International	0
Age 100+	Local	District	Regional	National	International	0
Association	Local	District	Regional	National	International	3
Commemoration	Local	District	Regional	National	International	0
Remnant	Local	District	Regional	National	International	0
Relict	Local	District	Regional	National	International	0
Source	Local	District	Regional	National	International	0
Rarity	Local	District	Regional	National	International	0
Endangered	Local	District	Regional	National	International	0
					Subtotal:	3

Total Points 111

Notability Comments: Note: Only trees with particular values are awarded points under the

notability evaluation criteria.


Planted by the Strange Family in the 1920's.

General Comments • Height (in metres): 19.89

Canopy Spread (in metres): 12
GBH (Girth at Breast Height in metres): 3.69







Tree Evaluation Score Sheet

Existing Tree Number: 47

Name of Tree: Podocarpus totara (Totara)

Property Address: 393 Strange Road, RD 2, Te Aroha 3392

Legal Description: Lot 1 DPS 23374

Assessment: 4542 Parcel: 17126

Condition Evaluation

Points	3	9	15	21	27	Score
Form	Poor	Moderate	Good	Very good	Specimen	9
Occurrence	Predominant	Common	Infrequent	Rare	Very Rare	9
Vigour/Vitality	Poor	Some	Good	Very good	Excellent	15
Function	Minor	Useful	Important	Significant	Major	9
Age (years)	10+	20+	40+	80+	100+	21
					Subtotal:	63

Amenity Evaluation

Points	3	9	15	21	27	Score
Stature (m)	3 to 8	9 to 14	15 to 20	21 to 26	27+	15
Visibility (km)	0.5	1	2	4	8	3
Proximity	Forest	Parkland	Group 10+	Group3+	Solitary	15
Role	Minor	Moderate	Important	Significant	Major	9
Climate	Minor	Moderate	Important	Significant	Major	3
					Subtotal:	45

Notability Evaluation

Points	3	9	15	21	27	Score
Feature	Local	District	Regional	National	International	0
Form	Local	District	Regional	National	International	0
Age 100+	Local	District	Regional	National	International	0
Association	Local	District	Regional	National	International	3
Commemoration	Local	District	Regional	National	International	0
Remnant	Local	District	Regional	National	International	0
Relict	Local	District	Regional	National	International	0
Source	Local	District	Regional	National	International	0
Rarity	Local	District	Regional	National	International	0
Endangered	Local	District	Regional	National	International	0
	_		_	<u> </u>	Subtotal:	3

Total Points 111

Notability Comments: Note: Only trees with particular values are awarded points under the

notability evaluation criteria.


Planted by the Strange Family in the 1920's

General Comments Height (in metres): 20.4

Canopy Spread (in metres): 13 GBH (Girth at Breast Height in metres): 4.07



ISO 9001



Tree Evaluation Score Sheet

Existing Tree Number: 47

Name of Tree: Phoenix canariensis (Phoenix Palms) Property Address: 393 Strange Road, RD 2, Te Aroha 3392

Legal Description: Lot 1 DPS 23374

Assessment: 4542 17126 Parcel:

Condition Evaluation

Points	3	9	15	21	27	Score
Form	Poor	Moderate	Good	Very good	Specimen	21
Occurrence	Predominant	Common	Infrequent	Rare	Very Rare	9
Vigour/Vitality	Poor	Some	Good	Very good	Excellent	15
Function	Minor	Useful	Important	Significant	Major	9
Age (years)	10+	20+	40+	80+	100+	21
					Subtotal:	75

Amenity Evaluation

Points	3	9	15	21	27	Score
Stature (m)	3 to 8	9 to 14	15 to 20	21 to 26	27+	9
Visibility (km)	0.5	1	2	4	8	3
Proximity	Forest	Parkland	Group 10+	Group3+	Solitary	15
Role	Minor	Moderate	Important	Significant	Major	9
Climate	Minor	Moderate	Important	Significant	Major	3
					Subtotal:	39

Notability Evaluation

Points	3	9	15	21	27	Score
Feature	Local	District	Regional	National	International	0
Form	Local	District	Regional	National	International	0
Age 100+	Local	District	Regional	National	International	0
Association	Local	District	Regional	National	International	3
Commemoration	Local	District	Regional	National	International	0
Remnant	Local	District	Regional	National	International	0
Relict	Local	District	Regional	National	International	0
Source	Local	District	Regional	National	International	0
Rarity	Local	District	Regional	National	International	0
Endangered	Local	District	Regional	National	International	0
					Subtotal:	3

Total Points 117

Notability Comments: Note: Only trees with particular values are awarded points under the

notability evaluation criteria.

Planted by the Strange Family in the 1920's

General Comments Height (in metres): 14

Canopy Spread (in metres): 11 GBH (Girth at Breast Height in metres): 2.18





Tree Evaluation Score Sheet

Existing Tree Number: 47

Name of Tree: Phoenix canariensis (Phoenix Palms) Property Address:

Legal Description:

Assessment: 4542 17126 Parcel:



Condition Evaluation

Points	3	9	15	21	27	Score
Form	Poor	Moderate	Good	Very good	Specimen	21
Occurrence	Predominant	Common	Infrequent	Rare	Very Rare	9
Vigour/Vitality	Poor	Some	Good	Very good	Excellent	15
Function	Minor	Useful	Important	Significant	Major	9
Age (years)	10+	20+	40+	80+	100+	21
					Subtotal:	75

Amenity Evaluation

Points	3	9	15	21	27	Score
Stature (m)	3 to 8	9 to 14	15 to 20	21 to 26	27+	9
Visibility (km)	0.5	1	2	4	8	3
Proximity	Forest	Parkland	Group 10+	Group3+	Solitary	15
Role	Minor	Moderate	Important	Significant	Major	9
Climate	Minor	Moderate	Important	Significant	Major	3
			•		Subtotal:	39

Notability Evaluation

Points	3	9	15	21	27	Score
Feature	Local	District	Regional	National	International	0
Form	Local	District	Regional	National	International	0
Age 100+	Local	District	Regional	National	International	0
Association	Local	District	Regional	National	International	3
Commemoration	Local	District	Regional	National	International	0
Remnant	Local	District	Regional	National	International	0
Relict	Local	District	Regional	National	International	0
Source	Local	District	Regional	National	International	0
Rarity	Local	District	Regional	National	International	0
Endangered	Local	District	Regional	National	International	0
					Subtotal:	3

Total Points 117


Notability Comments: Note: Only trees with particular values are awarded points under the

notability evaluation criteria.

Planted by the Strange Family in the 1920's

General Comments Height (in metres): 14 Canopy Spread (in metres): 11

GBH (Girth at Breast Height in metres): 2.4



Tree Evaluation Score Sheet

Existing Tree Number: 47

Name of Tree: Podocarpus totara (Totara)

Property Address: 393 Strange Road, RD 2, Te Aroha 3392

Lot 1 DPS 23374 Legal Description:

Assessment: 4542 Parcel: 17126

Condition Evaluation

Points	3	9	15	21	27	Score
Form	Poor	Moderate	Good	Very good	Specimen	9
Occurrence	Predominant	Common	Infrequent	Rare	Very Rare	9
Vigour/Vitality	Poor	Some	Good	Very good	Excellent	15
Function	Minor	Useful	Important	Significant	Major	9
Age (years)	10+	20+	40+	80+	100+	21
					Subtotal:	63

Amenity Evaluation

Points	3	9	15	21	27	Score
Stature (m)	3 to 8	9 to 14	15 to 20	21 to 26	27+	21
Visibility (km)	0.5	1	2	4	8	3
Proximity	Forest	Parkland	Group 10+	Group3+	Solitary	15
Role	Minor	Moderate	Important	Significant	Major	9
Climate	Minor	Moderate	Important	Significant	Major	3
	-			•	Subtotal:	51

Notability Evaluation

Points	3	9	15	21	27	Score
Feature	Local	District	Regional	National	International	0
Form	Local	District	Regional	National	International	0
Age 100+	Local	District	Regional	National	International	0
Association	Local	District	Regional	National	International	3
Commemoration	Local	District	Regional	National	International	0
Remnant	Local	District	Regional	National	International	0
Relict	Local	District	Regional	National	International	0
Source	Local	District	Regional	National	International	0
Rarity	Local	District	Regional	National	International	0
Endangered	Local	District	Regional	National	International	0
					Subtotal:	3

Total Points 117

Notability Comments: Note: Only trees with particular values are awarded points under the

notability evaluation criteria.

Planted by the Strange Family in the 1920's

General Comments Height (in metres): 21.7

Canopy Spread (in metres): 11 GBH (Girth at Breast Height in metres): 3.3





Tree Evaluation Score Sheet

Existing Tree Number: 47

Name of Tree: Dacrydium cupressinum (Rimu)

Property Address: 393 Strange Road, RD 2, Te Aroha 3392

Legal Description: Lot 1 DPS 23374

Assessment: 4542 Parcel: 17126

Condition Evaluation

Points	3	9	15	21	27	Score
Form	Poor	Moderate	Good	Very good	Specimen	9
Occurrence	Predominant	Common	Infrequent	Rare	Very Rare	9
Vigour/Vitality	Poor	Some	Good	Very good	Excellent	15
Function	Minor	Useful	Important	Significant	Major	9
Age (years)	10+	20+	40+	80+	100+	21
					Subtotal:	63

Amenity Evaluation

Points	3	9	15	21	27	Score
Stature (m)	3 to 8	9 to 14	15 to 20	21 to 26	27+	21
Visibility (km)	0.5	1	2	4	8	3
Proximity	Forest	Parkland	Group 10+	Group3+	Solitary	15
Role	Minor	Moderate	Important	Significant	Major	9
Climate	Minor	Moderate	Important	Significant	Major	3
	-			•	Subtotal:	51

Notability Evaluation

Points	3	9	15	21	27	Score
Feature	Local	District	Regional	National	International	0
Form	Local	District	Regional	National	International	0
Age 100+	Local	District	Regional	National	International	0
Association	Local	District	Regional	National	International	3
Commemoration	Local	District	Regional	National	International	0
Remnant	Local	District	Regional	National	International	0
Relict	Local	District	Regional	National	International	0
Source	Local	District	Regional	National	International	0
Rarity	Local	District	Regional	National	International	0
Endangered	Local	District	Regional	National	International	0
					Subtotal:	3

Total Points 117

Notability Comments: Note: Only trees with particular values are awarded points under the

notability evaluation criteria.

Planted by the Strange Family in the 1920's

General Comments • Height (in metres): 22.1

Canopy Spread (in metres):

• GBH (Girth at Breast Height in metres): 3



Tree Evaluation Score Sheet

Existing Tree Number: 47

Name of Tree: Fagus sylvatica purpurea (Copper Beech)
Property Address: 393 Strange Road, RD 2, Te Aroha 3392

Legal Description: Lot 1 DPS 23374

Assessment: 4542 Parcel: 17126

mata piako district c

Condition Evaluation

Points	3	9	15	21	27	Score
Form	Poor	Moderate	Good	Very good	Specimen	15
Occurrence	Predominant	Common	Infrequent	Rare	Very Rare	9
Vigour/Vitality	Poor	Some	Good	Very good	Excellent	15
Function	Minor	Useful	Important	Significant	Major	9
Age (years)	10+	20+	40+	80+	100+	21
					Subtotal:	69

Amenity Evaluation

Points	3	9	15	21	27	Score
Stature (m)	3 to 8	9 to 14	15 to 20	21 to 26	27+	21
Visibility (km)	0.5	1	2	4	8	3
Proximity	Forest	Parkland	Group 10+	Group3+	Solitary	15
Role	Minor	Moderate	Important	Significant	Major	9
Climate	Minor	Moderate	Important	Significant	Major	3
					Subtotal:	51

Notability Evaluation

Points	3	9	15	21	27	Score
Feature	Local	District	Regional	National	International	0
Form	Local	District	Regional	National	International	0
Age 100+	Local	District	Regional	National	International	0
Association	Local	District	Regional	National	International	3
Commemoration	Local	District	Regional	National	International	0
Remnant	Local	District	Regional	National	International	0
Relict	Local	District	Regional	National	International	0
Source	Local	District	Regional	National	International	0
Rarity	Local	District	Regional	National	International	0
Endangered	Local	District	Regional	National	International	0
					Subtotal:	3

Total Points 123

Notability Comments: Note: Only trees with particular values are awarded points under the

notability evaluation criteria.


Planted by the Strange Family in the 1920's

General Comments • Height (in metres): 27.57

Canopy Spread (in metres): 18GBH (Girth at Breast Height in metres): 2.8



ISO 9001



Tree Evaluation Score Sheet

Existing Tree Number: 47

Name of Tree: Quercus robur (English Oaks)

Property Address: 393 Strange Road, RD 2, Te Aroha 3392

Legal Description: Lot 1 DPS 23374

Assessment: 4542 Parcel: 17126

Condition Evaluation

Points	3	9	15	21	27	Score
Form	Poor	Moderate	Good	Very good	Specimen	15
Occurrence	Predominant	Common	Infrequent	Rare	Very Rare	9
Vigour/Vitality	Poor	Some	Good	Very good	Excellent	15
Function	Minor	Useful	Important	Significant	Major	9
Age (years)	10+	20+	40+	80+	100+	21
					Subtotal:	69

Amenity Evaluation

Points	3	9	15	21	27	Score
Stature (m)	3 to 8	9 to 14	15 to 20	21 to 26	27+	21
Visibility (km)	0.5	1	2	4	8	3
Proximity	Forest	Parkland	Group 10+	Group3+	Solitary	15
Role	Minor	Moderate	Important	Significant	Major	9
Climate	Minor	Moderate	Important	Significant	Major	3
					Subtotal:	51

Notability Evaluation

Points	3	9	15	21	27	Score
Feature	Local	District	Regional	National	International	0
Form	Local	District	Regional	National	International	0
Age 100+	Local	District	Regional	National	International	0
Association	Local	District	Regional	National	International	3
Commemoration	Local	District	Regional	National	International	0
Remnant	Local	District	Regional	National	International	0
Relict	Local	District	Regional	National	International	0
Source	Local	District	Regional	National	International	0
Rarity	Local	District	Regional	National	International	0
Endangered	Local	District	Regional	National	International	0
					Subtotal:	3

Total Points 123

Notability Comments: Note: Only trees with particular values are awarded points under the

notability evaluation criteria.

Planted by the Strange Family in the 1920's

General Comments • Height (in metres): 24.6

Canopy Spread (in metres): 26GBH (Girth at Breast Height in metres): 3.78

Page 541



Tree Evaluation Score Sheet

Existing Tree Number: 47

Name of Tree: Ginkgo biloba (Ginko)

393 Strange Road, RD 2, Te Aroha 3392 Property Address:

Lot 1 DPS 23374 Legal Description:

Assessment: 4542 Parcel: 17126

Condition Evaluation

Points	3	9	15	21	27	Score
Form	Poor	Moderate	Good	Very good	Specimen	9
Occurrence	Predominant	Common	Infrequent	Rare	Very Rare	15
Vigour/Vitality	Poor	Some	Good	Very good	Excellent	15
Function	Minor	Useful	Important	Significant	Major	9
Age (years)	10+	20+	40+	80+	100+	21
					Subtotal:	69

Amenity Evaluation

Points	3	9	15	21	27	Score
Stature (m)	3 to 8	9 to 14	15 to 20	21 to 26	27+	21
Visibility (km)	0.5	1	2	4	8	3
Proximity	Forest	Parkland	Group 10+	Group3+	Solitary	15
Role	Minor	Moderate	Important	Significant	Major	9
Climate	Minor	Moderate	Important	Significant	Major	3
					Subtotal:	51

Notability Evaluation

Points	3	9	15	21	27	Score
Feature	Local	District	Regional	National	International	0
Form	Local	District	Regional	National	International	0
Age 100+	Local	District	Regional	National	International	0
Association	Local	District	Regional	National	International	3
Commemoration	Local	District	Regional	National	International	0
Remnant	Local	District	Regional	National	International	0
Relict	Local	District	Regional	National	International	0
Source	Local	District	Regional	National	International	0
Rarity	Local	District	Regional	National	International	0
Endangered	Local	District	Regional	National	International	0
					Subtotal:	3

Total Points 123

Notability Comments: Note: Only trees with particular values are awarded points under the


notability evaluation criteria.

Planted by the Strange Family in the 1920's

General Comments Height (in metres): 22.3

Canopy Spread (in metres): 24 GBH (Girth at Breast Height in metres): 4.1





Tree Evaluation Score Sheet

Existing Tree Number: 47

Name of Tree: Ilex aquifolium (Holly)

Property Address: 393 Strange Road, RD 2, Te Aroha 3392

Legal Description: Lot 1 DPS 23374

Assessment: 4542 Parcel: 17126

Condition Evaluation

Points	3	9	15	21	27	Score
Form	Poor	Moderate	Good	Very good	Specimen	9
Occurrence	Predominant	Common	Infrequent	Rare	Very Rare	15
Vigour/Vitality	Poor	Some	Good	Very good	Excellent	15
Function	Minor	Useful	Important	Significant	Major	9
Age (years)	10+	20+	40+	80+	100+	21
	•	-	-	•	Subtotal:	69

Amenity Evaluation

Points	3	9	15	21	27	Score
Stature (m)	3 to 8	9 to 14	15 to 20	21 to 26	27+	9
Visibility (km)	0.5	1	2	4	8	3
Proximity	Forest	Parkland	Group 10+	Group3+	Solitary	15
Role	Minor	Moderate	Important	Significant	Major	15
Climate	Minor	Moderate	Important	Significant	Major	9
	•	•	•	•	Subtotal:	5 1

Notability Evaluation

Points	3	9	15	21	27	Score
Feature	Local	District	Regional	National	International	0
Form	Local	District	Regional	National	International	0
Age 100+	Local	District	Regional	National	International	0
Association	Local	District	Regional	National	International	3
Commemoration	Local	District	Regional	National	International	0
Remnant	Local	District	Regional	National	International	0
Relict	Local	District	Regional	National	International	0
Source	Local	District	Regional	National	International	0
Rarity	Local	District	Regional	National	International	0
Endangered	Local	District	Regional	National	International	0
					Subtotal:	3

Total Points 123

Notability Comments: Note: Only trees with particular values are awarded points under the

notability evaluation criteria.

Planted by the Strange Family in the 1920's

General Comments • Height (in metres): 14.5

Canopy Spread (in metres): 14GBH (Girth at Breast Height in metres): 2.4

Page 545



ISO 9001



Tree Evaluation Score Sheet

Existing Tree Number: 47

Name of Tree: Ulmus procera (Elm)

Property Address: 393 Strange Road, RD 2, Te Aroha 3392

Legal Description: Lot 1 DPS 23374

Assessment: 4542 Parcel: 17126

Condition Evaluation

Points	3	9	15	21	27	Score
Form	Poor	Moderate	Good	Very good	Specimen	9
Occurrence	Predominant	Common	Infrequent	Rare	Very Rare	9
Vigour/Vitality	Poor	Some	Good	Very good	Excellent	9
Function	Minor	Useful	Important	Significant	Major	9
Age (years)	10+	20+	40+	80+	100+	21
					Subtotal:	57

Amenity Evaluation

Points	3	9	15	21	27	Score
Stature (m)	3 to 8	9 to 14	15 to 20	21 to 26	27+	27
Visibility (km)	0.5	1	2	4	8	3
Proximity	Forest	Parkland	Group 10+	Group3+	Solitary	15
Role	Minor	Moderate	Important	Significant	Major	15
Climate	Minor	Moderate	Important	Significant	Major	9
					Subtotal:	69

Notability Evaluation

Points	3	9	15	21	27	Score
Feature	Local	District	Regional	National	International	0
Form	Local	District	Regional	National	International	0
Age 100+	Local	District	Regional	National	International	0
Association	Local	District	Regional	National	International	3
Commemoration	Local	District	Regional	National	International	0
Remnant	Local	District	Regional	National	International	0
Relict	Local	District	Regional	National	International	0
Source	Local	District	Regional	National	International	0
Rarity	Local	District	Regional	National	International	0
Endangered	Local	District	Regional	National	International	0
					Subtotal:	3

Total Points 129

Notability Comments: Note: Only trees with particular values are awarded points under the

notability evaluation criteria.

Planted by the Strange Family in the 1920's

General Comments • Height (in metres): 30

Canopy Spread (in metres): 29GBH (Girth at Breast Height in metres): 4.8





Tree Evaluation Score Sheet

Existing Tree Number: 47

Name of Tree: Platanus hispanica (London Plane)
Property Address: 393 Strange Road, RD 2, Te Aroha 3392

Legal Description: Lot 1 DPS 23374

Assessment: 4542 Parcel: 17126

Condition Evaluation

Points	3	9	15	21	27	Score
Form	Poor	Moderate	Good	Very good	Specimen	15
Occurrence	Predominant	Common	Infrequent	Rare	Very Rare	9
Vigour/Vitality	Poor	Some	Good	Very good	Excellent	15
Function	Minor	Useful	Important	Significant	Major	9
Age (years)	10+	20+	40+	80+	100+	21
					Subtotal:	69

Amenity Evaluation

Points	3	9	15	21	27	Score
Stature (m)	3 to 8	9 to 14	15 to 20	21 to 26	27+	27
Visibility (km)	0.5	1	2	4	8	3
Proximity	Forest	Parkland	Group 10+	Group3+	Solitary	15
Role	Minor	Moderate	Important	Significant	Major	9
Climate	Minor	Moderate	Important	Significant	Major	3
		•	•		Subtotal:	57

Notability Evaluation

Points	3	9	15	21	27	Score
Feature	Local	District	Regional	National	International	0
Form	Local	District	Regional	National	International	0
Age 100+	Local	District	Regional	National	International	0
Association	Local	District	Regional	National	International	3
Commemoration	Local	District	Regional	National	International	0
Remnant	Local	District	Regional	National	International	0
Relict	Local	District	Regional	National	International	0
Source	Local	District	Regional	National	International	0
Rarity	Local	District	Regional	National	International	0
Endangered	Local	District	Regional	National	International	0
					Subtotal:	3

Total Points 129

Notability Comments: Note: Only trees with particular values are awarded points under the

notability evaluation criteria.


Planted by the Strange Family in the 1920's

General Comments • Height (in metres): 30.2

Canopy Spread (in metres): 28GBH (Girth at Breast Height in metres): 4.28

Page 549





Tree Evaluation Score Sheet

Existing Tree Number: 47

Name of Tree: Platanus hispanica (London Plane)
Property Address: 393 Strange Road, RD 2, Te Aroha 3392

Legal Description: Lot 1 DPS 23374

Assessment: 4542 Parcel: 17126

Condition Evaluation

Points	3	9	15	21	27	Score
Form	Poor	Moderate	Good	Very good	Specimen	15
Occurrence	Predominant	Common	Infrequent	Rare	Very Rare	9
Vigour/Vitality	Poor	Some	Good	Very good	Excellent	15
Function	Minor	Useful	Important	Significant	Major	9
Age (years)	10+	20+	40+	80+	100+	21
					Subtotal:	69

Amenity Evaluation

Points	3	9	15	21	27	Score
Stature (m)	3 to 8	9 to 14	15 to 20	21 to 26	27+	27
Visibility (km)	0.5	1	2	4	8	3
Proximity	Forest	Parkland	Group 10+	Group3+	Solitary	15
Role	Minor	Moderate	Important	Significant	Major	9
Climate	Minor	Moderate	Important	Significant	Major	3
	•		•	•	Subtotal:	57

Notability Evaluation

Points	3	9	15	21	27	Score
Feature	Local	District	Regional	National	International	0
Form	Local	District	Regional	National	International	0
Age 100+	Local	District	Regional	National	International	0
Association	Local	District	Regional	National	International	3
Commemoration	Local	District	Regional	National	International	0
Remnant	Local	District	Regional	National	International	0
Relict	Local	District	Regional	National	International	0
Source	Local	District	Regional	National	International	0
Rarity	Local	District	Regional	National	International	0
Endangered	Local	District	Regional	National	International	0
					Subtotal:	3

Total Points 129

Notability Comments: Note: Only trees with particular values are awarded points under the

notability evaluation criteria.

Planted by the Strange Family in the 1920's

General Comments • Height (in metres): 30.4

Canopy Spread (in metres): 30GBH (Girth at Breast Height in metres): 3.98







Tree Evaluation Score Sheet

Existing Tree Number: 47

Name of Tree: Platanus hispanica (London Plane)
Property Address: 393 Strange Road, RD 2, Te Aroha 3392

Legal Description: Lot 1 DPS 23374

Assessment: 4542 Parcel: 17126

Condition Evaluation

Points	3	9	15	21	27	Score
Form	Poor	Moderate	Good	Very good	Specimen	15
Occurrence	Predominant	Common	Infrequent	Rare	Very Rare	9
Vigour/Vitality	Poor	Some	Good	Very good	Excellent	15
Function	Minor	Useful	Important	Significant	Major	9
Age (years)	10+	20+	40+	80+	100+	21
					Subtotal:	69

Amenity Evaluation

Points	3	9	15	21	27	Score
Stature (m)	3 to 8	9 to 14	15 to 20	21 to 26	27+	27
Visibility (km)	0.5	1	2	4	8	3
Proximity	Forest	Parkland	Group 10+	Group3+	Solitary	15
Role	Minor	Moderate	Important	Significant	Major	9
Climate	Minor	Moderate	Important	Significant	Major	3
		•	•		Subtotal:	57

Notability Evaluation

Points	3	9	15	21	27	Score
Feature	Local	District	Regional	National	International	0
Form	Local	District	Regional	National	International	0
Age 100+	Local	District	Regional	National	International	0
Association	Local	District	Regional	National	International	3
Commemoration	Local	District	Regional	National	International	0
Remnant	Local	District	Regional	National	International	0
Relict	Local	District	Regional	National	International	0
Source	Local	District	Regional	National	International	0
Rarity	Local	District	Regional	National	International	0
Endangered	Local	District	Regional	National	International	0
					Subtotal:	3

Total Points 129

Notability Comments: Note: Only trees with particular values are awarded points under the


notability evaluation criteria.

Planted by the Strange Family in the 1920's

General Comments • Height (in metres): 30.1

Canopy Spread (in metres): 30

GBH (Girth at Breast Height in metres): 4.34



Tree Evaluation Score Sheet

Existing Tree Number: 47

Name of Tree: Quercus rubrum (Red Oak)

Property Address: 393 Strange Road, RD 2, Te Aroha 3392

Legal Description: Lot 1 DPS 23374

Assessment: 4542 17126 Parcel:

Condition Evaluation

Points	3	9	15	21	27	Score
Form	Poor	Moderate	Good	Very good	Specimen	15
Occurrence	Predominant	Common	Infrequent	Rare	Very Rare	9
Vigour/Vitality	Poor	Some	Good	Very good	Excellent	15
Function	Minor	Useful	Important	Significant	Major	9
Age (years)	10+	20+	40+	80+	100+	21
					Subtotal:	69

Amenity Evaluation

Points	3	9	15	21	27	Score
Stature (m)	3 to 8	9 to 14	15 to 20	21 to 26	27+	27
Visibility (km)	0.5	1	2	4	8	3
Proximity	Forest	Parkland	Group 10+	Group3+	Solitary	15
Role	Minor	Moderate	Important	Significant	Major	9
Climate	Minor	Moderate	Important	Significant	Major	3
					Subtotal:	57

Notability Evaluation

Points	3	9	15	21	27	Score
Feature	Local	District	Regional	National	International	3
Form	Local	District	Regional	National	International	0
Age 100+	Local	District	Regional	National	International	0
Association	Local	District	Regional	National	International	3
Commemoration	Local	District	Regional	National	International	0
Remnant	Local	District	Regional	National	International	0
Relict	Local	District	Regional	National	International	0
Source	Local	District	Regional	National	International	0
Rarity	Local	District	Regional	National	International	0
Endangered	Local	District	Regional	National	International	0
					Subtotal:	6

Total Points 132

Notability Comments: Note: Only trees with particular values are awarded points under the

notability evaluation criteria.

Planted by the Strange Family in the 1920's

General Comments Height (in metres): 25

Canopy Spread (in metres): 29 GBH (Girth at Breast Height in metres): 4.65





Picture Reference: 47h



Tree Evaluation Score Sheet

Existing Tree Number: 47

Name of Tree: Quercus robur (English Oaks)

Property Address: 393 Strange Road, RD 2, Te Aroha 3392

Legal Description: Lot 1 DPS 23374

Assessment: 4542 Parcel: 17126

Condition Evaluation

Points	3	9	15	21	27	Score
Form	Poor	Moderate	Good	Very good	Specimen	15
Occurrence	Predominant	Common	Infrequent	Rare	Very Rare	9
Vigour/Vitality	Poor	Some	Good	Very good	Excellent	15
Function	Minor	Useful	Important	Significant	Major	9
Age (years)	10+	20+	40+	80+	100+	21
					Subtotal:	69

Amenity Evaluation

Points	3	9	15	21	27	Score
Stature (m)	3 to 8	9 to 14	15 to 20	21 to 26	27+	27
Visibility (km)	0.5	1	2	4	8	3
Proximity	Forest	Parkland	Group 10+	Group3+	Solitary	15
Role	Minor	Moderate	Important	Significant	Major	9
Climate	Minor	Moderate	Important	Significant	Major	3
		•	•	•	Subtotal:	57

Notability Evaluation

Points	3	9	15	21	27	Score
Feature	Local	District	Regional	National	International	3
Form	Local	District	Regional	National	International	0
Age 100+	Local	District	Regional	National	International	0
Association	Local	District	Regional	National	International	3
Commemoration	Local	District	Regional	National	International	0
Remnant	Local	District	Regional	National	International	0
Relict	Local	District	Regional	National	International	0
Source	Local	District	Regional	National	International	0
Rarity	Local	District	Regional	National	International	0
Endangered	Local	District	Regional	National	International	0
					Subtotal:	6

Total Points 132

Notability Comments: Note: Only trees with particular values are awarded points under the


notability evaluation criteria.

Planted by the Strange Family in the 1920's

General Comments • Height (in metres): 27.5

Canopy Spread (in metres): 30

GBH (Girth at Breast Height in metres): 5.25



Tree Evaluation Score Sheet

Existing Tree Number: 47

Name of Tree: Washingtonia robusta (Fan Palm)

Property Address: 393 Strange Road, RD 2, Te Aroha 3392

Legal Description: Lot 1 DPS 23374

Assessment: 4542 Parcel: 17126

Condition Evaluation

Points	3	9	15	21	27	Score
Form	Poor	Moderate	Good	Very good	Specimen	21
Occurrence	Predominant	Common	Infrequent	Rare	Very Rare	15
Vigour/Vitality	Poor	Some	Good	Very good	Excellent	15
Function	Minor	Useful	Important	Significant	Major	3
Age (years)	10+	20+	40+	80+	100+	21
					Subtotal:	75

Amenity Evaluation

Points	3	9	15	21	27	Score
Stature (m)	3 to 8	9 to 14	15 to 20	21 to 26	27+	21
Visibility (km)	0.5	1	2	4	8	3
Proximity	Forest	Parkland	Group 10+	Group3+	Solitary	15
Role	Minor	Moderate	Important	Significant	Major	9
Climate	Minor	Moderate	Important	Significant	Major	3
		•			Subtotal:	5 1

Notability Evaluation

Points	3	9	15	21	27	Score
Feature	Local	District	Regional	National	International	9
Form	Local	District	Regional	National	International	0
Age 100+	Local	District	Regional	National	International	0
Association	Local	District	Regional	National	International	3
Commemoration	Local	District	Regional	National	International	0
Remnant	Local	District	Regional	National	International	0
Relict	Local	District	Regional	National	International	0
Source	Local	District	Regional	National	International	0
Rarity	Local	District	Regional	National	International	0
Endangered	Local	District	Regional	National	International	0
					Subtotal:	12

Total Points 138

Notability Comments: Note: Only trees with particular values are awarded points under the

notability evaluation criteria.

Planted by the Strange Family in the 1920's

General Comments • Height (in metres): 22.3

Canopy Spread (in metres): 5GBH (Girth at Breast Height in metres): 1.42

Page 559





Tree Evaluation Score Sheet

Existing Tree Number: 47

Name of Tree: Quercus palustris (Pin Oak)

Property Address: 393 Strange Road, RD 2, Te Aroha 3392

Legal Description: Lot 1 DPS 23374

Assessment: 4542 Parcel: 17126

Condition Evaluation

Points	3	9	15	21	27	Score
Form	Poor	Moderate	Good	Very good	Specimen	15
Occurrence	Predominant	Common	Infrequent	Rare	Very Rare	15
Vigour/Vitality	Poor	Some	Good	Very good	Excellent	15
Function	Minor	Useful	Important	Significant	Major	9
Age (years)	10+	20+	40+	80+	100+	21
					Subtotal:	75

Amenity Evaluation

Points	3	9	15	21	27	Score
Stature (m)	3 to 8	9 to 14	15 to 20	21 to 26	27+	27
Visibility (km)	0.5	1	2	4	8	3
Proximity	Forest	Parkland	Group 10+	Group3+	Solitary	15
Role	Minor	Moderate	Important	Significant	Major	15
Climate	Minor	Moderate	Important	Significant	Major	3
	•		•	•	Subtotal:	63

Notability Evaluation

Points	3	9	15	21	27	Score
Feature	Local	District	Regional	National	International	0
Form	Local	District	Regional	National	International	0
Age 100+	Local	District	Regional	National	International	0
Association	Local	District	Regional	National	International	3
Commemoration	Local	District	Regional	National	International	0
Remnant	Local	District	Regional	National	International	0
Relict	Local	District	Regional	National	International	0
Source	Local	District	Regional	National	International	0
Rarity	Local	District	Regional	National	International	0
Endangered	Local	District	Regional	National	International	0
					Subtotal:	3

Total Points 141

Notability Comments: Note: Only trees with particular values are awarded points under the

notability evaluation criteria.


Planted by the Strange Family in the 1920's

General Comments • Height (in metres): 30.2

Canopy Spread (in metres): 27GBH (Girth at Breast Height in metres): 3.65

Page 561





Tree Evaluation Score Sheet

Existing Tree Number: 47

Name of Tree: Magnolia sp. (Magnolia)

Property Address: 393 Strange Road, RD 2, Te Aroha 3392

Lot 1 DPS 23374 Legal Description:

Assessment: 4542 Parcel: 17126

Condition Evaluation

Points	3	9	15	21	27	Score
Form	Poor	Moderate	Good	Very good	Specimen	9
Occurrence	Predominant	Common	Infrequent	Rare	Very Rare	9
Vigour/Vitality	Poor	Some	Good	Very good	Excellent	15
Function	Minor	Useful	Important	Significant	Major	9
Age (years)	10+	20+	40+	80+	100+	21
					Subtotal:	63

Amenity Evaluation

Points	3	9	15	21	27	Score
Stature (m)	3 to 8	9 to 14	15 to 20	21 to 26	27+	21
Visibility (km)	0.5	1	2	4	8	3
Proximity	Forest	Parkland	Group 10+	Group3+	Solitary	15
Role	Minor	Moderate	Important	Significant	Major	21
Climate	Minor	Moderate	Important	Significant	Major	9
		•	•		Subtotal:	69

Notability Evaluation

Points	3	9	15	21	27	Score
Feature	Local	District	Regional	National	International	9
Form	Local	District	Regional	National	International	0
Age 100+	Local	District	Regional	National	International	0
Association	Local	District	Regional	National	International	3
Commemoration	Local	District	Regional	National	International	0
Remnant	Local	District	Regional	National	International	0
Relict	Local	District	Regional	National	International	0
Source	Local	District	Regional	National	International	0
Rarity	Local	District	Regional	National	International	0
Endangered	Local	District	Regional	National	International	0
					Subtotal:	12

Total Points 144

Notability Comments: Note: Only trees with particular values are awarded points under the

notability evaluation criteria.

Planted by the Strange Family in the 1920's

General Comments Height (in metres): 14 Canopy Spread (in metres): 21

GBH (Girth at Breast Height in metres): 3.13 @ 500mm

Picture Reference: 47e



Tree Evaluation Score Sheet

Existing Tree Number: 47

Name of Tree: Fagus sylvatica (Beech)

Property Address: 393 Strange Road, RD 2, Te Aroha 3392

Legal Description: Lot 1 DPS 23374

Assessment: 4542 Parcel: 17126

Condition Evaluation

Points	3	9	15	21	27	Score
Form	Poor	Moderate	Good	Very good	Specimen	21
Occurrence	Predominant	Common	Infrequent	Rare	Very Rare	15
Vigour/Vitality	Poor	Some	Good	Very good	Excellent	15
Function	Minor	Useful	Important	Significant	Major	9
Age (years)	10+	20+	40+	80+	100+	21
					Subtotal:	81

Amenity Evaluation

Points	3	9	15	21	27	Score
Stature (m)	3 to 8	9 to 14	15 to 20	21 to 26	27+	27
Visibility (km)	0.5	1	2	4	8	3
Proximity	Forest	Parkland	Group 10+	Group3+	Solitary	15
Role	Minor	Moderate	Important	Significant	Major	15
Climate	Minor	Moderate	Important	Significant	Major	3
		•		•	Subtotal:	63

Notability Evaluation

Points	3	9	15	21	27	Score
Feature	Local	District	Regional	National	International	3
Form	Local	District	Regional	National	International	
Age 100+	Local	District	Regional	National	International	
Association	Local	District	Regional	National	International	3
Commemoration	Local	District	Regional	National	International	0
Remnant	Local	District	Regional	National	International	0
Relict	Local	District	Regional	National	International	0
Source	Local	District	Regional	National	International	0
Rarity	Local	District	Regional	National	International	0
Endangered	Local	District	Regional	National	International	0
					Subtotal:	6

Total Points 150

Notability Comments: Note: Only trees with particular values are awarded points under the

notability evaluation criteria.

Planted by the Strange Family in the 1920's

General Comments Height (in metres): 16.25

> Canopy Spread (in metres): 31 GBH (Girth at Breast Height in metres): 4.34



Picture Reference: 47i



Tree Evaluation Score Sheet

Existing Tree Number: 166/1

Name of Tree: Quercus robur (English Oaks)

Property Address: 3932 State Highway 26, RD 1, Waitoa

Lot 2 DP 316755 Legal Description:

Assessment: 4951 Parcel: 34891

Condition Evaluation

Points	3	9	15	21	27	Score
Form	Poor	Moderate	Good	Very good	Specimen	15
Occurrence	Predominant	Common	Infrequent	Rare	Very Rare	9
Vigour/Vitality	Poor	Some	Good	Very good	Excellent	15
Function	Minor	Useful	Important	Significant	Major	9
Age (years)	10+	20+	40+	80+	100+	21
					Subtotal:	69

Amenity Evaluation

Points	3	9	15	21	27	Score
Stature (m)	3 to 8	9 to 14	15 to 20	21 to 26	27+	27
Visibility (km)	0.5	1	2	4	8	3
Proximity	Forest	Parkland	Group 10+	Group3+	Solitary	15
Role	Minor	Moderate	Important	Significant	Major	15
Climate	Minor	Moderate	Important	Significant	Major	9
		•		•	Subtotal:	69

Notability Evaluation

Points	3	9	15	21	27	Score
Feature	Local	District	Regional	National	International	0
Form	Local	District	Regional	National	International	0
Age 100+	Local	District	Regional	National	International	0
Association	Local	District	Regional	National	International	0
Commemoration	Local	District	Regional	National	International	0
Remnant	Local	District	Regional	National	International	0
Relict	Local	District	Regional	National	International	0
Source	Local	District	Regional	National	International	0
Rarity	Local	District	Regional	National	International	0
Endangered	Local	District	Regional	National	International	0
					Subtotal:	0

Total Points 138

Note: Only trees with particular values are awarded points under the **Notability Comments:**

notability evaluation criteria.


General Comments Height (in metres): 20

Canopy Spread (in metres): 35

GBH (Girth at Breast Height in metres):

ISO 9001

Picture Reference: 166\1a



Tree Evaluation Score Sheet

Existing Tree Number: 166/1

Name of Tree: Quercus robur (English Oaks)

Property Address: 3932 State Highway 26, RD 1, Waitoa

Lot 2 DP 316755 Legal Description:

Assessment: 4951 Parcel: 34891

Condition Evaluation

Points	3	9	15	21	27	Score
Form	Poor	Moderate	Good	Very good	Specimen	15
Occurrence	Predominant	Common	Infrequent	Rare	Very Rare	9
Vigour/Vitality	Poor	Some	Good	Very good	Excellent	15
Function	Minor	Useful	Important	Significant	Major	9
Age (years)	10+	20+	40+	80+	100+	21
					Subtotal:	69

Amenity Evaluation

Points	3	9	15	21	27	Score
Stature (m)	3 to 8	9 to 14	15 to 20	21 to 26	27+	27
Visibility (km)	0.5	1	2	4	8	3
Proximity	Forest	Parkland	Group 10+	Group3+	Solitary	15
Role	Minor	Moderate	Important	Significant	Major	15
Climate	Minor	Moderate	Important	Significant	Major	9
		•			Subtotal:	69

Notability Evaluation

Points	3	9	15	21	27	Score
Feature	Local	District	Regional	National	International	0
Form	Local	District	Regional	National	International	0
Age 100+	Local	District	Regional	National	International	0
Association	Local	District	Regional	National	International	0
Commemoration	Local	District	Regional	National	International	0
Remnant	Local	District	Regional	National	International	0
Relict	Local	District	Regional	National	International	0
Source	Local	District	Regional	National	International	0
Rarity	Local	District	Regional	National	International	0
Endangered	Local	District	Regional	National	International	0
	<u> </u>		_	_	Subtotal:	0

Total Points 138

Note: Only trees with particular values are awarded points under the **Notability Comments:**

notability evaluation criteria.

General Comments Height (in metres): 21.7

Canopy Spread (in metres): 35

GBH (Girth at Breast Height in metres):



Tree Evaluation Score Sheet

Existing Tree Number: 193

Name of Tree: Cedrus deodara (Lebanon Cedar) Property Address: 40 Centennial Avenue, Te Aroha 3320

Legal Description: Lot 3 DP 348185

Assessment: 7746 Parcel: 20330

Condition Evaluation

Points	3	9	15	21	27	Score
Form	Poor	Moderate	Good	Very good	Specimen	21
Occurrence	Predominant	Common	Infrequent	Rare	Very Rare	9
Vigour/Vitality	Poor	Some	Good	Very good	Excellent	15
Function	Minor	Useful	Important	Significant	Major	9
Age (years)	10+	20+	40+	80+	100+	15
					Subtotal:	69

Amenity Evaluation

Points	3	9	15	21	27	Score
Stature (m)	3 to 8	9 to 14	15 to 20	21 to 26	27+	27
Visibility (km)	0.5	1	2	4	8	9
Proximity	Forest	Parkland	Group 10+	Group3+	Solitary	21
Role	Minor	Moderate	Important	Significant	Major	21
Climate	Minor	Moderate	Important	Significant	Major	9
	•				Subtotal:	87

Notability Evaluation

Points	3	9	15	21	27	Score
Feature	Local	District	Regional	National	International	3
Form	Local	District	Regional	National	International	0
Age 100+	Local	District	Regional	National	International	0
Association	Local	District	Regional	National	International	0
Commemoration	Local	District	Regional	National	International	0
Remnant	Local	District	Regional	National	International	0
Relict	Local	District	Regional	National	International	0
Source	Local	District	Regional	National	International	0
Rarity	Local	District	Regional	National	International	0
Endangered	Local	District	Regional	National	International	0
					Subtotal:	3

Total Points 159

Note: Only trees with particular values are awarded points under the **Notability Comments:**

notability evaluation criteria.

General Comments Height (in metres): 27

Canopy Spread (in metres): 20

GBH (Girth at Breast Height in metres): 4.29

ISO 9001

Picture Reference: 193



Tree Evaluation Score Sheet

Existing Tree Number: 63

Name of Tree: Quercus robur (Oak)

Property Address: 4075A & B State Highway 26, RD 3, Te Aroha

Legal Description: Part Lot 2 DPS 5953

Assessment: 43042 Parcel: 29320

Condition Evaluation

Points	3	9	15	21	27	Score
Form	Poor	Moderate	Good	Very good	Specimen	15
Occurrence	Predominant	Common	Infrequent	Rare	Very Rare	9
Vigour/Vitality	Poor	Some	Good	Very good	Excellent	21
Function	Minor	Useful	Important	Significant	Major	21
Age (years)	10+	20+	40+	80+	100+	21
					Subtotal:	87

Amenity Evaluation

Points	3	9	15	21	27	Score
Stature (m)	3 to 8	9 to 14	15 to 20	21 to 26	27+	27
Visibility (km)	0.5	1	2	4	8	9
Proximity	Forest	Parkland	Group 10+	Group3+	Solitary	3
Role	Minor	Moderate	Important	Significant	Major	21
Climate	Minor	Moderate	Important	Significant	Major	9
				•	Subtotal:	69

Notability Evaluation

Points	3	9	15	21	27	Score
Feature	Local	District	Regional	National	International	0
Form	Local	District	Regional	National	International	0
Age 100+	Local	District	Regional	National	International	0
Association	Local	District	Regional	National	International	0
Commemoration	Local	District	Regional	National	International	0
Remnant	Local	District	Regional	National	International	0
Relict	Local	District	Regional	National	International	0
Source	Local	District	Regional	National	International	0
Rarity	Local	District	Regional	National	International	0
Endangered	Local	District	Regional	National	International	0
					Subtotal:	0

Total Points 156

Notability Comments: Note: Only trees with particular values are awarded points under the

notability evaluation criteria.

General Comments • Height (in metres): 21

Canopy Spread (in metres): 36

• GBH (Girth at Breast Height in metres): 4.72

Picture Reference: 63



Tree Evaluation Score Sheet

Existing Tree Number: 44/1

Name of Tree: Quercus robur (Oaks)

Property Address: 566 Eastport Road, RD 3, Te Aroha

Part Lot 1 DPS 41532 Legal Description:

Assessment: 5324 Parcel: 17908

Condition Evaluation

Points	3	9	15	21	27	Score
Form	Poor	Moderate	Good	Very good	Specimen	9
Occurrence	Predominant	Common	Infrequent	Rare	Very Rare	15
Vigour/Vitality	Poor	Some	Good	Very good	Excellent	15
Function	Minor	Useful	Important	Significant	Major	9
Age (years)	10+	20+	40+	80+	100+	15
					Subtotal:	63

Amenity Evaluation

Points	3	9	15	21	27	Score
Stature (m)	3 to 8	9 to 14	15 to 20	21 to 26	27+	21
Visibility (km)	0.5	1	2	4	8	9
Proximity	Forest	Parkland	Group 10+	Group3+	Solitary	21
Role	Minor	Moderate	Important	Significant	Major	15
Climate	Minor	Moderate	Important	Significant	Major	9
					Subtotal:	75

Notability Evaluation

Points	3	9	15	21	27	Score
Feature	Local	District	Regional	National	International	0
Form	Local	District	Regional	National	International	0
Age 100+	Local	District	Regional	National	International	0
Association	Local	District	Regional	National	International	0
Commemoration	Local	District	Regional	National	International	0
Remnant	Local	District	Regional	National	International	0
Relict	Local	District	Regional	National	International	0
Source	Local	District	Regional	National	International	0
Rarity	Local	District	Regional	National	International	0
Endangered	Local	District	Regional	National	International	0
					Subtotal:	0

Total Points 138

Note: Only trees with particular values are awarded points under the **Notability Comments:**

notability evaluation criteria.

General Comments Height (in metres): 20

Canopy Spread (in metres): 22

GBH (Girth at Breast Height in metres): 3.5

Picture Reference: 44\1a



Tree Evaluation Score Sheet

Existing Tree Number: 44/1

Name of Tree: Quercus robur (Oaks)

Property Address: 566 Eastport Road, RD 3, Te Aroha

Legal Description: Part Lot 1 DPS 41532

Assessment: 5324 Parcel: 17908

Condition Evaluation

Points	3	9	15	21	27	Score
Form	Poor	Moderate	Good	Very good	Specimen	15
Occurrence	Predominant	Common	Infrequent	Rare	Very Rare	15
Vigour/Vitality	Poor	Some	Good	Very good	Excellent	15
Function	Minor	Useful	Important	Significant	Major	9
Age (years)	10+	20+	40+	80+	100+	15
					Subtotal:	69

Amenity Evaluation

Points	3	9	15	21	27	Score
Stature (m)	3 to 8	9 to 14	15 to 20	21 to 26	27+	21
Visibility (km)	0.5	1	2	4	8	9
Proximity	Forest	Parkland	Group 10+	Group3+	Solitary	21
Role	Minor	Moderate	Important	Significant	Major	15
Climate	Minor	Moderate	Important	Significant	Major	9
	•	•	•	•	Subtotal:	75

Notability Evaluation

Points	3	9	15	21	27	Score
Feature	Local	District	Regional	National	International	0
Form	Local	District	Regional	National	International	0
Age 100+	Local	District	Regional	National	International	0
Association	Local	District	Regional	National	International	0
Commemoration	Local	District	Regional	National	International	0
Remnant	Local	District	Regional	National	International	0
Relict	Local	District	Regional	National	International	0
Source	Local	District	Regional	National	International	0
Rarity	Local	District	Regional	National	International	0
Endangered	Local	District	Regional	National	International	0
					Subtotal:	0

Total Points 144

Notability Comments: Note: Only trees with particular values are awarded points under the

notability evaluation criteria.

General Comments • Height (in metres): 16.9

Canopy Spread (in metres): 24GBH (Girth at Breast Height in metres): 3.7

Page 577



Picture Reference: 44\1b



Tree Evaluation Score Sheet

Existing Tree Number: 44/2

Name of Tree: Quercus robur (Oaks)

Property Address: 482 Eastport Road, RD 3, Te Aroha

Legal Description: Part Lot 1 DPS 41533

Assessment: 5323 Parcel: 17907

matamata piako district council

IPERSEDED

Condition Evaluation

Points	3	9	15	21	27	Score
Form	Poor	Moderate	Good	Very good	Specimen	15
Occurrence	Predominant	Common	Infrequent	Rare	Very Rare	15
Vigour/Vitality	Poor	Some	Good	Very good	Excellent	15
Function	Minor	Useful	Important	Significant	Major	9
Age (years)	10+	20+	40+	80+	100+	15
					Subtotal:	69

Amenity Evaluation

Points	3	9	15	21	27	Score
Stature (m)	3 to 8	9 to 14	15 to 20	21 to 26	27+	21
Visibility (km)	0.5	1	2	4	8	9
Proximity	Forest	Parkland	Group 10+	Group3+	Solitary	21
Role	Minor	Moderate	Important	Significant	Major	15
Climate	Minor	Moderate	Important	Significant	Major	9
					Subtotal:	75

Notability Evaluation

Points	3	9	15	21	27	Score
Feature	Local	District	Regional	National	International	0
Form	Local	District	Regional	National	International	0
Age 100+	Local	District	Regional	National	International	0
Association	Local	District	Regional	National	International	0
Commemoration	Local	District	Regional	National	International	0
Remnant	Local	District	Regional	National	International	0
Relict	Local	District	Regional	National	International	0
Source	Local	District	Regional	National	International	0
Rarity	Local	District	Regional	National	International	0
Endangered	Local	District	Regional	National	International	0
					Subtotal:	0

Total Points 144

Notability Comments: Note: Only trees with particular values are awarded points under the

notability evaluation criteria.


General Comments • Height (in metres): 16.3

• Canopy Spread (in metres): 18

• GBH (Girth at Breast Height in metres): 2.73

ISO 9001

Picture Reference: 44\2a



Tree Evaluation Score Sheet

Existing Tree Number: 44/2

Name of Tree: Quercus robur (Oaks)

Property Address: 482 Eastport Road, RD 3, Te Aroha

Legal Description: Part Lot 1 DPS 41533

Assessment: 5323 Parcel: 17907

Condition Evaluation

Points	3	9	15	21	27	Score
Form	Poor	Moderate	Good	Very good	Specimen	15
Occurrence	Predominant	Common	Infrequent	Rare	Very Rare	15
Vigour/Vitality	Poor	Some	Good	Very good	Excellent	15
Function	Minor	Useful	Important	Significant	Major	9
Age (years)	10+	20+	40+	80+	100+	15
					Subtotal:	69

Amenity Evaluation

Points	3	9	15	21	27	Score
Stature (m)	3 to 8	9 to 14	15 to 20	21 to 26	27+	15
Visibility (km)	0.5	1	2	4	8	9
Proximity	Forest	Parkland	Group 10+	Group3+	Solitary	21
Role	Minor	Moderate	Important	Significant	Major	15
Climate	Minor	Moderate	Important	Significant	Major	9
					Subtotal:	69

Notability Evaluation

Points	3	9	15	21	27	Score
Feature	Local	District	Regional	National	International	0
Form	Local	District	Regional	National	International	0
Age 100+	Local	District	Regional	National	International	0
Association	Local	District	Regional	National	International	0
Commemoration	Local	District	Regional	National	International	0
Remnant	Local	District	Regional	National	International	0
Relict	Local	District	Regional	National	International	0
Source	Local	District	Regional	National	International	0
Rarity	Local	District	Regional	National	International	0
Endangered	Local	District	Regional	National	International	0
					Subtotal:	0

Total Points 138

Notability Comments: Note: Only trees with particular values are awarded points under the

notability evaluation criteria.

General Comments • Height (in metres): 16.3

Canopy Spread (in metres): 18

GBH (Girth at Breast Height in metres): 2.73



Tree Evaluation Score Sheet

Existing Tree Number: 44/2

Name of Tree: Quercus robur (Oaks)

Property Address: 482 Eastport Road, RD 3, Te Aroha

Legal Description: Part Lot 1 DPS 41533

Assessment: 5323 Parcel: 17907

Condition Evaluation

Points	3	9	15	21	27	Score
Form	Poor	Moderate	Good	Very good	Specimen	15
Occurrence	Predominant	Common	Infrequent	Rare	Very Rare	15
Vigour/Vitality	Poor	Some	Good	Very good	Excellent	15
Function	Minor	Useful	Important	Significant	Major	9
Age (years)	10+	20+	40+	80+	100+	15
					Subtotal:	69

Amenity Evaluation

Points	3	9	15	21	27	Score
Stature (m)	3 to 8	9 to 14	15 to 20	21 to 26	27+	21
Visibility (km)	0.5	1	2	4	8	9
Proximity	Forest	Parkland	Group 10+	Group3+	Solitary	21
Role	Minor	Moderate	Important	Significant	Major	15
Climate	Minor	Moderate	Important	Significant	Major	9
	•	•		•	Subtotal:	75

Notability Evaluation

Points	3	9	15	21	27	Score
Feature	Local	District	Regional	National	International	0
Form	Local	District	Regional	National	International	0
Age 100+	Local	District	Regional	National	International	0
Association	Local	District	Regional	National	International	0
Commemoration	Local	District	Regional	National	International	0
Remnant	Local	District	Regional	National	International	0
Relict	Local	District	Regional	National	International	0
Source	Local	District	Regional	National	International	0
Rarity	Local	District	Regional	National	International	0
Endangered	Local	District	Regional	National	International	0
					Subtotal:	0

Total Points 144

Notability Comments: Note: Only trees with particular values are awarded points under the


notability evaluation criteria.

General Comments • Height (in metres): 22.7

• Canopy Spread (in metres): 23

• GBH (Girth at Breast Height in metres): 4.08





Tree Evaluation Score Sheet

Existing Tree Number: 44/3

Name of Tree: Quercus robur (Oaks)

Property Address: 482 Eastport Road, RD 3, Te Aroha

Legal Description: Part Lot 1 DPS 41533

Assessment: 5323 Parcel: 17907

Condition Evaluation

Points	3	9	15	21	27	Score
Form	Poor	Moderate	Good	Very good	Specimen	15
Occurrence	Predominant	Common	Infrequent	Rare	Very Rare	15
Vigour/Vitality	Poor	Some	Good	Very good	Excellent	15
Function	Minor	Useful	Important	Significant	Major	9
Age (years)	10+	20+	40+	80+	100+	15
					Subtotal:	69

Amenity Evaluation

Points	3	9	15	21	27	Score
Stature (m)	3 to 8	9 to 14	15 to 20	21 to 26	27+	21
Visibility (km)	0.5	1	2	4	8	9
Proximity	Forest	Parkland	Group 10+	Group3+	Solitary	21
Role	Minor	Moderate	Important	Significant	Major	15
Climate	Minor	Moderate	Important	Significant	Major	9
					Subtotal:	75

Notability Evaluation

Points	3	9	15	21	27	Score
Feature	Local	District	Regional	National	International	0
Form	Local	District	Regional	National	International	0
Age 100+	Local	District	Regional	National	International	0
Association	Local	District	Regional	National	International	0
Commemoration	Local	District	Regional	National	International	0
Remnant	Local	District	Regional	National	International	0
Relict	Local	District	Regional	National	International	0
Source	Local	District	Regional	National	International	0
Rarity	Local	District	Regional	National	International	0
Endangered	Local	District	Regional	National	International	0
					Subtotal:	0

Total Points 144

Notability Comments: Note: Only trees with particular values are awarded points under the

notability evaluation criteria.

General Comments • Height (in metres): 21

• Canopy Spread (in metres): 26

• GBH (Girth at Breast Height in metres): 4.03

ISO 9001



Tree Evaluation Score Sheet

Existing Tree Number: 44/3

Name of Tree: Quercus robur (Oaks)

Property Address: 482 Eastport Road, RD 3, Te Aroha

Legal Description: Part Lot 1 DPS 41533

Assessment: 5323 Parcel: 17907

Condition Evaluation

Points	3	9	15	21	27	Score
Form	Poor	Moderate	Good	Very good	Specimen	15
Occurrence	Predominant	Common	Infrequent	Rare	Very Rare	15
Vigour/Vitality	Poor	Some	Good	Very good	Excellent	15
Function	Minor	Useful	Important	Significant	Major	9
Age (years)	10+	20+	40+	80+	100+	15
					Subtotal:	69

Amenity Evaluation

Points	3	9	15	21	27	Score
Stature (m)	3 to 8	9 to 14	15 to 20	21 to 26	27+	21
Visibility (km)	0.5	1	2	4	8	9
Proximity	Forest	Parkland	Group 10+	Group3+	Solitary	21
Role	Minor	Moderate	Important	Significant	Major	15
Climate	Minor	Moderate	Important	Significant	Major	9
	•		•		Subtotal:	75

Notability Evaluation

Points	3	9	15	21	27	Score
Feature	Local	District	Regional	National	International	0
Form	Local	District	Regional	National	International	0
Age 100+	Local	District	Regional	National	International	0
Association	Local	District	Regional	National	International	0
Commemoration	Local	District	Regional	National	International	0
Remnant	Local	District	Regional	National	International	0
Relict	Local	District	Regional	National	International	0
Source	Local	District	Regional	National	International	0
Rarity	Local	District	Regional	National	International	0
Endangered	Local	District	Regional	National	International	0
					Subtotal:	0

Total Points 144


Notability Comments: Note: Only trees with particular values are awarded points under the

notability evaluation criteria.

General Comments • Height (in metres): 20

Canopy Spread (in metres): 22

• GBH (Girth at Breast Height in metres): 3.52



Tree Evaluation Score Sheet

Existing Tree Number: 44/2

Name of Tree: Quercus robur (Oaks)

Property Address: 482 Eastport Road, RD 3, Te Aroha

Legal Description: Part Lot 1 DPS 41533

Assessment: 5323 Parcel: 17907

Condition Evaluation

Points	3	9	15	21	27	Score
Form	Poor	Moderate	Good	Very good	Specimen	15
Occurrence	Predominant	Common	Infrequent	Rare	Very Rare	15
Vigour/Vitality	Poor	Some	Good	Very good	Excellent	15
Function	Minor	Useful	Important	Significant	Major	9
Age (years)	10+	20+	40+	80+	100+	15
					Subtotal:	69

Amenity Evaluation

Points	3	9	15	21	27	Score
Stature (m)	3 to 8	9 to 14	15 to 20	21 to 26	27+	27
Visibility (km)	0.5	1	2	4	8	9
Proximity	Forest	Parkland	Group 10+	Group3+	Solitary	21
Role	Minor	Moderate	Important	Significant	Major	15
Climate	Minor	Moderate	Important	Significant	Major	9
	•	•		•	Subtotal:	81

Notability Evaluation

Points	3	9	15	21	27	Score
Feature	Local	District	Regional	National	International	0
Form	Local	District	Regional	National	International	0
Age 100+	Local	District	Regional	National	International	0
Association	Local	District	Regional	National	International	0
Commemoration	Local	District	Regional	National	International	0
Remnant	Local	District	Regional	National	International	0
Relict	Local	District	Regional	National	International	0
Source	Local	District	Regional	National	International	0
Rarity	Local	District	Regional	National	International	0
Endangered	Local	District	Regional	National	International	0
					Subtotal:	0

Total Points 150

Notability Comments: Note: Only trees with particular values are awarded points under the


notability evaluation criteria.

General Comments • Height (in metres): 20

Canopy Spread (in metres): 27

• GBH (Girth at Breast Height in metres): 3.07

Picture Reference: 44\2c



Tree Evaluation Score Sheet

Existing Tree Number: 266

Name of Tree: Quercus robur (English Oak)
Property Address: 5 Koromiko Street, Te Aroha

Legal Description: Part Lot 2 DPS 41318

Assessment: 8359 Parcel: 20943

Condition Evaluation

Points	3	9	15	21	27	Score
Form	Poor	Moderate	Good	Very good	Specimen	15
Occurrence	Predominant	Common	Infrequent	Rare	Very Rare	9
Vigour/Vitality	Poor	Some	Good	Very good	Excellent	15
Function	Minor	Useful	Important	Significant	Major	9
Age (years)	10+	20+	40+	80+	100+	21
					Subtotal:	69

Amenity Evaluation

Points	3	9	15	21	27	Score
Stature (m)	3 to 8	9 to 14	15 to 20	21 to 26	27+	21
Visibility (km)	0.5	1	2	4	8	9
Proximity	Forest	Parkland	Group 10+	Group3+	Solitary	21
Role	Minor	Moderate	Important	Significant	Major	21
Climate	Minor	Moderate	Important	Significant	Major	9
					Subtotal:	81

Notability Evaluation

Points	3	9	15	21	27	Score
Feature	Local	District	Regional	National	International	0
Form	Local	District	Regional	National	International	0
Age 100+	Local	District	Regional	National	International	0
Association	Local	District	Regional	National	International	0
Commemoration	Local	District	Regional	National	International	0
Remnant	Local	District	Regional	National	International	0
Relict	Local	District	Regional	National	International	0
Source	Local	District	Regional	National	International	0
Rarity	Local	District	Regional	National	International	0
Endangered	Local	District	Regional	National	International	0
					Subtotal:	0

Total Points 150

Notability Comments: Note: Only trees with particular values are awarded points under the

notability evaluation criteria.

General Comments • Height (in metres): 20

Canopy Spread (in metres):

• GBH (Girth at Breast Height in metres): 4.13

Picture Reference: 266



Tree Evaluation Score Sheet

Existing Tree Number: 77 & 77/1

Name of Tree: Fagus sylvatica purpurea (Copper Beech)
Property Address: 540 Waghorn Road, RD 1, Waharoa 3474

Legal Description: Lot 2 DPS 30861

Assessment: 43064 Parcel: 19732



Condition Evaluation

Points	3	9	15	21	27	Score
Form	Poor	Moderate	Good	Very good	Specimen	9
Occurrence	Predominant	Common	Infrequent	Rare	Very Rare	9
Vigour/Vitality	Poor	Some	Good	Very good	Excellent	15
Function	Minor	Useful	Important	Significant	Major	9
Age (years)	10+	20+	40+	80+	100+	15
					Subtotal:	57

Amenity Evaluation

Points	3	9	15	21	27	Score
Stature (m)	3 to 8	9 to 14	15 to 20	21 to 26	27+	15
Visibility (km)	0.5	1	2	4	8	3
Proximity	Forest	Parkland	Group 10+	Group3+	Solitary	15
Role	Minor	Moderate	Important	Significant	Major	15
Climate	Minor	Moderate	Important	Significant	Major	9
		•	•		Subtotal:	57

Notability Evaluation

Points	3	9	15	21	27	Score
Feature	Local	District	Regional	National	International	0
Form	Local	District	Regional	National	International	0
Age 100+	Local	District	Regional	National	International	0
Association	Local	District	Regional	National	International	0
Commemoration	Local	District	Regional	National	International	0
Remnant	Local	District	Regional	National	International	0
Relict	Local	District	Regional	National	International	0
Source	Local	District	Regional	National	International	0
Rarity	Local	District	Regional	National	International	0
Endangered	Local	District	Regional	National	International	0
					Subtotal:	0

Total Points 114

Notability Comments: Note: Only trees with particular values are awarded points under the

notability evaluation criteria.

General Comments • Height (in metres): 16.89

• Canopy Spread (in metres): 16

• GBH (Girth at Breast Height in metres): 4.45 @ 300mm



Tree Evaluation Score Sheet

Existing Tree Number: 77 & 77/1

Name of Tree: Ginkgo biloba (Ginkgo)

540 Waghorn Road, RD 1, Waharoa 3474 Property Address:

Lot 2 DPS 30861 Legal Description:

Assessment: 43064 19732 Parcel:

Condition Evaluation

Points	3	9	15	21	27	Score
Form	Poor	Moderate	Good	Very good	Specimen	9
Occurrence	Predominant	Common	Infrequent	Rare	Very Rare	15
Vigour/Vitality	Poor	Some	Good	Very good	Excellent	15
Function	Minor	Useful	Important	Significant	Major	9
Age (years)	10+	20+	40+	80+	100+	15
					Subtotal:	63

Amenity Evaluation

Points	3	9	15	21	27	Score
Stature (m)	3 to 8	9 to 14	15 to 20	21 to 26	27+	21
Visibility (km)	0.5	1	2	4	8	3
Proximity	Forest	Parkland	Group 10+	Group3+	Solitary	15
Role	Minor	Moderate	Important	Significant	Major	15
Climate	Minor	Moderate	Important	Significant	Major	9
		•			Subtotal:	63

Notability Evaluation

Points	3	9	15	21	27	Score
Feature	Local	District	Regional	National	International	0
Form	Local	District	Regional	National	International	0
Age 100+	Local	District	Regional	National	International	0
Association	Local	District	Regional	National	International	0
Commemoration	Local	District	Regional	National	International	0
Remnant	Local	District	Regional	National	International	0
Relict	Local	District	Regional	National	International	0
Source	Local	District	Regional	National	International	0
Rarity	Local	District	Regional	National	International	0
Endangered	Local	District	Regional	National	International	0
					Subtotal:	0

Total Points 126

Note: Only trees with particular values are awarded points under the **Notability Comments:**


notability evaluation criteria.

General Comments Height (in metres): 16.06

Canopy Spread (in metres): 22

GBH (Girth at Breast Height in metres): 3.78

Picture Reference: 77a



Tree Evaluation Score Sheet

Existing Tree Number: 77 & 77/1

Name of Tree: Quercus rubra (Red Oak)

Property Address: 540 Waghorn Road, RD 1, Waharoa 3474

Legal Description: Lot 2 DPS 30861

Assessment: 43064 Parcel: 19732

Condition Evaluation

Points	3	9	15	21	27	Score
Form	Poor	Moderate	Good	Very good	Specimen	21
Occurrence	Predominant	Common	Infrequent	Rare	Very Rare	9
Vigour/Vitality	Poor	Some	Good	Very good	Excellent	15
Function	Minor	Useful	Important	Significant	Major	9
Age (years)	10+	20+	40+	80+	100+	15
					Subtotal:	69

Amenity Evaluation

Points	3	9	15	21	27	Score
Stature (m)	3 to 8	9 to 14	15 to 20	21 to 26	27+	21
Visibility (km)	0.5	1	2	4	8	3
Proximity	Forest	Parkland	Group 10+	Group3+	Solitary	15
Role	Minor	Moderate	Important	Significant	Major	15
Climate	Minor	Moderate	Important	Significant	Major	9
		•			Subtotal:	63

Notability Evaluation

Points	3	9	15	21	27	Score
Feature	Local	District	Regional	National	International	0
Form	Local	District	Regional	National	International	0
Age 100+	Local	District	Regional	National	International	0
Association	Local	District	Regional	National	International	0
Commemoration	Local	District	Regional	National	International	0
Remnant	Local	District	Regional	National	International	0
Relict	Local	District	Regional	National	International	0
Source	Local	District	Regional	National	International	0
Rarity	Local	District	Regional	National	International	0
Endangered	Local	District	Regional	National	International	0
					Subtotal:	0

Total Points 132

Notability Comments: Note: Only trees with particular values are awarded points under the

notability evaluation criteria.

General Comments • Height (in metres): 17.88

Canopy Spread (in metres): 22

GBH (Girth at Breast Height in metres): 3.15

Picture Reference: 77b



Tree Evaluation Score Sheet

Existing Tree Number: 77 & 77/1

Name of Tree: Cedrus deodara (Cedar)

Property Address: 540 Waghorn Road, RD 1, Waharoa 3474

Legal Description: Lot 2 DPS 30861

Assessment: 43064 Parcel: 19732

Condition Evaluation

Points	3	9	15	21	27	Score
Form	Poor	Moderate	Good	Very good	Specimen	15
Occurrence	Predominant	Common	Infrequent	Rare	Very Rare	15
Vigour/Vitality	Poor	Some	Good	Very good	Excellent	15
Function	Minor	Useful	Important	Significant	Major	9
Age (years)	10+	20+	40+	80+	100+	15
					Subtotal:	69

Amenity Evaluation

Points	3	9	15	21	27	Score
Stature (m)	3 to 8	9 to 14	15 to 20	21 to 26	27+	21
Visibility (km)	0.5	1	2	4	8	9
Proximity	Forest	Parkland	Group 10+	Group3+	Solitary	15
Role	Minor	Moderate	Important	Significant	Major	21
Climate	Minor	Moderate	Important	Significant	Major	9
	•	•	•	•	Subtotal:	75

Notability Evaluation

Points	3	9	15	21	27	Score
Feature	Local	District	Regional	National	International	0
Form	Local	District	Regional	National	International	0
Age 100+	Local	District	Regional	National	International	0
Association	Local	District	Regional	National	International	0
Commemoration	Local	District	Regional	National	International	0
Remnant	Local	District	Regional	National	International	0
Relict	Local	District	Regional	National	International	0
Source	Local	District	Regional	National	International	0
Rarity	Local	District	Regional	National	International	0
Endangered	Local	District	Regional	National	International	0
					Subtotal:	0

Total Points 144

Notability Comments: Note: Only trees with particular values are awarded points under the

notability evaluation criteria.

General Comments • Height (in metres): 23.9

Canopy Spread (in metres): 25

• GBH (Girth at Breast Height in metres): 5.88

Picture Reference: 77d



Tree Evaluation Score Sheet

Existing Tree Number: 206

Name of Tree: Quercus robur (Oaks)

Property Address: 6 Oaks Place, Te Aroha 3320

Legal Description: Lot 4 DP 35044

Assessment: 36150 Parcel: 36144

Condition Evaluation

Points	3	9	15	21	27	Score
Form	Poor	Moderate	Good	Very good	Specimen	9
Occurrence	Predominant	Common	Infrequent	Rare	Very Rare	9
Vigour/Vitality	Poor	Some	Good	Very good	Excellent	15
Function	Minor	Useful	Important	Significant	Major	9
Age (years)	10+	20+	40+	80+	100+	21
					Subtotal:	63

Amenity Evaluation

Points	3	9	15	21	27	Score
Stature (m)	3 to 8	9 to 14	15 to 20	21 to 26	27+	15
Visibility (km)	0.5	1	2	4	8	3
Proximity	Forest	Parkland	Group 10+	Group3+	Solitary	21
Role	Minor	Moderate	Important	Significant	Major	9
Climate	Minor	Moderate	Important	Significant	Major	9
					Subtotal:	57

Notability Evaluation

Points	3	9	15	21	27	Score
Feature	Local	District	Regional	National	International	0
Form	Local	District	Regional	National	International	0
Age 100+	Local	District	Regional	National	International	0
Association	Local	District	Regional	National	International	0
Commemoration	Local	District	Regional	National	International	0
Remnant	Local	District	Regional	National	International	0
Relict	Local	District	Regional	National	International	0
Source	Local	District	Regional	National	International	0
Rarity	Local	District	Regional	National	International	0
Endangered	Local	District	Regional	National	International	0
					Subtotal:	0

Total Points 120


Notability Comments: Note: Only trees with particular values are awarded points under the

notability evaluation criteria.

General Comments • Height (in metres): 20

Canopy Spread (in metres):

• GBH (Girth at Breast Height in metres): 3



Tree Evaluation Score Sheet

Existing Tree Number: 206

Name of Tree: Quercus robur (oaks)

Property Address: 6 Oaks Place, Te Aroha 3320

Legal Description: Lot 4 DP 35044

Assessment: 36150 Parcel: 36144

Condition Evaluation

Points	3	9	15	21	27	Score
Form	Poor	Moderate	Good	Very good	Specimen	9
Occurrence	Predominant	Common	Infrequent	Rare	Very Rare	9
Vigour/Vitality	Poor	Some	Good	Very good	Excellent	15
Function	Minor	Useful	Important	Significant	Major	9
Age (years)	10+	20+	40+	80+	100+	21
					Subtotal:	63

Amenity Evaluation

Points	3	9	15	21	27	Score
Stature (m)	3 to 8	9 to 14	15 to 20	21 to 26	27+	27
Visibility (km)	0.5	1	2	4	8	3
Proximity	Forest	Parkland	Group 10+	Group3+	Solitary	21
Role	Minor	Moderate	Important	Significant	Major	9
Climate	Minor	Moderate	Important	Significant	Major	9
					Subtotal:	69

Notability Evaluation

Points	3	9	15	21	27	Score
Feature	Local	District	Regional	National	International	0
Form	Local	District	Regional	National	International	0
Age 100+	Local	District	Regional	National	International	0
Association	Local	District	Regional	National	International	0
Commemoration	Local	District	Regional	National	International	0
Remnant	Local	District	Regional	National	International	0
Relict	Local	District	Regional	National	International	0
Source	Local	District	Regional	National	International	0
Rarity	Local	District	Regional	National	International	0
Endangered	Local	District	Regional	National	International	0
					Subtotal:	0

Total Points 132

Notability Comments: Note: Only trees with particular values are awarded points under the

notability evaluation criteria.

General Comments • Height (in metres): 20

Canopy Spread (in metres): 27

• GBH (Girth at Breast Height in metres): 3.65

Picture Reference: 206d



Tree Evaluation Score Sheet

Existing Tree Number: 206

Name of Tree: Quercus robur (Oaks)

Property Address: 6 Oaks Place, Te Aroha 3320

Lot 4 DP 35044 Legal Description:

Assessment: 36150 Parcel: 36144

Condition Evaluation

Points	3	9	15	21	27	Score
Form	Poor	Moderate	Good	Very good	Specimen	15
Occurrence	Predominant	Common	Infrequent	Rare	Very Rare	9
Vigour/Vitality	Poor	Some	Good	Very good	Excellent	15
Function	Minor	Useful	Important	Significant	Major	9
Age (years)	10+	20+	40+	80+	100+	21
					Subtotal:	69

Amenity Evaluation

Points	3	9	15	21	27	Score
Stature (m)	3 to 8	9 to 14	15 to 20	21 to 26	27+	21
Visibility (km)	0.5	1	2	4	8	9
Proximity	Forest	Parkland	Group 10+	Group3+	Solitary	21
Role	Minor	Moderate	Important	Significant	Major	15
Climate	Minor	Moderate	Important	Significant	Major	9
	•	•		•	Subtotal:	75

Notability Evaluation

Points	3	9	15	21	27	Score
Feature	Local	District	Regional	National	International	0
Form	Local	District	Regional	National	International	0
Age 100+	Local	District	Regional	National	International	0
Association	Local	District	Regional	National	International	0
Commemoration	Local	District	Regional	National	International	0
Remnant	Local	District	Regional	National	International	0
Relict	Local	District	Regional	National	International	0
Source	Local	District	Regional	National	International	0
Rarity	Local	District	Regional	National	International	0
Endangered	Local	District	Regional	National	International	0
					Subtotal:	0

Total Points 144

Note: Only trees with particular values are awarded points under the **Notability Comments:**

notability evaluation criteria.

General Comments Height (in metres): 24

Canopy Spread (in metres): 22

GBH (Girth at Breast Height in metres): 3.86

Picture Reference: 206a



Tree Evaluation Score Sheet

Existing Tree Number: 206

Name of Tree: Quercus robur (Oaks)

Property Address: 6 Oaks Place, Te Aroha 3320

Lot 4 DP 35044 Legal Description:

Assessment: 36150 Parcel: 36144

Condition Evaluation

Points	3	9	15	21	27	Score
Form	Poor	Moderate	Good	Very good	Specimen	15
Occurrence	Predominant	Common	Infrequent	Rare	Very Rare	9
Vigour/Vitality	Poor	Some	Good	Very good	Excellent	15
Function	Minor	Useful	Important	Significant	Major	9
Age (years)	10+	20+	40+	80+	100+	21
					Subtotal:	69

Amenity Evaluation

Points	3	9	15	21	27	Score
Stature (m)	3 to 8	9 to 14	15 to 20	21 to 26	27+	27
Visibility (km)	0.5	1	2	4	8	9
Proximity	Forest	Parkland	Group 10+	Group3+	Solitary	21
Role	Minor	Moderate	Important	Significant	Major	15
Climate	Minor	Moderate	Important	Significant	Major	9
				•	Subtotal:	81

Notability Evaluation

Points	3	9	15	21	27	Score
Feature	Local	District	Regional	National	International	0
Form	Local	District	Regional	National	International	0
Age 100+	Local	District	Regional	National	International	0
Association	Local	District	Regional	National	International	0
Commemoration	Local	District	Regional	National	International	0
Remnant	Local	District	Regional	National	International	0
Relict	Local	District	Regional	National	International	0
Source	Local	District	Regional	National	International	0
Rarity	Local	District	Regional	National	International	0
Endangered	Local	District	Regional	National	International	0
					Subtotal:	0

Total Points 150

Note: Only trees with particular values are awarded points under the **Notability Comments:**

notability evaluation criteria.

General Comments Height (in metres): 22

Canopy Spread (in metres): 29

GBH (Girth at Breast Height in metres): 4.37

Page 607

Picture Reference: 206b



Tree Evaluation Score Sheet

Existing Tree Number: 66

Name of Tree: Quercus robur (English Oak)

Property Address: 8 & 12 Ngutumanga Road, RD 3, Te Aroha 3393

Sec 9 Blk: XVI SD: WAITOA Legal Description:

Assessment: 4705 17289 Parcel:

Condition Evaluation

Points	3	9	15	21	27	Score
Form	Poor	Moderate	Good	Very good	Specimen	15
Occurrence	Predominant	Common	Infrequent	Rare	Very Rare	9
Vigour/Vitality	Poor	Some	Good	Very good	Excellent	15
Function	Minor	Useful	Important	Significant	Major	9
Age (years)	10+	20+	40+	80+	100+	21
					Subtotal:	69

Amenity Evaluation

Points	3	9	15	21	27	Score
Stature (m)	3 to 8	9 to 14	15 to 20	21 to 26	27+	15
Visibility (km)	0.5	1	2	4	8	3
Proximity	Forest	Parkland	Group 10+	Group3+	Solitary	15
Role	Minor	Moderate	Important	Significant	Major	9
Climate	Minor	Moderate	Important	Significant	Major	3
	•	•		•	Subtotal:	45

Notability Evaluation

Points	3	9	15	21	27	Score
Feature	Local	District	Regional	National	International	0
Form	Local	District	Regional	National	International	0
Age 100+	Local	District	Regional	National	International	0
Association	Local	District	Regional	National	International	0
Commemoration	Local	District	Regional	National	International	0
Remnant	Local	District	Regional	National	International	0
Relict	Local	District	Regional	National	International	0
Source	Local	District	Regional	National	International	0
Rarity	Local	District	Regional	National	International	0
Endangered	Local	District	Regional	National	International	0
					Subtotal:	0

Total Points 114


Note: Only trees with particular values are awarded points under the **Notability Comments:**

notability evaluation criteria.

General Comments Height (in metres): 19.3

Canopy Spread (in metres): 18 GBH (Girth at Breast Height in metres): 2.3





Tree Evaluation Score Sheet

Existing Tree Number: 66

Name of Tree: Quercus robur (English Oak)

Property Address: 8 & 12 Ngutumanga Road, RD 3, Te Aroha 3393

Legal Description: Sec 9 Blk: XVI SD: WAITOA

Assessment: 4705 Parcel: 17289

Condition Evaluation

Points	3	9	15	21	27	Score
Form	Poor	Moderate	Good	Very good	Specimen	9
Occurrence	Predominant	Common	Infrequent	Rare	Very Rare	9
Vigour/Vitality	Poor	Some	Good	Very good	Excellent	15
Function	Minor	Useful	Important	Significant	Major	9
Age (years)	10+	20+	40+	80+	100+	21
					Subtotal:	63

Amenity Evaluation

Points	3	9	15	21	27	Score
Stature (m)	3 to 8	9 to 14	15 to 20	21 to 26	27+	21
Visibility (km)	0.5	1	2	4	8	3
Proximity	Forest	Parkland	Group 10+	Group3+	Solitary	15
Role	Minor	Moderate	Important	Significant	Major	9
Climate	Minor	Moderate	Important	Significant	Major	3
		•	•	•	Subtotal:	51

Notability Evaluation

Points	3	9	15	21	27	Score
Feature	Local	District	Regional	National	International	0
Form	Local	District	Regional	National	International	0
Age 100+	Local	District	Regional	National	International	0
Association	Local	District	Regional	National	International	0
Commemoration	Local	District	Regional	National	International	0
Remnant	Local	District	Regional	National	International	0
Relict	Local	District	Regional	National	International	0
Source	Local	District	Regional	National	International	0
Rarity	Local	District	Regional	National	International	0
Endangered	Local	District	Regional	National	International	0
					Subtotal:	0

Total Points 114


Notability Comments: Note: Only trees with particular values are awarded points under the

notability evaluation criteria.

General Comments • Height (in metres): 18.9

• Canopy Spread (in metres): 23

• GBH (Girth at Breast Height in metres): 2.67



Tree Evaluation Score Sheet

Existing Tree Number: 66

Name of Tree: Quercus robur (English Oak)

Property Address: 8 & 12 Ngutumanga Road, RD 3, Te Aroha 3393

Legal Description: Sec 9 Blk: XVI SD: WAITOA

Assessment: 4705 Parcel: 17289

Condition Evaluation

Points	3	9	15	21	27	Score
Form	Poor	Moderate	Good	Very good	Specimen	9
Occurrence	Predominant	Common	Infrequent	Rare	Very Rare	9
Vigour/Vitality	Poor	Some	Good	Very good	Excellent	15
Function	Minor	Useful	Important	Significant	Major	9
Age (years)	10+	20+	40+	80+	100+	21
					Subtotal:	63

Amenity Evaluation

Points	3	9	15	21	27	Score
Stature (m)	3 to 8	9 to 14	15 to 20	21 to 26	27+	21
Visibility (km)	0.5	1	2	4	8	3
Proximity	Forest	Parkland	Group 10+	Group3+	Solitary	15
Role	Minor	Moderate	Important	Significant	Major	9
Climate	Minor	Moderate	Important	Significant	Major	3
		•	•	•	Subtotal:	51

Notability Evaluation

Points	3	9	15	21	27	Score
Feature	Local	District	Regional	National	International	0
Form	Local	District	Regional	National	International	0
Age 100+	Local	District	Regional	National	International	0
Association	Local	District	Regional	National	International	0
Commemoration	Local	District	Regional	National	International	0
Remnant	Local	District	Regional	National	International	0
Relict	Local	District	Regional	National	International	0
Source	Local	District	Regional	National	International	0
Rarity	Local	District	Regional	National	International	0
Endangered	Local	District	Regional	National	International	0
					Subtotal:	0

Total Points 114

Notability Comments: Note: Only trees with particular values are awarded points under the

notability evaluation criteria.

General Comments • Height (in metres): 21.3

Canopy Spread (in metres):

• GBH (Girth at Breast Height in metres): 3.18



Tree Evaluation Score Sheet

Existing Tree Number: 66

Name of Tree: Quercus robur (English Oak)

Property Address: 8 & 12 Ngutumanga Road, RD 3, Te Aroha 3393

Sec 9 Blk: XVI SD: WAITOA Legal Description:

Assessment: 4705 Parcel: 17289

Condition Evaluation

Points	3	9	15	21	27	Score
Form	Poor	Moderate	Good	Very good	Specimen	9
Occurrence	Predominant	Common	Infrequent	Rare	Very Rare	9
Vigour/Vitality	Poor	Some	Good	Very good	Excellent	15
Function	Minor	Useful	Important	Significant	Major	9
Age (years)	10+	20+	40+	80+	100+	21
					Subtotal:	63

Amenity Evaluation

Points	3	9	15	21	27	Score
Stature (m)	3 to 8	9 to 14	15 to 20	21 to 26	27+	21
Visibility (km)	0.5	1	2	4	8	3
Proximity	Forest	Parkland	Group 10+	Group3+	Solitary	15
Role	Minor	Moderate	Important	Significant	Major	9
Climate	Minor	Moderate	Important	Significant	Major	3
		•	•		Subtotal:	5 1

Notability Evaluation

Points	3	9	15	21	27	Score
Feature	Local	District	Regional	National	International	0
Form	Local	District	Regional	National	International	0
Age 100+	Local	District	Regional	National	International	0
Association	Local	District	Regional	National	International	0
Commemoration	Local	District	Regional	National	International	0
Remnant	Local	District	Regional	National	International	0
Relict	Local	District	Regional	National	International	0
Source	Local	District	Regional	National	International	0
Rarity	Local	District	Regional	National	International	0
Endangered	Local	District	Regional	National	International	0
					Subtotal:	0

Total Points 114

Notability Comments: Note: Only trees with particular values are awarded points under the

notability evaluation criteria.

General Comments Height (in metres): 20.7

Canopy Spread (in metres): 19

GBH (Girth at Breast Height in metres): 2.65



Tree Evaluation Score Sheet

Existing Tree Number: 66

Name of Tree: Quercus robur (English Oak)

Property Address: 8 & 12 Ngutumanga Road, RD 3, Te Aroha 3393

Legal Description: Sec 9 Blk: XVI SD: WAITOA

Assessment: 4705 Parcel: 17289

Condition Evaluation

Points	3	9	15	21	27	Score
Form	Poor	Moderate	Good	Very good	Specimen	9
Occurrence	Predominant	Common	Infrequent	Rare	Very Rare	9
Vigour/Vitality	Poor	Some	Good	Very good	Excellent	15
Function	Minor	Useful	Important	Significant	Major	9
Age (years)	10+	20+	40+	80+	100+	21
					Subtotal:	63

Amenity Evaluation

Points	3	9	15	21	27	Score
Stature (m)	3 to 8	9 to 14	15 to 20	21 to 26	27+	21
Visibility (km)	0.5	1	2	4	8	3
Proximity	Forest	Parkland	Group 10+	Group3+	Solitary	15
Role	Minor	Moderate	Important	Significant	Major	9
Climate	Minor	Moderate	Important	Significant	Major	3
	•	•	•		Subtotal:	51

Notability Evaluation

Points	3	9	15	21	27	Score
Feature	Local	District	Regional	National	International	0
Form	Local	District	Regional	National	International	0
Age 100+	Local	District	Regional	National	International	0
Association	Local	District	Regional	National	International	0
Commemoration	Local	District	Regional	National	International	0
Remnant	Local	District	Regional	National	International	0
Relict	Local	District	Regional	National	International	0
Source	Local	District	Regional	National	International	0
Rarity	Local	District	Regional	National	International	0
Endangered	Local	District	Regional	National	International	0
					Subtotal:	0

Total Points 114


Notability Comments: Note: Only trees with particular values are awarded points under the

notability evaluation criteria.

General Comments • Height (in metres): 20.8

• Canopy Spread (in metres): 24

GBH (Girth at Breast Height in metres): 2.85



Tree Evaluation Score Sheet

Existing Tree Number: 66

Name of Tree: Quercus robur (English Oak)

Property Address: 8 & 12 Ngutumanga Road, RD 3, Te Aroha 3393

Legal Description: Sec 9 Blk: XVI SD: WAITOA

Assessment: 4705 Parcel: 17289

Condition Evaluation

Points	3	9	15	21	27	Score
Form	Poor	Moderate	Good	Very good	Specimen	9
Occurrence	Predominant	Common	Infrequent	Rare	Very Rare	9
Vigour/Vitality	Poor	Some	Good	Very good	Excellent	15
Function	Minor	Useful	Important	Significant	Major	9
Age (years)	10+	20+	40+	80+	100+	21
					Subtotal:	63

Amenity Evaluation

Points	3	9	15	21	27	Score
Stature (m)	3 to 8	9 to 14	15 to 20	21 to 26	27+	21
Visibility (km)	0.5	1	2	4	8	3
Proximity	Forest	Parkland	Group 10+	Group3+	Solitary	15
Role	Minor	Moderate	Important	Significant	Major	9
Climate	Minor	Moderate	Important	Significant	Major	3
					Subtotal:	51

Notability Evaluation

Points	3	9	15	21	27	Score
Feature	Local	District	Regional	National	International	0
Form	Local	District	Regional	National	International	0
Age 100+	Local	District	Regional	National	International	0
Association	Local	District	Regional	National	International	0
Commemoration	Local	District	Regional	National	International	0
Remnant	Local	District	Regional	National	International	0
Relict	Local	District	Regional	National	International	0
Source	Local	District	Regional	National	International	0
Rarity	Local	District	Regional	National	International	0
Endangered	Local	District	Regional	National	International	0
					Subtotal:	0

Total Points 114

Notability Comments: Note: Only trees with particular values are awarded points under the

notability evaluation criteria.

General Comments • Height (in metres): 25

• Canopy Spread (in metres): 25

• GBH (Girth at Breast Height in metres): 4.02



Tree Evaluation Score Sheet

Existing Tree Number: 66

Name of Tree: Abies procera (Noble Fir)

Property Address: 8 & 12 Ngutumanga Road, RD 3, Te Aroha 3393

Legal Description: Sec 9 Blk: XVI SD: WAITOA

Assessment: 4705 Parcel: 17289

Condition Evaluation

Points	3	9	15	21	27	Score
Form	Poor	Moderate	Good	Very good	Specimen	15
Occurrence	Predominant	Common	Infrequent	Rare	Very Rare	15
Vigour/Vitality	Poor	Some	Good	Very good	Excellent	21
Function	Minor	Useful	Important	Significant	Major	9
Age (years)	10+	20+	40+	80+	100+	15
					Subtotal:	75

Amenity Evaluation

Points	3	9	15	21	27	Score
Stature (m)	3 to 8	9 to 14	15 to 20	21 to 26	27+	15
Visibility (km)	0.5	1	2	4	8	3
Proximity	Forest	Parkland	Group 10+	Group3+	Solitary	15
Role	Minor	Moderate	Important	Significant	Major	9
Climate	Minor	Moderate	Important	Significant	Major	3
	•	•		•	Subtotal:	45

Notability Evaluation

Points	3	9	15	21	27	Score
Feature	Local	District	Regional	National	International	0
Form	Local	District	Regional	National	International	0
Age 100+	Local	District	Regional	National	International	0
Association	Local	District	Regional	National	International	0
Commemoration	Local	District	Regional	National	International	0
Remnant	Local	District	Regional	National	International	0
Relict	Local	District	Regional	National	International	0
Source	Local	District	Regional	National	International	0
Rarity	Local	District	Regional	National	International	0
Endangered	Local	District	Regional	National	International	0
					Subtotal:	0

Total Points 120

Notability Comments: Note: Only trees with particular values are awarded points under the

notability evaluation criteria.

General Comments • Height (in metres): 15

Canopy Spread (in metres):

• GBH (Girth at Breast Height in metres): 2.5 @ 0.5m



Tree Evaluation Score Sheet

Existing Tree Number: 66

Name of Tree: Quercus robur (English Oak)

Property Address: 8 & 12 Ngutumanga Road, RD 3, Te Aroha 3393

Legal Description: Sec 9 Blk: XVI SD: WAITOA

Assessment: 4705 Parcel: 17289

Condition Evaluation

Points	3	9	15	21	27	Score
Form	Poor	Moderate	Good	Very good	Specimen	9
Occurrence	Predominant	Common	Infrequent	Rare	Very Rare	9
Vigour/Vitality	Poor	Some	Good	Very good	Excellent	15
Function	Minor	Useful	Important	Significant	Major	9
Age (years)	10+	20+	40+	80+	100+	21
					Subtotal:	63

Amenity Evaluation

Points	3	9	15	21	27	Score
Stature (m)	3 to 8	9 to 14	15 to 20	21 to 26	27+	27
Visibility (km)	0.5	1	2	4	8	3
Proximity	Forest	Parkland	Group 10+	Group3+	Solitary	15
Role	Minor	Moderate	Important	Significant	Major	9
Climate	Minor	Moderate	Important	Significant	Major	3
					Subtotal:	57

Notability Evaluation

Points	3	9	15	21	27	Score
Feature	Local	District	Regional	National	International	0
Form	Local	District	Regional	National	International	0
Age 100+	Local	District	Regional	National	International	0
Association	Local	District	Regional	National	International	0
Commemoration	Local	District	Regional	National	International	0
Remnant	Local	District	Regional	National	International	0
Relict	Local	District	Regional	National	International	0
Source	Local	District	Regional	National	International	0
Rarity	Local	District	Regional	National	International	0
Endangered	Local	District	Regional	National	International	0
					Subtotal:	0

Total Points 120

Notability Comments: Note: Only trees with particular values are awarded points under the

notability evaluation criteria.

General Comments • Height (in metres): 27

Canopy Spread (in metres): 26

• GBH (Girth at Breast Height in metres): 4.33



Tree Evaluation Score Sheet

Existing Tree Number: 66

Name of Tree: Quercus robur (English Oak)

Property Address: 8 & 12 Ngutumanga Road, RD 3, Te Aroha 3393

Legal Description: Sec 9 Blk: XVI SD: WAITOA

Assessment: 4705 Parcel: 17289

Condition Evaluation

Points	3	9	15	21	27	Score
Form	Poor	Moderate	Good	Very good	Specimen	15
Occurrence	Predominant	Common	Infrequent	Rare	Very Rare	9
Vigour/Vitality	Poor	Some	Good	Very good	Excellent	15
Function	Minor	Useful	Important	Significant	Major	9
Age (years)	10+	20+	40+	80+	100+	21
					Subtotal:	69

Amenity Evaluation

Points	3	9	15	21	27	Score
Stature (m)	3 to 8	9 to 14	15 to 20	21 to 26	27+	27
Visibility (km)	0.5	1	2	4	8	3
Proximity	Forest	Parkland	Group 10+	Group3+	Solitary	15
Role	Minor	Moderate	Important	Significant	Major	9
Climate	Minor	Moderate	Important	Significant	Major	3
				•	Subtotal:	57

Notability Evaluation

Points	3	9	15	21	27	Score
Feature	Local	District	Regional	National	International	0
Form	Local	District	Regional	National	International	0
Age 100+	Local	District	Regional	National	International	0
Association	Local	District	Regional	National	International	0
Commemoration	Local	District	Regional	National	International	0
Remnant	Local	District	Regional	National	International	0
Relict	Local	District	Regional	National	International	0
Source	Local	District	Regional	National	International	0
Rarity	Local	District	Regional	National	International	0
Endangered	Local	District	Regional	National	International	0
					Subtotal:	0

Total Points 126

Notability Comments: Note: Only trees with particular values are awarded points under the

notability evaluation criteria.


General Comments • Height (in metres): 21.25

Canopy Spread (in metres): 27GBH (Girth at Breast Height in metres): 3.2

Page 625



Picture Reference: 66b



Tree Evaluation Score Sheet

Existing Tree Number: 66

Name of Tree: Quercus robur (English Oak)

Property Address: 8 & 12 Ngutumanga Road, RD 3, Te Aroha 3393

Sec 9 Blk: XVI SD: WAITOA Legal Description:

Assessment: 4705 Parcel: 17289

Condition Evaluation

Points	3	9	15	21	27	Score
Form	Poor	Moderate	Good	Very good	Specimen	15
Occurrence	Predominant	Common	Infrequent	Rare	Very Rare	9
Vigour/Vitality	Poor	Some	Good	Very good	Excellent	15
Function	Minor	Useful	Important	Significant	Major	9
Age (years)	10+	20+	40+	80+	100+	21
					Subtotal:	69

Amenity Evaluation

Points	3	9	15	21	27	Score
Stature (m)	3 to 8	9 to 14	15 to 20	21 to 26	27+	27
Visibility (km)	0.5	1	2	4	8	3
Proximity	Forest	Parkland	Group 10+	Group3+	Solitary	15
Role	Minor	Moderate	Important	Significant	Major	9
Climate	Minor	Moderate	Important	Significant	Major	3
				•	Subtotal:	57

Notability Evaluation

Points	3	9	15	21	27	Score
Feature	Local	District	Regional	National	International	0
Form	Local	District	Regional	National	International	0
Age 100+	Local	District	Regional	National	International	0
Association	Local	District	Regional	National	International	0
Commemoration	Local	District	Regional	National	International	0
Remnant	Local	District	Regional	National	International	0
Relict	Local	District	Regional	National	International	0
Source	Local	District	Regional	National	International	0
Rarity	Local	District	Regional	National	International	0
Endangered	Local	District	Regional	National	International	0
					Subtotal:	0


Total Points 126

Notability Comments: Note: Only trees with particular values are awarded points under the

notability evaluation criteria.

General Comments Height (in metres): 19.5 Canopy Spread (in metres): 27

GBH (Girth at Breast Height in metres): 3.68 @ 1m



Tree Evaluation Score Sheet

Existing Tree Number: 66

Name of Tree: Quercus robur (English Oak)

Property Address: 8 & 12 Ngutumanga Road, RD 3, Te Aroha 3393

Legal Description: Sec 9 Blk: XVI SD: WAITOA

Assessment: 4705 Parcel: 17289

Condition Evaluation

Points	3	9	15	21	27	Score
Form	Poor	Moderate	Good	Very good	Specimen	15
Occurrence	Predominant	Common	Infrequent	Rare	Very Rare	9
Vigour/Vitality	Poor	Some	Good	Very good	Excellent	15
Function	Minor	Useful	Important	Significant	Major	9
Age (years)	10+	20+	40+	80+	100+	21
					Subtotal:	69

Amenity Evaluation

Points	3	9	15	21	27	Score
Stature (m)	3 to 8	9 to 14	15 to 20	21 to 26	27+	27
Visibility (km)	0.5	1	2	4	8	3
Proximity	Forest	Parkland	Group 10+	Group3+	Solitary	15
Role	Minor	Moderate	Important	Significant	Major	9
Climate	Minor	Moderate	Important	Significant	Major	3
	•	•	•		Subtotal:	57

Notability Evaluation

Points	3	9	15	21	27	Score
Feature	Local	District	Regional	National	International	0
Form	Local	District	Regional	National	International	0
Age 100+	Local	District	Regional	National	International	0
Association	Local	District	Regional	National	International	0
Commemoration	Local	District	Regional	National	International	0
Remnant	Local	District	Regional	National	International	0
Relict	Local	District	Regional	National	International	0
Source	Local	District	Regional	National	International	0
Rarity	Local	District	Regional	National	International	0
Endangered	Local	District	Regional	National	International	0
					Subtotal:	0

Total Points 126


Notability Comments: Note: Only trees with particular values are awarded points under the

notability evaluation criteria.

General Comments • Height (in metres): 20.5

• Canopy Spread (in metres): 27

• GBH (Girth at Breast Height in metres): 3.63



Tree Evaluation Score Sheet

Existing Tree Number: 66

Name of Tree: Quercus robur (English Oak)

Property Address: 8 & 12 Ngutumanga Road, RD 3, Te Aroha 3393

Legal Description: Sec 9 Blk: XVI SD: WAITOA

Assessment: 4705 Parcel: 17289

Condition Evaluation

Points	3	9	15	21	27	Score
Form	Poor	Moderate	Good	Very good	Specimen	15
Occurrence	Predominant	Common	Infrequent	Rare	Very Rare	9
Vigour/Vitality	Poor	Some	Good	Very good	Excellent	15
Function	Minor	Useful	Important	Significant	Major	9
Age (years)	10+	20+	40+	80+	100+	21
					Subtotal:	69

Amenity Evaluation

Points	3	9	15	21	27	Score
Stature (m)	3 to 8	9 to 14	15 to 20	21 to 26	27+	27
Visibility (km)	0.5	1	2	4	8	3
Proximity	Forest	Parkland	Group 10+	Group3+	Solitary	15
Role	Minor	Moderate	Important	Significant	Major	9
Climate	Minor	Moderate	Important	Significant	Major	3
		•	•		Subtotal:	57

Notability Evaluation

Points	3	9	15	21	27	Score
Feature	Local	District	Regional	National	International	0
Form	Local	District	Regional	National	International	0
Age 100+	Local	District	Regional	National	International	0
Association	Local	District	Regional	National	International	0
Commemoration	Local	District	Regional	National	International	0
Remnant	Local	District	Regional	National	International	0
Relict	Local	District	Regional	National	International	0
Source	Local	District	Regional	National	International	0
Rarity	Local	District	Regional	National	International	0
Endangered	Local	District	Regional	National	International	0
					Subtotal:	0

Total Points 126


Notability Comments: Note: Only trees with particular values are awarded points under the

notability evaluation criteria.

General Comments • Height (in metres): 17.76

• Canopy Spread (in metres): 27

• GBH (Girth at Breast Height in metres): 2.22



Tree Evaluation Score Sheet

Existing Tree Number: 66

Name of Tree: Quercus robur (English Oak)

Property Address: 8 & 12 Ngutumanga Road, RD 3, Te Aroha 3393

Legal Description: Sec 9 Blk: XVI SD: WAITOA

Assessment: 4705 Parcel: 17289

Condition Evaluation

Points	3	9	15	21	27	Score
Form	Poor	Moderate	Good	Very good	Specimen	15
Occurrence	Predominant	Common	Infrequent	Rare	Very Rare	9
Vigour/Vitality	Poor	Some	Good	Very good	Excellent	15
Function	Minor	Useful	Important	Significant	Major	9
Age (years)	10+	20+	40+	80+	100+	21
					Subtotal:	69

Amenity Evaluation

Points	3	9	15	21	27	Score
Stature (m)	3 to 8	9 to 14	15 to 20	21 to 26	27+	27
Visibility (km)	0.5	1	2	4	8	3
Proximity	Forest	Parkland	Group 10+	Group3+	Solitary	15
Role	Minor	Moderate	Important	Significant	Major	9
Climate	Minor	Moderate	Important	Significant	Major	3
					Subtotal:	57

Notability Evaluation

Points	3	9	15	21	27	Score
Feature	Local	District	Regional	National	International	0
Form	Local	District	Regional	National	International	0
Age 100+	Local	District	Regional	National	International	0
Association	Local	District	Regional	National	International	0
Commemoration	Local	District	Regional	National	International	0
Remnant	Local	District	Regional	National	International	0
Relict	Local	District	Regional	National	International	0
Source	Local	District	Regional	National	International	0
Rarity	Local	District	Regional	National	International	0
Endangered	Local	District	Regional	National	International	0
					Subtotal:	0

Total Points 126

Notability Comments: Note: Only trees with particular values are awarded points under the

notability evaluation criteria.

General Comments • Height (in metres): 20.33

• Canopy Spread (in metres): 27



Tree Evaluation Score Sheet

Existing Tree Number: 66

Name of Tree: Quercus robur (English Oak)

Property Address: 8 & 12 Ngutumanga Road, RD 3, Te Aroha 3393

Legal Description: Sec 9 Blk: XVI SD: WAITOA

Assessment: 4705 Parcel: 17289

Condition Evaluation

Points	3	9	15	21	27	Score
Form	Poor	Moderate	Good	Very good	Specimen	15
Occurrence	Predominant	Common	Infrequent	Rare	Very Rare	9
Vigour/Vitality	Poor	Some	Good	Very good	Excellent	15
Function	Minor	Useful	Important	Significant	Major	9
Age (years)	10+	20+	40+	80+	100+	21
					Subtotal:	69

Amenity Evaluation

Points	3	9	15	21	27	Score
Stature (m)	3 to 8	9 to 14	15 to 20	21 to 26	27+	27
Visibility (km)	0.5	1	2	4	8	3
Proximity	Forest	Parkland	Group 10+	Group3+	Solitary	15
Role	Minor	Moderate	Important	Significant	Major	9
Climate	Minor	Moderate	Important	Significant	Major	3
	•	•	•	•	Subtotal:	57

Notability Evaluation

Points	3	9	15	21	27	Score
Feature	Local	District	Regional	National	International	0
Form	Local	District	Regional	National	International	0
Age 100+	Local	District	Regional	National	International	0
Association	Local	District	Regional	National	International	0
Commemoration	Local	District	Regional	National	International	0
Remnant	Local	District	Regional	National	International	0
Relict	Local	District	Regional	National	International	0
Source	Local	District	Regional	National	International	0
Rarity	Local	District	Regional	National	International	0
Endangered	Local	District	Regional	National	International	0
					Subtotal:	0

Total Points 126


Notability Comments: Note: Only trees with particular values are awarded points under the

notability evaluation criteria.

General Comments • Height (in metres): 20.2

• Canopy Spread (in metres): 27

Picture Reference: 66g



Tree Evaluation Score Sheet

Existing Tree Number: 66

Name of Tree: Quercus robur (English Oak)

Property Address: 8 & 12 Ngutumanga Road, RD 3, Te Aroha 3393

Legal Description: Sec 9 Blk: XVI SD: WAITOA

Assessment: 4705 Parcel: 17289

Condition Evaluation

Points	3	9	15	21	27	Score
Form	Poor	Moderate	Good	Very good	Specimen	15
Occurrence	Predominant	Common	Infrequent	Rare	Very Rare	9
Vigour/Vitality	Poor	Some	Good	Very good	Excellent	15
Function	Minor	Useful	Important	Significant	Major	9
Age (years)	10+	20+	40+	80+	100+	21
					Subtotal:	69

Amenity Evaluation

Points	3	9	15	21	27	Score
Stature (m)	3 to 8	9 to 14	15 to 20	21 to 26	27+	27
Visibility (km)	0.5	1	2	4	8	3
Proximity	Forest	Parkland	Group 10+	Group3+	Solitary	15
Role	Minor	Moderate	Important	Significant	Major	9
Climate	Minor	Moderate	Important	Significant	Major	3
					Subtotal:	57

Notability Evaluation

Points	3	9	15	21	27	Score
Feature	Local	District	Regional	National	International	0
Form	Local	District	Regional	National	International	0
Age 100+	Local	District	Regional	National	International	0
Association	Local	District	Regional	National	International	0
Commemoration	Local	District	Regional	National	International	0
Remnant	Local	District	Regional	National	International	0
Relict	Local	District	Regional	National	International	0
Source	Local	District	Regional	National	International	0
Rarity	Local	District	Regional	National	International	0
Endangered	Local	District	Regional	National	International	0
	_		_		Subtotal:	0


Total Points 126

Notability Comments: Note: Only trees with particular values are awarded points under the

notability evaluation criteria.

General Comments • Height (in metres): 21.48

• Canopy Spread (in metres): 30



Tree Evaluation Score Sheet

Existing Tree Number: 66

Name of Tree: Pseudotsuga menziesii (Douglas Fir)

8 & 12 Ngutumanga Road, RD 3, Te Aroha 3393 Property Address:

Sec 9 Blk: XVI SD: WAITOA Legal Description:

Assessment: 4705 Parcel: 17289

Condition Evaluation

Points	3	9	15	21	27	Score
Form	Poor	Moderate	Good	Very good	Specimen	9
Occurrence	Predominant	Common	Infrequent	Rare	Very Rare	15
Vigour/Vitality	Poor	Some	Good	Very good	Excellent	21
Function	Minor	Useful	Important	Significant	Major	9
Age (years)	10+	20+	40+	80+	100+	21
					Subtotal:	75

Amenity Evaluation

Points	3	9	15	21	27	Score
Stature (m)	3 to 8	9 to 14	15 to 20	21 to 26	27+	15
Visibility (km)	0.5	1	2	4	8	3
Proximity	Forest	Parkland	Group 10+	Group3+	Solitary	15
Role	Minor	Moderate	Important	Significant	Major	15
Climate	Minor	Moderate	Important	Significant	Major	3
	•	•		•	Subtotal:	51

Notability Evaluation

Points	3	9	15	21	27	Score
Feature	Local	District	Regional	National	International	0
Form	Local	District	Regional	National	International	0
Age 100+	Local	District	Regional	National	International	0
Association	Local	District	Regional	National	International	0
Commemoration	Local	District	Regional	National	International	0
Remnant	Local	District	Regional	National	International	0
Relict	Local	District	Regional	National	International	0
Source	Local	District	Regional	National	International	0
Rarity	Local	District	Regional	National	International	0
Endangered	Local	District	Regional	National	International	0
					Subtotal:	0

Total Points 126


Note: Only trees with particular values are awarded points under the **Notability Comments:**

notability evaluation criteria.

General Comments Height (in metres): 20.74

Canopy Spread (in metres): 23 GBH (Girth at Breast Height in metres): 3.07





Tree Evaluation Score Sheet

Existing Tree Number: 66

Name of Tree: Podocarpus totara (Totara)

Property Address: 8 & 12 Ngutumanga Road, RD 3, Te Aroha 3393

Legal Description: Sec 9 Blk: XVI SD: WAITOA

Assessment: 4705 Parcel: 17289

Condition Evaluation

Points	3	9	15	21	27	Score
Form	Poor	Moderate	Good	Very good	Specimen	15
Occurrence	Predominant	Common	Infrequent	Rare	Very Rare	15
Vigour/Vitality	Poor	Some	Good	Very good	Excellent	15
Function	Minor	Useful	Important	Significant	Major	9
Age (years)	10+	20+	40+	80+	100+	21
					Subtotal:	75

Amenity Evaluation

Points	3	9	15	21	27	Score
Stature (m)	3 to 8	9 to 14	15 to 20	21 to 26	27+	15
Visibility (km)	0.5	1	2	4	8	3
Proximity	Forest	Parkland	Group 10+	Group3+	Solitary	21
Role	Minor	Moderate	Important	Significant	Major	15
Climate	Minor	Moderate	Important	Significant	Major	3
		•		•	Subtotal:	57

Notability Evaluation

Points	3	9	15	21	27	Score
Feature	Local	District	Regional	National	International	0
Form	Local	District	Regional	National	International	0
Age 100+	Local	District	Regional	National	International	0
Association	Local	District	Regional	National	International	0
Commemoration	Local	District	Regional	National	International	0
Remnant	Local	District	Regional	National	International	0
Relict	Local	District	Regional	National	International	0
Source	Local	District	Regional	National	International	0
Rarity	Local	District	Regional	National	International	0
Endangered	Local	District	Regional	National	International	0
					Subtotal:	0

Total Points 132

Notability Comments: Note: Only trees with particular values are awarded points under the

notability evaluation criteria.

General Comments • Height (in metres): 16.4

• Canopy Spread (in metres): 16

• GBH (Girth at Breast Height in metres): 3.92



Tree Evaluation Score Sheet

Existing Tree Number: 66

Name of Tree: Pseudotsuga menziesii (Douglas Fir)

Property Address: 8 & 12 Ngutumanga Road, RD 3, Te Aroha 3393

Legal Description: Sec 9 Blk: XVI SD: WAITOA

Assessment: 4705 Parcel: 17289

Condition Evaluation

Points	3	9	15	21	27	Score
Form	Poor	Moderate	Good	Very good	Specimen	15
Occurrence	Predominant	Common	Infrequent	Rare	Very Rare	15
Vigour/Vitality	Poor	Some	Good	Very good	Excellent	21
Function	Minor	Useful	Important	Significant	Major	9
Age (years)	10+	20+	40+	80+	100+	21
	•		-		Subtotal:	81

Amenity Evaluation

Points	3	9	15	21	27	Score
Stature (m)	3 to 8	9 to 14	15 to 20	21 to 26	27+	15
Visibility (km)	0.5	1	2	4	8	3
Proximity	Forest	Parkland	Group 10+	Group3+	Solitary	15
Role	Minor	Moderate	Important	Significant	Major	15
Climate	Minor	Moderate	Important	Significant	Major	3
		•	•	•	Subtotal:	51

Notability Evaluation

Points	3	9	15	21	27	Score
Feature	Local	District	Regional	National	International	0
Form	Local	District	Regional	National	International	0
Age 100+	Local	District	Regional	National	International	0
Association	Local	District	Regional	National	International	0
Commemoration	Local	District	Regional	National	International	0
Remnant	Local	District	Regional	National	International	0
Relict	Local	District	Regional	National	International	0
Source	Local	District	Regional	National	International	0
Rarity	Local	District	Regional	National	International	0
Endangered	Local	District	Regional	National	International	0
					Subtotal:	0


Total Points 132

Notability Comments: Note: Only trees with particular values are awarded points under the

notability evaluation criteria.

General Comments • Height (in metres): 20.13

• Canopy Spread (in metres): 15



Tree Evaluation Score Sheet

Existing Tree Number: 66

Name of Tree: Pseudotsuga menziesii (Douglas Fir)

Property Address: 8 & 12 Ngutumanga Road, RD 3, Te Aroha 3393

Legal Description: Sec 9 Blk: XVI SD: WAITOA

Assessment: 4705 Parcel: 17289

Condition Evaluation

Points	3	9	15	21	27	Score
Form	Poor	Moderate	Good	Very good	Specimen	15
Occurrence	Predominant	Common	Infrequent	Rare	Very Rare	15
Vigour/Vitality	Poor	Some	Good	Very good	Excellent	15
Function	Minor	Useful	Important	Significant	Major	9
Age (years)	10+	20+	40+	80+	100+	21
					Subtotal:	75

Amenity Evaluation

Points	3	9	15	21	27	Score
Stature (m)	3 to 8	9 to 14	15 to 20	21 to 26	27+	21
Visibility (km)	0.5	1	2	4	8	3
Proximity	Forest	Parkland	Group 10+	Group3+	Solitary	15
Role	Minor	Moderate	Important	Significant	Major	15
Climate	Minor	Moderate	Important	Significant	Major	3
					Subtotal:	57

Notability Evaluation

Points	3	9	15	21	27	Score
Feature	Local	District	Regional	National	International	0
Form	Local	District	Regional	National	International	0
Age 100+	Local	District	Regional	National	International	0
Association	Local	District	Regional	National	International	0
Commemoration	Local	District	Regional	National	International	0
Remnant	Local	District	Regional	National	International	0
Relict	Local	District	Regional	National	International	0
Source	Local	District	Regional	National	International	0
Rarity	Local	District	Regional	National	International	0
Endangered	Local	District	Regional	National	International	0
	<u> </u>		_	_	Subtotal:	0

Total Points 132


Notability Comments: Note: Only trees with particular values are awarded points under the

notability evaluation criteria.

General Comments • Height (in metres): 22.29

• Canopy Spread (in metres): 12

• GBH (Girth at Breast Height in metres): 3



Tree Evaluation Score Sheet

Existing Tree Number: 66

Name of Tree: Pseudotsuga menziesii (sss)

Property Address: 8 & 12 Ngutumanga Road, RD 3, Te Aroha 3393

Legal Description: Sec 9 Blk: XVI SD: WAITOA

Assessment: 4705 Parcel: 17289

Condition Evaluation

Points	3	9	15	21	27	Score
Form	Poor	Moderate	Good	Very good	Specimen	15
Occurrence	Predominant	Common	Infrequent	Rare	Very Rare	15
Vigour/Vitality	Poor	Some	Good	Very good	Excellent	15
Function	Minor	Useful	Important	Significant	Major	9
Age (years)	10+	20+	40+	80+	100+	21
					Subtotal:	75

Amenity Evaluation

Points	3	9	15	21	27	Score
Stature (m)	3 to 8	9 to 14	15 to 20	21 to 26	27+	21
Visibility (km)	0.5	1	2	4	8	3
Proximity	Forest	Parkland	Group 10+	Group3+	Solitary	15
Role	Minor	Moderate	Important	Significant	Major	15
Climate	Minor	Moderate	Important	Significant	Major	3
					Subtotal:	57

Notability Evaluation

Points	3	9	15	21	27	Score
Feature	Local	District	Regional	National	International	0
Form	Local	District	Regional	National	International	0
Age 100+	Local	District	Regional	National	International	0
Association	Local	District	Regional	National	International	0
Commemoration	Local	District	Regional	National	International	0
Remnant	Local	District	Regional	National	International	0
Relict	Local	District	Regional	National	International	0
Source	Local	District	Regional	National	International	0
Rarity	Local	District	Regional	National	International	0
Endangered	Local	District	Regional	National	International	0
					Subtotal:	0

Total Points 132

Notability Comments: Note: Only trees with particular values are awarded points under the

notability evaluation criteria.

General Comments • Height (in metres): 22.7

• Canopy Spread (in metres): 17



Tree Evaluation Score Sheet

Existing Tree Number: 66

Name of Tree: Quercus robur (English Oak)

Property Address: 8 & 12 Ngutumanga Road, RD 3, Te Aroha 3393

Legal Description: Sec 9 Blk: XVI SD: WAITOA

Assessment: 4705 Parcel: 17289

Condition Evaluation

Points	3	9	15	21	27	Score
Form	Poor	Moderate	Good	Very good	Specimen	15
Occurrence	Predominant	Common	Infrequent	Rare	Very Rare	9
Vigour/Vitality	Poor	Some	Good	Very good	Excellent	15
Function	Minor	Useful	Important	Significant	Major	9
Age (years)	10+	20+	40+	80+	100+	21
					Subtotal:	69

Amenity Evaluation

Points	3	9	15	21	27	Score
Stature (m)	3 to 8	9 to 14	15 to 20	21 to 26	27+	21
Visibility (km)	0.5	1	2	4	8	3
Proximity	Forest	Parkland	Group 10+	Group3+	Solitary	21
Role	Minor	Moderate	Important	Significant	Major	21
Climate	Minor	Moderate	Important	Significant	Major	3
				•	Subtotal:	69

Notability Evaluation

Points	3	9	15	21	27	Score
Feature	Local	District	Regional	National	International	0
Form	Local	District	Regional	National	International	0
Age 100+	Local	District	Regional	National	International	0
Association	Local	District	Regional	National	International	0
Commemoration	Local	District	Regional	National	International	0
Remnant	Local	District	Regional	National	International	0
Relict	Local	District	Regional	National	International	0
Source	Local	District	Regional	National	International	0
Rarity	Local	District	Regional	National	International	0
Endangered	Local	District	Regional	National	International	0
					Subtotal:	0

Total Points 138

Notability Comments: Note: Only trees with particular values are awarded points under the

notability evaluation criteria.

General Comments • Height (in metres): 17.8

• Canopy Spread (in metres): 24

Picture Reference: 66p



Tree Evaluation Score Sheet

Existing Tree Number: 66

Name of Tree: Pseudotsuga menziesii (Douglas Fir)

Property Address: 8 & 12 Ngutumanga Road, RD 3, Te Aroha 3393

Legal Description: Sec 9 Blk: XVI SD: WAITOA

Assessment: 4705 Parcel: 17289

Condition Evaluation

Points	3	9	15	21	27	Score
Form	Poor	Moderate	Good	Very good	Specimen	15
Occurrence	Predominant	Common	Infrequent	Rare	Very Rare	15
Vigour/Vitality	Poor	Some	Good	Very good	Excellent	21
Function	Minor	Useful	Important	Significant	Major	9
Age (years)	10+	20+	40+	80+	100+	21
		-	-	•	Subtotal:	81

Amenity Evaluation

Points	3	9	15	21	27	Score
Stature (m)	3 to 8	9 to 14	15 to 20	21 to 26	27+	21
Visibility (km)	0.5	1	2	4	8	3
Proximity	Forest	Parkland	Group 10+	Group3+	Solitary	15
Role	Minor	Moderate	Important	Significant	Major	15
Climate	Minor	Moderate	Important	Significant	Major	3
					Subtotal:	57

Notability Evaluation

Points	3	9	15	21	27	Score
Feature	Local	District	Regional	National	International	0
Form	Local	District	Regional	National	International	0
Age 100+	Local	District	Regional	National	International	0
Association	Local	District	Regional	National	International	0
Commemoration	Local	District	Regional	National	International	0
Remnant	Local	District	Regional	National	International	0
Relict	Local	District	Regional	National	International	0
Source	Local	District	Regional	National	International	0
Rarity	Local	District	Regional	National	International	0
Endangered	Local	District	Regional	National	International	0
					Subtotal:	0


Total Points 138

Notability Comments: Note: Only trees with particular values are awarded points under the

notability evaluation criteria.

General Comments • Height (in metres): 22.8

Canopy Spread (in metres):



Tree Evaluation Score Sheet

Existing Tree Number: 41

Name of Tree: Quercus robur (English Oaks)

Property Address: 97 & 169 Eastport Road, RD 3, Te Aroha Legal Description: Part Lot 30 DP 4443 & Lot 29 DP 4443

Assessment: 43106 & 43105 Parcel: 28682 & 17947

matamata piako district council

Condition Evaluation

Points	3	9	15	21	27	Score
Form	Poor	Moderate	Good	Very good	Specimen	15
Occurrence	Predominant	Common	Infrequent	Rare	Very Rare	9
Vigour/Vitality	Poor	Some	Good	Very good	Excellent	15
Function	Minor	Useful	Important	Significant	Major	15
Age (years)	10+	20+	40+	80+	100+	15
			-		Subtotal:	69

Amenity Evaluation

Points	3	9	15	21	27	Score
Stature (m)	3 to 8	9 to 14	15 to 20	21 to 26	27+	27
Visibility (km)	0.5	1	2	4	8	9
Proximity	Forest	Parkland	Group 10+	Group3+	Solitary	15
Role	Minor	Moderate	Important	Significant	Major	21
Climate	Minor	Moderate	Important	Significant	Major	15
					Subtotal:	87

Notability Evaluation

Points	3	9	15	21	27	Score
Feature	Local	District	Regional	National	International	0
Form	Local	District	Regional	National	International	0
Age 100+	Local	District	Regional	National	International	0
Association	Local	District	Regional	National	International	0
Commemoration	Local	District	Regional	National	International	0
Remnant	Local	District	Regional	National	International	0
Relict	Local	District	Regional	National	International	0
Source	Local	District	Regional	National	International	0
Rarity	Local	District	Regional	National	International	0
Endangered	Local	District	Regional	National	International	0
	_			<u> </u>	Subtotal:	0

Total Points 156

Notability Comments: Note: Only trees with particular values are awarded points under the

notability evaluation criteria.

General Comments • Height (in metres): 20

• Canopy Spread (in metres): 18

• GBH (Girth at Breast Height in metres): 3.07

Picture Reference: 41



Tree Evaluation Score Sheet

Existing Tree Number: 31/2

Name of Tree: Ulmus procera (Elm)

Property Address: 985 No1 Road, RD 1, Waitoa Legal Description: PSc 12 Blk XI SD WAITOA

Assessment: 5212 Parcel: 17796

Condition Evaluation

Points	3	9	15	21	27	Score
Form	Poor	Moderate	Good	Very good	Specimen	15
Occurrence	Predominant	Common	Infrequent	Rare	Very Rare	15
Vigour/Vitality	Poor	Some	Good	Very good	Excellent	15
Function	Minor	Useful	Important	Significant	Major	9
Age (years)	10+	20+	40+	80+	100+	21
					Subtotal:	75

Amenity Evaluation

Points	3	9	15	21	27	Score
Stature (m)	3 to 8	9 to 14	15 to 20	21 to 26	27+	27
Visibility (km)	0.5	1	2	4	8	9
Proximity	Forest	Parkland	Group 10+	Group3+	Solitary	15
Role	Minor	Moderate	Important	Significant	Major	15
Climate	Minor	Moderate	Important	Significant	Major	9
					Subtotal:	75

Notability Evaluation

Points	3	9	15	21	27	Score
Feature	Local	District	Regional	National	International	3
Form	Local	District	Regional	National	International	0
Age 100+	Local	District	Regional	National	International	0
Association	Local	District	Regional	National	International	0
Commemoration	Local	District	Regional	National	International	0
Remnant	Local	District	Regional	National	International	0
Relict	Local	District	Regional	National	International	0
Source	Local	District	Regional	National	International	0
Rarity	Local	District	Regional	National	International	0
Endangered	Local	District	Regional	National	International	0
					Subtotal:	3

Total Points 153

Notability Comments: Note: Only trees with particular values are awarded points under the

notability evaluation criteria. A very large specimen.

General Comments

• Height (in metres): 23

• Canopy Spread (in metres): 27

GBH (Girth at Breast Height in metres): 4.7 @500mm

Page 655





Tree Evaluation Score Sheet

Existing Tree Number: NA

Name of Tree: Sequoiadendron gigantium (Giant

Redwood)

35 Burgess Street, Te Aroha Property Address:

Legal Description: Lot 1 DPS 61248

Assessment: 7384 Parcel: 19968

Condition Evaluation

Points	3	9	15	21	27	Score
Form	Poor	Moderate	Good	Very good	Specimen	15
Occurrence	Predominant	Common	Infrequent	Rare	Very Rare	15
Vigour/Vitality	Poor	Some	Good	Very good	Excellent	15
Function	Minor	Useful	Important	Significant	Major	9
Age (years)	10+	20+	40+	80+	100+	15
	-	-	-	-	Subtotal:	69

Amenity Evaluation

Points	3	9	15	21	27	Score
Stature (m)	3 to 8	9 to 14	15 to 20	21 to 26	27+	27
Visibility (km)	0.5	1	2	4	8	9
Proximity	Forest	Parkland	Group 10+	Group3+	Solitary	21
Role	Minor	Moderate	Important	Significant	Major	21
Climate	Minor	Moderate	Important	Significant	Major	3
	•	•	•	•	Subtotal:	81

Notability Evaluation

Points	3	9	15	21	27	Score
Feature	Local	District	Regional	National	International	3
Form	Local	District	Regional	National	International	0
Age 100+	Local	District	Regional	National	International	0
Association	Local	District	Regional	National	International	0
Commemoration	Local	District	Regional	National	International	0
Remnant	Local	District	Regional	National	International	0
Relict	Local	District	Regional	National	International	0
Source	Local	District	Regional	National	International	0
Rarity	Local	District	Regional	National	International	0
Endangered	Local	District	Regional	National	International	0
	•	•	•	•	Subtotal:	3

Total Points 153

Notability Comments: Note: Only trees with particular values are awarded points under the

> notability evaluation criteria. Largest specimen in Te Aroha.

General Comments Height (in metres): 25

Canopy Spread (in metres):

GBH (Girth at Breast Height in metres): 4.91



Additional STEM Assessments as a result of Notification

Tree Evaluation Score Sheet

Existing Tree Number: None

Name of Tree: Quercus robur (English Oak)
Property Address: 305 Walton Road, RD 1, Walton

Legal Description: Part Lot 3 DP 3403

Assessment: 6731 Parcel: 28116

Condition Evaluation

Points	3	9	15	21	27	Score
Form	Poor	Moderate	Good	Very good	Specimen	15
Occurrence	Predominant	Common	Infrequent	Rare	Very Rare	9
Vigour/Vitality	Poor	Some	Good	Very good	Excellent	15
Function	Minor	Useful	Important	Significant	Major	9
Age (years)	10+	20+	40+	80+	100+	21
					Subtotal:	69

Amenity Evaluation

Points	3	9	15	21	27	Score
Stature (m)	3 to 8	9 to 14	15 to 20	21 to 26	27+	21
Visibility (km)	0.5	1	2	4	8	3
Proximity	Forest	Parkland	Group 10+	Group 3+	Solitary	15
Role	Minor	Moderate	Important	Significant	Major	9
Climate	Minor	Moderate	Important	Significant	Major	9
	•	•		•	Subtotal:	57

Notability Evaluation

Points	3	9	15	21	27	Score
Feature	Local	District	Regional	National	International	0
Form	Local	District	Regional	National	International	0
Age 100+	Local	District	Regional	National	International	0
Association	Local	District	Regional	National	International	0
Commemoration	Local	District	Regional	National	International	0
Remnant	Local	District	Regional	National	International	0
Relict	Local	District	Regional	National	International	0
Source	Local	District	Regional	National	International	0
Rarity	Local	District	Regional	National	International	0
Endangered	Local	District	Regional	National	International	0
					Subtotal:	0

Total Points 126

Notability Comments: Note: Only trees with particular values are awarded points under the

notability evaluation criteria.

General Comments • Height (in metres): 21.1

• Canopy Spread (in metres): 23

• GBH (Girth at Breast Height in metres): 4.3

•

matamata

Tree Evaluation Score Sheet

Existing Tree Number: None



Name of Tree: Quercus robur (English Oak)
Property Address: 102 Whitaker Street, Te Aroha
Legal Description: Section 16 Block IX SD AROHA

Assessment: 8153 Parcel: 38658

Condition Evaluation

Points	3	9	15	21	27	Score
Form	Poor	Moderate	Good	Very good	Specimen	15
Occurrence	Predominant	Common	Infrequent	Rare	Very Rare	9
Vigour/Vitality	Poor	Some	Good	Very good	Excellent	15
Function	Minor	Useful	Important	Significant	Major	9
Age (years)	10+	20+	40+	80+	100+	27
					Subtotal:	75

Amenity Evaluation

Points	3	9	15	21	27	Score
Stature (m)	3 to 8	9 to 14	15 to 20	21 to 26	27+	15
Visibility (km)	0.5	1	2	4	8	3
Proximity	Forest	Parkland	Group 10+	Group 3+	Solitary	15
Role	Minor	Moderate	Important	Significant	Major	9
Climate	Minor	Moderate	Important	Significant	Major	9
					Subtotal:	5 1

Notability Evaluation

Points	3	9	15	21	27	Score
Feature	Local	District	Regional	National	International	0
Form	Local	District	Regional	National	International	0
Age 100+	Local	District	Regional	National	International	3
Association	Local	District	Regional	National	International	0
Commemoration	Local	District	Regional	National	International	0
Remnant	Local	District	Regional	National	International	0
Relict	Local	District	Regional	National	International	0
Source	Local	District	Regional	National	International	0
Rarity	Local	District	Regional	National	International	0
Endangered	Local	District	Regional	National	International	0
	•	•	•	•	Subtotal:	3

Total Points 129

Notability Comments: Note: Only trees with particular values are awarded points under the

notability evaluation criteria.

General Comments • Height (in metres): 11.8

• Canopy Spread (in metres): 17

Tree Evaluation Score Sheet

Existing Tree Number: None



Name of Tree: Ginkgo biloba (Gingkos)
Property Address: 102 Whitaker Street, Te Aroha
Legal Description: Section 16 Block IX SD AROHA

Assessment: 8153 Parcel: 38658

Condition Evaluation

Points	3	9	15	21	27	Score
Form	Poor	Moderate	Good	Very good	Specimen	15
Occurrence	Predominant	Common	Infrequent	Rare	Very Rare	15
Vigour/Vitality	Poor	Some	Good	Very good	Excellent	15
Function	Minor	Useful	Important	Significant	Major	9
Age (years)	10+	20+	40+	80+	100+	9
					Subtotal:	63

Amenity Evaluation

Points	3	9	15	21	27	Score
Stature (m)	3 to 8	9 to 14	15 to 20	21 to 26	27+	27
Visibility (km)	0.5	1	2	4	8	3
Proximity	Forest	Parkland	Group 10+	Group 3+	Solitary	15
Role	Minor	Moderate	Important	Significant	Major	9
Climate	Minor	Moderate	Important	Significant	Major	9
	•	•	•	•	Subtotal:	63

Notability Evaluation

Points	3	9	15	21	27	Score
Feature	Local	District	Regional	National	International	0
Form	Local	District	Regional	National	International	0
Age 100+	Local	District	Regional	National	International	0
Association	Local	District	Regional	National	International	0
Commemoration	Local	District	Regional	National	International	0
Remnant	Local	District	Regional	National	International	0
Relict	Local	District	Regional	National	International	0
Source	Local	District	Regional	National	International	0
Rarity	Local	District	Regional	National	International	0
Endangered	Local	District	Regional	National	International	0
			_		Subtotal:	0

Total Points 126

Notability Comments: Note: Only trees with particular values are awarded points under the

notability evaluation criteria.

General Comments • Height (in metres):

Canopy Spread (in metres):

• GBH (Girth at Breast Height in metres):