Appendix G STEM Assessments

Matamata

Tree Evaluation Score Sheet

Existing Tree Number: 7

Name of Tree: Fagus sylvatica purperea (Copper Beech) 331 Walton Road, RD 1, Walton 3475 Property Address:

Legal Description: Lot 2 DP 427665

Assessment: 42313 Parcel: 47887

Condition Evaluation

Points	3	9	15	21	27	Score
Form	Poor	Moderate	Good	Very good	Specimen	15
Occurrence	Predominant	Common	Infrequent	Rare	Very Rare	15
Vigour/Vitality	Poor	Some	Good	Very good	Excellent	15
Function	Minor	Useful	Important	Significant	Major	9
Age (years)	10+	20+	40+	80+	100+	21
					Subtotal:	75

Amenity Evaluation

Points	3	9	15	21	27	Score
Stature (m)	3 to 8	9 to 14	15 to 20	21 to 26	27+	27
Visibility (km)	0.5	1	2	4	8	9
Proximity	Forest	Parkland	Group 10+	Group3+	Solitary	21
Role	Minor	Moderate	Important	Significant	Major	21
Climate	Minor	Moderate	Important	Significant	Major	9
					Subtotal:	87

Notability Evaluation

Points	3	9	15	21	27	Score
Feature	Local	District	Regional	National	International	0
Form	Local	District	Regional	National	International	0
Age 100+	Local	District	Regional	National	International	0
Association	Local	District	Regional	National	International	0
Commemoration	Local	District	Regional	National	International	0
Remnant	Local	District	Regional	National	International	0
Relict	Local	District	Regional	National	International	0
Source	Local	District	Regional	National	International	0
Rarity	Local	District	Regional	National	International	0
Endangered	Local	District	Regional	National	International	0
	<u> </u>		_	_	Subtotal:	0

Total Points 162

Note: Only trees with particular values are awarded points under the **Notability Comments:**

notability evaluation criteria.

General Comments Height (in metres): 15.48

Canopy Spread (in metres): 28

GBH (Girth at Breast Height in metres): 5.83

ISO 9001

Picture Reference: 7b



Tree Evaluation Score Sheet

Existing Tree Number: 7/1

Name of Tree: Agathis australis (Kauri)

303B Walton Road, RD 1, Walton 3475 Property Address:

Legal Description: Lot 2 P 315233

Assessment: 6754 Parcel: 34518

Condition Evaluation

Points	3	9	15	21	27	Score
Form	Poor	Moderate	Good	Very good	Specimen	15
Occurrence	Predominant	Common	Infrequent	Rare	Very Rare	15
Vigour/Vitality	Poor	Some	Good	Very good	Excellent	15
Function	Minor	Useful	Important	Significant	Major	9
Age (years)	10+	20+	40+	80+	100+	21
					Subtotal:	75

Amenity Evaluation

Points	3	9	15	21	27	Score
Stature (m)	3 to 8	9 to 14	15 to 20	21 to 26	27+	15
Visibility (km)	0.5	1	2	4	8	9
Proximity	Forest	Parkland	Group 10+	Group3+	Solitary	21
Role	Minor	Moderate	Important	Significant	Major	21
Climate	Minor	Moderate	Important	Significant	Major	3
					Subtotal:	69

Notability Evaluation

Points	3	9	15	21	27	Score
Feature	Local	District	Regional	National	International	3
Form	Local	District	Regional	National	International	0
Age 100+	Local	District	Regional	National	International	0
Association	Local	District	Regional	National	International	0
Commemoration	Local	District	Regional	National	International	0
Remnant	Local	District	Regional	National	International	0
Relict	Local	District	Regional	National	International	0
Source	Local	District	Regional	National	International	0
Rarity	Local	District	Regional	National	International	0
Endangered	Local	District	Regional	National	International	0
					Subtotal:	3

Total Points 147


Note: Only trees with particular values are awarded points under the **Notability Comments:**

notability evaluation criteria.

General Comments Height (in metres): 17.6

Canopy Spread (in metres): 11

GBH (Girth at Breast Height in metres): 3.06



Tree Evaluation Score Sheet

Existing Tree Number: 8

Name of Tree: Acer pseudoplatnus (Sycamore)

Property Address: 274A-274B Walton Road, RD 1, Walton 3475

Legal Description: Part Lot 1 DP 7329

Assessment: 6896 Parcel: 28191

Condition Evaluation

Points	3	9	15	21	27	Score
Form	Poor	Moderate	Good	Very good	Specimen	9
Occurrence	Predominant	Common	Infrequent	Rare	Very Rare	15
Vigour/Vitality	Poor	Some	Good	Very good	Excellent	15
Function	Minor	Useful	Important	Significant	Major	9
Age (years)	10+	20+	40+	80+	100+	21
					Subtotal:	69

Amenity Evaluation

Points	3	9	15	21	27	Score
Stature (m)	3 to 8	9 to 14	15 to 20	21 to 26	27+	21
Visibility (km)	0.5	1	2	4	8	9
Proximity	Forest	Parkland	Group 10+	Group3+	Solitary	15
Role	Minor	Moderate	Important	Significant	Major	15
Climate	Minor	Moderate	Important	Significant	Major	9
		•	•		Subtotal:	69

Notability Evaluation

Points	3	9	15	21	27	Score
Feature	Local	District	Regional	National	International	0
Form	Local	District	Regional	National	International	0
Age 100+	Local	District	Regional	National	International	0
Association	Local	District	Regional	National	International	0
Commemoration	Local	District	Regional	National	International	0
Remnant	Local	District	Regional	National	International	0
Relict	Local	District	Regional	National	International	0
Source	Local	District	Regional	National	International	0
Rarity	Local	District	Regional	National	International	0
Endangered	Local	District	Regional	National	International	0
					Subtotal:	0

Total Points 138

matamata

Notability Comments: Note: Only trees with particular values are awarded points under the

notability evaluation criteria.

General Comments • Height (in metres): 22.7

• Canopy Spread (in metres): 21

• GBH (Girth at Breast Height in metres): 5.05

Picture Reference: 8



Tree Evaluation Score Sheet

Existing Tree Number: 9

Name of Tree: Podocarpus totara (Totara)

411-413 Wardville Road, RD 1, Waharoa Property Address:

Part Lot 9 DP 2838 Legal Description:

Assessment: 7155 19739 Parcel:

Condition Evaluation

Points	3	9	15	21	27	Score
Form	Poor	Moderate	Good	Very good	Specimen	15
Occurrence	Predominant	Common	Infrequent	Rare	Very Rare	9
Vigour/Vitality	Poor	Some	Good	Very good	Excellent	15
Function	Minor	Useful	Important	Significant	Major	9
Age (years)	10+	20+	40+	80+	100+	15
					Subtotal:	63

Amenity Evaluation

Points	3	9	15	21	27	Score
Stature (m)	3 to 8	9 to 14	15 to 20	21 to 26	27+	15
Visibility (km)	0.5	1	2	4	8	3
Proximity	Forest	Parkland	Group 10+	Group3+	Solitary	15
Role	Minor	Moderate	Important	Significant	Major	9
Climate	Minor	Moderate	Important	Significant	Major	9
	•	•			Subtotal:	5 1

Notability Evaluation

Points	3	9	15	21	27	Score
Feature	Local	District	Regional	National	International	0
Form	Local	District	Regional	National	International	0
Age 100+	Local	District	Regional	National	International	0
Association	Local	District	Regional	National	International	0
Commemoration	Local	District	Regional	National	International	0
Remnant	Local	District	Regional	National	International	0
Relict	Local	District	Regional	National	International	0
Source	Local	District	Regional	National	International	0
Rarity	Local	District	Regional	National	International	0
Endangered	Local	District	Regional	National	International	0
					Subtotal:	0

Total Points 114

matamata

Note: Only trees with particular values are awarded points under the **Notability Comments:**

notability evaluation criteria.

General Comments Height (in metres): 17.5

Canopy Spread (in metres): 14

GBH (Girth at Breast Height in metres): 3.93



Tree Evaluation Score Sheet

Existing Tree Number: 9

Name of Tree: Podocarpus totara (Totara)

Property Address: 411-413 Wardville Road, RD 1, Waharoa

Legal Description: Part Lot 9 DP 2838

Assessment: 7155 Parcel: 19739

Condition Evaluation

Points	3	9	15	21	27	Score
Form	Poor	Moderate	Good	Very good	Specimen	15
Occurrence	Predominant	Common	Infrequent	Rare	Very Rare	9
Vigour/Vitality	Poor	Some	Good	Very good	Excellent	15
Function	Minor	Useful	Important	Significant	Major	9
Age (years)	10+	20+	40+	80+	100+	15
					Subtotal:	63

Amenity Evaluation

Points	3	9	15	21	27	Score
Stature (m)	3 to 8	9 to 14	15 to 20	21 to 26	27+	15
Visibility (km)	0.5	1	2	4	8	3
Proximity	Forest	Parkland	Group 10+	Group3+	Solitary	15
Role	Minor	Moderate	Important	Significant	Major	9
Climate	Minor	Moderate	Important	Significant	Major	9
	•	•	•	•	Subtotal:	51

Notability Evaluation

Points	3	9	15	21	27	Score
Feature	Local	District	Regional	National	International	0
Form	Local	District	Regional	National	International	0
Age 100+	Local	District	Regional	National	International	0
Association	Local	District	Regional	National	International	0
Commemoration	Local	District	Regional	National	International	0
Remnant	Local	District	Regional	National	International	0
Relict	Local	District	Regional	National	International	0
Source	Local	District	Regional	National	International	0
Rarity	Local	District	Regional	National	International	0
Endangered	Local	District	Regional	National	International	0
					Subtotal:	0

Total Points 114

matamata


Notability Comments: Note: Only trees with particular values are awarded points under the

notability evaluation criteria.

General Comments • Height (in metres): 13.2

Canopy Spread (in metres):

• GBH (Girth at Breast Height in metres): 2.96



Tree Evaluation Score Sheet

Existing Tree Number: 9

Name of Tree: Podocarpus totara (Totara)

411-413 Wardville Road, RD 1, Waharoa Property Address:

Part Lot 9 DP 2838 Legal Description:

Assessment: 7155 19739 Parcel:

Condition Evaluation

Points	3	9	15	21	27	Score
Form	Poor	Moderate	Good	Very good	Specimen	15
Occurrence	Predominant	Common	Infrequent	Rare	Very Rare	9
Vigour/Vitality	Poor	Some	Good	Very good	Excellent	15
Function	Minor	Useful	Important	Significant	Major	9
Age (years)	10+	20+	40+	80+	100+	15
					Subtotal:	63

Amenity Evaluation

Points	3	9	15	21	27	Score
Stature (m)	3 to 8	9 to 14	15 to 20	21 to 26	27+	15
Visibility (km)	0.5	1	2	4	8	3
Proximity	Forest	Parkland	Group 10+	Group3+	Solitary	15
Role	Minor	Moderate	Important	Significant	Major	9
Climate	Minor	Moderate	Important	Significant	Major	9
	•	•	•	•	Subtotal:	51

Notability Evaluation

Points	3	9	15	21	27	Score
Feature	Local	District	Regional	National	International	0
Form	Local	District	Regional	National	International	0
Age 100+	Local	District	Regional	National	International	0
Association	Local	District	Regional	National	International	0
Commemoration	Local	District	Regional	National	International	0
Remnant	Local	District	Regional	National	International	0
Relict	Local	District	Regional	National	International	0
Source	Local	District	Regional	National	International	0
Rarity	Local	District	Regional	National	International	0
Endangered	Local	District	Regional	National	International	0
					Subtotal:	0

Total Points 114


Note: Only trees with particular values are awarded points under the **Notability Comments:**

notability evaluation criteria.

General Comments Height (in metres): 17.3

Canopy Spread (in metres): 14

GBH (Girth at Breast Height in metres): 3.15



Tree Evaluation Score Sheet

Existing Tree Number: 9

Name of Tree: Acer pseudoplatnus (Sycamore)

Property Address: 411-413 Wardville Road, RD 1, Waharoa

Legal Description: Part Lot 9 DP 2838

Assessment: 7155 Parcel: 19739

Condition Evaluation

Points	3	9	15	21	27	Score
Form	Poor	Moderate	Good	Very good	Specimen	9
Occurrence	Predominant	Common	Infrequent	Rare	Very Rare	15
Vigour/Vitality	Poor	Some	Good	Very good	Excellent	15
Function	Minor	Useful	Important	Significant	Major	15
Age (years)	10+	20+	40+	80+	100+	15
					Subtotal:	69

Amenity Evaluation

Points	3	9	15	21	27	Score
Stature (m)	3 to 8	9 to 14	15 to 20	21 to 26	27+	15
Visibility (km)	0.5	1	2	4	8	3
Proximity	Forest	Parkland	Group 10+	Group3+	Solitary	15
Role	Minor	Moderate	Important	Significant	Major	9
Climate	Minor	Moderate	Important	Significant	Major	9
		•	•		Subtotal:	5 1

Notability Evaluation

Points	3	9	15	21	27	Score
Feature	Local	District	Regional	National	International	0
Form	Local	District	Regional	National	International	0
Age 100+	Local	District	Regional	National	International	0
Association	Local	District	Regional	National	International	0
Commemoration	Local	District	Regional	National	International	0
Remnant	Local	District	Regional	National	International	0
Relict	Local	District	Regional	National	International	0
Source	Local	District	Regional	National	International	0
Rarity	Local	District	Regional	National	International	0
Endangered	Local	District	Regional	National	International	0
					Subtotal:	0

Total Points 120

Notability Comments: Note: Only trees with particular values are awarded points under the

notability evaluation criteria.

General Comments • Height (in metres): 15.5

Canopy Spread (in metres): 16GBH (Girth at Breast Height in metres): 2.73





Tree Evaluation Score Sheet

Existing Tree Number: 9

Name of Tree: Agathis australis (Kauri)

Property Address: 411-413 Wardville Road, RD 1, Waharoa

Legal Description: Part Lot 9 DP 2838

Assessment: 7155 Parcel: 19739

Condition Evaluation

Points	3	9	15	21	27	Score
Form	Poor	Moderate	Good	Very good	Specimen	15
Occurrence	Predominant	Common	Infrequent	Rare	Very Rare	15
Vigour/Vitality	Poor	Some	Good	Very good	Excellent	21
Function	Minor	Useful	Important	Significant	Major	9
Age (years)	10+	20+	40+	80+	100+	15
					Subtotal:	75

Amenity Evaluation

Points	3	9	15	21	27	Score
Stature (m)	3 to 8	9 to 14	15 to 20	21 to 26	27+	9
Visibility (km)	0.5	1	2	4	8	3
Proximity	Forest	Parkland	Group 10+	Group3+	Solitary	21
Role	Minor	Moderate	Important	Significant	Major	9
Climate	Minor	Moderate	Important	Significant	Major	9
	•		•	•	Subtotal:	51

Notability Evaluation

Points	3	9	15	21	27	Score
Feature	Local	District	Regional	National	International	0
Form	Local	District	Regional	National	International	0
Age 100+	Local	District	Regional	National	International	0
Association	Local	District	Regional	National	International	0
Commemoration	Local	District	Regional	National	International	0
Remnant	Local	District	Regional	National	International	0
Relict	Local	District	Regional	National	International	0
Source	Local	District	Regional	National	International	0
Rarity	Local	District	Regional	National	International	0
Endangered	Local	District	Regional	National	International	0
					Subtotal:	0

Total Points 126

matamata


Notability Comments: Note: Only trees with particular values are awarded points under the

notability evaluation criteria.

General Comments • Height (in metres): 13.3

• Canopy Spread (in metres): 8

• GBH (Girth at Breast Height in metres): 2.17



Tree Evaluation Score Sheet

Existing Tree Number: 9

Name of Tree: Ginkgo bilboba (Memorial Ginkgo)
Property Address: 411-413 Wardville Road, RD 1, Waharoa

Legal Description: Part Lot 9 DP 2838

Assessment: 7155 Parcel: 19739

matamata piako district council

Condition Evaluation

Points	3	9	15	21	27	Score
Form	Poor	Moderate	Good	Very good	Specimen	15
Occurrence	Predominant	Common	Infrequent	Rare	Very Rare	15
Vigour/Vitality	Poor	Some	Good	Very good	Excellent	15
Function	Minor	Useful	Important	Significant	Major	9
Age (years)	10+	20+	40+	80+	100+	15
					Subtotal:	69

Amenity Evaluation

Points	3	9	15	21	27	Score
Stature (m)	3 to 8	9 to 14	15 to 20	21 to 26	27+	21
Visibility (km)	0.5	1	2	4	8	3
Proximity	Forest	Parkland	Group 10+	Group3+	Solitary	21
Role	Minor	Moderate	Important	Significant	Major	15
Climate	Minor	Moderate	Important	Significant	Major	9
		•		•	Subtotal:	69

Notability Evaluation

Points	3	9	15	21	27	Score
Feature	Local	District	Regional	National	International	0
Form	Local	District	Regional	National	International	0
Age 100+	Local	District	Regional	National	International	0
Association	Local	District	Regional	National	International	0
Commemoration	Local	District	Regional	National	International	3
Remnant	Local	District	Regional	National	International	0
Relict	Local	District	Regional	National	International	0
Source	Local	District	Regional	National	International	0
Rarity	Local	District	Regional	National	International	0
Endangered	Local	District	Regional	National	International	0
					Subtotal:	3

Total Points 141

Notability Comments: Note: Only trees with particular values are awarded points under the

notability evaluation criteria.

Planted as a memorial to one of Wardville's early residents.

General Comments • Height (in metres): 12

Canopy Spread (in metres): 20.1

• GBH (Girth at Breast Height in metres): 3.13 @ 1m

ISO 9001

Picture Reference: 9f



Tree Evaluation Score Sheet

Existing Tree Number: 13

Name of Tree: Acer pseudoplatnus (Sycamore)

Property Address: Dunlop Road, Waharoa Part Lot 14 DP 850 Legal Description:

Assessment: 933 Parcel: 13517

Condition Evaluation

Points	3	9	15	21	27	Score
Form	Poor	Moderate	Good	Very good	Specimen	9
Occurrence	Predominant	Common	Infrequent	Rare	Very Rare	15
Vigour/Vitality	Poor	Some	Good	Very good	Excellent	9
Function	Minor	Useful	Important	Significant	Major	9
Age (years)	10+	20+	40+	80+	100+	15
					Subtotal:	57

Amenity Evaluation

Points	3	9	15	21	27	Score
Stature (m)	3 to 8	9 to 14	15 to 20	21 to 26	27+	15
Visibility (km)	0.5	1	2	4	8	3
Proximity	Forest	Parkland	Group 10+	Group3+	Solitary	27
Role	Minor	Moderate	Important	Significant	Major	21
Climate	Minor	Moderate	Important	Significant	Major	3
					Subtotal:	69

Notability Evaluation

Points	3	9	15	21	27	Score
Feature	Local	District	Regional	National	International	0
Form	Local	District	Regional	National	International	0
Age 100+	Local	District	Regional	National	International	0
Association	Local	District	Regional	National	International	0
Commemoration	Local	District	Regional	National	International	0
Remnant	Local	District	Regional	National	International	0
Relict	Local	District	Regional	National	International	0
Source	Local	District	Regional	National	International	0
Rarity	Local	District	Regional	National	International	0
Endangered	Local	District	Regional	National	International	0
					Subtotal:	0

Total Points 126

Note: Only trees with particular values are awarded points under the **Notability Comments:**

notability evaluation criteria.

General Comments Height (in metres): 13.7

Canopy Spread (in metres): 17

GBH (Girth at Breast Height in metres): 2.7



Tree Evaluation Score Sheet

Existing Tree Number: 88

Name of Tree: Tilia europa (Linden Lime)
Property Address: 16 Mills Street, Waharoa
Legal Description: Sec 26: Twn: WAHAROA

Assessment: 11709 Parcel: 30568



Points	3	9	15	21	27	Score
Form	Poor	Moderate	Good	Very good	Specimen	9
Occurrence	Predominant	Common	Infrequent	Rare	Very Rare	15
Vigour/Vitality	Poor	Some	Good	Very good	Excellent	15
Function	Minor	Useful	Important	Significant	Major	9
Age (years)	10+	20+	40+	80+	100+	15
					Subtotal:	63

Amenity Evaluation

Points	3	9	15	21	27	Score
Stature (m)	3 to 8	9 to 14	15 to 20	21 to 26	27+	27
Visibility (km)	0.5	1	2	4	8	3
Proximity	Forest	Parkland	Group 10+	Group3+	Solitary	15
Role	Minor	Moderate	Important	Significant	Major	15
Climate	Minor	Moderate	Important	Significant	Major	9
		•			Subtotal:	69

Notability Evaluation

Points	3	9	15	21	27	Score
Feature	Local	District	Regional	National	International	0
Form	Local	District	Regional	National	International	0
Age 100+	Local	District	Regional	National	International	0
Association	Local	District	Regional	National	International	0
Commemoration	Local	District	Regional	National	International	0
Remnant	Local	District	Regional	National	International	0
Relict	Local	District	Regional	National	International	0
Source	Local	District	Regional	National	International	0
Rarity	Local	District	Regional	National	International	0
Endangered	Local	District	Regional	National	International	0
					Subtotal:	0

Total Points 132

Notability Comments: Note: Only trees with particular values are awarded points under the

notability evaluation criteria.

General Comments • Height (in metres): 19.07

Canopy Spread (in metres): 14GBH (Girth at Breast Height in metres): 2.22



ISO 9001

Picture Reference: 88



Tree Evaluation Score Sheet

Existing Tree Number: 95

Name of Tree: Quercus robur (Oak)

Property Address: Tower Road, RD 1, Matamata

Legal Description: Lot 1 DPS 19768

Assessment: 42198 Parcel: 31057

Condition Evaluation

Points	3	9	15	21	27	Score
Form	Poor	Moderate	Good	Very good	Specimen	9
Occurrence	Predominant	Common	Infrequent	Rare	Very Rare	9
Vigour/Vitality	Poor	Some	Good	Very good	Excellent	15
Function	Minor	Useful	Important	Significant	Major	9
Age (years)	10+	20+	40+	80+	100+	27
			-	-	Subtotal:	69

Amenity Evaluation

Points	3	9	15	21	27	Score
Stature (m)	3 to 8	9 to 14	15 to 20	21 to 26	27+	15
Visibility (km)	0.5	1	2	4	8	9
Proximity	Forest	Parkland	Group 10+	Group3+	Solitary	21
Role	Minor	Moderate	Important	Significant	Major	15
Climate	Minor	Moderate	Important	Significant	Major	9
					Subtotal:	69

Notability Evaluation

Points	3	9	15	21	27	Score
Feature	Local	District	Regional	National	International	0
Form	Local	District	Regional	National	International	0
Age 100+	Local	District	Regional	National	International	0
Association	Local	District	Regional	National	International	0
Commemoration	Local	District	Regional	National	International	0
Remnant	Local	District	Regional	National	International	0
Relict	Local	District	Regional	National	International	0
Source	Local	District	Regional	National	International	0
Rarity	Local	District	Regional	National	International	0
Endangered	Local	District	Regional	National	International	0
			_		Subtotal:	0

Total Points 138


Notability Comments: Note: Only trees with particular values are awarded points under the

notability evaluation criteria.

General Comments • Height (in metres): 20.6

Canopy Spread (in metres):

• GBH (Girth at Breast Height in metres): 3.01



Tree Evaluation Score Sheet

Existing Tree Number: 95

Name of Tree: Quercus robur (Oak)

Property Address: Tower Road, RD 1, Matamata

Legal Description: Lot 1 DPS 19768

Assessment: 42198 Parcel: 31057

Condition Evaluation

Points	3	9	15	21	27	Score
Form	Poor	Moderate	Good	Very good	Specimen	9
Occurrence	Predominant	Common	Infrequent	Rare	Very Rare	9
Vigour/Vitality	Poor	Some	Good	Very good	Excellent	15
Function	Minor	Useful	Important	Significant	Major	9
Age (years)	10+	20+	40+	80+	100+	27
					Subtotal:	69

Amenity Evaluation

Points	3	9	15	21	27	Score
Stature (m)	3 to 8	9 to 14	15 to 20	21 to 26	27+	15
Visibility (km)	0.5	1	2	4	8	9
Proximity	Forest	Parkland	Group 10+	Group3+	Solitary	21
Role	Minor	Moderate	Important	Significant	Major	15
Climate	Minor	Moderate	Important	Significant	Major	9
		•	•		Subtotal:	69

Notability Evaluation

Points	3	9	15	21	27	Score
Feature	Local	District	Regional	National	International	0
Form	Local	District	Regional	National	International	0
Age 100+	Local	District	Regional	National	International	0
Association	Local	District	Regional	National	International	0
Commemoration	Local	District	Regional	National	International	0
Remnant	Local	District	Regional	National	International	0
Relict	Local	District	Regional	National	International	0
Source	Local	District	Regional	National	International	0
Rarity	Local	District	Regional	National	International	0
Endangered	Local	District	Regional	National	International	0
					Subtotal:	0

Total Points 138

matamata


Notability Comments: Note: Only trees with particular values are awarded points under the

notability evaluation criteria.

General Comments • Height (in metres): 22.5

Canopy Spread (in metres): 15

GBH (Girth at Breast Height in metres): 2.74



Tree Evaluation Score Sheet

Existing Tree Number: 95

Name of Tree: Quercus robur (Oak)

Property Address: Tower Road, RD 1, Matamata

Legal Description: Lot 1 DPS 19768

Assessment: 42198 Parcel: 31057

Condition Evaluation

Points	3	9	15	21	27	Score
Form	Poor	Moderate	Good	Very good	Specimen	9
Occurrence	Predominant	Common	Infrequent	Rare	Very Rare	9
Vigour/Vitality	Poor	Some	Good	Very good	Excellent	15
Function	Minor	Useful	Important	Significant	Major	9
Age (years)	10+	20+	40+	80+	100+	27
					Subtotal:	69

Amenity Evaluation

Points	3	9	15	21	27	Score
Stature (m)	3 to 8	9 to 14	15 to 20	21 to 26	27+	21
Visibility (km)	0.5	1	2	4	8	9
Proximity	Forest	Parkland	Group 10+	Group3+	Solitary	21
Role	Minor	Moderate	Important	Significant	Major	15
Climate	Minor	Moderate	Important	Significant	Major	9
					Subtotal:	75

Notability Evaluation

Points	3	9	15	21	27	Score
Feature	Local	District	Regional	National	International	0
Form	Local	District	Regional	National	International	0
Age 100+	Local	District	Regional	National	International	0
Association	Local	District	Regional	National	International	0
Commemoration	Local	District	Regional	National	International	0
Remnant	Local	District	Regional	National	International	0
Relict	Local	District	Regional	National	International	0
Source	Local	District	Regional	National	International	0
Rarity	Local	District	Regional	National	International	0
Endangered	Local	District	Regional	National	International	0
					Subtotal:	0

Total Points 144

Notability Comments: Note: Only trees with particular values are awarded points under the

notability evaluation criteria.

General Comments • Height (in metres): 17.2

• Canopy Spread (in metres): 25

GBH (Girth at Breast Height in metres): 3.8



Tree Evaluation Score Sheet

Existing Tree Number: 95

Name of Tree: Quercus robur (Oak)

Tower Road, RD 1, Matamata Property Address:

Lot 1 DPS 19768 Legal Description:

Assessment: 42198 Parcel: 31057

Condition Evaluation

Points	3	9	15	21	27	Score
Form	Poor	Moderate	Good	Very good	Specimen	15
Occurrence	Predominant	Common	Infrequent	Rare	Very Rare	9
Vigour/Vitality	Poor	Some	Good	Very good	Excellent	15
Function	Minor	Useful	Important	Significant	Major	9
Age (years)	10+	20+	40+	80+	100+	27
					Subtotal:	75

Amenity Evaluation

Points	3	9	15	21	27	Score
Stature (m)	3 to 8	9 to 14	15 to 20	21 to 26	27+	27
Visibility (km)	0.5	1	2	4	8	9
Proximity	Forest	Parkland	Group 10+	Group3+	Solitary	21
Role	Minor	Moderate	Important	Significant	Major	21
Climate	Minor	Moderate	Important	Significant	Major	9
		•		•	Subtotal:	87

Notability Evaluation

Points	3	9	15	21	27	Score
Feature	Local	District	Regional	National	International	3
Form	Local	District	Regional	National	International	0
Age 100+	Local	District	Regional	National	International	0
Association	Local	District	Regional	National	International	0
Commemoration	Local	District	Regional	National	International	0
Remnant	Local	District	Regional	National	International	0
Relict	Local	District	Regional	National	International	0
Source	Local	District	Regional	National	International	0
Rarity	Local	District	Regional	National	International	0
Endangered	Local	District	Regional	National	International	0
					Subtotal:	3

Total Points 165

Note: Only trees with particular values are awarded points under the **Notability Comments:**

notability evaluation criteria.

General Comments Height (in metres): 27.44

Canopy Spread (in metres): 35

GBH (Girth at Breast Height in metres): 6.2

ISO 9001

Picture Reference: 95a



Tree Evaluation Score Sheet

Existing Tree Number: 96

Name of Tree: Quercus robur (Oak)

Property Address: 202A Tower Road, RD 1, Matamata

Legal Description: Lot 6 DP 310470

Assessment: 34207 Parcel: 34197

Condition Evaluation

Points	3	9	15	21	27	Score
Form	Poor	Moderate	Good	Very good	Specimen	9
Occurrence	Predominant	Common	Infrequent	Rare	Very Rare	9
Vigour/Vitality	Poor	Some	Good	Very good	Excellent	15
Function	Minor	Useful	Important	Significant	Major	9
Age (years)	10+	20+	40+	80+	100+	21
					Subtotal:	63

Amenity Evaluation

Points	3	9	15	21	27	Score
Stature (m)	3 to 8	9 to 14	15 to 20	21 to 26	27+	15
Visibility (km)	0.5	1	2	4	8	3
Proximity	Forest	Parkland	Group 10+	Group3+	Solitary	15
Role	Minor	Moderate	Important	Significant	Major	9
Climate	Minor	Moderate	Important	Significant	Major	3
	•	•	•	•	Subtotal:	45

Notability Evaluation

Points	3	9	15	21	27	Score
Feature	Local	District	Regional	National	International	0
Form	Local	District	Regional	National	International	0
Age 100+	Local	District	Regional	National	International	0
Association	Local	District	Regional	National	International	0
Commemoration	Local	District	Regional	National	International	0
Remnant	Local	District	Regional	National	International	0
Relict	Local	District	Regional	National	International	0
Source	Local	District	Regional	National	International	0
Rarity	Local	District	Regional	National	International	0
Endangered	Local	District	Regional	National	International	0
					Subtotal:	0

Total Points 108

Note: Only trees with particular values are awarded points under the **Notability Comments:**

notability evaluation criteria.

General Comments Height (in metres): 17.9

Canopy Spread (in metres): 16

GBH (Girth at Breast Height in metres): 3.48

Picture Reference: 96a



Tree Evaluation Score Sheet

Existing Tree Number: 96

Name of Tree: Quercus robur (Oak)

Property Address: 202A Tower Road, RD 1, Matamata

Legal Description: Lot 6 DP 310470

Assessment: 34207 Parcel: 34197

Condition Evaluation

Points	3	9	15	21	27	Score
Form	Poor	Moderate	Good	Very good	Specimen	15
Occurrence	Predominant	Common	Infrequent	Rare	Very Rare	9
Vigour/Vitality	Poor	Some	Good	Very good	Excellent	15
Function	Minor	Useful	Important	Significant	Major	9
Age (years)	10+	20+	40+	80+	100+	21
					Subtotal:	69

Amenity Evaluation

Points	3	9	15	21	27	Score
Stature (m)	3 to 8	9 to 14	15 to 20	21 to 26	27+	21
Visibility (km)	0.5	1	2	4	8	3
Proximity	Forest	Parkland	Group 10+	Group3+	Solitary	15
Role	Minor	Moderate	Important	Significant	Major	9
Climate	Minor	Moderate	Important	Significant	Major	3
					Subtotal:	51

Notability Evaluation

Points	3	9	15	21	27	Score
Feature	Local	District	Regional	National	International	0
Form	Local	District	Regional	National	International	0
Age 100+	Local	District	Regional	National	International	0
Association	Local	District	Regional	National	International	0
Commemoration	Local	District	Regional	National	International	0
Remnant	Local	District	Regional	National	International	0
Relict	Local	District	Regional	National	International	0
Source	Local	District	Regional	National	International	0
Rarity	Local	District	Regional	National	International	0
Endangered	Local	District	Regional	National	International	0
					Subtotal:	0

Total Points 120

matamata

Notability Comments: Note: Only trees with particular values are awarded points under the


notability evaluation criteria.

General Comments • Height (in metres): 19.67

• Canopy Spread (in metres): 27.2

GBH (Girth at Breast Height in metres): 4.31

Picture Reference: 96c



Tree Evaluation Score Sheet

Existing Tree Number: 96

Name of Tree: Quercus robur (Oak)

Property Address: 202A Tower Road, RD 1, Matamata

Legal Description: Lot 6 DP 310470

Assessment: 34207 Parcel: 34197

Condition Evaluation

Points	3	9	15	21	27	Score
Form	Poor	Moderate	Good	Very good	Specimen	15
Occurrence	Predominant	Common	Infrequent	Rare	Very Rare	9
Vigour/Vitality	Poor	Some	Good	Very good	Excellent	15
Function	Minor	Useful	Important	Significant	Major	9
Age (years)	10+	20+	40+	80+	100+	21
					Subtotal:	69

Amenity Evaluation

Points	3	9	15	21	27	Score
Stature (m)	3 to 8	9 to 14	15 to 20	21 to 26	27+	27
Visibility (km)	0.5	1	2	4	8	3
Proximity	Forest	Parkland	Group 10+	Group3+	Solitary	15
Role	Minor	Moderate	Important	Significant	Major	9
Climate	Minor	Moderate	Important	Significant	Major	3
	•	•		•	Subtotal:	57

Notability Evaluation

Points	3	9	15	21	27	Score
Feature	Local	District	Regional	National	International	0
Form	Local	District	Regional	National	International	0
Age 100+	Local	District	Regional	National	International	0
Association	Local	District	Regional	National	International	0
Commemoration	Local	District	Regional	National	International	0
Remnant	Local	District	Regional	National	International	0
Relict	Local	District	Regional	National	International	0
Source	Local	District	Regional	National	International	0
Rarity	Local	District	Regional	National	International	0
Endangered	Local	District	Regional	National	International	0
					Subtotal:	0

Total Points 126


Notability Comments: Note: Only trees with particular values are awarded points under the

notability evaluation criteria.

General Comments • Height (in metres): 23.6

Canopy Spread (in metres): 28

• GBH (Girth at Breast Height in metres): 4.97



Tree Evaluation Score Sheet

Existing Tree Number: 99

Name of Tree: Liriodendron tulipifra, Quercus palustris,

Acer pseudoplatanus, Platanus hispanica (Liquidambar, Pin Oak, Sycamore, Plane. Not the

Birch or Ash)

Property Address: 632 Buckland Road, RD 2, Matamata

Legal Description: Lot 1 DPS 90709

Assessment: 736 Parcel: 33152

Condition Evaluation

Points	3	9	15	21	27	Score
Form	Poor	Moderate	Good	Very good	Specimen	15
Occurrence	Predominant	Common	Infrequent	Rare	Very Rare	9
Vigour/Vitality	Poor	Some	Good	Very good	Excellent	15
Function	Minor	Useful	Important	Significant	Major	9
Age (years)	10+	20+	40+	80+	100+	15
					Subtotal:	63

Amenity Evaluation

Points	3	9	15	21	27	Score
Stature (m)	3 to 8	9 to 14	15 to 20	21 to 26	27+	27
Visibility (km)	0.5	1	2	4	8	3
Proximity	Forest	Parkland	Group 10+	Group3+	Solitary	15
Role	Minor	Moderate	Important	Significant	Major	15
Climate	Minor	Moderate	Important	Significant	Major	9
	•	•	•	•	Subtotal:	69

Notability Evaluation

Points	3	9	15	21	27	Score
Feature	Local	District	Regional	National	International	0
Form	Local	District	Regional	National	International	0
Age 100+	Local	District	Regional	National	International	0
Association	Local	District	Regional	National	International	0
Commemoration	Local	District	Regional	National	International	0
Remnant	Local	District	Regional	National	International	0
Relict	Local	District	Regional	National	International	0
Source	Local	District	Regional	National	International	0
Rarity	Local	District	Regional	National	International	0
Endangered	Local	District	Regional	National	International	0
		•	•	•	Subtotal:	0

Total Points 132

Notability Comments: Note: Only trees with particular values are awarded points under the

notability evaluation criteria.

General Comments Height (in metres): 21

> Canopy Spread (in metres): 13

GBH (Girth at Breast Height in metres): 2.55



Tree Evaluation Score Sheet

Existing Tree Number: 100

Name of Tree: Quercus robur, Ulmus procera, Platanus

hispanica (Oak, Elm, Plane)

Property Address: 835 Buckland Road, RD 2, Matamata

Legal Description: Part Lot 2 DP 30676

Assessment: 750 Parcel: 13334

Condition Evaluation

Points	3	9	15	21	27	Score
Form	Poor	Moderate	Good	Very good	Specimen	15
Occurrence	Predominant	Common	Infrequent	Rare	Very Rare	9
Vigour/Vitality	Poor	Some	Good	Very good	Excellent	15
Function	Minor	Useful	Important	Significant	Major	15
Age (years)	10+	20+	40+	80+	100+	15
			-		Subtotal:	69

Amenity Evaluation

Points	3	9	15	21	27	Score
Stature (m)	3 to 8	9 to 14	15 to 20	21 to 26	27+	27
Visibility (km)	0.5	1	2	4	8	3
Proximity	Forest	Parkland	Group 10+	Group3+	Solitary	15
Role	Minor	Moderate	Important	Significant	Major	15
Climate	Minor	Moderate	Important	Significant	Major	9
	•	•	•	•	Subtotal:	69

Notability Evaluation

Points	3	9	15	21	27	Score
Feature	Local	District	Regional	National	International	0
Form	Local	District	Regional	National	International	0
Age 100+	Local	District	Regional	National	International	0
Association	Local	District	Regional	National	International	0
Commemoration	Local	District	Regional	National	International	0
Remnant	Local	District	Regional	National	International	0
Relict	Local	District	Regional	National	International	0
Source	Local	District	Regional	National	International	0
Rarity	Local	District	Regional	National	International	0
Endangered	Local	District	Regional	National	International	0
					Subtotal:	0

Total Points 138

matamata

Notability Comments: Note: Only trees with particular values are awarded points under the

notability evaluation criteria.

General Comments • Height (in metres): 23.74

Canopy Spread (in metres):

• GBH (Girth at Breast Height in metres): 3.32

Picture Reference: 100



Tree Evaluation Score Sheet

Existing Tree Number: 101

Name of Tree: Acer pseudoplatnus (Sycamore)
Property Address: 543A Puketutu Road, RD 2, Matamata

Legal Description: Sec 185 SET MATAMATA

Assessment: 684 Parcel: 31418

Condition Evaluation

Points	3	9	15	21	27	Score
Form	Poor	Moderate	Good	Very good	Specimen	15
Occurrence	Predominant	Common	Infrequent	Rare	Very Rare	15
Vigour/Vitality	Poor	Some	Good	Very good	Excellent	15
Function	Minor	Useful	Important	Significant	Major	9
Age (years)	10+	20+	40+	80+	100+	21
					Subtotal:	75

Amenity Evaluation

Points	3	9	15	21	27	Score
Stature (m)	3 to 8	9 to 14	15 to 20	21 to 26	27+	15
Visibility (km)	0.5	1	2	4	8	9
Proximity	Forest	Parkland	Group 10+	Group3+	Solitary	21
Role	Minor	Moderate	Important	Significant	Major	15
Climate	Minor	Moderate	Important	Significant	Major	9
					Subtotal:	69

Notability Evaluation

Points	3	9	15	21	27	Score
Feature	Local	District	Regional	National	International	0
Form	Local	District	Regional	National	International	0
Age 100+	Local	District	Regional	National	International	0
Association	Local	District	Regional	National	International	0
Commemoration	Local	District	Regional	National	International	0
Remnant	Local	District	Regional	National	International	0
Relict	Local	District	Regional	National	International	0
Source	Local	District	Regional	National	International	0
Rarity	Local	District	Regional	National	International	0
Endangered	Local	District	Regional	National	International	0
			_		Subtotal:	0

Total Points 144

matamata

Notability Comments: Note: Only trees with particular values are awarded points under the

notability evaluation criteria.

General Comments • Height (in metres): 14.1

Canopy Spread (in metres):

• GBH (Girth at Breast Height in metres): 3.02

ISO 9001

Picture Reference: 101



Tree Evaluation Score Sheet

Existing Tree Number: 104

Name of Tree: Quercus palustris (Pin Oak)

Property Address: 277 Taotaoroa Road, RD 2, Matamata

Legal Description: Lot 4 DPS 90341

Assessment: 43147 Parcel: 33142

Condition Evaluation

Points	3	9	15	21	27	Score
Form	Poor	Moderate	Good	Very good	Specimen	15
Occurrence	Predominant	Common	Infrequent	Rare	Very Rare	9
Vigour/Vitality	Poor	Some	Good	Very good	Excellent	15
Function	Minor	Useful	Important	Significant	Major	9
Age (years)	10+	20+	40+	80+	100+	15
			•	-	Subtotal:	63

Amenity Evaluation

Points	3	9	15	21	27	Score
Stature (m)	3 to 8	9 to 14	15 to 20	21 to 26	27+	27
Visibility (km)	0.5	1	2	4	8	9
Proximity	Forest	Parkland	Group 10+	Group3+	Solitary	15
Role	Minor	Moderate	Important	Significant	Major	21
Climate	Minor	Moderate	Important	Significant	Major	9
					Subtotal:	81

Notability Evaluation

Points	3	9	15	21	27	Score
Feature	Local	District	Regional	National	International	0
Form	Local	District	Regional	National	International	0
Age 100+	Local	District	Regional	National	International	0
Association	Local	District	Regional	National	International	0
Commemoration	Local	District	Regional	National	International	0
Remnant	Local	District	Regional	National	International	0
Relict	Local	District	Regional	National	International	0
Source	Local	District	Regional	National	International	0
Rarity	Local	District	Regional	National	International	0
Endangered	Local	District	Regional	National	International	0
					Subtotal:	0

Total Points 144

Notability Comments: Note: Only trees with particular values are awarded points under the

notability evaluation criteria.

General Comments • Height (in metres): 25.4

• Canopy Spread (in metres): 18

• GBH (Girth at Breast Height in metres): 2.45

Picture Reference: 104



Tree Evaluation Score Sheet

Existing Tree Number: 106

Name of Tree: Acacia melananoxylum (Tasmanian

Blackwood)

Property Address: 4873 State Highway 29, RD 2, Matamata

Legal Description: Part Lot 1 DP 7128

Assessment: 666 Parcel: 31488

Condition Evaluation

Points	3	9	15	21	27	Score
Form	Poor	Moderate	Good	Very good	Specimen	15
Occurrence	Predominant	Common	Infrequent	Rare	Very Rare	15
Vigour/Vitality	Poor	Some	Good	Very good	Excellent	15
Function	Minor	Useful	Important	Significant	Major	9
Age (years)	10+	20+	40+	80+	100+	21
					Subtotal:	75

Amenity Evaluation

Points	3	9	15	21	27	Score
Stature (m)	3 to 8	9 to 14	15 to 20	21 to 26	27+	15
Visibility (km)	0.5	1	2	4	8	9
Proximity	Forest	Parkland	Group 10+	Group3+	Solitary	21
Role	Minor	Moderate	Important	Significant	Major	15
Climate	Minor	Moderate	Important	Significant	Major	9
					Subtotal:	69

Notability Evaluation

Points	3	9	15	21	27	Score
Feature	Local	District	Regional	National	International	0
Form	Local	District	Regional	National	International	0
Age 100+	Local	District	Regional	National	International	0
Association	Local	District	Regional	National	International	0
Commemoration	Local	District	Regional	National	International	0
Remnant	Local	District	Regional	National	International	0
Relict	Local	District	Regional	National	International	0
Source	Local	District	Regional	National	International	0
Rarity	Local	District	Regional	National	International	0
Endangered	Local	District	Regional	National	International	0
					Subtotal:	0

Total Points

Notability Comments: Note: Only trees with particular values are awarded points under the


notability evaluation criteria.

General Comments Height (in metres): 20.12

> Canopy Spread (in metres): 18

GBH (Girth at Breast Height in metres): 4.27

Picture Reference: 106



Tree Evaluation Score Sheet

Existing Tree Number: 170

Name of Tree: Juglans regia (Eglish Walnut)
Property Address: 132 Burwood Road, Matamata

Legal Description: Lot 2 DP 13321

Assessment: 2263 Parcel: 14847

Condition Evaluation

Points	3	9	15	21	27	Score
Form	Poor	Moderate	Good	Very good	Specimen	9
Occurrence	Predominant	Common	Infrequent	Rare	Very Rare	15
Vigour/Vitality	Poor	Some	Good	Very good	Excellent	15
Function	Minor	Useful	Important	Significant	Major	3
Age (years)	10+	20+	40+	80+	100+	15
					Subtotal:	57

Amenity Evaluation

Points	3	9	15	21	27	Score
Stature (m)	3 to 8	9 to 14	15 to 20	21 to 26	27+	15
Visibility (km)	0.5	1	2	4	8	3
Proximity	Forest	Parkland	Group 10+	Group3+	Solitary	21
Role	Minor	Moderate	Important	Significant	Major	9
Climate	Minor	Moderate	Important	Significant	Major	3
					Subtotal:	51

Notability Evaluation

Points	3	9	15	21	27	Score
Feature	Local	District	Regional	National	International	0
Form	Local	District	Regional	National	International	0
Age 100+	Local	District	Regional	National	International	0
Association	Local	District	Regional	National	International	0
Commemoration	Local	District	Regional	National	International	0
Remnant	Local	District	Regional	National	International	0
Relict	Local	District	Regional	National	International	0
Source	Local	District	Regional	National	International	0
Rarity	Local	District	Regional	National	International	0
Endangered	Local	District	Regional	National	International	0
					Subtotal:	0

Total Points 108

Notability Comments: Note: Only trees with particular values are awarded points under the

notability evaluation criteria.

General Comments • Height (in metres): 14.6

• Canopy Spread (in metres): 18

GBH (Girth at Breast Height in metres): 3.5

Picture Reference: 170



Tree Evaluation Score Sheet

Existing Tree Number: 171

Name of Tree: Quercus robur (English Oak)
Property Address: 104 Burwood Road, Matamata

Legal Description: Lot 13 DPS 17200

Assessment: 2271 Parcel: 14855

Condition Evaluation

Points	3	9	15	21	27	Score
Form	Poor	Moderate	Good	Very good	Specimen	9
Occurrence	Predominant	Common	Infrequent	Rare	Very Rare	9
Vigour/Vitality	Poor	Some	Good	Very good	Excellent	15
Function	Minor	Useful	Important	Significant	Major	9
Age (years)	10+	20+	40+	80+	100+	15
			-	-	Subtotal:	57

Amenity Evaluation

Points	3	9	15	21	27	Score
Stature (m)	3 to 8	9 to 14	15 to 20	21 to 26	27+	15
Visibility (km)	0.5	1	2	4	8	3
Proximity	Forest	Parkland	Group 10+	Group3+	Solitary	21
Role	Minor	Moderate	Important	Significant	Major	15
Climate	Minor	Moderate	Important	Significant	Major	3
	•	•	•	•	Subtotal:	57

Notability Evaluation

Points	3	9	15	21	27	Score
Feature	Local	District	Regional	National	International	0
Form	Local	District	Regional	National	International	0
Age 100+	Local	District	Regional	National	International	0
Association	Local	District	Regional	National	International	0
Commemoration	Local	District	Regional	National	International	0
Remnant	Local	District	Regional	National	International	0
Relict	Local	District	Regional	National	International	0
Source	Local	District	Regional	National	International	0
Rarity	Local	District	Regional	National	International	0
Endangered	Local	District	Regional	National	International	0
_					Subtotal:	0

Total Points 114


Notability Comments: Note: Only trees with particular values are awarded points under the

notability evaluation criteria.

General Comments • Height (in metres): 13

• Canopy Spread (in metres): 16

• GBH (Girth at Breast Height in metres): 2.78



Tree Evaluation Score Sheet

Existing Tree Number: 171

Name of Tree: Quercus robur (English Oak) Property Address: 106 Burwood Road, Matamata

Lot 1 DP 486913 Legal Description:

Assessment: 43164 Parcel: 49451

Condition Evaluation

Points	3	9	15	21	27	Score
Form	Poor	Moderate	Good	Very good	Specimen	15
Occurrence	Predominant	Common	Infrequent	Rare	Very Rare	9
Vigour/Vitality	Poor	Some	Good	Very good	Excellent	15
Function	Minor	Useful	Important	Significant	Major	9
Age (years)	10+	20+	40+	80+	100+	15
					Subtotal:	63

Amenity Evaluation

Points	3	9	15	21	27	Score
Stature (m)	3 to 8	9 to 14	15 to 20	21 to 26	27+	15
Visibility (km)	0.5	1	2	4	8	3
Proximity	Forest	Parkland	Group 10+	Group3+	Solitary	21
Role	Minor	Moderate	Important	Significant	Major	15
Climate	Minor	Moderate	Important	Significant	Major	3
					Subtotal:	57

Notability Evaluation

Points	3	9	15	21	27	Score
Feature	Local	District	Regional	National	International	0
Form	Local	District	Regional	National	International	0
Age 100+	Local	District	Regional	National	International	0
Association	Local	District	Regional	National	International	0
Commemoration	Local	District	Regional	National	International	0
Remnant	Local	District	Regional	National	International	0
Relict	Local	District	Regional	National	International	0
Source	Local	District	Regional	National	International	0
Rarity	Local	District	Regional	National	International	0
Endangered	Local	District	Regional	National	International	0
					Subtotal:	0

Total Points 120

Note: Only trees with particular values are awarded points under the **Notability Comments:**

notability evaluation criteria.

General Comments Height (in metres): 10

Canopy Spread (in metres): 18 GBH (Girth at Breast Height in metres): 2.2



Picture Reference: 171b



Tree Evaluation Score Sheet

Existing Tree Number: 171

Name of Tree: Quercus robur (English Oak)
Property Address: 106 Burwood Road, Matamata

Legal Description: Lot 1 DP 486913

Assessment: 43164 Parcel: 49451

Condition Evaluation

Points	3	9	15	21	27	Score
Form	Poor	Moderate	Good	Very good	Specimen	9
Occurrence	Predominant	Common	Infrequent	Rare	Very Rare	9
Vigour/Vitality	Poor	Some	Good	Very good	Excellent	15
Function	Minor	Useful	Important	Significant	Major	9
Age (years)	10+	20+	40+	80+	100+	15
			•		Subtotal:	57

Amenity Evaluation

Points	3	9	15	21	27	Score
Stature (m)	3 to 8	9 to 14	15 to 20	21 to 26	27+	21
Visibility (km)	0.5	1	2	4	8	3
Proximity	Forest	Parkland	Group 10+	Group3+	Solitary	21
Role	Minor	Moderate	Important	Significant	Major	15
Climate	Minor	Moderate	Important	Significant	Major	3
		•			Subtotal:	63

Notability Evaluation

Points	3	9	15	21	27	Score
Feature	Local	District	Regional	National	International	0
Form	Local	District	Regional	National	International	0
Age 100+	Local	District	Regional	National	International	0
Association	Local	District	Regional	National	International	0
Commemoration	Local	District	Regional	National	International	0
Remnant	Local	District	Regional	National	International	0
Relict	Local	District	Regional	National	International	0
Source	Local	District	Regional	National	International	0
Rarity	Local	District	Regional	National	International	0
Endangered	Local	District	Regional	National	International	0
					Subtotal:	0

Total Points 120

Notability Comments: Note: Only trees with particular values are awarded points under the

notability evaluation criteria.

General Comments • Height (in metres): 14.3

Canopy Spread (in metres): 20GBH (Girth at Breast Height in metres): 2.8





Tree Evaluation Score Sheet

Existing Tree Number: 171

Name of Tree: Quercus robur (English Oak)
Property Address: 106 Burwood Road, Matamata

Legal Description: Lot 1 DP 486913

Assessment: 43164 Parcel: 49451

Condition Evaluation

Points	3	9	15	21	27	Score
Form	Poor	Moderate	Good	Very good	Specimen	15
Occurrence	Predominant	Common	Infrequent	Rare	Very Rare	9
Vigour/Vitality	Poor	Some	Good	Very good	Excellent	15
Function	Minor	Useful	Important	Significant	Major	9
Age (years)	10+	20+	40+	80+	100+	15
					Subtotal:	63

Amenity Evaluation

Points	3	9	15	21	27	Score
Stature (m)	3 to 8	9 to 14	15 to 20	21 to 26	27+	15
Visibility (km)	0.5	1	2	4	8	3
Proximity	Forest	Parkland	Group 10+	Group3+	Solitary	21
Role	Minor	Moderate	Important	Significant	Major	15
Climate	Minor	Moderate	Important	Significant	Major	3
			•		Subtotal:	57

Notability Evaluation

Points	3	9	15	21	27	Score
Feature	Local	District	Regional	National	International	0
Form	Local	District	Regional	National	International	0
Age 100+	Local	District	Regional	National	International	0
Association	Local	District	Regional	National	International	0
Commemoration	Local	District	Regional	National	International	0
Remnant	Local	District	Regional	National	International	0
Relict	Local	District	Regional	National	International	0
Source	Local	District	Regional	National	International	0
Rarity	Local	District	Regional	National	International	0
Endangered	Local	District	Regional	National	International	0
					Subtotal:	0

Total Points 120

Notability Comments: Note: Only trees with particular values are awarded points under the

notability evaluation criteria.

General Comments • Height (in metres): 18.07

• Canopy Spread (in metres): 24

• GBH (Girth at Breast Height in metres): 3.21

Picture Reference: 171f



Tree Evaluation Score Sheet

Existing Tree Number: 171

Name of Tree: Quercus robur (English Oak)
Property Address: 106 Burwood Road, Matamata

Legal Description: Lot 1 DP 486913

Assessment: 43164 Parcel: 49451

Condition Evaluation

Points	3	9	15	21	27	Score
Form	Poor	Moderate	Good	Very good	Specimen	15
Occurrence	Predominant	Common	Infrequent	Rare	Very Rare	9
Vigour/Vitality	Poor	Some	Good	Very good	Excellent	15
Function	Minor	Useful	Important	Significant	Major	9
Age (years)	10+	20+	40+	80+	100+	15
					Subtotal:	63

Amenity Evaluation

Points	3	9	15	21	27	Score
Stature (m)	3 to 8	9 to 14	15 to 20	21 to 26	27+	21
Visibility (km)	0.5	1	2	4	8	3
Proximity	Forest	Parkland	Group 10+	Group3+	Solitary	21
Role	Minor	Moderate	Important	Significant	Major	15
Climate	Minor	Moderate	Important	Significant	Major	3
		•			Subtotal:	63

Notability Evaluation

Points	3	9	15	21	27	Score
Feature	Local	District	Regional	National	International	0
Form	Local	District	Regional	National	International	0
Age 100+	Local	District	Regional	National	International	0
Association	Local	District	Regional	National	International	0
Commemoration	Local	District	Regional	National	International	0
Remnant	Local	District	Regional	National	International	0
Relict	Local	District	Regional	National	International	0
Source	Local	District	Regional	National	International	0
Rarity	Local	District	Regional	National	International	0
Endangered	Local	District	Regional	National	International	0
					Subtotal:	0

Total Points 126

Notability Comments: Note: Only trees with particular values are awarded points under the

notability evaluation criteria.

General Comments • Height (in metres): 12

Canopy Spread (in metres):

GBH (Girth at Breast Height in metres): 2.48

Picture Reference: 171a



Tree Evaluation Score Sheet

Existing Tree Number: 171

Name of Tree: Quercus robur (English Oak)
Property Address: 106 Burwood Road, Matamata

Legal Description: Lot 1 DP 486913

Assessment: 43164 Parcel: 49451

Condition Evaluation

Points	3	9	15	21	27	Score
Form	Poor	Moderate	Good	Very good	Specimen	15
Occurrence	Predominant	Common	Infrequent	Rare	Very Rare	9
Vigour/Vitality	Poor	Some	Good	Very good	Excellent	15
Function	Minor	Useful	Important	Significant	Major	9
Age (years)	10+	20+	40+	80+	100+	15
					Subtotal:	63

Amenity Evaluation

Points	3	9	15	21	27	Score
Stature (m)	3 to 8	9 to 14	15 to 20	21 to 26	27+	21
Visibility (km)	0.5	1	2	4	8	3
Proximity	Forest	Parkland	Group 10+	Group3+	Solitary	21
Role	Minor	Moderate	Important	Significant	Major	15
Climate	Minor	Moderate	Important	Significant	Major	3
					Subtotal:	63

Notability Evaluation

Points	3	9	15	21	27	Score
Feature	Local	District	Regional	National	International	0
Form	Local	District	Regional	National	International	0
Age 100+	Local	District	Regional	National	International	0
Association	Local	District	Regional	National	International	0
Commemoration	Local	District	Regional	National	International	0
Remnant	Local	District	Regional	National	International	0
Relict	Local	District	Regional	National	International	0
Source	Local	District	Regional	National	International	0
Rarity	Local	District	Regional	National	International	0
Endangered	Local	District	Regional	National	International	0
					Subtotal:	0

Total Points 126

Notability Comments: Note: Only trees with particular values are awarded points under the

notability evaluation criteria.

General Comments • Height (in metres): 21

• Canopy Spread (in metres): 20

• GBH (Girth at Breast Height in metres): 3.37

Picture Reference: 171d



Tree Evaluation Score Sheet

Existing Tree Number: 171

Name of Tree: Quercus robur (English Oak)
Property Address: 106 Burwood Road, Matamata

Legal Description: Lot 1 DP 486913

Assessment: 43164 Parcel: 49451

Condition Evaluation

Points	3	9	15	21	27	Score
Form	Poor	Moderate	Good	Very good	Specimen	15
Occurrence	Predominant	Common	Infrequent	Rare	Very Rare	9
Vigour/Vitality	Poor	Some	Good	Very good	Excellent	15
Function	Minor	Useful	Important	Significant	Major	9
Age (years)	10+	20+	40+	80+	100+	15
			•	-	Subtotal:	63

Amenity Evaluation

Points	3	9	15	21	27	Score
Stature (m)	3 to 8	9 to 14	15 to 20	21 to 26	27+	27
Visibility (km)	0.5	1	2	4	8	3
Proximity	Forest	Parkland	Group 10+	Group3+	Solitary	21
Role	Minor	Moderate	Important	Significant	Major	21
Climate	Minor	Moderate	Important	Significant	Major	3
			•		Subtotal:	75

Notability Evaluation

Points	3	9	15	21	27	Score
Feature	Local	District	Regional	National	International	0
Form	Local	District	Regional	National	International	0
Age 100+	Local	District	Regional	National	International	0
Association	Local	District	Regional	National	International	0
Commemoration	Local	District	Regional	National	International	0
Remnant	Local	District	Regional	National	International	0
Relict	Local	District	Regional	National	International	0
Source	Local	District	Regional	National	International	0
Rarity	Local	District	Regional	National	International	0
Endangered	Local	District	Regional	National	International	0
					Subtotal:	0

Total Points 138

Notability Comments: Note: Only trees with particular values are awarded points under the

notability evaluation criteria.

General Comments • Height (in metres): 19

• Canopy Spread (in metres): 27

• GBH (Girth at Breast Height in metres): 3.87

ISO 9001

Picture Reference: 171g



Tree Evaluation Score Sheet

Existing Tree Number: 173

Name of Tree: Fagus sylvatica purperea (Copper Beech)

Property Address: 52 Burwood Road, Matamata

Legal Description: Lot 1 DPS 83787

Assessment: 2375 Parcel: 14959

Condition Evaluation

Points	3	9	15	21	27	Score
Form	Poor	Moderate	Good	Very good	Specimen	21
Occurrence	Predominant	Common	Infrequent	Rare	Very Rare	9
Vigour/Vitality	Poor	Some	Good	Very good	Excellent	15
Function	Minor	Useful	Important	Significant	Major	9
Age (years)	10+	20+	40+	80+	100+	21
					Subtotal:	75

Amenity Evaluation

Points	3	9	15	21	27	Score
Stature (m)	3 to 8	9 to 14	15 to 20	21 to 26	27+	15
Visibility (km)	0.5	1	2	4	8	3
Proximity	Forest	Parkland	Group 10+	Group3+	Solitary	15
Role	Minor	Moderate	Important	Significant	Major	9
Climate	Minor	Moderate	Important	Significant	Major	3
	•	•	•	•	Subtotal:	45

Notability Evaluation

Points	3	9	15	21	27	Score
Feature	Local	District	Regional	National	International	0
Form	Local	District	Regional	National	International	0
Age 100+	Local	District	Regional	National	International	0
Association	Local	District	Regional	National	International	0
Commemoration	Local	District	Regional	National	International	0
Remnant	Local	District	Regional	National	International	0
Relict	Local	District	Regional	National	International	0
Source	Local	District	Regional	National	International	0
Rarity	Local	District	Regional	National	International	0
Endangered	Local	District	Regional	National	International	0
	_			<u> </u>	Subtotal:	0

Total Points 120

Notability Comments: Note: Only trees with particular values are awarded points under the

notability evaluation criteria.

General Comments • Height (in metres): 17

Canopy Spread (in metres):

• GBH (Girth at Breast Height in metres): 3.07



Tree Evaluation Score Sheet

Existing Tree Number: 177

Name of Tree: Phoenix canariensis (Palms) 121 Firth Street, Matamata Property Address:

Part Section 79 Blk: II SD: TAPAPA Legal Description:

Assessment: 3369 Parcel: 30725

Condition Evaluation

Points	3	9	15	21	27	Score
Form	Poor	Moderate	Good	Very good	Specimen	15
Occurrence	Predominant	Common	Infrequent	Rare	Very Rare	9
Vigour/Vitality	Poor	Some	Good	Very good	Excellent	15
Function	Minor	Useful	Important	Significant	Major	9
Age (years)	10+	20+	40+	80+	100+	15
					Subtotal:	63

Amenity Evaluation

Points	3	9	15	21	27	Score
Stature (m)	3 to 8	9 to 14	15 to 20	21 to 26	27+	9
Visibility (km)	0.5	1	2	4	8	3
Proximity	Forest	Parkland	Group 10+	Group3+	Solitary	15
Role	Minor	Moderate	Important	Significant	Major	9
Climate	Minor	Moderate	Important	Significant	Major	3
		•		•	Subtotal:	39

Notability Evaluation

Points	3	9	15	21	27	Score
Feature	Local	District	Regional	National	International	0
Form	Local	District	Regional	National	International	0
Age 100+	Local	District	Regional	National	International	0
Association	Local	District	Regional	National	International	0
Commemoration	Local	District	Regional	National	International	0
Remnant	Local	District	Regional	National	International	0
Relict	Local	District	Regional	National	International	0
Source	Local	District	Regional	National	International	0
Rarity	Local	District	Regional	National	International	0
Endangered	Local	District	Regional	National	International	0
					Subtotal:	0

Total Points 102

Note: Only trees with particular values are awarded points under the **Notability Comments:**

notability evaluation criteria.


General Comments Height (in metres): 13.6

Canopy Spread (in metres): GBH (Girth at Breast Height in metres): 2.38



ISO 9001

Picture Reference: 177a



Tree Evaluation Score Sheet

Existing Tree Number: 177

Name of Tree: Phoenix canariensis (Palms)
Property Address: 121 Firth Street, Matamata

Legal Description: Part Section 79 Blk: II SD: TAPAPA

Assessment: 3369 Parcel: 30725

Condition Evaluation

Points	3	9	15	21	27	Score
Form	Poor	Moderate	Good	Very good	Specimen	15
Occurrence	Predominant	Common	Infrequent	Rare	Very Rare	9
Vigour/Vitality	Poor	Some	Good	Very good	Excellent	15
Function	Minor	Useful	Important	Significant	Major	9
Age (years)	10+	20+	40+	80+	100+	15
					Subtotal:	63

Amenity Evaluation

Points	3	9	15	21	27	Score
Stature (m)	3 to 8	9 to 14	15 to 20	21 to 26	27+	9
Visibility (km)	0.5	1	2	4	8	3
Proximity	Forest	Parkland	Group 10+	Group3+	Solitary	15
Role	Minor	Moderate	Important	Significant	Major	9
Climate	Minor	Moderate	Important	Significant	Major	3
					Subtotal:	39

Notability Evaluation

Points	3	9	15	21	27	Score
Feature	Local	District	Regional	National	International	0
Form	Local	District	Regional	National	International	0
Age 100+	Local	District	Regional	National	International	0
Association	Local	District	Regional	National	International	0
Commemoration	Local	District	Regional	National	International	0
Remnant	Local	District	Regional	National	International	0
Relict	Local	District	Regional	National	International	0
Source	Local	District	Regional	National	International	0
Rarity	Local	District	Regional	National	International	0
Endangered	Local	District	Regional	National	International	0
					Subtotal:	0

Total Points 102

Notability Comments: Note: Only trees with particular values are awarded points under the

notability evaluation criteria.

General Comments • Height (in metres): 13.2

• Canopy Spread (in metres): 8

GBH (Girth at Breast Height in metres): 2.4

Picture Reference: 177b



Tree Evaluation Score Sheet

Existing Tree Number: 177

Name of Tree: Phoenix canariensis (Palms) 121 Firth Street, Matamata Property Address:

Part Section 79 Blk: II SD: TAPAPA Legal Description:

Assessment: 3369 Parcel: 30725

Condition Evaluation

Points	3	9	15	21	27	Score
Form	Poor	Moderate	Good	Very good	Specimen	15
Occurrence	Predominant	Common	Infrequent	Rare	Very Rare	9
Vigour/Vitality	Poor	Some	Good	Very good	Excellent	15
Function	Minor	Useful	Important	Significant	Major	9
Age (years)	10+	20+	40+	80+	100+	15
					Subtotal:	63

Amenity Evaluation

Points	3	9	15	21	27	Score
Stature (m)	3 to 8	9 to 14	15 to 20	21 to 26	27+	9
Visibility (km)	0.5	1	2	4	8	3
Proximity	Forest	Parkland	Group 10+	Group3+	Solitary	15
Role	Minor	Moderate	Important	Significant	Major	9
Climate	Minor	Moderate	Important	Significant	Major	3
	•		•	•	Subtotal:	39

Notability Evaluation

Points	3	9	15	21	27	Score
Feature	Local	District	Regional	National	International	0
Form	Local	District	Regional	National	International	0
Age 100+	Local	District	Regional	National	International	0
Association	Local	District	Regional	National	International	0
Commemoration	Local	District	Regional	National	International	0
Remnant	Local	District	Regional	National	International	0
Relict	Local	District	Regional	National	International	0
Source	Local	District	Regional	National	International	0
Rarity	Local	District	Regional	National	International	0
Endangered	Local	District	Regional	National	International	0
					Subtotal:	0

Total Points 102

matamata

Note: Only trees with particular values are awarded points under the **Notability Comments:**

notability evaluation criteria.

General Comments Height (in metres): 13.8

Canopy Spread (in metres):

GBH (Girth at Breast Height in metres): 2.37

Picture Reference: 177c



Tree Evaluation Score Sheet

Existing Tree Number: 177

Name of Tree: Phoenix canariensis (Palms)
Property Address: 121 Firth Street, Matamata

Legal Description: Part Section 79 Blk: II SD: TAPAPA

Assessment: 3369 Parcel: 30725

Condition Evaluation

Points	3	9	15	21	27	Score
Form	Poor	Moderate	Good	Very good	Specimen	15
Occurrence	Predominant	Common	Infrequent	Rare	Very Rare	9
Vigour/Vitality	Poor	Some	Good	Very good	Excellent	15
Function	Minor	Useful	Important	Significant	Major	9
Age (years)	10+	20+	40+	80+	100+	15
	•		•	-	Subtotal:	63

Amenity Evaluation

Points	3	9	15	21	27	Score
Stature (m)	3 to 8	9 to 14	15 to 20	21 to 26	27+	9
Visibility (km)	0.5	1	2	4	8	3
Proximity	Forest	Parkland	Group 10+	Group3+	Solitary	15
Role	Minor	Moderate	Important	Significant	Major	9
Climate	Minor	Moderate	Important	Significant	Major	3
					Subtotal:	39

Notability Evaluation

Points	3	9	15	21	27	Score
Feature	Local	District	Regional	National	International	0
Form	Local	District	Regional	National	International	0
Age 100+	Local	District	Regional	National	International	0
Association	Local	District	Regional	National	International	0
Commemoration	Local	District	Regional	National	International	0
Remnant	Local	District	Regional	National	International	0
Relict	Local	District	Regional	National	International	0
Source	Local	District	Regional	National	International	0
Rarity	Local	District	Regional	National	International	0
Endangered	Local	District	Regional	National	International	0
					Subtotal:	0

Total Points 102

Notability Comments: Note: Only trees with particular values are awarded points under the

notability evaluation criteria.


General Comments • Height (in metres): 13.6

Canopy Spread (in metres): 8GBH (Girth at Breast Height in metres): 2.3



Page 73

Picture Reference: 177d



Tree Evaluation Score Sheet

Existing Tree Number: 177

Name of Tree: Phoenix canariensis (Palms) 121 Firth Street, Matamata Property Address:

Part Section 79 Blk: II SD: TAPAPA Legal Description:

Assessment: 3369 Parcel: 30725

Condition Evaluation

Points	3	9	15	21	27	Score
Form	Poor	Moderate	Good	Very good	Specimen	15
Occurrence	Predominant	Common	Infrequent	Rare	Very Rare	9
Vigour/Vitality	Poor	Some	Good	Very good	Excellent	15
Function	Minor	Useful	Important	Significant	Major	9
Age (years)	10+	20+	40+	80+	100+	15
					Subtotal:	63

Amenity Evaluation

Points	3	9	15	21	27	Score
Stature (m)	3 to 8	9 to 14	15 to 20	21 to 26	27+	9
Visibility (km)	0.5	1	2	4	8	3
Proximity	Forest	Parkland	Group 10+	Group3+	Solitary	15
Role	Minor	Moderate	Important	Significant	Major	9
Climate	Minor	Moderate	Important	Significant	Major	3
					Subtotal:	39

Notability Evaluation

Points	3	9	15	21	27	Score
Feature	Local	District	Regional	National	International	0
Form	Local	District	Regional	National	International	0
Age 100+	Local	District	Regional	National	International	0
Association	Local	District	Regional	National	International	0
Commemoration	Local	District	Regional	National	International	0
Remnant	Local	District	Regional	National	International	0
Relict	Local	District	Regional	National	International	0
Source	Local	District	Regional	National	International	0
Rarity	Local	District	Regional	National	International	0
Endangered	Local	District	Regional	National	International	0
					Subtotal:	0

Total Points 102

Note: Only trees with particular values are awarded points under the **Notability Comments:**

notability evaluation criteria.


General Comments Height (in metres): 13.5

Canopy Spread (in metres): GBH (Girth at Breast Height in metres): 2.39



ISO 9001

Picture Reference: 177e



Tree Evaluation Score Sheet

Existing Tree Number: 177

Name of Tree: Phoenix canariensis (Palms)
Property Address: 121 Firth Street, Matamata

Legal Description: Part Section 79 Blk: II SD: TAPAPA

Assessment: 3369 Parcel: 30725

Condition Evaluation

Points	3	9	15	21	27	Score
Form	Poor	Moderate	Good	Very good	Specimen	15
Occurrence	Predominant	Common	Infrequent	Rare	Very Rare	9
Vigour/Vitality	Poor	Some	Good	Very good	Excellent	15
Function	Minor	Useful	Important	Significant	Major	9
Age (years)	10+	20+	40+	80+	100+	15
					Subtotal:	63

Amenity Evaluation

Points	3	9	15	21	27	Score
Stature (m)	3 to 8	9 to 14	15 to 20	21 to 26	27+	9
Visibility (km)	0.5	1	2	4	8	3
Proximity	Forest	Parkland	Group 10+	Group3+	Solitary	15
Role	Minor	Moderate	Important	Significant	Major	9
Climate	Minor	Moderate	Important	Significant	Major	3
		•		•	Subtotal:	39

Notability Evaluation

Points	3	9	15	21	27	Score
Feature	Local	District	Regional	National	International	0
Form	Local	District	Regional	National	International	0
Age 100+	Local	District	Regional	National	International	0
Association	Local	District	Regional	National	International	0
Commemoration	Local	District	Regional	National	International	0
Remnant	Local	District	Regional	National	International	0
Relict	Local	District	Regional	National	International	0
Source	Local	District	Regional	National	International	0
Rarity	Local	District	Regional	National	International	0
Endangered	Local	District	Regional	National	International	0
			_		Subtotal:	0

Total Points 102

Notability Comments: Note: Only trees with particular values are awarded points under the

notability evaluation criteria.

General Comments • Height (in metres): 13.6

Canopy Spread (in metres): 8GBH (Girth at Breast Height in metres): 2.36

Page 77

matamata

ISO 9001

Picture Reference: 177f



Tree Evaluation Score Sheet

Existing Tree Number: 177

Name of Tree: Liriodendron tulipifira (Tulip)
Property Address: 121 Firth Street, Matamata

Legal Description: Part Section 79 Blk: II SD: TAPAPA

Assessment: 3369 Parcel: 30725

Condition Evaluation

Points	3	9	15	21	27	Score
Form	Poor	Moderate	Good	Very good	Specimen	15
Occurrence	Predominant	Common	Infrequent	Rare	Very Rare	9
Vigour/Vitality	Poor	Some	Good	Very good	Excellent	15
Function	Minor	Useful	Important	Significant	Major	9
Age (years)	10+	20+	40+	80+	100+	21
					Subtotal:	69

Amenity Evaluation

Points	3	9	15	21	27	Score
Stature (m)	3 to 8	9 to 14	15 to 20	21 to 26	27+	27
Visibility (km)	0.5	1	2	4	8	3
Proximity	Forest	Parkland	Group 10+	Group3+	Solitary	15
Role	Minor	Moderate	Important	Significant	Major	9
Climate	Minor	Moderate	Important	Significant	Major	9
					Subtotal:	63

Notability Evaluation

Points	3	9	15	21	27	Score
Feature	Local	District	Regional	National	International	0
Form	Local	District	Regional	National	International	0
Age 100+	Local	District	Regional	National	International	0
Association	Local	District	Regional	National	International	0
Commemoration	Local	District	Regional	National	International	0
Remnant	Local	District	Regional	National	International	0
Relict	Local	District	Regional	National	International	0
Source	Local	District	Regional	National	International	0
Rarity	Local	District	Regional	National	International	0
Endangered	Local	District	Regional	National	International	0
					Subtotal:	0

Total Points 132

matamata

Notability Comments: Note: Only trees with particular values are awarded points under the

notability evaluation criteria.

General Comments • Height (in metres): 28.7

Canopy Spread (in metres): 15GBH (Girth at Breast Height in metres): 4.23

Page 79



Picture Reference: 177g



Tree Evaluation Score Sheet

Existing Tree Number: 178

Name of Tree: Liriodendron tulipifira (Tulip Tree)

54 Smith Street, Matamata Property Address:

Lot 2 DP 27301 Legal Description:

Assessment: 2149 Parcel: 14733

Condition Evaluation

Points	3	9	15	21	27	Score
Form	Poor	Moderate	Good	Very good	Specimen	15
Occurrence	Predominant	Common	Infrequent	Rare	Very Rare	15
Vigour/Vitality	Poor	Some	Good	Very good	Excellent	15
Function	Minor	Useful	Important	Significant	Major	9
Age (years)	10+	20+	40+	80+	100+	21
					Subtotal:	75

Amenity Evaluation

Points	3	9	15	21	27	Score
Stature (m)	3 to 8	9 to 14	15 to 20	21 to 26	27+	27
Visibility (km)	0.5	1	2	4	8	9
Proximity	Forest	Parkland	Group 10+	Group3+	Solitary	21
Role	Minor	Moderate	Important	Significant	Major	15
Climate	Minor	Moderate	Important	Significant	Major	9
	•		•	•	Subtotal:	81

Notability Evaluation

Points	3	9	15	21	27	Score
Feature	Local	District	Regional	National	International	0
Form	Local	District	Regional	National	International	0
Age 100+	Local	District	Regional	National	International	0
Association	Local	District	Regional	National	International	0
Commemoration	Local	District	Regional	National	International	0
Remnant	Local	District	Regional	National	International	0
Relict	Local	District	Regional	National	International	0
Source	Local	District	Regional	National	International	0
Rarity	Local	District	Regional	National	International	0
Endangered	Local	District	Regional	National	International	0
_					Subtotal:	0

Total Points 156

Note: Only trees with particular values are awarded points under the **Notability Comments:**


notability evaluation criteria.

General Comments Height (in metres): 29.2

Canopy Spread (in metres): 24

GBH (Girth at Breast Height in metres): 6.52

ISO 9001



Tree Evaluation Score Sheet

Existing Tree Number: 182

Name of Tree: Quercus robur (Oak)

Property Address: 15 Gordon Terrace, Matamata

Legal Description: Part Lot 7 DPS 20292

Assessment: 2071 Parcel: 14655

Condition Evaluation

Points	3	9	15	21	27	Score
Form	Poor	Moderate	Good	Very good	Specimen	9
Occurrence	Predominant	Common	Infrequent	Rare	Very Rare	9
Vigour/Vitality	Poor	Some	Good	Very good	Excellent	15
Function	Minor	Useful	Important	Significant	Major	9
Age (years)	10+	20+	40+	80+	100+	27
					Subtotal:	69

Amenity Evaluation

Points	3	9	15	21	27	Score
Stature (m)	3 to 8	9 to 14	15 to 20	21 to 26	27+	27
Visibility (km)	0.5	1	2	4	8	3
Proximity	Forest	Parkland	Group 10+	Group3+	Solitary	15
Role	Minor	Moderate	Important	Significant	Major	15
Climate	Minor	Moderate	Important	Significant	Major	3
					Subtotal:	63

Notability Evaluation

Points	3	9	15	21	27	Score
Feature	Local	District	Regional	National	International	0
Form	Local	District	Regional	National	International	0
Age 100+	Local	District	Regional	National	International	3
Association	Local	District	Regional	National	International	0
Commemoration	Local	District	Regional	National	International	0
Remnant	Local	District	Regional	National	International	0
Relict	Local	District	Regional	National	International	0
Source	Local	District	Regional	National	International	0
Rarity	Local	District	Regional	National	International	0
Endangered	Local	District	Regional	National	International	0
					Subtotal:	3

Total Points 135

matamata

Notability Comments: Note: Only trees with particular values are awarded points under the


notability evaluation criteria.

General Comments • Height (in metres): 25

Canopy Spread (in metres): 30

• GBH (Girth at Breast Height in metres): 4.35

ISO 9001



Tree Evaluation Score Sheet

Existing Tree Number: 185

Name of Tree: Platanus hispanica (London Plane)

Property Address: 36 Tainui Street, Matamata Legal Description: PSc 83 SET MATAMATA

Assessment: 2712 Parcel: 15296

Condition Evaluation

Points	3	9	15	21	27	Score
Form	Poor	Moderate	Good	Very good	Specimen	9
Occurrence	Predominant	Common	Infrequent	Rare	Very Rare	9
Vigour/Vitality	Poor	Some	Good	Very good	Excellent	15
Function	Minor	Useful	Important	Significant	Major	9
Age (years)	10+	20+	40+	80+	100+	15
					Subtotal:	57

Amenity Evaluation

Points	3	9	15	21	27	Score
Stature (m)	3 to 8	9 to 14	15 to 20	21 to 26	27+	21
Visibility (km)	0.5	1	2	4	8	3
Proximity	Forest	Parkland	Group 10+	Group3+	Solitary	21
Role	Minor	Moderate	Important	Significant	Major	15
Climate	Minor	Moderate	Important	Significant	Major	9
		•		•	Subtotal:	69

Notability Evaluation

Points	3	9	15	21	27	Score
Feature	Local	District	Regional	National	International	0
Form	Local	District	Regional	National	International	0
Age 100+	Local	District	Regional	National	International	0
Association	Local	District	Regional	National	International	0
Commemoration	Local	District	Regional	National	International	0
Remnant	Local	District	Regional	National	International	0
Relict	Local	District	Regional	National	International	0
Source	Local	District	Regional	National	International	0
Rarity	Local	District	Regional	National	International	0
Endangered	Local	District	Regional	National	International	0
	•	•	•	•	Subtotal:	0

Total Points 126

Notability Comments: Note: Only trees with particular values are awarded points under the

notability evaluation criteria.

General Comments • Height (in metres): 21.8

Canopy Spread (in metres): 23

• GBH (Girth at Breast Height in metres): 4.42

Picture Reference: 185a



Tree Evaluation Score Sheet

Existing Tree Number: 185

Name of Tree: Platanus hispanica (London Plane)

36 Tainui Street, Matamata Property Address: PSc 83 SET MATAMATA Legal Description:

Assessment: 2712 Parcel: 15296

Condition Evaluation

Points	3	9	15	21	27	Score
Form	Poor	Moderate	Good	Very good	Specimen	9
Occurrence	Predominant	Common	Infrequent	Rare	Very Rare	9
Vigour/Vitality	Poor	Some	Good	Very good	Excellent	15
Function	Minor	Useful	Important	Significant	Major	9
Age (years)	10+	20+	40+	80+	100+	15
					Subtotal:	57

Amenity Evaluation

Points	3	9	15	21	27	Score
Stature (m)	3 to 8	9 to 14	15 to 20	21 to 26	27+	21
Visibility (km)	0.5	1	2	4	8	3
Proximity	Forest	Parkland	Group 10+	Group3+	Solitary	21
Role	Minor	Moderate	Important	Significant	Major	15
Climate	Minor	Moderate	Important	Significant	Major	9
					Subtotal:	69

Notability Evaluation

Points	3	9	15	21	27	Score
Feature	Local	District	Regional	National	International	0
Form	Local	District	Regional	National	International	0
Age 100+	Local	District	Regional	National	International	0
Association	Local	District	Regional	National	International	0
Commemoration	Local	District	Regional	National	International	0
Remnant	Local	District	Regional	National	International	0
Relict	Local	District	Regional	National	International	0
Source	Local	District	Regional	National	International	0
Rarity	Local	District	Regional	National	International	0
Endangered	Local	District	Regional	National	International	0
					Subtotal:	0

Total Points 126

matamata

Note: Only trees with particular values are awarded points under the **Notability Comments:**

notability evaluation criteria.

General Comments Height (in metres): 22.1

Canopy Spread (in metres): 23

GBH (Girth at Breast Height in metres): 3.82

Picture Reference: 185b



Tree Evaluation Score Sheet

Existing Tree Number: 185

Name of Tree: Platanus hispanica (London Plane)

Property Address: 36 Tainui Street, Matamata Legal Description: PSc 83 SET MATAMATA

Assessment: 2712 Parcel: 15296

matamata piako district council

Condition Evaluation

Points	3	9	15	21	27	Score
Form	Poor	Moderate	Good	Very good	Specimen	9
Occurrence	Predominant	Common	Infrequent	Rare	Very Rare	9
Vigour/Vitality	Poor	Some	Good	Very good	Excellent	15
Function	Minor	Useful	Important	Significant	Major	9
Age (years)	10+	20+	40+	80+	100+	15
					Subtotal:	57

Amenity Evaluation

Points	3	9	15	21	27	Score
Stature (m)	3 to 8	9 to 14	15 to 20	21 to 26	27+	21
Visibility (km)	0.5	1	2	4	8	3
Proximity	Forest	Parkland	Group 10+	Group3+	Solitary	21
Role	Minor	Moderate	Important	Significant	Major	15
Climate	Minor	Moderate	Important	Significant	Major	9
					Subtotal:	69

Notability Evaluation

Points	3	9	15	21	27	Score
Feature	Local	District	Regional	National	International	0
Form	Local	District	Regional	National	International	0
Age 100+	Local	District	Regional	National	International	0
Association	Local	District	Regional	National	International	0
Commemoration	Local	District	Regional	National	International	0
Remnant	Local	District	Regional	National	International	0
Relict	Local	District	Regional	National	International	0
Source	Local	District	Regional	National	International	0
Rarity	Local	District	Regional	National	International	0
Endangered	Local	District	Regional	National	International	0
					Subtotal:	0

Total Points 126

Notability Comments: Note: Only trees with particular values are awarded points under the

notability evaluation criteria.

General Comments • Height (in metres): 22.7

• Canopy Spread (in metres): 23

• GBH (Girth at Breast Height in metres): 3.66

Picture Reference: 185c



Tree Evaluation Score Sheet

Existing Tree Number: 185

Name of Tree: Platanus hispanica (London Plane)

Property Address: 36 Tainui Street, Matamata Legal Description: PSc 83 SET MATAMATA

Assessment: 2712 Parcel: 15296

Condition Evaluation

Points	3	9	15	21	27	Score
Form	Poor	Moderate	Good	Very good	Specimen	9
Occurrence	Predominant	Common	Infrequent	Rare	Very Rare	9
Vigour/Vitality	Poor	Some	Good	Very good	Excellent	15
Function	Minor	Useful	Important	Significant	Major	9
Age (years)	10+	20+	40+	80+	100+	15
					Subtotal:	57

Amenity Evaluation

Points	3	9	15	21	27	Score
Stature (m)	3 to 8	9 to 14	15 to 20	21 to 26	27+	21
Visibility (km)	0.5	1	2	4	8	3
Proximity	Forest	Parkland	Group 10+	Group3+	Solitary	21
Role	Minor	Moderate	Important	Significant	Major	15
Climate	Minor	Moderate	Important	Significant	Major	9
					Subtotal:	69

Notability Evaluation

Points	3	9	15	21	27	Score
Feature	Local	District	Regional	National	International	0
Form	Local	District	Regional	National	International	0
Age 100+	Local	District	Regional	National	International	0
Association	Local	District	Regional	National	International	0
Commemoration	Local	District	Regional	National	International	0
Remnant	Local	District	Regional	National	International	0
Relict	Local	District	Regional	National	International	0
Source	Local	District	Regional	National	International	0
Rarity	Local	District	Regional	National	International	0
Endangered	Local	District	Regional	National	International	0
					Subtotal:	0

Total Points 126

Notability Comments: Note: Only trees with particular values are awarded points under the

notability evaluation criteria.

General Comments • Height (in metres): 20.66

Canopy Spread (in metres): 23

GBH (Girth at Breast Height in metres): 3.85

Picture Reference: 185d



Tree Evaluation Score Sheet

Existing Tree Number: 185

Name of Tree: Platanus hispanica (London Plane)

Property Address: 36 Tainui Street, Matamata Legal Description: PSc 83 SET MATAMATA

Assessment: 2712 Parcel: 15296

Condition Evaluation

Points	3	9	15	21	27	Score
Form	Poor	Moderate	Good	Very good	Specimen	9
Occurrence	Predominant	Common	Infrequent	Rare	Very Rare	9
Vigour/Vitality	Poor	Some	Good	Very good	Excellent	15
Function	Minor	Useful	Important	Significant	Major	9
Age (years)	10+	20+	40+	80+	100+	15
					Subtotal:	57

Amenity Evaluation

Points	3	9	15	21	27	Score
Stature (m)	3 to 8	9 to 14	15 to 20	21 to 26	27+	27
Visibility (km)	0.5	1	2	4	8	3
Proximity	Forest	Parkland	Group 10+	Group3+	Solitary	21
Role	Minor	Moderate	Important	Significant	Major	15
Climate	Minor	Moderate	Important	Significant	Major	9
					Subtotal:	75

Notability Evaluation

Points	3	9	15	21	27	Score
Feature	Local	District	Regional	National	International	0
Form	Local	District	Regional	National	International	0
Age 100+	Local	District	Regional	National	International	0
Association	Local	District	Regional	National	International	0
Commemoration	Local	District	Regional	National	International	0
Remnant	Local	District	Regional	National	International	0
Relict	Local	District	Regional	National	International	0
Source	Local	District	Regional	National	International	0
Rarity	Local	District	Regional	National	International	0
Endangered	Local	District	Regional	National	International	0
			_		Subtotal:	0

Total Points 132

Notability Comments: Note: Only trees with particular values are awarded points under the

notability evaluation criteria.

General Comments • Height (in metres): 28.6

• Canopy Spread (in metres): 28

• GBH (Girth at Breast Height in metres): 5.03

ISO 9001



Tree Evaluation Score Sheet

Existing Tree Number: 186

Name of Tree: Quercus robur, Larix decidua, Castania

sativa, Fraxinus sp. (Oak, Larch, Chestnut, Ash)

Property Address: Arawa Street, Matamata Legal Description: Section 2 SO 332296

Assessment: 36167

Parcel: 32934 & 36170

Condition Evaluation

Points	3	9	15	21	27	Score
Form	Poor	Moderate	Good	Very good	Specimen	9
Occurrence	Predominant	Common	Infrequent	Rare	Very Rare	9
Vigour/Vitality	Poor	Some	Good	Very good	Excellent	15
Function	Minor	Useful	Important	Significant	Major	15
Age (years)	10+	20+	40+	80+	100+	15
			-		Subtotal:	63

Amenity Evaluation

Points	3	9	15	21	27	Score
Stature (m)	3 to 8	9 to 14	15 to 20	21 to 26	27+	27
Visibility (km)	0.5	1	2	4	8	9
Proximity	Forest	Parkland	Group 10+	Group3+	Solitary	15
Role	Minor	Moderate	Important	Significant	Major	21
Climate	Minor	Moderate	Important	Significant	Major	9
	•	•	•	•	Subtotal:	81

Notability Evaluation

Points	3	9	15	21	27	Score
Feature	Local	District	Regional	National	International	3
Form	Local	District	Regional	National	International	0
Age 100+	Local	District	Regional	National	International	0
Association	Local	District	Regional	National	International	0
Commemoration	Local	District	Regional	National	International	0
Remnant	Local	District	Regional	National	International	9
Relict	Local	District	Regional	National	International	0
Source	Local	District	Regional	National	International	0
Rarity	Local	District	Regional	National	International	0
Endangered	Local	District	Regional	National	International	0
					Subtotal:	12

Total Points 156

Notability Comments: Note: Only trees with particular values are awarded points under the

notability evaluation criteria.

General Comments Height (in metres): 22.86

> Canopy Spread (in metres): 15

GBH (Girth at Breast Height in metres): 2.86



Picture Reference: 186



Tree Evaluation Score Sheet

Existing Tree Number: 187

Name of Tree: Quercus coccinea (Scarlet Oak) Property Address: 1 Totara Avenue, Matamata

Lot 28 DPS 7004 Legal Description:

Assessment: 2293 Parcel: 14877

Condition Evaluation

Points	3	9	15	21	27	Score
Form	Poor	Moderate	Good	Very good	Specimen	21
Occurrence	Predominant	Common	Infrequent	Rare	Very Rare	15
Vigour/Vitality	Poor	Some	Good	Very good	Excellent	15
Function	Minor	Useful	Important	Significant	Major	9
Age (years)	10+	20+	40+	80+	100+	15
					Subtotal:	75

Amenity Evaluation

Points	3	9	15	21	27	Score
Stature (m)	3 to 8	9 to 14	15 to 20	21 to 26	27+	21
Visibility (km)	0.5	1	2	4	8	3
Proximity	Forest	Parkland	Group 10+	Group3+	Solitary	21
Role	Minor	Moderate	Important	Significant	Major	21
Climate	Minor	Moderate	Important	Significant	Major	9
					Subtotal:	75

Notability Evaluation

Points	3	9	15	21	27	Score
Feature	Local	District	Regional	National	International	9
Form	Local	District	Regional	National	International	9
Age 100+	Local	District	Regional	National	International	0
Association	Local	District	Regional	National	International	0
Commemoration	Local	District	Regional	National	International	0
Remnant	Local	District	Regional	National	International	0
Relict	Local	District	Regional	National	International	0
Source	Local	District	Regional	National	International	0
Rarity	Local	District	Regional	National	International	0
Endangered	Local	District	Regional	National	International	0
_					Subtotal:	18

Total Points 168

Note: Only trees with particular values are awarded points under the **Notability Comments:**

notability evaluation criteria.

General Comments Height (in metres): 19.8

Canopy Spread (in metres): 24

GBH (Girth at Breast Height in metres): 4.1

Picture Reference: 187



Tree Evaluation Score Sheet

Existing Tree Number: 188

Name of Tree: Fagus sylvatica (European Beech)
Property Address: 9-11 Cranswick Crescent, Matamata

Legal Description: Lot 27 DP 34573

Assessment: 2764 Parcel: 30853

Condition Evaluation

Points	3	9	15	21	27	Score
Form	Poor	Moderate	Good	Very good	Specimen	9
Occurrence	Predominant	Common	Infrequent	Rare	Very Rare	15
Vigour/Vitality	Poor	Some	Good	Very good	Excellent	15
Function	Minor	Useful	Important	Significant	Major	9
Age (years)	10+	20+	40+	80+	100+	15
					Subtotal:	63

Amenity Evaluation

Points	3	9	15	21	27	Score
Stature (m)	3 to 8	9 to 14	15 to 20	21 to 26	27+	21
Visibility (km)	0.5	1	2	4	8	3
Proximity	Forest	Parkland	Group 10+	Group3+	Solitary	15
Role	Minor	Moderate	Important	Significant	Major	9
Climate	Minor	Moderate	Important	Significant	Major	3
					Subtotal:	51

Notability Evaluation

Points	3	9	15	21	27	Score
Feature	Local	District	Regional	National	International	0
Form	Local	District	Regional	National	International	0
Age 100+	Local	District	Regional	National	International	0
Association	Local	District	Regional	National	International	0
Commemoration	Local	District	Regional	National	International	0
Remnant	Local	District	Regional	National	International	0
Relict	Local	District	Regional	National	International	0
Source	Local	District	Regional	National	International	0
Rarity	Local	District	Regional	National	International	0
Endangered	Local	District	Regional	National	International	0
					Subtotal:	0

Total Points 114

Notability Comments: Note: Only trees with particular values are awarded points under the

notability evaluation criteria.

General Comments • Height (in metres): 22.2

Canopy Spread (in metres): 19GBH (Girth at Breast Height in metres): 2.96





Tree Evaluation Score Sheet

Existing Tree Number: 192

Name of Tree: Chamaecyparis Pisifera (Sawara

Cypress)

Property Address: Elizabeth Street, Matamata

Legal Description: Road Reserve Road Reserve Assessment: Parcel: Road Reserve

Condition Evaluation

Points	3	9	15	21	27	Score
Form	Poor	Moderate	Good	Very good	Specimen	9
Occurrence	Predominant	Common	Infrequent	Rare	Very Rare	15
Vigour/Vitality	Poor	Some	Good	Very good	Excellent	15
Function	Minor	Useful	Important	Significant	Major	9
Age (years)	10+	20+	40+	80+	100+	15
		-			Subtotal:	63

Amenity Evaluation

Points	3	9	15	21	27	Score
Stature (m)	3 to 8	9 to 14	15 to 20	21 to 26	27+	15
Visibility (km)	0.5	1	2	4	8	3
Proximity	Forest	Parkland	Group 10+	Group3+	Solitary	21
Role	Minor	Moderate	Important	Significant	Major	9
Climate	Minor	Moderate	Important	Significant	Major	9
				•	Subtotal:	57

Notability Evaluation

Points	3	9	15	21	27	Score
Feature	Local	District	Regional	National	International	0
Form	Local	District	Regional	National	International	0
Age 100+	Local	District	Regional	National	International	0
Association	Local	District	Regional	National	International	0
Commemoration	Local	District	Regional	National	International	0
Remnant	Local	District	Regional	National	International	0
Relict	Local	District	Regional	National	International	0
Source	Local	District	Regional	National	International	0
Rarity	Local	District	Regional	National	International	0
Endangered	Local	District	Regional	National	International	0
					Subtotal:	0

Total Points 120

Notability Comments: Note: Only trees with particular values are awarded points under the

notability evaluation criteria.

General Comments Height (in metres): 19

> Canopy Spread (in metres): 10

GBH (Girth at Breast Height in metres): 3.28

ISO 9001

Tree Evaluation Score Sheet

Existing Tree Number: 192

Name of Tree: Chamaecyparis Pisifera (Sawara

Cypress)

Property Address: Elizabeth Street, Matamata

Legal Description: Road Reserve Road Reserve Assessment: Parcel: Road Reserve

Condition Evaluation

Points	3	9	15	21	27	Score
Form	Poor	Moderate	Good	Very good	Specimen	9
Occurrence	Predominant	Common	Infrequent	Rare	Very Rare	15
Vigour/Vitality	Poor	Some	Good	Very good	Excellent	15
Function	Minor	Useful	Important	Significant	Major	9
Age (years)	10+	20+	40+	80+	100+	15
		-	-		Subtotal:	63

Amenity Evaluation

Points	3	9	15	21	27	Score
Stature (m)	3 to 8	9 to 14	15 to 20	21 to 26	27+	15
Visibility (km)	0.5	1	2	4	8	3
Proximity	Forest	Parkland	Group 10+	Group3+	Solitary	21
Role	Minor	Moderate	Important	Significant	Major	9
Climate	Minor	Moderate	Important	Significant	Major	9
				•	Subtotal:	57

Notability Evaluation

Points	3	9	15	21	27	Score
Feature	Local	District	Regional	National	International	0
Form	Local	District	Regional	National	International	0
Age 100+	Local	District	Regional	National	International	0
Association	Local	District	Regional	National	International	0
Commemoration	Local	District	Regional	National	International	0
Remnant	Local	District	Regional	National	International	0
Relict	Local	District	Regional	National	International	0
Source	Local	District	Regional	National	International	0
Rarity	Local	District	Regional	National	International	0
Endangered	Local	District	Regional	National	International	0
					Subtotal:	0

Total Points 120

Notability Comments: Note: Only trees with particular values are awarded points under the

notability evaluation criteria.

General Comments Height (in metres): 17.7

Canopy Spread (in metres):

GBH (Girth at Breast Height in metres): 2.9

ISO 9001

Tree Evaluation Score Sheet

Existing Tree Number: 192

Name of Tree: Chamaecyparis Pisifera (Sawara

Cypress)

Property Address: Elizabeth Street, Matamata

Legal Description: Road Reserve Road Reserve Assessment: Parcel: Road Reserve

Condition Evaluation

Points	3	9	15	21	27	Score
Form	Poor	Moderate	Good	Very good	Specimen	15
Occurrence	Predominant	Common	Infrequent	Rare	Very Rare	15
Vigour/Vitality	Poor	Some	Good	Very good	Excellent	15
Function	Minor	Useful	Important	Significant	Major	9
Age (years)	10+	20+	40+	80+	100+	15
	-	-		-	Subtotal:	69

Amenity Evaluation

Points	3	9	15	21	27	Score
Stature (m)	3 to 8	9 to 14	15 to 20	21 to 26	27+	15
Visibility (km)	0.5	1	2	4	8	3
Proximity	Forest	Parkland	Group 10+	Group3+	Solitary	21
Role	Minor	Moderate	Important	Significant	Major	9
Climate	Minor	Moderate	Important	Significant	Major	9
	•		•		Subtotal:	57

Notability Evaluation

Points	3	9	15	21	27	Score
Feature	Local	District	Regional	National	International	0
Form	Local	District	Regional	National	International	0
Age 100+	Local	District	Regional	National	International	0
Association	Local	District	Regional	National	International	0
Commemoration	Local	District	Regional	National	International	0
Remnant	Local	District	Regional	National	International	0
Relict	Local	District	Regional	National	International	0
Source	Local	District	Regional	National	International	0
Rarity	Local	District	Regional	National	International	0
Endangered	Local	District	Regional	National	International	0
					Subtotal:	0

Total Points 126

Notability Comments: Note: Only trees with particular values are awarded points under the

notability evaluation criteria.

General Comments Height (in metres): 19

> Canopy Spread (in metres): 10 GBH (Girth at Breast Height in metres): 3.22





Tree Evaluation Score Sheet

Existing Tree Number: 192

Name of Tree: Chamaecyparis Pisifera (Sawara

Cypress)

Property Address: Elizabeth Street, Matamata

Legal Description: Road Reserve Assessment: Road Reserve Parcel: Road Reserve

Condition Evaluation

Points	3	9	15	21	27	Score
Form	Poor	Moderate	Good	Very good	Specimen	15
Occurrence	Predominant	Common	Infrequent	Rare	Very Rare	15
Vigour/Vitality	Poor	Some	Good	Very good	Excellent	15
Function	Minor	Useful	Important	Significant	Major	9
Age (years)	10+	20+	40+	80+	100+	15
	-	-		-	Subtotal:	69

Amenity Evaluation

Points	3	9	15	21	27	Score
Stature (m)	3 to 8	9 to 14	15 to 20	21 to 26	27+	15
Visibility (km)	0.5	1	2	4	8	3
Proximity	Forest	Parkland	Group 10+	Group3+	Solitary	21
Role	Minor	Moderate	Important	Significant	Major	9
Climate	Minor	Moderate	Important	Significant	Major	9
	•		•		Subtotal:	57

Notability Evaluation

Points	3	9	15	21	27	Score
Feature	Local	District	Regional	National	International	0
Form	Local	District	Regional	National	International	0
Age 100+	Local	District	Regional	National	International	0
Association	Local	District	Regional	National	International	0
Commemoration	Local	District	Regional	National	International	0
Remnant	Local	District	Regional	National	International	0
Relict	Local	District	Regional	National	International	0
Source	Local	District	Regional	National	International	0
Rarity	Local	District	Regional	National	International	0
Endangered	Local	District	Regional	National	International	0
					Subtotal:	0

Total Points 126

Notability Comments: Note: Only trees with particular values are awarded points under the

notability evaluation criteria.

General Comments • Height (in metres): 19

• Canopy Spread (in metres): 9

• GBH (Girth at Breast Height in metres): 2.85

Tree Evaluation Score Sheet

Existing Tree Number: 192

Name of Tree: Chamaecyparis Pisifera (Sawara

Cypress)

Property Address: Elizabeth Street, Matamata

Legal Description: Road Reserve Assessment: Road Reserve Parcel: Road Reserve

Condition Evaluation

Points	3	9	15	21	27	Score
Form	Poor	Moderate	Good	Very good	Specimen	15
Occurrence	Predominant	Common	Infrequent	Rare	Very Rare	15
Vigour/Vitality	Poor	Some	Good	Very good	Excellent	15
Function	Minor	Useful	Important	Significant	Major	9
Age (years)	10+	20+	40+	80+	100+	15
					Subtotal:	69

Amenity Evaluation

Points	3	9	15	21	27	Score
Stature (m)	3 to 8	9 to 14	15 to 20	21 to 26	27+	15
Visibility (km)	0.5	1	2	4	8	3
Proximity	Forest	Parkland	Group 10+	Group3+	Solitary	21
Role	Minor	Moderate	Important	Significant	Major	9
Climate	Minor	Moderate	Important	Significant	Major	9
	•	•	•	•	Subtotal:	57

Notability Evaluation

Points	3	9	15	21	27	Score
Feature	Local	District	Regional	National	International	0
Form	Local	District	Regional	National	International	0
Age 100+	Local	District	Regional	National	International	0
Association	Local	District	Regional	National	International	0
Commemoration	Local	District	Regional	National	International	0
Remnant	Local	District	Regional	National	International	0
Relict	Local	District	Regional	National	International	0
Source	Local	District	Regional	National	International	0
Rarity	Local	District	Regional	National	International	0
Endangered	Local	District	Regional	National	International	0
					Subtotal:	0

Total Points 126

Notability Comments: Note: Only trees with particular values are awarded points under the

notability evaluation criteria.

General Comments • Height (in metres): 17

• Canopy Spread (in metres): 9

• GBH (Girth at Breast Height in metres): 2.45

ISO 9001

Tree Evaluation Score Sheet

Existing Tree Number: 192

Name of Tree: Chamaecyparis Pisifera (Sawara

Cypress)

Property Address: Elizabeth Street, Matamata

Legal Description: Road Reserve Assessment: Road Reserve Parcel: Road Reserve

Condition Evaluation

Points	3	9	15	21	27	Score
Form	Poor	Moderate	Good	Very good	Specimen	15
Occurrence	Predominant	Common	Infrequent	Rare	Very Rare	15
Vigour/Vitality	Poor	Some	Good	Very good	Excellent	15
Function	Minor	Useful	Important	Significant	Major	9
Age (years)	10+	20+	40+	80+	100+	15
					Subtotal:	69

Amenity Evaluation

Points	3	9	15	21	27	Score
Stature (m)	3 to 8	9 to 14	15 to 20	21 to 26	27+	15
Visibility (km)	0.5	1	2	4	8	3
Proximity	Forest	Parkland	Group 10+	Group3+	Solitary	21
Role	Minor	Moderate	Important	Significant	Major	9
Climate	Minor	Moderate	Important	Significant	Major	9
				•	Subtotal:	57

Notability Evaluation

Points	3	9	15	21	27	Score
Feature	Local	District	Regional	National	International	0
Form	Local	District	Regional	National	International	0
Age 100+	Local	District	Regional	National	International	0
Association	Local	District	Regional	National	International	0
Commemoration	Local	District	Regional	National	International	0
Remnant	Local	District	Regional	National	International	0
Relict	Local	District	Regional	National	International	0
Source	Local	District	Regional	National	International	0
Rarity	Local	District	Regional	National	International	0
Endangered	Local	District	Regional	National	International	0
					Subtotal:	0

Total Points 126

Notability Comments: Note: Only trees with particular values are awarded points under the

notability evaluation criteria.

General Comments • Height (in metres): 19

Canopy Spread (in metres): 10GBH (Girth at Breast Height in metres): 2.8

Page 111



Tree Evaluation Score Sheet

Existing Tree Number: 192

Name of Tree: Chamaecyparis Pisifera (Sawara

Cypress)

Property Address: Elizabeth Street, Matamata

Legal Description: Road Reserve Assessment: Road Reserve Parcel: Road Reserve

Condition Evaluation

Points	3	9	15	21	27	Score
Form	Poor	Moderate	Good	Very good	Specimen	15
Occurrence	Predominant	Common	Infrequent	Rare	Very Rare	15
Vigour/Vitality	Poor	Some	Good	Very good	Excellent	15
Function	Minor	Useful	Important	Significant	Major	9
Age (years)	10+	20+	40+	80+	100+	15
	-	-		-	Subtotal:	69

Amenity Evaluation

Points	3	9	15	21	27	Score
Stature (m)	3 to 8	9 to 14	15 to 20	21 to 26	27+	15
Visibility (km)	0.5	1	2	4	8	3
Proximity	Forest	Parkland	Group 10+	Group3+	Solitary	21
Role	Minor	Moderate	Important	Significant	Major	9
Climate	Minor	Moderate	Important	Significant	Major	9
				•	Subtotal:	57

Notability Evaluation

Points	3	9	15	21	27	Score
Feature	Local	District	Regional	National	International	0
Form	Local	District	Regional	National	International	0
Age 100+	Local	District	Regional	National	International	0
Association	Local	District	Regional	National	International	0
Commemoration	Local	District	Regional	National	International	0
Remnant	Local	District	Regional	National	International	0
Relict	Local	District	Regional	National	International	0
Source	Local	District	Regional	National	International	0
Rarity	Local	District	Regional	National	International	0
Endangered	Local	District	Regional	National	International	0
					Subtotal:	0

Total Points 126

Notability Comments: Note: Only trees with particular values are awarded points under the

notability evaluation criteria.

General Comments • Height (in metres): 19

• Canopy Spread (in metres): 9

• GBH (Girth at Breast Height in metres): 2.66

ISO 9001

Page 113

Tree Evaluation Score Sheet

Existing Tree Number: 192

Name of Tree: Chamaecyparis Pisifera (Sawara

Cypress)

Property Address: Elizabeth Street, Matamata

Legal Description: Road Reserve Assessment: Road Reserve Parcel: Road Reserve

Condition Evaluation

Points	3	9	15	21	27	Score
Form	Poor	Moderate	Good	Very good	Specimen	15
Occurrence	Predominant	Common	Infrequent	Rare	Very Rare	15
Vigour/Vitality	Poor	Some	Good	Very good	Excellent	15
Function	Minor	Useful	Important	Significant	Major	9
Age (years)	10+	20+	40+	80+	100+	15
					Subtotal:	69

Amenity Evaluation

Points	3	9	15	21	27	Score
Stature (m)	3 to 8	9 to 14	15 to 20	21 to 26	27+	15
Visibility (km)	0.5	1	2	4	8	3
Proximity	Forest	Parkland	Group 10+	Group3+	Solitary	21
Role	Minor	Moderate	Important	Significant	Major	9
Climate	Minor	Moderate	Important	Significant	Major	9
	•	•	•	•	Subtotal:	57

Notability Evaluation

Points	3	9	15	21	27	Score
Feature	Local	District	Regional	National	International	0
Form	Local	District	Regional	National	International	0
Age 100+	Local	District	Regional	National	International	0
Association	Local	District	Regional	National	International	0
Commemoration	Local	District	Regional	National	International	0
Remnant	Local	District	Regional	National	International	0
Relict	Local	District	Regional	National	International	0
Source	Local	District	Regional	National	International	0
Rarity	Local	District	Regional	National	International	0
Endangered	Local	District	Regional	National	International	0
					Subtotal:	0

Total Points 126

Notability Comments: Note: Only trees with particular values are awarded points under the

notability evaluation criteria.

General Comments • Height (in metres): 19

Canopy Spread (in metres): 10GBH (Girth at Breast Height in metres): 2.92

Page 115

Tree Evaluation Score Sheet

Existing Tree Number: 192

Name of Tree: Chamaecyparis Pisifera (Sawara

Cypress)

Property Address: Elizabeth Street, Matamata

Legal Description: Road Reserve Assessment: Road Reserve Parcel: Road Reserve

Condition Evaluation

Points	3	9	15	21	27	Score
Form	Poor	Moderate	Good	Very good	Specimen	15
Occurrence	Predominant	Common	Infrequent	Rare	Very Rare	15
Vigour/Vitality	Poor	Some	Good	Very good	Excellent	15
Function	Minor	Useful	Important	Significant	Major	9
Age (years)	10+	20+	40+	80+	100+	15
					Subtotal:	69

Amenity Evaluation

Points	3	9	15	21	27	Score
Stature (m)	3 to 8	9 to 14	15 to 20	21 to 26	27+	15
Visibility (km)	0.5	1	2	4	8	3
Proximity	Forest	Parkland	Group 10+	Group3+	Solitary	21
Role	Minor	Moderate	Important	Significant	Major	9
Climate	Minor	Moderate	Important	Significant	Major	9
	•	•	•	•	Subtotal:	57

Notability Evaluation

Points	3	9	15	21	27	Score
Feature	Local	District	Regional	National	International	0
Form	Local	District	Regional	National	International	0
Age 100+	Local	District	Regional	National	International	0
Association	Local	District	Regional	National	International	0
Commemoration	Local	District	Regional	National	International	0
Remnant	Local	District	Regional	National	International	0
Relict	Local	District	Regional	National	International	0
Source	Local	District	Regional	National	International	0
Rarity	Local	District	Regional	National	International	0
Endangered	Local	District	Regional	National	International	0
					Subtotal:	0

Total Points 126

Notability Comments: Note: Only trees with particular values are awarded points under the

notability evaluation criteria.

General Comments • Height (in metres): 20

• Canopy Spread (in metres): 9

• GBH (Girth at Breast Height in metres): 3.38

ISO 9001

Tree Evaluation Score Sheet

Existing Tree Number: 192

Name of Tree: Chamaecyparis Pisifera (Sawara

Cypress)

Property Address: Elizabeth Street, Matamata

Legal Description: Road Reserve Road Reserve Assessment: Parcel: Road Reserve

Condition Evaluation

Points	3	9	15	21	27	Score
Form	Poor	Moderate	Good	Very good	Specimen	15
Occurrence	Predominant	Common	Infrequent	Rare	Very Rare	15
Vigour/Vitality	Poor	Some	Good	Very good	Excellent	15
Function	Minor	Useful	Important	Significant	Major	9
Age (years)	10+	20+	40+	80+	100+	15
	-				Subtotal:	69

Amenity Evaluation

Points	3	9	15	21	27	Score
Stature (m)	3 to 8	9 to 14	15 to 20	21 to 26	27+	15
Visibility (km)	0.5	1	2	4	8	3
Proximity	Forest	Parkland	Group 10+	Group3+	Solitary	21
Role	Minor	Moderate	Important	Significant	Major	9
Climate	Minor	Moderate	Important	Significant	Major	9
	•	•	•	•	Subtotal:	57

Notability Evaluation

Points	3	9	15	21	27	Score
Feature	Local	District	Regional	National	International	0
Form	Local	District	Regional	National	International	0
Age 100+	Local	District	Regional	National	International	0
Association	Local	District	Regional	National	International	0
Commemoration	Local	District	Regional	National	International	0
Remnant	Local	District	Regional	National	International	0
Relict	Local	District	Regional	National	International	0
Source	Local	District	Regional	National	International	0
Rarity	Local	District	Regional	National	International	0
Endangered	Local	District	Regional	National	International	0
					Subtotal:	0

Total Points 126

Notability Comments: Note: Only trees with particular values are awarded points under the

notability evaluation criteria.

General Comments Height (in metres): 18.3

Canopy Spread (in metres):

GBH (Girth at Breast Height in metres): 2.7

ISO 9001

Tree Evaluation Score Sheet

Existing Tree Number: 192

Name of Tree: Chamaecyparis Pisifera (Sawara

Cypress)

Property Address: Elizabeth Street, Matamata

Legal Description: Road Reserve Assessment: Road Reserve Parcel: Road Reserve

Condition Evaluation

Points	3	9	15	21	27	Score
Form	Poor	Moderate	Good	Very good	Specimen	15
Occurrence	Predominant	Common	Infrequent	Rare	Very Rare	15
Vigour/Vitality	Poor	Some	Good	Very good	Excellent	15
Function	Minor	Useful	Important	Significant	Major	9
Age (years)	10+	20+	40+	80+	100+	15
	-	-		-	Subtotal:	69

Amenity Evaluation

Points	3	9	15	21	27	Score
Stature (m)	3 to 8	9 to 14	15 to 20	21 to 26	27+	15
Visibility (km)	0.5	1	2	4	8	3
Proximity	Forest	Parkland	Group 10+	Group3+	Solitary	21
Role	Minor	Moderate	Important	Significant	Major	9
Climate	Minor	Moderate	Important	Significant	Major	9
	•	•	•	•	Subtotal:	57

Notability Evaluation

Points	3	9	15	21	27	Score
Feature	Local	District	Regional	National	International	0
Form	Local	District	Regional	National	International	0
Age 100+	Local	District	Regional	National	International	0
Association	Local	District	Regional	National	International	0
Commemoration	Local	District	Regional	National	International	0
Remnant	Local	District	Regional	National	International	0
Relict	Local	District	Regional	National	International	0
Source	Local	District	Regional	National	International	0
Rarity	Local	District	Regional	National	International	0
Endangered	Local	District	Regional	National	International	0
			_		Subtotal:	0

Total Points 126

matamata

Notability Comments: Note: Only trees with particular values are awarded points under the

notability evaluation criteria.

General Comments • Height (in metres): 18.8

Canopy Spread (in metres):

• GBH (Girth at Breast Height in metres): 3.1

Tree Evaluation Score Sheet

Existing Tree Number: 192

Name of Tree: Chamaecyparis Pisifera (Sawara

Cypress)

Property Address: Elizabeth Street, Matamata

Legal Description: Road Reserve Assessment: Road Reserve Parcel: Road Reserve

Condition Evaluation

Points	3	9	15	21	27	Score
Form	Poor	Moderate	Good	Very good	Specimen	15
Occurrence	Predominant	Common	Infrequent	Rare	Very Rare	15
Vigour/Vitality	Poor	Some	Good	Very good	Excellent	15
Function	Minor	Useful	Important	Significant	Major	9
Age (years)	10+	20+	40+	80+	100+	15
					Subtotal:	69

Amenity Evaluation

Points	3	9	15	21	27	Score
Stature (m)	3 to 8	9 to 14	15 to 20	21 to 26	27+	15
Visibility (km)	0.5	1	2	4	8	3
Proximity	Forest	Parkland	Group 10+	Group3+	Solitary	21
Role	Minor	Moderate	Important	Significant	Major	9
Climate	Minor	Moderate	Important	Significant	Major	9
	•	•	•	•	Subtotal:	57

Notability Evaluation

Points	3	9	15	21	27	Score
Feature	Local	District	Regional	National	International	0
Form	Local	District	Regional	National	International	0
Age 100+	Local	District	Regional	National	International	0
Association	Local	District	Regional	National	International	0
Commemoration	Local	District	Regional	National	International	0
Remnant	Local	District	Regional	National	International	0
Relict	Local	District	Regional	National	International	0
Source	Local	District	Regional	National	International	0
Rarity	Local	District	Regional	National	International	0
Endangered	Local	District	Regional	National	International	0
			_		Subtotal:	0

Total Points 126

Notability Comments: Note: Only trees with particular values are awarded points under the

notability evaluation criteria.

General Comments • Height (in metres): 18.98

Canopy Spread (in metres):

• GBH (Girth at Breast Height in metres): 3.32

Tree Evaluation Score Sheet

Existing Tree Number: 192

Name of Tree: Chamaecyparis Pisifera (Sawara

Cypress)

Property Address: Elizabeth Street, Matamata

Legal Description: Road Reserve Assessment: Road Reserve Parcel: Road Reserve

Condition Evaluation

Points	3	9	15	21	27	Score
Form	Poor	Moderate	Good	Very good	Specimen	15
Occurrence	Predominant	Common	Infrequent	Rare	Very Rare	15
Vigour/Vitality	Poor	Some	Good	Very good	Excellent	15
Function	Minor	Useful	Important	Significant	Major	9
Age (years)	10+	20+	40+	80+	100+	15
	-	-		-	Subtotal:	69

Amenity Evaluation

Points	3	9	15	21	27	Score
Stature (m)	3 to 8	9 to 14	15 to 20	21 to 26	27+	15
Visibility (km)	0.5	1	2	4	8	3
Proximity	Forest	Parkland	Group 10+	Group3+	Solitary	21
Role	Minor	Moderate	Important	Significant	Major	9
Climate	Minor	Moderate	Important	Significant	Major	9
	•	•	•	•	Subtotal:	57

Notability Evaluation

Points	3	9	15	21	27	Score
Feature	Local	District	Regional	National	International	0
Form	Local	District	Regional	National	International	0
Age 100+	Local	District	Regional	National	International	0
Association	Local	District	Regional	National	International	0
Commemoration	Local	District	Regional	National	International	0
Remnant	Local	District	Regional	National	International	0
Relict	Local	District	Regional	National	International	0
Source	Local	District	Regional	National	International	0
Rarity	Local	District	Regional	National	International	0
Endangered	Local	District	Regional	National	International	0
	•	•	•	•	Subtotal:	0

Total Points 126

Notability Comments: Note: Only trees with particular values are awarded points under the

notability evaluation criteria.

General Comments • Height (in metres): 18.3

• Canopy Spread (in metres): 11

• GBH (Girth at Breast Height in metres): 3.26

Tree Evaluation Score Sheet

Existing Tree Number: 192

Name of Tree: Chamaecyparis Pisifera (Sawara

Cypress)

Property Address: Elizabeth Street, Matamata

Legal Description: Road Reserve Road Reserve Assessment: Parcel: Road Reserve

Condition Evaluation

Points	3	9	15	21	27	Score
Form	Poor	Moderate	Good	Very good	Specimen	15
Occurrence	Predominant	Common	Infrequent	Rare	Very Rare	15
Vigour/Vitality	Poor	Some	Good	Very good	Excellent	15
Function	Minor	Useful	Important	Significant	Major	9
Age (years)	10+	20+	40+	80+	100+	15
					Subtotal:	69

Amenity Evaluation

Points	3	9	15	21	27	Score
Stature (m)	3 to 8	9 to 14	15 to 20	21 to 26	27+	15
Visibility (km)	0.5	1	2	4	8	3
Proximity	Forest	Parkland	Group 10+	Group3+	Solitary	21
Role	Minor	Moderate	Important	Significant	Major	9
Climate	Minor	Moderate	Important	Significant	Major	9
					Subtotal:	57

Notability Evaluation

Points	3	9	15	21	27	Score
Feature	Local	District	Regional	National	International	0
Form	Local	District	Regional	National	International	0
Age 100+	Local	District	Regional	National	International	0
Association	Local	District	Regional	National	International	0
Commemoration	Local	District	Regional	National	International	0
Remnant	Local	District	Regional	National	International	0
Relict	Local	District	Regional	National	International	0
Source	Local	District	Regional	National	International	0
Rarity	Local	District	Regional	National	International	0
Endangered	Local	District	Regional	National	International	0
					Subtotal:	0

Total Points 126

matamata

Notability Comments: Note: Only trees with particular values are awarded points under the

notability evaluation criteria.

General Comments Height (in metres): 17.7

> Canopy Spread (in metres): 10

GBH (Girth at Breast Height in metres): 2.61

Tree Evaluation Score Sheet

Existing Tree Number: 192

Name of Tree: Chamaecyparis Pisifera (Sawara

Cypress)

Property Address: Elizabeth Street, Matamata

Legal Description: Road Reserve Assessment: Road Reserve Parcel: Road Reserve

Condition Evaluation

Points	3	9	15	21	27	Score
Form	Poor	Moderate	Good	Very good	Specimen	15
Occurrence	Predominant	Common	Infrequent	Rare	Very Rare	15
Vigour/Vitality	Poor	Some	Good	Very good	Excellent	15
Function	Minor	Useful	Important	Significant	Major	9
Age (years)	10+	20+	40+	80+	100+	15
					Subtotal:	69

Amenity Evaluation

Points	3	9	15	21	27	Score
Stature (m)	3 to 8	9 to 14	15 to 20	21 to 26	27+	15
Visibility (km)	0.5	1	2	4	8	3
Proximity	Forest	Parkland	Group 10+	Group3+	Solitary	21
Role	Minor	Moderate	Important	Significant	Major	9
Climate	Minor	Moderate	Important	Significant	Major	9
	•	•	•	•	Subtotal:	57

Notability Evaluation

Points	3	9	15	21	27	Score
Feature	Local	District	Regional	National	International	0
Form	Local	District	Regional	National	International	0
Age 100+	Local	District	Regional	National	International	0
Association	Local	District	Regional	National	International	0
Commemoration	Local	District	Regional	National	International	0
Remnant	Local	District	Regional	National	International	0
Relict	Local	District	Regional	National	International	0
Source	Local	District	Regional	National	International	0
Rarity	Local	District	Regional	National	International	0
Endangered	Local	District	Regional	National	International	0
			_		Subtotal:	0

Total Points 126

Notability Comments: Note: Only trees with particular values are awarded points under the

notability evaluation criteria.

General Comments • Height (in metres): 16.9

• Canopy Spread (in metres): 12

• GBH (Girth at Breast Height in metres): 2.96

Tree Evaluation Score Sheet

Existing Tree Number: 194

Name of Tree: Agathis australis (Kauri)

540 Peria Road, RD 2, Matamata Property Address:

Sec 150 SET: MATAMATA Legal Description:

Assessment: 979 Parcel: 13563

Condition Evaluation

Points	3	9	15	21	27	Score
Form	Poor	Moderate	Good	Very good	Specimen	15
Occurrence	Predominant	Common	Infrequent	Rare	Very Rare	9
Vigour/Vitality	Poor	Some	Good	Very good	Excellent	9
Function	Minor	Useful	Important	Significant	Major	9
Age (years)	10+	20+	40+	80+	100+	21
					Subtotal:	63

Amenity Evaluation

Points	3	9	15	21	27	Score
Stature (m)	3 to 8	9 to 14	15 to 20	21 to 26	27+	27
Visibility (km)	0.5	1	2	4	8	3
Proximity	Forest	Parkland	Group 10+	Group3+	Solitary	15
Role	Minor	Moderate	Important	Significant	Major	3
Climate	Minor	Moderate	Important	Significant	Major	3
			•	•	Subtotal:	5 1

Notability Evaluation

Points	3	9	15	21	27	Score
Feature	Local	District	Regional	National	International	0
Form	Local	District	Regional	National	International	0
Age 100+	Local	District	Regional	National	International	0
Association	Local	District	Regional	National	International	0
Commemoration	Local	District	Regional	National	International	0
Remnant	Local	District	Regional	National	International	0
Relict	Local	District	Regional	National	International	0
Source	Local	District	Regional	National	International	0
Rarity	Local	District	Regional	National	International	0
Endangered	Local	District	Regional	National	International	0
					Subtotal:	0

Total Points 114

Note: Only trees with particular values are awarded points under the **Notability Comments:**

notability evaluation criteria.


General Comments Height (in metres): 27.8

Canopy Spread (in metres): 8

GBH (Girth at Breast Height in metres):

ISO 9001

Picture Reference: 194b



Tree Evaluation Score Sheet

Existing Tree Number: 194

Name of Tree: Liriodendron tulipifira (Tulip) 540 Peria Road, RD 2, Matamata Property Address:

Sec 150 SET: MATAMATA Legal Description:

Assessment: 979 Parcel: 13563

Condition Evaluation

Points	3	9	15	21	27	Score
Form	Poor	Moderate	Good	Very good	Specimen	15
Occurrence	Predominant	Common	Infrequent	Rare	Very Rare	15
Vigour/Vitality	Poor	Some	Good	Very good	Excellent	15
Function	Minor	Useful	Important	Significant	Major	9
Age (years)	10+	20+	40+	80+	100+	21
					Subtotal:	75

Amenity Evaluation

Points	3	9	15	21	27	Score
Stature (m)	3 to 8	9 to 14	15 to 20	21 to 26	27+	27
Visibility (km)	0.5	1	2	4	8	9
Proximity	Forest	Parkland	Group 10+	Group3+	Solitary	15
Role	Minor	Moderate	Important	Significant	Major	21
Climate	Minor	Moderate	Important	Significant	Major	9
			•		Subtotal:	81

Notability Evaluation

Points	3	9	15	21	27	Score
Feature	Local	District	Regional	National	International	9
Form	Local	District	Regional	National	International	0
Age 100+	Local	District	Regional	National	International	0
Association	Local	District	Regional	National	International	0
Commemoration	Local	District	Regional	National	International	0
Remnant	Local	District	Regional	National	International	0
Relict	Local	District	Regional	National	International	0
Source	Local	District	Regional	National	International	0
Rarity	Local	District	Regional	National	International	0
Endangered	Local	District	Regional	National	International	0
					Subtotal:	9

Total Points 165

Note: Only trees with particular values are awarded points under the **Notability Comments:**

notability evaluation criteria.

General Comments Height (in metres): 30

Canopy Spread (in metres): 22

GBH (Girth at Breast Height in metres): 9.12

Picture Reference: 194a



Tree Evaluation Score Sheet

Existing Tree Number: 195

Name of Tree: Coronocarpus lavegatus (Karaka) Property Address: 498 Peria Road, RD 2, Matamata

Legal Description: Lot 3 DP 368092

Assessment: 40250 Parcel: 40244

Condition Evaluation

Points	3	9	15	21	27	Score
Form	Poor	Moderate	Good	Very good	Specimen	9
Occurrence	Predominant	Common	Infrequent	Rare	Very Rare	15
Vigour/Vitality	Poor	Some	Good	Very good	Excellent	15
Function	Minor	Useful	Important	Significant	Major	9
Age (years)	10+	20+	40+	80+	100+	21
					Subtotal:	69

Amenity Evaluation

Points	3	9	15	21	27	Score
Stature (m)	3 to 8	9 to 14	15 to 20	21 to 26	27+	9
Visibility (km)	0.5	1	2	4	8	9
Proximity	Forest	Parkland	Group 10+	Group3+	Solitary	27
Role	Minor	Moderate	Important	Significant	Major	15
Climate	Minor	Moderate	Important	Significant	Major	3
					Subtotal:	63

Notability Evaluation

Points	3	9	15	21	27	Score
Feature	Local	District	Regional	National	International	0
Form	Local	District	Regional	National	International	0
Age 100+	Local	District	Regional	National	International	0
Association	Local	District	Regional	National	International	9
Commemoration	Local	District	Regional	National	International	0
Remnant	Local	District	Regional	National	International	0
Relict	Local	District	Regional	National	International	0
Source	Local	District	Regional	National	International	0
Rarity	Local	District	Regional	National	International	0
Endangered	Local	District	Regional	National	International	0
	<u> </u>		<u> </u>	_	Subtotal:	9

Total Points 141

Notability Comments: Note: Only trees with particular values are awarded points under the

notability evaluation criteria. District heritage trail site 26

General Comments • Height (in metres): 10.8

Canopy Spread (in metres):

GBH (Girth at Breast Height in metres): N/A too much ivy to

measure

Picture Reference: 195



Tree Evaluation Score Sheet

Existing Tree Number: 196

Name of Tree: Dacrycarpus dacrydioides, Alectryon

excelsus, Beilschmiedia tawa (Kahikatea, Titoki, Tawa)

Property Address: 438 Peria Road, RD 2, Matamata

Legal Description: Lot 23 DP 1297

Assessment: 982 Parcel: 35056

Condition Evaluation

Points	3	9	15	21	27	Score
Form	Poor	Moderate	Good	Very good	Specimen	15
Occurrence	Predominant	Common	Infrequent	Rare	Very Rare	15
Vigour/Vitality	Poor	Some	Good	Very good	Excellent	15
Function	Minor	Useful	Important	Significant	Major	15
Age (years)	10+	20+	40+	80+	100+	21
				-	Subtotal:	81

Amenity Evaluation

Points	3	9	15	21	27	Score
Stature (m)	3 to 8	9 to 14	15 to 20	21 to 26	27+	27
Visibility (km)	0.5	1	2	4	8	9
Proximity	Forest	Parkland	Group 10+	Group3+	Solitary	15
Role	Minor	Moderate	Important	Significant	Major	21
Climate	Minor	Moderate	Important	Significant	Major	15
					Subtotal:	87

Notability Evaluation

Points	3	9	15	21	27	Score
Feature	Local	District	Regional	National	International	0
Form	Local	District	Regional	National	International	0
Age 100+	Local	District	Regional	National	International	0
Association	Local	District	Regional	National	International	0
Commemoration	Local	District	Regional	National	International	0
Remnant	Local	District	Regional	National	International	0
Relict	Local	District	Regional	National	International	0
Source	Local	District	Regional	National	International	0
Rarity	Local	District	Regional	National	International	0
Endangered	Local	District	Regional	National	International	0
					Subtotal:	0

Total Points 168

Notability Comments: Note: Only trees with particular values are awarded points under the

notability evaluation criteria.

General Comments • Height (in metres): 33

Canopy Spread (in metres): 10GBH (Girth at Breast Height in metres): 2.24

Page 137



Picture Reference: 196



Tree Evaluation Score Sheet

Existing Tree Number: 197

Name of Tree: Quercus robur (Oak) Property Address: Hohaia Street, Matamata

PtB: XII & XXII Twn: MATAMATA Legal Description:

Assessment: 2863 Parcel: 15447

Condition Evaluation

Points	3	9	15	21	27	Score
Form	Poor	Moderate	Good	Very good	Specimen	15
Occurrence	Predominant	Common	Infrequent	Rare	Very Rare	9
Vigour/Vitality	Poor	Some	Good	Very good	Excellent	15
Function	Minor	Useful	Important	Significant	Major	15
Age (years)	10+	20+	40+	80+	100+	21
		-	-	•	Subtotal:	75

Amenity Evaluation

Points	3	9	15	21	27	Score
Stature (m)	3 to 8	9 to 14	15 to 20	21 to 26	27+	21
Visibility (km)	0.5	1	2	4	8	3
Proximity	Forest	Parkland	Group 10+	Group3+	Solitary	21
Role	Minor	Moderate	Important	Significant	Major	15
Climate	Minor	Moderate	Important	Significant	Major	9
					Subtotal:	69

Notability Evaluation

Points	3	9	15	21	27	Score
Feature	Local	District	Regional	National	International	0
Form	Local	District	Regional	National	International	0
Age 100+	Local	District	Regional	National	International	3
Association	Local	District	Regional	National	International	0
Commemoration	Local	District	Regional	National	International	9
Remnant	Local	District	Regional	National	International	0
Relict	Local	District	Regional	National	International	0
Source	Local	District	Regional	National	International	0
Rarity	Local	District	Regional	National	International	0
Endangered	Local	District	Regional	National	International	0
		_		_	Subtotal:	12

Total Points 156

Notability Comments: Note: Only trees with particular values are awarded points under the

notability evaluation criteria.

Planted in 1917 to commemorate the first four locals to die at Gallipoli.

General Comments Height (in metres): 18.7

Canopy Spread (in metres): 26 GBH (Girth at Breast Height in metres): 3.44





Picture Reference: 197a



Tree Evaluation Score Sheet

Existing Tree Number: 197

Name of Tree: Quercus robur (Oak)
Property Address: Hohaia Street, Matamata

Legal Description: PtB: XII & XXII Twn: MATAMATA

Assessment: 2863 Parcel: 15447

Condition Evaluation

Points	3	9	15	21	27	Score
Form	Poor	Moderate	Good	Very good	Specimen	15
Occurrence	Predominant	Common	Infrequent	Rare	Very Rare	9
Vigour/Vitality	Poor	Some	Good	Very good	Excellent	15
Function	Minor	Useful	Important	Significant	Major	15
Age (years)	10+	20+	40+	80+	100+	21
					Subtotal:	75

Amenity Evaluation

Points	3	9	15	21	27	Score
Stature (m)	3 to 8	9 to 14	15 to 20	21 to 26	27+	21
Visibility (km)	0.5	1	2	4	8	3
Proximity	Forest	Parkland	Group 10+	Group3+	Solitary	21
Role	Minor	Moderate	Important	Significant	Major	15
Climate	Minor	Moderate	Important	Significant	Major	9
	•	•	•	•	Subtotal:	69

Notability Evaluation

Points	3	9	15	21	27	Score
Feature	Local	District	Regional	National	International	0
Form	Local	District	Regional	National	International	0
Age 100+	Local	District	Regional	National	International	3
Association	Local	District	Regional	National	International	0
Commemoration	Local	District	Regional	National	International	9
Remnant	Local	District	Regional	National	International	0
Relict	Local	District	Regional	National	International	0
Source	Local	District	Regional	National	International	0
Rarity	Local	District	Regional	National	International	0
Endangered	Local	District	Regional	National	International	0
	_	_	_		Subtotal:	12

Total Points 156

Notability Comments: Note: Only trees with particular values are awarded points under the

notability evaluation criteria.

Planted in 1917 to commemorate the first four locals to die at Gallipoli.

General Comments • Height (in metres): 16.7

Canopy Spread (in metres): 22GBH (Girth at Breast Height in metres): 3.27



Page 141

Picture Reference: 197b



Tree Evaluation Score Sheet

Existing Tree Number: 200

Name of Tree: Dacrycarpus dacrydioides (Kahikatea)
Property Address: 434 Waharoa Road East, Waharoa

Legal Description: Lot 1 DPS 69701

Assessment: 892 Parcel: 13476

Condition Evaluation

Points	3	9	15	21	27	Score
Form	Poor	Moderate	Good	Very good	Specimen	15
Occurrence	Predominant	Common	Infrequent	Rare	Very Rare	15
Vigour/Vitality	Poor	Some	Good	Very good	Excellent	15
Function	Minor	Useful	Important	Significant	Major	15
Age (years)	10+	20+	40+	80+	100+	21
					Subtotal:	81

Amenity Evaluation

Points	3	9	15	21	27	Score
Stature (m)	3 to 8	9 to 14	15 to 20	21 to 26	27+	27
Visibility (km)	0.5	1	2	4	8	9
Proximity	Forest	Parkland	Group 10+	Group3+	Solitary	15
Role	Minor	Moderate	Important	Significant	Major	15
Climate	Minor	Moderate	Important	Significant	Major	9
					Subtotal:	75

Notability Evaluation

Points	3	9	15	21	27	Score
Feature	Local	District	Regional	National	International	0
Form	Local	District	Regional	National	International	0
Age 100+	Local	District	Regional	National	International	0
Association	Local	District	Regional	National	International	0
Commemoration	Local	District	Regional	National	International	0
Remnant	Local	District	Regional	National	International	3
Relict	Local	District	Regional	National	International	0
Source	Local	District	Regional	National	International	0
Rarity	Local	District	Regional	National	International	0
Endangered	Local	District	Regional	National	International	0
					Subtotal:	3

Total Points 159

Notability Comments: Note: Only trees with particular values are awarded points under the

notability evaluation criteria.

General Comments • Height (in metres): 28.6

• Canopy Spread (in metres): 12

GBH (Girth at Breast Height in metres): 2.52

ISO 9001



Tree Evaluation Score Sheet

Existing Tree Number: 201

Name of Tree: Quercus robur (Oak)

Property Address: (immediately to North of number 49) Factory Road, Waharoa

Legal Description: Lot 2 DP 387299

Assessment: 40495 Parcel: 40492

Condition Evaluation

Points	3	9	15	21	27	Score
Form	Poor	Moderate	Good	Very good	Specimen	9
Occurrence	Predominant	Common	Infrequent	Rare	Very Rare	9
Vigour/Vitality	Poor	Some	Good	Very good	Excellent	9
Function	Minor	Useful	Important	Significant	Major	9
Age (years)	10+	20+	40+	80+	100+	21
					Subtotal:	57

Amenity Evaluation

Points	3	9	15	21	27	Score
Stature (m)	3 to 8	9 to 14	15 to 20	21 to 26	27+	27
Visibility (km)	0.5	1	2	4	8	3
Proximity	Forest	Parkland	Group 10+	Group3+	Solitary	15
Role	Minor	Moderate	Important	Significant	Major	9
Climate	Minor	Moderate	Important	Significant	Major	9
		•			Subtotal:	63

Notability Evaluation

Points	3	9	15	21	27	Score
Feature	Local	District	Regional	National	International	0
Form	Local	District	Regional	National	International	0
Age 100+	Local	District	Regional	National	International	0
Association	Local	District	Regional	National	International	0
Commemoration	Local	District	Regional	National	International	0
Remnant	Local	District	Regional	National	International	0
Relict	Local	District	Regional	National	International	0
Source	Local	District	Regional	National	International	0
Rarity	Local	District	Regional	National	International	0
Endangered	Local	District	Regional	National	International	0
	<u> </u>		_	_	Subtotal:	0

Total Points 120

Notability Comments: Note: Only trees with particular values are awarded points under the

notability evaluation criteria.

General Comments • Height (in metres): 28.7

• Canopy Spread (in metres): 15

• GBH (Girth at Breast Height in metres): 2.77

ISO 9001



Tree Evaluation Score Sheet

Existing Tree Number: 216

Name of Tree: Dacridium cupressinum (Rimu, Totara,

Other Natives)

Property Address: 628 Hinuera Road, RD 2, Matamata

Legal Description: Dsc: PART MANGAWHARA NO 1A BLOCK

Assessment: 36161 Parcel: 31520

Condition Evaluation

Points	3	9	15	21	27	Score
Form	Poor	Moderate	Good	Very good	Specimen	9
Occurrence	Predominant	Common	Infrequent	Rare	Very Rare	9
Vigour/Vitality	Poor	Some	Good	Very good	Excellent	15
Function	Minor	Useful	Important	Significant	Major	15
Age (years)	10+	20+	40+	80+	100+	15
					Subtotal:	63

Amenity Evaluation

Points	3	9	15	21	27	Score
Stature (m)	3 to 8	9 to 14	15 to 20	21 to 26	27+	27
Visibility (km)	0.5	1	2	4	8	9
Proximity	Forest	Parkland	Group 10+	Group3+	Solitary	15
Role	Minor	Moderate	Important	Significant	Major	15
Climate	Minor	Moderate	Important	Significant	Major	9
		•		•	Subtotal:	75

Notability Evaluation

Points	3	9	15	21	27	Score
Feature	Local	District	Regional	National	International	0
Form	Local	District	Regional	National	International	0
Age 100+	Local	District	Regional	National	International	0
Association	Local	District	Regional	National	International	0
Commemoration	Local	District	Regional	National	International	0
Remnant	Local	District	Regional	National	International	0
Relict	Local	District	Regional	National	International	0
Source	Local	District	Regional	National	International	0
Rarity	Local	District	Regional	National	International	0
Endangered	Local	District	Regional	National	International	0
					Subtotal:	0

Total Points 138

Notability Comments: Note: Only trees with particular values are awarded points under the

notability evaluation criteria.

General Comments Height (in metres): 22.9

> Canopy Spread (in metres): 10

GBH (Girth at Breast Height in metres): 2.63



Tree Evaluation Score Sheet

Existing Tree Number: 233

Name of Tree: Platanus hispanica (Plane)

Property Address: 143 Station Road, RD 2, Matamata

Legal Description: Lot 1 DPS 14362

Assessment: 836 Parcel: 13420

Condition Evaluation

Points	3	9	15	21	27	Score
Form	Poor	Moderate	Good	Very good	Specimen	15
Occurrence	Predominant	Common	Infrequent	Rare	Very Rare	9
Vigour/Vitality	Poor	Some	Good	Very good	Excellent	15
Function	Minor	Useful	Important	Significant	Major	9
Age (years)	10+	20+	40+	80+	100+	15
			•	-	Subtotal:	63

Amenity Evaluation

Points	3	9	15	21	27	Score
Stature (m)	3 to 8	9 to 14	15 to 20	21 to 26	27+	15
Visibility (km)	0.5	1	2	4	8	9
Proximity	Forest	Parkland	Group 10+	Group3+	Solitary	21
Role	Minor	Moderate	Important	Significant	Major	3
Climate	Minor	Moderate	Important	Significant	Major	9
					Subtotal:	57

Notability Evaluation

Points	3	9	15	21	27	Score
Feature	Local	District	Regional	National	International	0
Form	Local	District	Regional	National	International	0
Age 100+	Local	District	Regional	National	International	0
Association	Local	District	Regional	National	International	0
Commemoration	Local	District	Regional	National	International	0
Remnant	Local	District	Regional	National	International	0
Relict	Local	District	Regional	National	International	0
Source	Local	District	Regional	National	International	0
Rarity	Local	District	Regional	National	International	0
Endangered	Local	District	Regional	National	International	0
					Subtotal:	0

Total Points 120

Notability Comments: Note: Only trees with particular values are awarded points under the

notability evaluation criteria.

General Comments • Height (in metres): 20

Canopy Spread (in metres): 20

• GBH (Girth at Breast Height in metres): 2.94

Tree Evaluation Score Sheet

Existing Tree Number: 233

Name of Tree: Platanus hispanica (Plane)

Property Address: 143 Station Road, RD 2, Matamata

Legal Description: Lot 1 DPS 14362

Assessment: 836 Parcel: 13420

Condition Evaluation

Points	3	9	15	21	27	Score
Form	Poor	Moderate	Good	Very good	Specimen	15
Occurrence	Predominant	Common	Infrequent	Rare	Very Rare	9
Vigour/Vitality	Poor	Some	Good	Very good	Excellent	15
Function	Minor	Useful	Important	Significant	Major	9
Age (years)	10+	20+	40+	80+	100+	15
			•	-	Subtotal:	63

Amenity Evaluation

Points	3	9	15	21	27	Score
Stature (m)	3 to 8	9 to 14	15 to 20	21 to 26	27+	15
Visibility (km)	0.5	1	2	4	8	9
Proximity	Forest	Parkland	Group 10+	Group3+	Solitary	21
Role	Minor	Moderate	Important	Significant	Major	3
Climate	Minor	Moderate	Important	Significant	Major	9
					Subtotal:	57

Notability Evaluation

Points	3	9	15	21	27	Score
Feature	Local	District	Regional	National	International	0
Form	Local	District	Regional	National	International	0
Age 100+	Local	District	Regional	National	International	0
Association	Local	District	Regional	National	International	0
Commemoration	Local	District	Regional	National	International	0
Remnant	Local	District	Regional	National	International	0
Relict	Local	District	Regional	National	International	0
Source	Local	District	Regional	National	International	0
Rarity	Local	District	Regional	National	International	0
Endangered	Local	District	Regional	National	International	0
					Subtotal:	0

Total Points 120

Notability Comments: Note: Only trees with particular values are awarded points under the

notability evaluation criteria.

General Comments • Height (in metres): 19.8

• Canopy Spread (in metres): 16

• GBH (Girth at Breast Height in metres): 3.4

ISO 9001

Tree Evaluation Score Sheet

Existing Tree Number: 233

Name of Tree: Salix babalonica (Willow)

Property Address: 143 Station Road, RD 2, Matamata

Lot 1 DPS 14362 Legal Description:

Assessment: 836 Parcel: 13420

Condition Evaluation

Points	3	9	15	21	27	Score
Form	Poor	Moderate	Good	Very good	Specimen	15
Occurrence	Predominant	Common	Infrequent	Rare	Very Rare	9
Vigour/Vitality	Poor	Some	Good	Very good	Excellent	15
Function	Minor	Useful	Important	Significant	Major	9
Age (years)	10+	20+	40+	80+	100+	15
			•	-	Subtotal:	63

Amenity Evaluation

Points	3	9	15	21	27	Score
Stature (m)	3 to 8	9 to 14	15 to 20	21 to 26	27+	15
Visibility (km)	0.5	1	2	4	8	9
Proximity	Forest	Parkland	Group 10+	Group3+	Solitary	21
Role	Minor	Moderate	Important	Significant	Major	3
Climate	Minor	Moderate	Important	Significant	Major	9
					Subtotal:	57

Notability Evaluation

Points	3	9	15	21	27	Score
Feature	Local	District	Regional	National	International	0
Form	Local	District	Regional	National	International	0
Age 100+	Local	District	Regional	National	International	0
Association	Local	District	Regional	National	International	0
Commemoration	Local	District	Regional	National	International	0
Remnant	Local	District	Regional	National	International	0
Relict	Local	District	Regional	National	International	0
Source	Local	District	Regional	National	International	0
Rarity	Local	District	Regional	National	International	0
Endangered	Local	District	Regional	National	International	0
					Subtotal:	0

Total Points 120

Note: Only trees with particular values are awarded points under the **Notability Comments:**

notability evaluation criteria.

General Comments Height (in metres): 15

Canopy Spread (in metres): 16

GBH (Girth at Breast Height in metres): 2.7

Tree Evaluation Score Sheet

Existing Tree Number: 234

Name of Tree: Quercus palustris (Oak) Property Address: 127 Station Road, Matamata

Legal Description: Lot 1 DPS 65481

Assessment: 12468 Parcel: 25052

Condition Evaluation

Points	3	9	15	21	27	Score
Form	Poor	Moderate	Good	Very good	Specimen	15
Occurrence	Predominant	Common	Infrequent	Rare	Very Rare	9
Vigour/Vitality	Poor	Some	Good	Very good	Excellent	15
Function	Minor	Useful	Important	Significant	Major	9
Age (years)	10+	20+	40+	80+	100+	15
					Subtotal:	63

Amenity Evaluation

Points	3	9	15	21	27	Score
Stature (m)	3 to 8	9 to 14	15 to 20	21 to 26	27+	21
Visibility (km)	0.5	1	2	4	8	3
Proximity	Forest	Parkland	Group 10+	Group3+	Solitary	21
Role	Minor	Moderate	Important	Significant	Major	15
Climate	Minor	Moderate	Important	Significant	Major	3
	•	•	•		Subtotal:	63

Notability Evaluation

Points	3	9	15	21	27	Score
Feature	Local	District	Regional	National	International	0
Form	Local	District	Regional	National	International	0
Age 100+	Local	District	Regional	National	International	0
Association	Local	District	Regional	National	International	0
Commemoration	Local	District	Regional	National	International	0
Remnant	Local	District	Regional	National	International	0
Relict	Local	District	Regional	National	International	0
Source	Local	District	Regional	National	International	0
Rarity	Local	District	Regional	National	International	0
Endangered	Local	District	Regional	National	International	0
					Subtotal:	0

Total Points 126

Note: Only trees with particular values are awarded points under the **Notability Comments:**

notability evaluation criteria.

General Comments Height (in metres): 14.3

Canopy Spread (in metres): 21 GBH (Girth at Breast Height in metres): 3.22



ISO 9001

Tree Evaluation Score Sheet

Existing Tree Number: 236

Name of Tree: Quercus palustris (Pin Oak)
Property Address: 16 Jellicoe Road, Matamata

Legal Description: Lot 2 DP 471184

Assessment: 42960 Parcel: 49393

Condition Evaluation

Points	3	9	15	21	27	Score
Form	Poor	Moderate	Good	Very good	Specimen	15
Occurrence	Predominant	Common	Infrequent	Rare	Very Rare	9
Vigour/Vitality	Poor	Some	Good	Very good	Excellent	15
Function	Minor	Useful	Important	Significant	Major	9
Age (years)	10+	20+	40+	80+	100+	15
			•	-	Subtotal:	63

Amenity Evaluation

Points	3	9	15	21	27	Score
Stature (m)	3 to 8	9 to 14	15 to 20	21 to 26	27+	15
Visibility (km)	0.5	1	2	4	8	3
Proximity	Forest	Parkland	Group 10+	Group3+	Solitary	21
Role	Minor	Moderate	Important	Significant	Major	9
Climate	Minor	Moderate	Important	Significant	Major	3
					Subtotal:	51

Notability Evaluation

Points	3	9	15	21	27	Score
Feature	Local	District	Regional	National	International	0
Form	Local	District	Regional	National	International	0
Age 100+	Local	District	Regional	National	International	0
Association	Local	District	Regional	National	International	0
Commemoration	Local	District	Regional	National	International	0
Remnant	Local	District	Regional	National	International	0
Relict	Local	District	Regional	National	International	0
Source	Local	District	Regional	National	International	0
Rarity	Local	District	Regional	National	International	0
Endangered	Local	District	Regional	National	International	0
					Subtotal:	0

Total Points 114

Notability Comments: Note: Only trees with particular values are awarded points under the


notability evaluation criteria.

General Comments • Height (in metres): 18.5

• Canopy Spread (in metres): 12

GBH (Girth at Breast Height in metres): 2.54

Picture Reference: 236a



Tree Evaluation Score Sheet

Existing Tree Number: 236

Name of Tree: Quercus palustris (Pin Oak) Property Address: 16 Jellicoe Road, Matamata

Lot 2 DP 471184 Legal Description:

Assessment: 42960 Parcel: 49393

Condition Evaluation

Points	3	9	15	21	27	Score
Form	Poor	Moderate	Good	Very good	Specimen	15
Occurrence	Predominant	Common	Infrequent	Rare	Very Rare	9
Vigour/Vitality	Poor	Some	Good	Very good	Excellent	15
Function	Minor	Useful	Important	Significant	Major	9
Age (years)	10+	20+	40+	80+	100+	15
			-		Subtotal:	63

Amenity Evaluation

Points	3	9	15	21	27	Score
Stature (m)	3 to 8	9 to 14	15 to 20	21 to 26	27+	15
Visibility (km)	0.5	1	2	4	8	3
Proximity	Forest	Parkland	Group 10+	Group3+	Solitary	21
Role	Minor	Moderate	Important	Significant	Major	9
Climate	Minor	Moderate	Important	Significant	Major	3
					Subtotal:	51

Notability Evaluation

Points	3	9	15	21	27	Score
Feature	Local	District	Regional	National	International	0
Form	Local	District	Regional	National	International	0
Age 100+	Local	District	Regional	National	International	0
Association	Local	District	Regional	National	International	0
Commemoration	Local	District	Regional	National	International	0
Remnant	Local	District	Regional	National	International	0
Relict	Local	District	Regional	National	International	0
Source	Local	District	Regional	National	International	0
Rarity	Local	District	Regional	National	International	0
Endangered	Local	District	Regional	National	International	0
					Subtotal:	0

Total Points 114

Note: Only trees with particular values are awarded points under the **Notability Comments:**

notability evaluation criteria.

General Comments Height (in metres): 19.4

Canopy Spread (in metres): 14

GBH (Girth at Breast Height in metres): 2.5

Picture Reference: 236b



Tree Evaluation Score Sheet

Existing Tree Number: 236

Name of Tree: Quercus palustris (Pin Oak) Property Address: 16 Jellicoe Road, Matamata

Lot 2 DP 471184 Legal Description:

Assessment: 42960 Parcel: 49393

Condition Evaluation

Points	3	9	15	21	27	Score
Form	Poor	Moderate	Good	Very good	Specimen	15
Occurrence	Predominant	Common	Infrequent	Rare	Very Rare	9
Vigour/Vitality	Poor	Some	Good	Very good	Excellent	15
Function	Minor	Useful	Important	Significant	Major	9
Age (years)	10+	20+	40+	80+	100+	15
			-		Subtotal:	63

Amenity Evaluation

Points	3	9	15	21	27	Score
Stature (m)	3 to 8	9 to 14	15 to 20	21 to 26	27+	15
Visibility (km)	0.5	1	2	4	8	3
Proximity	Forest	Parkland	Group 10+	Group3+	Solitary	21
Role	Minor	Moderate	Important	Significant	Major	9
Climate	Minor	Moderate	Important	Significant	Major	3
					Subtotal:	51

Notability Evaluation

Points	3	9	15	21	27	Score
Feature	Local	District	Regional	National	International	0
Form	Local	District	Regional	National	International	0
Age 100+	Local	District	Regional	National	International	0
Association	Local	District	Regional	National	International	0
Commemoration	Local	District	Regional	National	International	0
Remnant	Local	District	Regional	National	International	0
Relict	Local	District	Regional	National	International	0
Source	Local	District	Regional	National	International	0
Rarity	Local	District	Regional	National	International	0
Endangered	Local	District	Regional	National	International	0
					Subtotal:	0

Total Points 114

Note: Only trees with particular values are awarded points under the **Notability Comments:**

notability evaluation criteria.

General Comments Height (in metres): 16.8

Canopy Spread (in metres): 18

GBH (Girth at Breast Height in metres): 2.36



Tree Evaluation Score Sheet

Existing Tree Number: 237

Name of Tree: Quercus robur (Oak) Property Address: 14 Beatty Road, Matamata

Lot 1 DP 464394 Legal Description:

Assessment: 42849 Parcel: 49053

Condition Evaluation

Points	3	9	15	21	27	Score
Form	Poor	Moderate	Good	Very good	Specimen	9
Occurrence	Predominant	Common	Infrequent	Rare	Very Rare	9
Vigour/Vitality	Poor	Some	Good	Very good	Excellent	15
Function	Minor	Useful	Important	Significant	Major	9
Age (years)	10+	20+	40+	80+	100+	15
					Subtotal:	57

Amenity Evaluation

Points	3	9	15	21	27	Score
Stature (m)	3 to 8	9 to 14	15 to 20	21 to 26	27+	15
Visibility (km)	0.5	1	2	4	8	9
Proximity	Forest	Parkland	Group 10+	Group3+	Solitary	21
Role	Minor	Moderate	Important	Significant	Major	9
Climate	Minor	Moderate	Important	Significant	Major	9
					Subtotal:	63

Notability Evaluation

Points	3	9	15	21	27	Score
Feature	Local	District	Regional	National	International	0
Form	Local	District	Regional	National	International	0
Age 100+	Local	District	Regional	National	International	0
Association	Local	District	Regional	National	International	0
Commemoration	Local	District	Regional	National	International	0
Remnant	Local	District	Regional	National	International	0
Relict	Local	District	Regional	National	International	0
Source	Local	District	Regional	National	International	0
Rarity	Local	District	Regional	National	International	0
Endangered	Local	District	Regional	National	International	0
					Subtotal:	0

Total Points 120

Note: Only trees with particular values are awarded points under the **Notability Comments:**

notability evaluation criteria.

General Comments Height (in metres): 20.22

Canopy Spread (in metres): 14

GBH (Girth at Breast Height in metres): 3.3



Tree Evaluation Score Sheet

Existing Tree Number: 241

Name of Tree: Fagus sylvatica purperea (Copper Beech)

Property Address: 2 College Street, Matamata

Legal Description: Lot 13 DPS 132

Assessment: 3364 Parcel: 15948

Condition Evaluation

Points	3	9	15	21	27	Score
Form	Poor	Moderate	Good	Very good	Specimen	15
Occurrence	Predominant	Common	Infrequent	Rare	Very Rare	15
Vigour/Vitality	Poor	Some	Good	Very good	Excellent	15
Function	Minor	Useful	Important	Significant	Major	9
Age (years)	10+	20+	40+	80+	100+	15
					Subtotal:	69

Amenity Evaluation

Points	3	9	15	21	27	Score
Stature (m)	3 to 8	9 to 14	15 to 20	21 to 26	27+	15
Visibility (km)	0.5	1	2	4	8	9
Proximity	Forest	Parkland	Group 10+	Group3+	Solitary	15
Role	Minor	Moderate	Important	Significant	Major	15
Climate	Minor	Moderate	Important	Significant	Major	9
		•			Subtotal:	63

Notability Evaluation

Points	3	9	15	21	27	Score
Feature	Local	District	Regional	National	International	0
Form	Local	District	Regional	National	International	0
Age 100+	Local	District	Regional	National	International	0
Association	Local	District	Regional	National	International	0
Commemoration	Local	District	Regional	National	International	0
Remnant	Local	District	Regional	National	International	0
Relict	Local	District	Regional	National	International	0
Source	Local	District	Regional	National	International	0
Rarity	Local	District	Regional	National	International	0
Endangered	Local	District	Regional	National	International	0
					Subtotal:	0

Total Points 132

Notability Comments: Note: Only trees with particular values are awarded points under the

notability evaluation criteria.

General Comments • Height (in metres): 17.8

• Canopy Spread (in metres): 17

• GBH (Girth at Breast Height in metres): 3.74

ISO 9001



Tree Evaluation Score Sheet

Existing Tree Number: 242

Name of Tree: Quercus robur (English Oak)
Property Address: 2 Tower Road, Matamata

Legal Description: Lot 26 DP 14540

Assessment: 2738 Parcel: 15322

Condition Evaluation

Points	3	9	15	21	27	Score
Form	Poor	Moderate	Good	Very good	Specimen	15
Occurrence	Predominant	Common	Infrequent	Rare	Very Rare	9
Vigour/Vitality	Poor	Some	Good	Very good	Excellent	15
Function	Minor	Useful	Important	Significant	Major	9
Age (years)	10+	20+	40+	80+	100+	21
					Subtotal:	69

Amenity Evaluation

Points	3	9	15	21	27	Score
Stature (m)	3 to 8	9 to 14	15 to 20	21 to 26	27+	21
Visibility (km)	0.5	1	2	4	8	3
Proximity	Forest	Parkland	Group 10+	Group3+	Solitary	21
Role	Minor	Moderate	Important	Significant	Major	15
Climate	Minor	Moderate	Important	Significant	Major	9
		•		•	Subtotal:	69

Notability Evaluation

Points	3	9	15	21	27	Score
Feature	Local	District	Regional	National	International	0
Form	Local	District	Regional	National	International	0
Age 100+	Local	District	Regional	National	International	0
Association	Local	District	Regional	National	International	0
Commemoration	Local	District	Regional	National	International	0
Remnant	Local	District	Regional	National	International	0
Relict	Local	District	Regional	National	International	0
Source	Local	District	Regional	National	International	0
Rarity	Local	District	Regional	National	International	0
Endangered	Local	District	Regional	National	International	0
			_		Subtotal:	0

Total Points 138

Notability Comments: Note: Only trees with particular values are awarded points under the

notability evaluation criteria.

General Comments • Height (in metres): 19.81

• Canopy Spread (in metres): 25

GBH (Girth at Breast Height in metres): 4.1



Tree Evaluation Score Sheet

Existing Tree Number: 243

Name of Tree: Chamaecyparis Pisifera (Sawara

Cypress)

Property Address: 8 Hohaia Street, Matamata Legal Description: Sec 2 Blk XI Twn: MATAMATA

Assessment: 2802 Parcel: 30848

Condition Evaluation

Points	3	9	15	21	27	Score
Form	Poor	Moderate	Good	Very good	Specimen	15
Occurrence	Predominant	Common	Infrequent	Rare	Very Rare	15
Vigour/Vitality	Poor	Some	Good	Very good	Excellent	15
Function	Minor	Useful	Important	Significant	Major	3
Age (years)	10+	20+	40+	80+	100+	21
					Subtotal:	69

Amenity Evaluation

Points	3	9	15	21	27	Score
Stature (m)	3 to 8	9 to 14	15 to 20	21 to 26	27+	21
Visibility (km)	0.5	1	2	4	8	3
Proximity	Forest	Parkland	Group 10+	Group3+	Solitary	21
Role	Minor	Moderate	Important	Significant	Major	9
Climate	Minor	Moderate	Important	Significant	Major	3
		•			Subtotal:	57

Notability Evaluation

Points	3	9	15	21	27	Score
Feature	Local	District	Regional	National	International	0
Form	Local	District	Regional	National	International	0
Age 100+	Local	District	Regional	National	International	0
Association	Local	District	Regional	National	International	0
Commemoration	Local	District	Regional	National	International	0
Remnant	Local	District	Regional	National	International	0
Relict	Local	District	Regional	National	International	0
Source	Local	District	Regional	National	International	0
Rarity	Local	District	Regional	National	International	0
Endangered	Local	District	Regional	National	International	0
					Subtotal:	0

Total Points 126

Notability Comments: Note: Only trees with particular values are awarded points under the


notability evaluation criteria.

General Comments Height (in metres): 21.3

> Canopy Spread (in metres): 10

GBH (Girth at Breast Height in metres): 3.68

ISO 9001



Tree Evaluation Score Sheet

Existing Tree Number: 244

Name of Tree: Ulmus procera (English Elm)
Property Address: 10 York Place, Matamata

Legal Description: Lot 20 DPS 7582

Assessment: 2115 Parcel: 14699

Condition Evaluation

Points	3	9	15	21	27	Score
Form	Poor	Moderate	Good	Very good	Specimen	9
Occurrence	Predominant	Common	Infrequent	Rare	Very Rare	15
Vigour/Vitality	Poor	Some	Good	Very good	Excellent	15
Function	Minor	Useful	Important	Significant	Major	9
Age (years)	10+	20+	40+	80+	100+	15
					Subtotal:	63

Amenity Evaluation

Points	3	9	15	21	27	Score
Stature (m)	3 to 8	9 to 14	15 to 20	21 to 26	27+	15
Visibility (km)	0.5	1	2	4	8	3
Proximity	Forest	Parkland	Group 10+	Group3+	Solitary	21
Role	Minor	Moderate	Important	Significant	Major	15
Climate	Minor	Moderate	Important	Significant	Major	9
					Subtotal:	63

Notability Evaluation

Points	3	9	15	21	27	Score
Feature	Local	District	Regional	National	International	0
Form	Local	District	Regional	National	International	0
Age 100+	Local	District	Regional	National	International	0
Association	Local	District	Regional	National	International	0
Commemoration	Local	District	Regional	National	International	0
Remnant	Local	District	Regional	National	International	0
Relict	Local	District	Regional	National	International	0
Source	Local	District	Regional	National	International	0
Rarity	Local	District	Regional	National	International	0
Endangered	Local	District	Regional	National	International	0
					Subtotal:	0

Total Points 126

Notability Comments: Note: Only trees with particular values are awarded points under the

notability evaluation criteria.

General Comments • Height (in metres): 13.3

Canopy Spread (in metres):

• GBH (Girth at Breast Height in metres): 3.39

ISO 9001



Tree Evaluation Score Sheet

Existing Tree Number: 245

Name of Tree: Dacridium cupressinum (Rimu)
Property Address: 15 Waharoa Road East, Matamata

Legal Description: Lot 6 DP 20193

Assessment: 34128 Parcel: 30817

Condition Evaluation

Points	3	9	15	21	27	Score
Form	Poor	Moderate	Good	Very good	Specimen	15
Occurrence	Predominant	Common	Infrequent	Rare	Very Rare	15
Vigour/Vitality	Poor	Some	Good	Very good	Excellent	15
Function	Minor	Useful	Important	Significant	Major	9
Age (years)	10+	20+	40+	80+	100+	15
					Subtotal:	69

Amenity Evaluation

Points	3	9	15	21	27	Score
Stature (m)	3 to 8	9 to 14	15 to 20	21 to 26	27+	15
Visibility (km)	0.5	1	2	4	8	3
Proximity	Forest	Parkland	Group 10+	Group3+	Solitary	15
Role	Minor	Moderate	Important	Significant	Major	9
Climate	Minor	Moderate	Important	Significant	Major	9
	•		•	•	Subtotal:	51

Notability Evaluation

Points	3	9	15	21	27	Score
Feature	Local	District	Regional	National	International	0
Form	Local	District	Regional	National	International	0
Age 100+	Local	District	Regional	National	International	0
Association	Local	District	Regional	National	International	0
Commemoration	Local	District	Regional	National	International	0
Remnant	Local	District	Regional	National	International	0
Relict	Local	District	Regional	National	International	0
Source	Local	District	Regional	National	International	0
Rarity	Local	District	Regional	National	International	0
Endangered	Local	District	Regional	National	International	0
					Subtotal:	0

Total Points 120

Notability Comments: Note: Only trees with particular values are awarded points under the

notability evaluation criteria.

General Comments • Height (in metres): 16.8

Canopy Spread (in metres): 12GBH (Girth at Breast Height in metres): 2.9







Tree Evaluation Score Sheet

Existing Tree Number: 246

Name of Tree: Ascelus hippocastenia (Horse Chestnut)

Property Address: 18 Elizabeth Street, Matamata

Legal Description: Lot 2 DPS 78614

Assessment: 43003 Parcel: 16094

Condition Evaluation

Points	3	9	15	21	27	Score
Form	Poor	Moderate	Good	Very good	Specimen	9
Occurrence	Predominant	Common	Infrequent	Rare	Very Rare	15
Vigour/Vitality	Poor	Some	Good	Very good	Excellent	15
Function	Minor	Useful	Important	Significant	Major	9
Age (years)	10+	20+	40+	80+	100+	21
					Subtotal:	69

Amenity Evaluation

Points	3	9	15	21	27	Score
Stature (m)	3 to 8	9 to 14	15 to 20	21 to 26	27+	15
Visibility (km)	0.5	1	2	4	8	3
Proximity	Forest	Parkland	Group 10+	Group3+	Solitary	15
Role	Minor	Moderate	Important	Significant	Major	15
Climate	Minor	Moderate	Important	Significant	Major	9
	•	•	•	•	Subtotal:	57

Notability Evaluation

Points	3	9	15	21	27	Score
Feature	Local	District	Regional	National	International	3
Form	Local	District	Regional	National	International	0
Age 100+	Local	District	Regional	National	International	0
Association	Local	District	Regional	National	International	0
Commemoration	Local	District	Regional	National	International	0
Remnant	Local	District	Regional	National	International	0
Relict	Local	District	Regional	National	International	0
Source	Local	District	Regional	National	International	0
Rarity	Local	District	Regional	National	International	0
Endangered	Local	District	Regional	National	International	0
					Subtotal:	3

Total Points 129

Notability Comments: Note: Only trees with particular values are awarded points under the

notability evaluation criteria.

General Comments • Height (in metres): 18

Canopy Spread (in metres):

• GBH (Girth at Breast Height in metres): 6.42 @ 300mm

ISO 9001

Tree Evaluation Score Sheet

Existing Tree Number: 247

Name of Tree: Juglands regia (Walnut) Property Address: 18 Elizabeth Street, Matamata

Legal Description: Lot 2 DPS 78614

Assessment: 43003 Parcel: 16094

Condition Evaluation

Points	3	9	15	21	27	Score
Form	Poor	Moderate	Good	Very good	Specimen	15
Occurrence	Predominant	Common	Infrequent	Rare	Very Rare	9
Vigour/Vitality	Poor	Some	Good	Very good	Excellent	15
Function	Minor	Useful	Important	Significant	Major	9
Age (years)	10+	20+	40+	80+	100+	15
					Subtotal:	63

Amenity Evaluation

Points	3	9	15	21	27	Score
Stature (m)	3 to 8	9 to 14	15 to 20	21 to 26	27+	9
Visibility (km)	0.5	1	2	4	8	3
Proximity	Forest	Parkland	Group 10+	Group3+	Solitary	15
Role	Minor	Moderate	Important	Significant	Major	9
Climate	Minor	Moderate	Important	Significant	Major	3
	•	•	•	•	Subtotal:	39

Notability Evaluation

Points	3	9	15	21	27	Score
Feature	Local	District	Regional	National	International	0
Form	Local	District	Regional	National	International	0
Age 100+	Local	District	Regional	National	International	0
Association	Local	District	Regional	National	International	0
Commemoration	Local	District	Regional	National	International	0
Remnant	Local	District	Regional	National	International	0
Relict	Local	District	Regional	National	International	0
Source	Local	District	Regional	National	International	0
Rarity	Local	District	Regional	National	International	0
Endangered	Local	District	Regional	National	International	0
					Subtotal:	0

Total Points 102

Note: Only trees with particular values are awarded points under the **Notability Comments:**

notability evaluation criteria.

General Comments Height (in metres): 10.8

Canopy Spread (in metres): 14 GBH (Girth at Breast Height in metres): 2.2



ISO 9001

Tree Evaluation Score Sheet

Existing Tree Number: 248

Name of Tree: Fagus sylvatica purperea (Copper Beech)

Property Address: 26 Western Street, Matamata

Lot 62 DP 13191 Legal Description:

Assessment: 11921 Parcel: 38386

Condition Evaluation

Points	3	9	15	21	27	Score
Form	Poor	Moderate	Good	Very good	Specimen	15
Occurrence	Predominant	Common	Infrequent	Rare	Very Rare	15
Vigour/Vitality	Poor	Some	Good	Very good	Excellent	15
Function	Minor	Useful	Important	Significant	Major	9
Age (years)	10+	20+	40+	80+	100+	21
					Subtotal:	75

Amenity Evaluation

Points	3	9	15	21	27	Score
Stature (m)	3 to 8	9 to 14	15 to 20	21 to 26	27+	21
Visibility (km)	0.5	1	2	4	8	9
Proximity	Forest	Parkland	Group 10+	Group3+	Solitary	21
Role	Minor	Moderate	Important	Significant	Major	21
Climate	Minor	Moderate	Important	Significant	Major	9
					Subtotal:	81

Notability Evaluation

Points	3	9	15	21	27	Score
Feature	Local	District	Regional	National	International	0
Form	Local	District	Regional	National	International	0
Age 100+	Local	District	Regional	National	International	0
Association	Local	District	Regional	National	International	0
Commemoration	Local	District	Regional	National	International	0
Remnant	Local	District	Regional	National	International	0
Relict	Local	District	Regional	National	International	0
Source	Local	District	Regional	National	International	0
Rarity	Local	District	Regional	National	International	0
Endangered	Local	District	Regional	National	International	0
					Subtotal:	0

Total Points 156

Note: Only trees with particular values are awarded points under the **Notability Comments:**

notability evaluation criteria.


General Comments Height (in metres): 21

Canopy Spread (in metres): 21

GBH (Girth at Breast Height in metres): 3.71

ISO 9001

Picture Reference: 248



Tree Evaluation Score Sheet

Existing Tree Number: 249

Name of Tree: Liriodendron tulipifra (Tulip Tree)
Property Address: 35 Elizabeth Street, Matamata

Legal Description: Lot 81 DP 13191

Assessment: 3477 Parcel: 16061

Condition Evaluation

Points	3	9	15	21	27	Score
Form	Poor	Moderate	Good	Very good	Specimen	15
Occurrence	Predominant	Common	Infrequent	Rare	Very Rare	15
Vigour/Vitality	Poor	Some	Good	Very good	Excellent	15
Function	Minor	Useful	Important	Significant	Major	9
Age (years)	10+	20+	40+	80+	100+	15
					Subtotal:	69

Amenity Evaluation

Points	3	9	15	21	27	Score
Stature (m)	3 to 8	9 to 14	15 to 20	21 to 26	27+	21
Visibility (km)	0.5	1	2	4	8	9
Proximity	Forest	Parkland	Group 10+	Group3+	Solitary	21
Role	Minor	Moderate	Important	Significant	Major	15
Climate	Minor	Moderate	Important	Significant	Major	9
	•	•	•	•	Subtotal:	75

Notability Evaluation

Points	3	9	15	21	27	Score
Feature	Local	District	Regional	National	International	0
Form	Local	District	Regional	National	International	0
Age 100+	Local	District	Regional	National	International	0
Association	Local	District	Regional	National	International	0
Commemoration	Local	District	Regional	National	International	0
Remnant	Local	District	Regional	National	International	0
Relict	Local	District	Regional	National	International	0
Source	Local	District	Regional	National	International	0
Rarity	Local	District	Regional	National	International	0
Endangered	Local	District	Regional	National	International	0
					Subtotal:	0

Total Points 144

Notability Comments: Note: Only trees with particular values are awarded points under the

notability evaluation criteria.

General Comments • Height (in metres): 26.6

• Canopy Spread (in metres): 20

GBH (Girth at Breast Height in metres): 4.78



Tree Evaluation Score Sheet

Existing Tree Number: 250

Name of Tree: Fagus sylvatica (Beech)

Property Address: 40 Tamihana Street, Matamata

Legal Description: Lot 1 DPS 12681

Assessment: 2907 Parcel: 15491

Condition Evaluation

Points	3	9	15	21	27	Score
Form	Poor	Moderate	Good	Very good	Specimen	15
Occurrence	Predominant	Common	Infrequent	Rare	Very Rare	15
Vigour/Vitality	Poor	Some	Good	Very good	Excellent	15
Function	Minor	Useful	Important	Significant	Major	9
Age (years)	10+	20+	40+	80+	100+	15
					Subtotal:	69

Amenity Evaluation

Points	3	9	15	21	27	Score
Stature (m)	3 to 8	9 to 14	15 to 20	21 to 26	27+	21
Visibility (km)	0.5	1	2	4	8	9
Proximity	Forest	Parkland	Group 10+	Group3+	Solitary	21
Role	Minor	Moderate	Important	Significant	Major	9
Climate	Minor	Moderate	Important	Significant	Major	9
				•	Subtotal:	69

Notability Evaluation

Points	3	9	15	21	27	Score
Feature	Local	District	Regional	National	International	0
Form	Local	District	Regional	National	International	0
Age 100+	Local	District	Regional	National	International	0
Association	Local	District	Regional	National	International	0
Commemoration	Local	District	Regional	National	International	0
Remnant	Local	District	Regional	National	International	0
Relict	Local	District	Regional	National	International	0
Source	Local	District	Regional	National	International	0
Rarity	Local	District	Regional	National	International	0
Endangered	Local	District	Regional	National	International	0
					Subtotal:	0

Total Points 138

Notability Comments: Note: Only trees with particular values are awarded points under the

notability evaluation criteria.

General Comments • Height (in metres): 21.6

• Canopy Spread (in metres): 25

• GBH (Girth at Breast Height in metres): 3.8



Tree Evaluation Score Sheet

Existing Tree Number: 251

Name of Tree: Sequoia sempervirens (Redwood)

Property Address: 63 Station Road, Matamata

Lot 9 DPS 4107 Legal Description:

Assessment: 2104 Parcel: 14688

Condition Evaluation

Points	3	9	15	21	27	Score
Form	Poor	Moderate	Good	Very good	Specimen	15
Occurrence	Predominant	Common	Infrequent	Rare	Very Rare	15
Vigour/Vitality	Poor	Some	Good	Very good	Excellent	15
Function	Minor	Useful	Important	Significant	Major	9
Age (years)	10+	20+	40+	80+	100+	21
					Subtotal:	75

Amenity Evaluation

Points	3	9	15	21	27	Score
Stature (m)	3 to 8	9 to 14	15 to 20	21 to 26	27+	27
Visibility (km)	0.5	1	2	4	8	9
Proximity	Forest	Parkland	Group 10+	Group3+	Solitary	27
Role	Minor	Moderate	Important	Significant	Major	21
Climate	Minor	Moderate	Important	Significant	Major	3
	•	•	•	•	Subtotal:	87

Notability Evaluation

Points	3	9	15	21	27	Score
Feature	Local	District	Regional	National	International	0
Form	Local	District	Regional	National	International	0
Age 100+	Local	District	Regional	National	International	0
Association	Local	District	Regional	National	International	0
Commemoration	Local	District	Regional	National	International	0
Remnant	Local	District	Regional	National	International	0
Relict	Local	District	Regional	National	International	0
Source	Local	District	Regional	National	International	0
Rarity	Local	District	Regional	National	International	0
Endangered	Local	District	Regional	National	International	0
					Subtotal:	0

Total Points 162

Note: Only trees with particular values are awarded points under the **Notability Comments:**

notability evaluation criteria.

General Comments Height (in metres): 33.3

Canopy Spread (in metres): 15 GBH (Girth at Breast Height in metres): 5.51

Page 185

ISO 9001



Tree Evaluation Score Sheet

Existing Tree Number: 255

Name of Tree: Quercus robur (English Oak) 121 Firth Street, Matamata Property Address:

Part Section 79 Blk: II SD: TAPAPA Legal Description:

Assessment: 3369 Parcel: 30725

Condition Evaluation

Points	3	9	15	21	27	Score
Form	Poor	Moderate	Good	Very good	Specimen	15
Occurrence	Predominant	Common	Infrequent	Rare	Very Rare	9
Vigour/Vitality	Poor	Some	Good	Very good	Excellent	15
Function	Minor	Useful	Important	Significant	Major	9
Age (years)	10+	20+	40+	80+	100+	21
					Subtotal:	69

Amenity Evaluation

Points	3	9	15	21	27	Score
Stature (m)	3 to 8	9 to 14	15 to 20	21 to 26	27+	27
Visibility (km)	0.5	1	2	4	8	9
Proximity	Forest	Parkland	Group 10+	Group3+	Solitary	15
Role	Minor	Moderate	Important	Significant	Major	15
Climate	Minor	Moderate	Important	Significant	Major	9
				•	Subtotal:	75

Notability Evaluation

Points	3	9	15	21	27	Score
Feature	Local	District	Regional	National	International	0
Form	Local	District	Regional	National	International	0
Age 100+	Local	District	Regional	National	International	0
Association	Local	District	Regional	National	International	0
Commemoration	Local	District	Regional	National	International	0
Remnant	Local	District	Regional	National	International	0
Relict	Local	District	Regional	National	International	0
Source	Local	District	Regional	National	International	0
Rarity	Local	District	Regional	National	International	0
Endangered	Local	District	Regional	National	International	0
					Subtotal:	0

Total Points 144

Note: Only trees with particular values are awarded points under the **Notability Comments:**

notability evaluation criteria.

General Comments Height (in metres): 22.9

Canopy Spread (in metres): 38 GBH (Girth at Breast Height in metres): 5.07

Page 187

Picture Reference: 255b



Tree Evaluation Score Sheet

Existing Tree Number: 255

Name of Tree: Quercus robur (English Oak)
Property Address: 121 Firth Street, Matamata

Legal Description: Part Section 79 Blk: II SD: TAPAPA

Assessment: 3369 Parcel: 30725

Condition Evaluation

Points	3	9	15	21	27	Score
Form	Poor	Moderate	Good	Very good	Specimen	15
Occurrence	Predominant	Common	Infrequent	Rare	Very Rare	9
Vigour/Vitality	Poor	Some	Good	Very good	Excellent	15
Function	Minor	Useful	Important	Significant	Major	15
Age (years)	10+	20+	40+	80+	100+	27
			-		Subtotal:	81

Amenity Evaluation

Points	3	9	15	21	27	Score
Stature (m)	3 to 8	9 to 14	15 to 20	21 to 26	27+	27
Visibility (km)	0.5	1	2	4	8	9
Proximity	Forest	Parkland	Group 10+	Group3+	Solitary	21
Role	Minor	Moderate	Important	Significant	Major	21
Climate	Minor	Moderate	Important	Significant	Major	9
					Subtotal:	87

Notability Evaluation

Points	3	9	15	21	27	Score
Feature	Local	District	Regional	National	International	9
Form	Local	District	Regional	National	International	0
Age 100+	Local	District	Regional	National	International	3
Association	Local	District	Regional	National	International	0
Commemoration	Local	District	Regional	National	International	0
Remnant	Local	District	Regional	National	International	0
Relict	Local	District	Regional	National	International	0
Source	Local	District	Regional	National	International	0
Rarity	Local	District	Regional	National	International	0
Endangered	Local	District	Regional	National	International	0
					Subtotal:	12

Total Points 180

Notability Comments: Note: Only trees with particular values are awarded points under the


notability evaluation criteria.

General Comments • Height (in metres): 25.3

• Canopy Spread (in metres): 40

• GBH (Girth at Breast Height in metres): 7.07

ISO 9001



Tree Evaluation Score Sheet

Existing Tree Number: 256

Name of Tree: Quercus palustris (Red Oak)
Property Address: 121 Firth Street, Matamata

Legal Description: Part Section 79 Blk: II SD: TAPAPA

Assessment: 3369 Parcel: 30725

Condition Evaluation

Points	3	9	15	21	27	Score
Form	Poor	Moderate	Good	Very good	Specimen	9
Occurrence	Predominant	Common	Infrequent	Rare	Very Rare	9
Vigour/Vitality	Poor	Some	Good	Very good	Excellent	15
Function	Minor	Useful	Important	Significant	Major	9
Age (years)	10+	20+	40+	80+	100+	21
			-	-	Subtotal:	63

Amenity Evaluation

Points	3	9	15	21	27	Score
Stature (m)	3 to 8	9 to 14	15 to 20	21 to 26	27+	21
Visibility (km)	0.5	1	2	4	8	3
Proximity	Forest	Parkland	Group 10+	Group3+	Solitary	15
Role	Minor	Moderate	Important	Significant	Major	15
Climate	Minor	Moderate	Important	Significant	Major	3
				•	Subtotal:	57

Notability Evaluation

Points	3	9	15	21	27	Score
Feature	Local	District	Regional	National	International	0
Form	Local	District	Regional	National	International	0
Age 100+	Local	District	Regional	National	International	0
Association	Local	District	Regional	National	International	0
Commemoration	Local	District	Regional	National	International	0
Remnant	Local	District	Regional	National	International	0
Relict	Local	District	Regional	National	International	0
Source	Local	District	Regional	National	International	0
Rarity	Local	District	Regional	National	International	0
Endangered	Local	District	Regional	National	International	0
					Subtotal:	0

Total Points 120

Notability Comments: Note: Only trees with particular values are awarded points under the

notability evaluation criteria.

General Comments • Height (in metres): 25.8

Canopy Spread (in metres): 20

• GBH (Girth at Breast Height in metres): 3.75



Tree Evaluation Score Sheet

Existing Tree Number: 257

Name of Tree: Platanus hispanica (Plane)
Property Address: 121 Firth Street, Matamata

Legal Description: Part Section 79 Blk: II SD: TAPAPA

Assessment: 3369 Parcel: 30725

Condition Evaluation

Points	3	9	15	21	27	Score
Form	Poor	Moderate	Good	Very good	Specimen	15
Occurrence	Predominant	Common	Infrequent	Rare	Very Rare	9
Vigour/Vitality	Poor	Some	Good	Very good	Excellent	15
Function	Minor	Useful	Important	Significant	Major	9
Age (years)	10+	20+	40+	80+	100+	21
					Subtotal:	69

Amenity Evaluation

Points	3	9	15	21	27	Score
Stature (m)	3 to 8	9 to 14	15 to 20	21 to 26	27+	27
Visibility (km)	0.5	1	2	4	8	3
Proximity	Forest	Parkland	Group 10+	Group3+	Solitary	15
Role	Minor	Moderate	Important	Significant	Major	15
Climate	Minor	Moderate	Important	Significant	Major	9
					Subtotal:	69

Notability Evaluation

Points	3	9	15	21	27	Score
Feature	Local	District	Regional	National	International	0
Form	Local	District	Regional	National	International	0
Age 100+	Local	District	Regional	National	International	0
Association	Local	District	Regional	National	International	0
Commemoration	Local	District	Regional	National	International	0
Remnant	Local	District	Regional	National	International	0
Relict	Local	District	Regional	National	International	0
Source	Local	District	Regional	National	International	0
Rarity	Local	District	Regional	National	International	0
Endangered	Local	District	Regional	National	International	0
					Subtotal:	0

Total Points 138


Notability Comments: Note: Only trees with particular values are awarded points under the

notability evaluation criteria.

General Comments • Height (in metres): 24.1

Canopy Spread (in metres): 27

• GBH (Girth at Breast Height in metres): 4.37



Tree Evaluation Score Sheet

Existing Tree Number: 258

Name of Tree: Taxodium distichum (Swamp Cypress)

Property Address: 121 Firth Street, Matamata

Legal Description: Part Section 79 Blk: II SD: TAPAPA

Assessment: 3369 Parcel: 30725

Condition Evaluation

Points	3	9	15	21	27	Score
Form	Poor	Moderate	Good	Very good	Specimen	9
Occurrence	Predominant	Common	Infrequent	Rare	Very Rare	15
Vigour/Vitality	Poor	Some	Good	Very good	Excellent	15
Function	Minor	Useful	Important	Significant	Major	9
Age (years)	10+	20+	40+	80+	100+	21
					Subtotal:	69

Amenity Evaluation

Points	3	9	15	21	27	Score
Stature (m)	3 to 8	9 to 14	15 to 20	21 to 26	27+	27
Visibility (km)	0.5	1	2	4	8	3
Proximity	Forest	Parkland	Group 10+	Group3+	Solitary	15
Role	Minor	Moderate	Important	Significant	Major	9
Climate	Minor	Moderate	Important	Significant	Major	3
	•	•		•	Subtotal:	57

Notability Evaluation

Points	3	9	15	21	27	Score
Feature	Local	District	Regional	National	International	0
Form	Local	District	Regional	National	International	0
Age 100+	Local	District	Regional	National	International	0
Association	Local	District	Regional	National	International	0
Commemoration	Local	District	Regional	National	International	0
Remnant	Local	District	Regional	National	International	0
Relict	Local	District	Regional	National	International	0
Source	Local	District	Regional	National	International	0
Rarity	Local	District	Regional	National	International	0
Endangered	Local	District	Regional	National	International	0
					Subtotal:	0

Total Points 126

Notability Comments: Note: Only trees with particular values are awarded points under the

notability evaluation criteria.

General Comments • Height (in metres): 27.64

• Canopy Spread (in metres): 14

• GBH (Girth at Breast Height in metres): 3.92



Tree Evaluation Score Sheet

Existing Tree Number: 259

Name of Tree: Quercus robur (English Oak)
Property Address: 7 Tainui Street, Matamata

Legal Description: Part Section 9 Blk VII Twn: MATAMATA

Assessment: 37422 Parcel: 30874

Condition Evaluation

Points	3	9	15	21	27	Score
Form	Poor	Moderate	Good	Very good	Specimen	15
Occurrence	Predominant	Common	Infrequent	Rare	Very Rare	9
Vigour/Vitality	Poor	Some	Good	Very good	Excellent	15
Function	Minor	Useful	Important	Significant	Major	9
Age (years)	10+	20+	40+	80+	100+	21
					Subtotal:	69

Amenity Evaluation

Points	3	9	15	21	27	Score
Stature (m)	3 to 8	9 to 14	15 to 20	21 to 26	27+	27
Visibility (km)	0.5	1	2	4	8	9
Proximity	Forest	Parkland	Group 10+	Group3+	Solitary	27
Role	Minor	Moderate	Important	Significant	Major	21
Climate	Minor	Moderate	Important	Significant	Major	9
	•	•	•	•	Subtotal:	93

Notability Evaluation

Points	3	9	15	21	27	Score
Feature	Local	District	Regional	National	International	3
Form	Local	District	Regional	National	International	0
Age 100+	Local	District	Regional	National	International	0
Association	Local	District	Regional	National	International	0
Commemoration	Local	District	Regional	National	International	0
Remnant	Local	District	Regional	National	International	0
Relict	Local	District	Regional	National	International	0
Source	Local	District	Regional	National	International	0
Rarity	Local	District	Regional	National	International	0
Endangered	Local	District	Regional	National	International	0
					Subtotal:	3

Total Points 165

matamata

Notability Comments: Note: Only trees with particular values are awarded points under the

notability evaluation criteria.

General Comments • Height (in metres): 20.75

Canopy Spread (in metres): 29
GBH (Girth at Breast Height in metres): 5.22 @ 300 mm

Page 197



Picture Reference: 259



Tree Evaluation Score Sheet

Existing Tree Number: 260

Name of Tree: Platanus hispanica (Plane)
Property Address: Station Road, Matamata
Legal Description: Part Lot 3 DP 15176

Assessment: 3225 Parcel: 15809

matamata piako district council

Condition Evaluation

Points	3	9	15	21	27	Score
Form	Poor	Moderate	Good	Very good	Specimen	15
Occurrence	Predominant	Common	Infrequent	Rare	Very Rare	9
Vigour/Vitality	Poor	Some	Good	Very good	Excellent	21
Function	Minor	Useful	Important	Significant	Major	9
Age (years)	10+	20+	40+	80+	100+	21
					Subtotal:	75

Amenity Evaluation

Points	3	9	15	21	27	Score
Stature (m)	3 to 8	9 to 14	15 to 20	21 to 26	27+	27
Visibility (km)	0.5	1	2	4	8	3
Proximity	Forest	Parkland	Group 10+	Group3+	Solitary	15
Role	Minor	Moderate	Important	Significant	Major	9
Climate	Minor	Moderate	Important	Significant	Major	9
					Subtotal:	63

Notability Evaluation

Points	3	9	15	21	27	Score
Feature	Local	District	Regional	National	International	0
Form	Local	District	Regional	National	International	0
Age 100+	Local	District	Regional	National	International	0
Association	Local	District	Regional	National	International	0
Commemoration	Local	District	Regional	National	International	0
Remnant	Local	District	Regional	National	International	0
Relict	Local	District	Regional	National	International	0
Source	Local	District	Regional	National	International	0
Rarity	Local	District	Regional	National	International	0
Endangered	Local	District	Regional	National	International	0
					Subtotal:	0

Total Points 138

Notability Comments: Note: Only trees with particular values are awarded points under the


notability evaluation criteria.

General Comments • Height (in metres): 29.3

• Canopy Spread (in metres): 28

• GBH (Girth at Breast Height in metres): 4.67

Picture Reference: 260b



Tree Evaluation Score Sheet

Existing Tree Number: 260

Name of Tree: Platanus hispanica (Plane)
Property Address: Station Road, Matamata
Legal Description: Part Lot 3 DP 15176

Assessment: 3225 Parcel: 15809

matamata piako district council

Condition Evaluation

Points	3	9	15	21	27	Score
Form	Poor	Moderate	Good	Very good	Specimen	15
Occurrence	Predominant	Common	Infrequent	Rare	Very Rare	9
Vigour/Vitality	Poor	Some	Good	Very good	Excellent	21
Function	Minor	Useful	Important	Significant	Major	9
Age (years)	10+	20+	40+	80+	100+	21
					Subtotal:	75

Amenity Evaluation

Points	3	9	15	21	27	Score
Stature (m)	3 to 8	9 to 14	15 to 20	21 to 26	27+	27
Visibility (km)	0.5	1	2	4	8	3
Proximity	Forest	Parkland	Group 10+	Group3+	Solitary	15
Role	Minor	Moderate	Important	Significant	Major	9
Climate	Minor	Moderate	Important	Significant	Major	9
		•			Subtotal:	63

Notability Evaluation

Points	3	9	15	21	27	Score
Feature	Local	District	Regional	National	International	0
Form	Local	District	Regional	National	International	0
Age 100+	Local	District	Regional	National	International	0
Association	Local	District	Regional	National	International	0
Commemoration	Local	District	Regional	National	International	0
Remnant	Local	District	Regional	National	International	0
Relict	Local	District	Regional	National	International	0
Source	Local	District	Regional	National	International	0
Rarity	Local	District	Regional	National	International	0
Endangered	Local	District	Regional	National	International	0
					Subtotal:	0

Total Points 138

Notability Comments: Note: Only trees with particular values are awarded points under the


notability evaluation criteria.

General Comments • Height (in metres): 28.3

• Canopy Spread (in metres): 25

GBH (Girth at Breast Height in metres): 5.1

Picture Reference: 260c



Tree Evaluation Score Sheet

Existing Tree Number: 260

Name of Tree: Platanus hispanica (Plane)
Property Address: Station Road, Matamata
Legal Description: Part Lot 3 DP 15176

Assessment: 3225 Parcel: 15809

matamata piako district council

Condition Evaluation

Points	3	9	15	21	27	Score
Form	Poor	Moderate	Good	Very good	Specimen	21
Occurrence	Predominant	Common	Infrequent	Rare	Very Rare	9
Vigour/Vitality	Poor	Some	Good	Very good	Excellent	21
Function	Minor	Useful	Important	Significant	Major	9
Age (years)	10+	20+	40+	80+	100+	21
					Subtotal:	81

Amenity Evaluation

Points	3	9	15	21	27	Score
Stature (m)	3 to 8	9 to 14	15 to 20	21 to 26	27+	27
Visibility (km)	0.5	1	2	4	8	3
Proximity	Forest	Parkland	Group 10+	Group3+	Solitary	15
Role	Minor	Moderate	Important	Significant	Major	9
Climate	Minor	Moderate	Important	Significant	Major	9
					Subtotal:	63

Notability Evaluation

Points	3	9	15	21	27	Score
Feature	Local	District	Regional	National	International	0
Form	Local	District	Regional	National	International	0
Age 100+	Local	District	Regional	National	International	0
Association	Local	District	Regional	National	International	0
Commemoration	Local	District	Regional	National	International	0
Remnant	Local	District	Regional	National	International	0
Relict	Local	District	Regional	National	International	0
Source	Local	District	Regional	National	International	0
Rarity	Local	District	Regional	National	International	0
Endangered	Local	District	Regional	National	International	0
					Subtotal:	0

Total Points 144

Notability Comments: Note: Only trees with particular values are awarded points under the


notability evaluation criteria.

General Comments • Height (in metres): 31.2

Canopy Spread (in metres): 18GBH (Girth at Breast Height in metres): 3.97

D 000

Picture Reference: 260a



Tree Evaluation Score Sheet

Existing Tree Number: 262

Name of Tree: Ginkgo bilboba (Ginkgo)
Property Address: Station Road, Matamata
Legal Description: Part Lot 3 DP 15176

Assessment: 3225 Parcel: 15809



Points	3	9	15	21	27	Score
Form	Poor	Moderate	Good	Very good	Specimen	9
Occurrence	Predominant	Common	Infrequent	Rare	Very Rare	15
Vigour/Vitality	Poor	Some	Good	Very good	Excellent	15
Function	Minor	Useful	Important	Significant	Major	9
Age (years)	10+	20+	40+	80+	100+	15
					Subtotal:	63

Amenity Evaluation

Points	3	9	15	21	27	Score
Stature (m)	3 to 8	9 to 14	15 to 20	21 to 26	27+	21
Visibility (km)	0.5	1	2	4	8	3
Proximity	Forest	Parkland	Group 10+	Group3+	Solitary	21
Role	Minor	Moderate	Important	Significant	Major	15
Climate	Minor	Moderate	Important	Significant	Major	3
					Subtotal:	63

Notability Evaluation

Points	3	9	15	21	27	Score
Feature	Local	District	Regional	National	International	0
Form	Local	District	Regional	National	International	0
Age 100+	Local	District	Regional	National	International	0
Association	Local	District	Regional	National	International	0
Commemoration	Local	District	Regional	National	International	0
Remnant	Local	District	Regional	National	International	0
Relict	Local	District	Regional	National	International	0
Source	Local	District	Regional	National	International	0
Rarity	Local	District	Regional	National	International	0
Endangered	Local	District	Regional	National	International	0
					Subtotal:	0

Total Points 126

Notability Comments: Note: Only trees with particular values are awarded points under the

notability evaluation criteria.

General Comments • Height (in metres): 13.8

• Canopy Spread (in metres): 21

• GBH (Girth at Breast Height in metres): 3.95

ISO 9001

Picture Reference: 262



Tree Evaluation Score Sheet

Existing Tree Number: 263

Name of Tree: Quercus robur (English Oak) Station Road, Matamata Property Address: Part Lot 3 DP 15176 Legal Description:

Assessment: 3225 Parcel: 15809



Condition Evaluation

Points	3	9	15	21	27	Score
Form	Poor	Moderate	Good	Very good	Specimen	9
Occurrence	Predominant	Common	Infrequent	Rare	Very Rare	9
Vigour/Vitality	Poor	Some	Good	Very good	Excellent	15
Function	Minor	Useful	Important	Significant	Major	9
Age (years)	10+	20+	40+	80+	100+	21
					Subtotal:	63

Amenity Evaluation

Points	3	9	15	21	27	Score
Stature (m)	3 to 8	9 to 14	15 to 20	21 to 26	27+	21
Visibility (km)	0.5	1	2	4	8	3
Proximity	Forest	Parkland	Group 10+	Group3+	Solitary	15
Role	Minor	Moderate	Important	Significant	Major	9
Climate	Minor	Moderate	Important	Significant	Major	9
	•	•	•	•	Subtotal:	57

Notability Evaluation

Points	3	9	15	21	27	Score
Feature	Local	District	Regional	National	International	0
Form	Local	District	Regional	National	International	0
Age 100+	Local	District	Regional	National	International	0
Association	Local	District	Regional	National	International	0
Commemoration	Local	District	Regional	National	International	0
Remnant	Local	District	Regional	National	International	0
Relict	Local	District	Regional	National	International	0
Source	Local	District	Regional	National	International	0
Rarity	Local	District	Regional	National	International	0
Endangered	Local	District	Regional	National	International	0
	_			<u> </u>	Subtotal:	0

Total Points 120

Note: Only trees with particular values are awarded points under the **Notability Comments:**


notability evaluation criteria.

General Comments Height (in metres): 21

Canopy Spread (in metres): 17

GBH (Girth at Breast Height in metres): 3.78

Picture Reference: 263j



Tree Evaluation Score Sheet

Existing Tree Number: 263

Name of Tree: Quercus robur (English Oak)
Property Address: Station Road, Matamata
Legal Description: Part Lot 3 DP 15176

Assessment: 3225 Parcel: 15809

matamata piako district council

Condition Evaluation

Points	3	9	15	21	27	Score
Form	Poor	Moderate	Good	Very good	Specimen	15
Occurrence	Predominant	Common	Infrequent	Rare	Very Rare	9
Vigour/Vitality	Poor	Some	Good	Very good	Excellent	15
Function	Minor	Useful	Important	Significant	Major	9
Age (years)	10+	20+	40+	80+	100+	21
					Subtotal:	69

Amenity Evaluation

Points	3	9	15	21	27	Score
Stature (m)	3 to 8	9 to 14	15 to 20	21 to 26	27+	27
Visibility (km)	0.5	1	2	4	8	3
Proximity	Forest	Parkland	Group 10+	Group3+	Solitary	15
Role	Minor	Moderate	Important	Significant	Major	15
Climate	Minor	Moderate	Important	Significant	Major	9
					Subtotal:	69

Notability Evaluation

Points	3	9	15	21	27	Score
Feature	Local	District	Regional	National	International	0
Form	Local	District	Regional	National	International	0
Age 100+	Local	District	Regional	National	International	0
Association	Local	District	Regional	National	International	0
Commemoration	Local	District	Regional	National	International	0
Remnant	Local	District	Regional	National	International	0
Relict	Local	District	Regional	National	International	0
Source	Local	District	Regional	National	International	0
Rarity	Local	District	Regional	National	International	0
Endangered	Local	District	Regional	National	International	0
					Subtotal:	0

Total Points 138

Notability Comments: Note: Only trees with particular values are awarded points under the

notability evaluation criteria.

General Comments • Height (in metres): 18.68

• Canopy Spread (in metres): 32

• GBH (Girth at Breast Height in metres): 4.8

ISO 9001

Picture Reference: 263e



Tree Evaluation Score Sheet

Existing Tree Number: 263

Name of Tree: Platanus hispanica (Plane) Station Road, Matamata Property Address: Part Lot 3 DP 15176 Legal Description:

Assessment: 3225 Parcel: 15809

matamata

Condition Evaluation

Points	3	9	15	21	27	Score
Form	Poor	Moderate	Good	Very good	Specimen	15
Occurrence	Predominant	Common	Infrequent	Rare	Very Rare	9
Vigour/Vitality	Poor	Some	Good	Very good	Excellent	15
Function	Minor	Useful	Important	Significant	Major	9
Age (years)	10+	20+	40+	80+	100+	21
					Subtotal:	69

Amenity Evaluation

Points	3	9	15	21	27	Score
Stature (m)	3 to 8	9 to 14	15 to 20	21 to 26	27+	27
Visibility (km)	0.5	1	2	4	8	3
Proximity	Forest	Parkland	Group 10+	Group3+	Solitary	15
Role	Minor	Moderate	Important	Significant	Major	15
Climate	Minor	Moderate	Important	Significant	Major	9
		•			Subtotal:	69

Notability Evaluation

Points	3	9	15	21	27	Score
Feature	Local	District	Regional	National	International	0
Form	Local	District	Regional	National	International	0
Age 100+	Local	District	Regional	National	International	0
Association	Local	District	Regional	National	International	0
Commemoration	Local	District	Regional	National	International	0
Remnant	Local	District	Regional	National	International	0
Relict	Local	District	Regional	National	International	0
Source	Local	District	Regional	National	International	0
Rarity	Local	District	Regional	National	International	0
Endangered	Local	District	Regional	National	International	0
					Subtotal:	0

Total Points 138

Note: Only trees with particular values are awarded points under the **Notability Comments:**

notability evaluation criteria.


General Comments Height (in metres): 32.63

Canopy Spread (in metres): 29 GBH (Girth at Breast Height in metres): 5.39

Page 211



ISO 9001



Tree Evaluation Score Sheet

Existing Tree Number: 263

Name of Tree: Platanus hispanica (Plane)
Property Address: Station Road, Matamata
Legal Description: Part Lot 3 DP 15176

Assessment: 3225 Parcel: 15809

matamata piako district council

Condition Evaluation

Points	3	9	15	21	27	Score
Form	Poor	Moderate	Good	Very good	Specimen	15
Occurrence	Predominant	Common	Infrequent	Rare	Very Rare	9
Vigour/Vitality	Poor	Some	Good	Very good	Excellent	15
Function	Minor	Useful	Important	Significant	Major	9
Age (years)	10+	20+	40+	80+	100+	21
					Subtotal:	69

Amenity Evaluation

Points	3	9	15	21	27	Score
Stature (m)	3 to 8	9 to 14	15 to 20	21 to 26	27+	27
Visibility (km)	0.5	1	2	4	8	3
Proximity	Forest	Parkland	Group 10+	Group3+	Solitary	15
Role	Minor	Moderate	Important	Significant	Major	15
Climate	Minor	Moderate	Important	Significant	Major	9
					Subtotal:	69

Notability Evaluation

Points	3	9	15	21	27	Score
Feature	Local	District	Regional	National	International	0
Form	Local	District	Regional	National	International	0
Age 100+	Local	District	Regional	National	International	0
Association	Local	District	Regional	National	International	0
Commemoration	Local	District	Regional	National	International	0
Remnant	Local	District	Regional	National	International	0
Relict	Local	District	Regional	National	International	0
Source	Local	District	Regional	National	International	0
Rarity	Local	District	Regional	National	International	0
Endangered	Local	District	Regional	National	International	0
					Subtotal:	0

Total Points 138

Notability Comments: Note: Only trees with particular values are awarded points under the

notability evaluation criteria.


General Comments • Height (in metres): 26

Canopy Spread (in metres):

• GBH (Girth at Breast Height in metres): 4.27

ISO 9001

Picture Reference: 263b



Tree Evaluation Score Sheet

Existing Tree Number: 263

Name of Tree: Platanus hispanica (Plane)
Property Address: Station Road, Matamata
Legal Description: Part Lot 3 DP 15176

Assessment: 3225 Parcel: 15809

matamata piako district council

Condition Evaluation

Points	3	9	15	21	27	Score
Form	Poor	Moderate	Good	Very good	Specimen	15
Occurrence	Predominant	Common	Infrequent	Rare	Very Rare	9
Vigour/Vitality	Poor	Some	Good	Very good	Excellent	15
Function	Minor	Useful	Important	Significant	Major	9
Age (years)	10+	20+	40+	80+	100+	21
					Subtotal:	69

Amenity Evaluation

Points	3	9	15	21	27	Score
Stature (m)	3 to 8	9 to 14	15 to 20	21 to 26	27+	27
Visibility (km)	0.5	1	2	4	8	3
Proximity	Forest	Parkland	Group 10+	Group3+	Solitary	15
Role	Minor	Moderate	Important	Significant	Major	15
Climate	Minor	Moderate	Important	Significant	Major	9
			•		Subtotal:	69

Notability Evaluation

Points	3	9	15	21	27	Score
Feature	Local	District	Regional	National	International	0
Form	Local	District	Regional	National	International	0
Age 100+	Local	District	Regional	National	International	0
Association	Local	District	Regional	National	International	0
Commemoration	Local	District	Regional	National	International	0
Remnant	Local	District	Regional	National	International	0
Relict	Local	District	Regional	National	International	0
Source	Local	District	Regional	National	International	0
Rarity	Local	District	Regional	National	International	0
Endangered	Local	District	Regional	National	International	0
					Subtotal:	0

Total Points 138


Notability Comments: Note: Only trees with particular values are awarded points under the

notability evaluation criteria.

General Comments • Height (in metres): 25.5

• Canopy Spread (in metres): 27

• GBH (Girth at Breast Height in metres): 3.64



Tree Evaluation Score Sheet

Existing Tree Number: 263

Name of Tree: Platanus hispanica (Plane)
Property Address: Station Road, Matamata
Legal Description: Part Lot 3 DP 15176

Assessment: 3225 Parcel: 15809

matamata piako district council

Condition Evaluation

Points	3	9	15	21	27	Score
Form	Poor	Moderate	Good	Very good	Specimen	15
Occurrence	Predominant	Common	Infrequent	Rare	Very Rare	9
Vigour/Vitality	Poor	Some	Good	Very good	Excellent	15
Function	Minor	Useful	Important	Significant	Major	9
Age (years)	10+	20+	40+	80+	100+	21
					Subtotal:	69

Amenity Evaluation

Points	3	9	15	21	27	Score
Stature (m)	3 to 8	9 to 14	15 to 20	21 to 26	27+	27
Visibility (km)	0.5	1	2	4	8	3
Proximity	Forest	Parkland	Group 10+	Group3+	Solitary	15
Role	Minor	Moderate	Important	Significant	Major	15
Climate	Minor	Moderate	Important	Significant	Major	9
		•	•	•	Subtotal:	69

Notability Evaluation

Points	3	9	15	21	27	Score
Feature	Local	District	Regional	National	International	0
Form	Local	District	Regional	National	International	0
Age 100+	Local	District	Regional	National	International	0
Association	Local	District	Regional	National	International	0
Commemoration	Local	District	Regional	National	International	0
Remnant	Local	District	Regional	National	International	0
Relict	Local	District	Regional	National	International	0
Source	Local	District	Regional	National	International	0
Rarity	Local	District	Regional	National	International	0
Endangered	Local	District	Regional	National	International	0
					Subtotal:	0

Total Points 138

Notability Comments: Note: Only trees with particular values are awarded points under the

notability evaluation criteria.


General Comments • Height (in metres): 24.6

• Canopy Spread (in metres): 28

GBH (Girth at Breast Height in metres): 3.4

ISO 9001

Picture Reference: 263d



Tree Evaluation Score Sheet

Existing Tree Number: 263

Name of Tree: Platanus hispanica (Plane)
Property Address: Station Road, Matamata
Legal Description: Part Lot 3 DP 15176

Assessment: 3225 Parcel: 15809

matamata piako district council

Condition Evaluation

Points	3	9	15	21	27	Score
Form	Poor	Moderate	Good	Very good	Specimen	15
Occurrence	Predominant	Common	Infrequent	Rare	Very Rare	9
Vigour/Vitality	Poor	Some	Good	Very good	Excellent	15
Function	Minor	Useful	Important	Significant	Major	9
Age (years)	10+	20+	40+	80+	100+	21
					Subtotal:	69

Amenity Evaluation

Points	3	9	15	21	27	Score
Stature (m)	3 to 8	9 to 14	15 to 20	21 to 26	27+	27
Visibility (km)	0.5	1	2	4	8	3
Proximity	Forest	Parkland	Group 10+	Group3+	Solitary	15
Role	Minor	Moderate	Important	Significant	Major	15
Climate	Minor	Moderate	Important	Significant	Major	9
					Subtotal:	69

Notability Evaluation

Points	3	9	15	21	27	Score
Feature	Local	District	Regional	National	International	0
Form	Local	District	Regional	National	International	0
Age 100+	Local	District	Regional	National	International	0
Association	Local	District	Regional	National	International	0
Commemoration	Local	District	Regional	National	International	0
Remnant	Local	District	Regional	National	International	0
Relict	Local	District	Regional	National	International	0
Source	Local	District	Regional	National	International	0
Rarity	Local	District	Regional	National	International	0
Endangered	Local	District	Regional	National	International	0
					Subtotal:	0

Total Points 138

Notability Comments: Note: Only trees with particular values are awarded points under the


notability evaluation criteria.

General Comments • Height (in metres): 28.6

Canopy Spread (in metres):

GBH (Girth at Breast Height in metres): 4.88

Picture Reference: 263f



Tree Evaluation Score Sheet

Existing Tree Number: 263

Name of Tree: Platanus hispanica (Plane) Station Road, Matamata Property Address: Part Lot 3 DP 15176 Legal Description:

Assessment: 3225 Parcel: 15809

matamata

Condition Evaluation

Points	3	9	15	21	27	Score
Form	Poor	Moderate	Good	Very good	Specimen	15
Occurrence	Predominant	Common	Infrequent	Rare	Very Rare	9
Vigour/Vitality	Poor	Some	Good	Very good	Excellent	15
Function	Minor	Useful	Important	Significant	Major	9
Age (years)	10+	20+	40+	80+	100+	21
					Subtotal:	69

Amenity Evaluation

Points	3	9	15	21	27	Score
Stature (m)	3 to 8	9 to 14	15 to 20	21 to 26	27+	27
Visibility (km)	0.5	1	2	4	8	3
Proximity	Forest	Parkland	Group 10+	Group3+	Solitary	15
Role	Minor	Moderate	Important	Significant	Major	15
Climate	Minor	Moderate	Important	Significant	Major	9
		•			Subtotal:	69

Notability Evaluation

Points	3	9	15	21	27	Score
Feature	Local	District	Regional	National	International	0
Form	Local	District	Regional	National	International	0
Age 100+	Local	District	Regional	National	International	0
Association	Local	District	Regional	National	International	0
Commemoration	Local	District	Regional	National	International	0
Remnant	Local	District	Regional	National	International	0
Relict	Local	District	Regional	National	International	0
Source	Local	District	Regional	National	International	0
Rarity	Local	District	Regional	National	International	0
Endangered	Local	District	Regional	National	International	0
					Subtotal:	0

Total Points 138

Note: Only trees with particular values are awarded points under the **Notability Comments:**


notability evaluation criteria.

General Comments Height (in metres): 28.3

Canopy Spread (in metres): 28

GBH (Girth at Breast Height in metres): 4.37

Picture Reference: 263g



Tree Evaluation Score Sheet

Existing Tree Number: 263

Name of Tree: Platanus hispanica (Plane)
Property Address: Station Road, Matamata
Legal Description: Part Lot 3 DP 15176

Assessment: 3225 Parcel: 15809

matamata piako district council

Condition Evaluation

Points	3	9	15	21	27	Score
Form	Poor	Moderate	Good	Very good	Specimen	15
Occurrence	Predominant	Common	Infrequent	Rare	Very Rare	9
Vigour/Vitality	Poor	Some	Good	Very good	Excellent	15
Function	Minor	Useful	Important	Significant	Major	9
Age (years)	10+	20+	40+	80+	100+	21
					Subtotal:	69

Amenity Evaluation

Points	3	9	15	21	27	Score
Stature (m)	3 to 8	9 to 14	15 to 20	21 to 26	27+	27
Visibility (km)	0.5	1	2	4	8	3
Proximity	Forest	Parkland	Group 10+	Group3+	Solitary	15
Role	Minor	Moderate	Important	Significant	Major	15
Climate	Minor	Moderate	Important	Significant	Major	9
					Subtotal:	69

Notability Evaluation

Points	3	9	15	21	27	Score
Feature	Local	District	Regional	National	International	0
Form	Local	District	Regional	National	International	0
Age 100+	Local	District	Regional	National	International	0
Association	Local	District	Regional	National	International	0
Commemoration	Local	District	Regional	National	International	0
Remnant	Local	District	Regional	National	International	0
Relict	Local	District	Regional	National	International	0
Source	Local	District	Regional	National	International	0
Rarity	Local	District	Regional	National	International	0
Endangered	Local	District	Regional	National	International	0
					Subtotal:	0

Total Points 138

Notability Comments: Note: Only trees with particular values are awarded points under the


notability evaluation criteria.

General Comments • Height (in metres): 28

Canopy Spread (in metres): 28

• GBH (Girth at Breast Height in metres): 4.35

Picture Reference: 263h



Tree Evaluation Score Sheet

Existing Tree Number: 263

Name of Tree: Platanus hispanica (Plane)
Property Address: Station Road, Matamata
Legal Description: Part Lot 3 DP 15176

Assessment: 3225 Parcel: 15809

matamata piako district council

Condition Evaluation

Points	3	9	15	21	27	Score
Form	Poor	Moderate	Good	Very good	Specimen	15
Occurrence	Predominant	Common	Infrequent	Rare	Very Rare	9
Vigour/Vitality	Poor	Some	Good	Very good	Excellent	15
Function	Minor	Useful	Important	Significant	Major	9
Age (years)	10+	20+	40+	80+	100+	21
					Subtotal:	69

Amenity Evaluation

Points	3	9	15	21	27	Score
Stature (m)	3 to 8	9 to 14	15 to 20	21 to 26	27+	27
Visibility (km)	0.5	1	2	4	8	3
Proximity	Forest	Parkland	Group 10+	Group3+	Solitary	15
Role	Minor	Moderate	Important	Significant	Major	15
Climate	Minor	Moderate	Important	Significant	Major	9
		•	•	•	Subtotal:	69

Notability Evaluation

Points	3	9	15	21	27	Score
Feature	Local	District	Regional	National	International	0
Form	Local	District	Regional	National	International	0
Age 100+	Local	District	Regional	National	International	0
Association	Local	District	Regional	National	International	0
Commemoration	Local	District	Regional	National	International	0
Remnant	Local	District	Regional	National	International	0
Relict	Local	District	Regional	National	International	0
Source	Local	District	Regional	National	International	0
Rarity	Local	District	Regional	National	International	0
Endangered	Local	District	Regional	National	International	0
					Subtotal:	0

Total Points 138

Notability Comments: Note: Only trees with particular values are awarded points under the


notability evaluation criteria.

General Comments • Height (in metres): 31

Canopy Spread (in metres): 30GBH (Girth at Breast Height in metres): 4.1

225 **DELARC**

Picture Reference: 263i



Tree Evaluation Score Sheet

Existing Tree Number: 183 Ma

Name of Tree: Fagus sylvatica purperea (Copper Beech)

Property Address: 2 Burwood Road, Matamata

Legal Description: Lot 2 DP 31194

Assessment: 2450 Parcel: 15034

Condition Evaluation

Points	3	9	15	21	27	Score
Form	Poor	Moderate	Good	Very good	Specimen	15
Occurrence	Predominant	Common	Infrequent	Rare	Very Rare	15
Vigour/Vitality	Poor	Some	Good	Very good	Excellent	15
Function	Minor	Useful	Important	Significant	Major	9
Age (years)	10+	20+	40+	80+	100+	15
					Subtotal:	69

Amenity Evaluation

Points	3	9	15	21	27	Score
Stature (m)	3 to 8	9 to 14	15 to 20	21 to 26	27+	21
Visibility (km)	0.5	1	2	4	8	3
Proximity	Forest	Parkland	Group 10+	Group3+	Solitary	21
Role	Minor	Moderate	Important	Significant	Major	15
Climate	Minor	Moderate	Important	Significant	Major	9
	•	•		•	Subtotal:	69

Notability Evaluation

Points	3	9	15	21	27	Score
Feature	Local	District	Regional	National	International	0
Form	Local	District	Regional	National	International	0
Age 100+	Local	District	Regional	National	International	0
Association	Local	District	Regional	National	International	0
Commemoration	Local	District	Regional	National	International	0
Remnant	Local	District	Regional	National	International	0
Relict	Local	District	Regional	National	International	0
Source	Local	District	Regional	National	International	0
Rarity	Local	District	Regional	National	International	0
Endangered	Local	District	Regional	National	International	0
					Subtotal:	0

Total Points 138


Notability Comments: Note: Only trees with particular values are awarded points under the

notability evaluation criteria.

General Comments • Height (in metres): 20.24

• Canopy Spread (in metres): 21

• GBH (Girth at Breast Height in metres): 4.59



Tree Evaluation Score Sheet

Existing Tree Number: 184 Ma

Name of Tree: Podocarpus totara (Totara)
Property Address: 6 Meura Street, matamata
Legal Description: Blk: X Twn: MATAMATA

Assessment: 3033 Parcel: 30891

Condition Evaluation

Points	3	9	15	21	27	Score
Form	Poor	Moderate	Good	Very good	Specimen	9
Occurrence	Predominant	Common	Infrequent	Rare	Very Rare	9
Vigour/Vitality	Poor	Some	Good	Very good	Excellent	15
Function	Minor	Useful	Important	Significant	Major	9
Age (years)	10+	20+	40+	80+	100+	21
					Subtotal:	63

Amenity Evaluation

Points	3	9	15	21	27	Score
Stature (m)	3 to 8	9 to 14	15 to 20	21 to 26	27+	15
Visibility (km)	0.5	1	2	4	8	3
Proximity	Forest	Parkland	Group 10+	Group3+	Solitary	15
Role	Minor	Moderate	Important	Significant	Major	3
Climate	Minor	Moderate	Important	Significant	Major	9
	•	•			Subtotal:	45

Notability Evaluation

Points	3	9	15	21	27	Score
Feature	Local	District	Regional	National	International	0
Form	Local	District	Regional	National	International	0
Age 100+	Local	District	Regional	National	International	0
Association	Local	District	Regional	National	International	0
Commemoration	Local	District	Regional	National	International	0
Remnant	Local	District	Regional	National	International	0
Relict	Local	District	Regional	National	International	0
Source	Local	District	Regional	National	International	0
Rarity	Local	District	Regional	National	International	0
Endangered	Local	District	Regional	National	International	0
					Subtotal:	0

Total Points 108

Notability Comments: Note: Only trees with particular values are awarded points under the

notability evaluation criteria.

General Comments • Height (in metres): 19.5

• Canopy Spread (in metres): 17

• GBH (Girth at Breast Height in metres): 3.12

ISO 9001

Picture Reference: 184b



Tree Evaluation Score Sheet

Existing Tree Number: 184 Ma

Name of Tree: Liriodendron tulipifra (Tulip Tree)

Property Address: 6 Meura Street, matamata Legal Description: Blk: XXI Twn: MATAMATA

Assessment: 3033 Parcel: 30892

Condition Evaluation

Points	3	9	15	21	27	Score
Form	Poor	Moderate	Good	Very good	Specimen	9
Occurrence	Predominant	Common	Infrequent	Rare	Very Rare	9
Vigour/Vitality	Poor	Some	Good	Very good	Excellent	15
Function	Minor	Useful	Important	Significant	Major	9
Age (years)	10+	20+	40+	80+	100+	21
					Subtotal:	63

Amenity Evaluation

Points	3	9	15	21	27	Score
Stature (m)	3 to 8	9 to 14	15 to 20	21 to 26	27+	27
Visibility (km)	0.5	1	2	4	8	3
Proximity	Forest	Parkland	Group 10+	Group3+	Solitary	15
Role	Minor	Moderate	Important	Significant	Major	15
Climate	Minor	Moderate	Important	Significant	Major	3
					Subtotal:	63

Notability Evaluation

Points	3	9	15	21	27	Score
Feature	Local	District	Regional	National	International	0
Form	Local	District	Regional	National	International	0
Age 100+	Local	District	Regional	National	International	0
Association	Local	District	Regional	National	International	0
Commemoration	Local	District	Regional	National	International	0
Remnant	Local	District	Regional	National	International	0
Relict	Local	District	Regional	National	International	0
Source	Local	District	Regional	National	International	0
Rarity	Local	District	Regional	National	International	0
Endangered	Local	District	Regional	National	International	0
					Subtotal:	0

Total Points 126

Notability Comments: Note: Only trees with particular values are awarded points under the

notability evaluation criteria.


General Comments • Height (in metres): 27.3

• Canopy Spread (in metres): 27

• GBH (Girth at Breast Height in metres): 3.43

ISO 9001

Picture Reference: 184h



Tree Evaluation Score Sheet

Existing Tree Number: 184 Ma

Name of Tree: Platanus hispanica (Planes)
Property Address: 6 Meura Street, matamata
Legal Description: Blk: X Twn: MATAMATA

Assessment: 3033 Parcel: 30891

matamata piako district council

Condition Evaluation

Points	3	9	15	21	27	Score
Form	Poor	Moderate	Good	Very good	Specimen	15
Occurrence	Predominant	Common	Infrequent	Rare	Very Rare	9
Vigour/Vitality	Poor	Some	Good	Very good	Excellent	15
Function	Minor	Useful	Important	Significant	Major	9
Age (years)	10+	20+	40+	80+	100+	21
					Subtotal:	69

Amenity Evaluation

Points	3	9	15	21	27	Score
Stature (m)	3 to 8	9 to 14	15 to 20	21 to 26	27+	27
Visibility (km)	0.5	1	2	4	8	3
Proximity	Forest	Parkland	Group 10+	Group3+	Solitary	15
Role	Minor	Moderate	Important	Significant	Major	15
Climate	Minor	Moderate	Important	Significant	Major	3
					Subtotal:	63

Notability Evaluation

Points	3	9	15	21	27	Score
Feature	Local	District	Regional	National	International	0
Form	Local	District	Regional	National	International	0
Age 100+	Local	District	Regional	National	International	0
Association	Local	District	Regional	National	International	0
Commemoration	Local	District	Regional	National	International	0
Remnant	Local	District	Regional	National	International	0
Relict	Local	District	Regional	National	International	0
Source	Local	District	Regional	National	International	0
Rarity	Local	District	Regional	National	International	0
Endangered	Local	District	Regional	National	International	0
					Subtotal:	0

Total Points 132

Notability Comments: Note: Only trees with particular values are awarded points under the


notability evaluation criteria.

General Comments • Height (in metres): 26.58

• Canopy Spread (in metres): 32

• GBH (Girth at Breast Height in metres): 4.73

Picture Reference: 184c



Tree Evaluation Score Sheet

Existing Tree Number: 184 Ma

Name of Tree: Platanus hispanica (Planes)
Property Address: 6 Meura Street, matamata
Legal Description: Blk: X Twn: MATAMATA

Assessment: 3033 Parcel: 30891

matamata piako district council

Condition Evaluation

Points	3	9	15	21	27	Score
Form	Poor	Moderate	Good	Very good	Specimen	15
Occurrence	Predominant	Common	Infrequent	Rare	Very Rare	9
Vigour/Vitality	Poor	Some	Good	Very good	Excellent	15
Function	Minor	Useful	Important	Significant	Major	9
Age (years)	10+	20+	40+	80+	100+	21
					Subtotal:	69

Amenity Evaluation

Points	3	9	15	21	27	Score
Stature (m)	3 to 8	9 to 14	15 to 20	21 to 26	27+	27
Visibility (km)	0.5	1	2	4	8	3
Proximity	Forest	Parkland	Group 10+	Group3+	Solitary	15
Role	Minor	Moderate	Important	Significant	Major	15
Climate	Minor	Moderate	Important	Significant	Major	3
		•			Subtotal:	63

Notability Evaluation

Points	3	9	15	21	27	Score
Feature	Local	District	Regional	National	International	0
Form	Local	District	Regional	National	International	0
Age 100+	Local	District	Regional	National	International	0
Association	Local	District	Regional	National	International	0
Commemoration	Local	District	Regional	National	International	0
Remnant	Local	District	Regional	National	International	0
Relict	Local	District	Regional	National	International	0
Source	Local	District	Regional	National	International	0
Rarity	Local	District	Regional	National	International	0
Endangered	Local	District	Regional	National	International	0
			_		Subtotal:	0

Total Points 132

Notability Comments: Note: Only trees with particular values are awarded points under the


notability evaluation criteria.

General Comments • Height (in metres): 29.3

• Canopy Spread (in metres): 28

GBH (Girth at Breast Height in metres): 3.3

Picture Reference: 184d



Tree Evaluation Score Sheet

Existing Tree Number: 184 Ma

Name of Tree: Platanus hispanica (Planes)
Property Address: 6 Meura Street, matamata
Legal Description: Blk: X Twn: MATAMATA

Assessment: 3033 Parcel: 30891



Condition Evaluation

Points	3	9	15	21	27	Score
Form	Poor	Moderate	Good	Very good	Specimen	15
Occurrence	Predominant	Common	Infrequent	Rare	Very Rare	9
Vigour/Vitality	Poor	Some	Good	Very good	Excellent	15
Function	Minor	Useful	Important	Significant	Major	9
Age (years)	10+	20+	40+	80+	100+	21
					Subtotal:	69

Amenity Evaluation

Points	3	9	15	21	27	Score
Stature (m)	3 to 8	9 to 14	15 to 20	21 to 26	27+	27
Visibility (km)	0.5	1	2	4	8	3
Proximity	Forest	Parkland	Group 10+	Group3+	Solitary	15
Role	Minor	Moderate	Important	Significant	Major	15
Climate	Minor	Moderate	Important	Significant	Major	3
					Subtotal:	63

Notability Evaluation

Points	3	9	15	21	27	Score
Feature	Local	District	Regional	National	International	0
Form	Local	District	Regional	National	International	0
Age 100+	Local	District	Regional	National	International	0
Association	Local	District	Regional	National	International	0
Commemoration	Local	District	Regional	National	International	0
Remnant	Local	District	Regional	National	International	0
Relict	Local	District	Regional	National	International	0
Source	Local	District	Regional	National	International	0
Rarity	Local	District	Regional	National	International	0
Endangered	Local	District	Regional	National	International	0
					Subtotal:	0

Total Points 132


Notability Comments: Note: Only trees with particular values are awarded points under the

notability evaluation criteria.

General Comments • Height (in metres): 29.2

• Canopy Spread (in metres): 27.5

GBH (Girth at Breast Height in metres): 3.6



Tree Evaluation Score Sheet

Existing Tree Number: 184 Ma

Name of Tree: Platanus hispanica (Planes)
Property Address: 6 Meura Street, matamata
Legal Description: Blk: XXI Twn: MATAMATA

Assessment: 3033 Parcel: 30892

matamata piako district council

Condition Evaluation

Points	3	9	15	21	27	Score
Form	Poor	Moderate	Good	Very good	Specimen	15
Occurrence	Predominant	Common	Infrequent	Rare	Very Rare	9
Vigour/Vitality	Poor	Some	Good	Very good	Excellent	15
Function	Minor	Useful	Important	Significant	Major	9
Age (years)	10+	20+	40+	80+	100+	21
					Subtotal:	69

Amenity Evaluation

Points	3	9	15	21	27	Score
Stature (m)	3 to 8	9 to 14	15 to 20	21 to 26	27+	27
Visibility (km)	0.5	1	2	4	8	3
Proximity	Forest	Parkland	Group 10+	Group3+	Solitary	15
Role	Minor	Moderate	Important	Significant	Major	15
Climate	Minor	Moderate	Important	Significant	Major	3
					Subtotal:	63

Notability Evaluation

Points	3	9	15	21	27	Score
Feature	Local	District	Regional	National	International	0
Form	Local	District	Regional	National	International	0
Age 100+	Local	District	Regional	National	International	0
Association	Local	District	Regional	National	International	0
Commemoration	Local	District	Regional	National	International	0
Remnant	Local	District	Regional	National	International	0
Relict	Local	District	Regional	National	International	0
Source	Local	District	Regional	National	International	0
Rarity	Local	District	Regional	National	International	0
Endangered	Local	District	Regional	National	International	0
					Subtotal:	0

Total Points 132

Notability Comments: Note: Only trees with particular values are awarded points under the

notability evaluation criteria.

General Comments • Height (in metres): 25.74

Canopy Spread (in metres): 32

• GBH (Girth at Breast Height in metres): 4.54

ISO 9001

Picture Reference: 184f



Tree Evaluation Score Sheet

Existing Tree Number: 184 Ma

Name of Tree: Liriodendron tulipifra (Tulip Tree)

Property Address: 6 Meura Street, matamata Legal Description: Blk: XXI Twn: MATAMATA

Assessment: 3033 Parcel: 30892

Condition Evaluation

Points	3	9	15	21	27	Score
Form	Poor	Moderate	Good	Very good	Specimen	15
Occurrence	Predominant	Common	Infrequent	Rare	Very Rare	9
Vigour/Vitality	Poor	Some	Good	Very good	Excellent	15
Function	Minor	Useful	Important	Significant	Major	9
Age (years)	10+	20+	40+	80+	100+	21
					Subtotal:	69

Amenity Evaluation

Points	3	9	15	21	27	Score
Stature (m)	3 to 8	9 to 14	15 to 20	21 to 26	27+	27
Visibility (km)	0.5	1	2	4	8	3
Proximity	Forest	Parkland	Group 10+	Group3+	Solitary	15
Role	Minor	Moderate	Important	Significant	Major	15
Climate	Minor	Moderate	Important	Significant	Major	3
				•	Subtotal:	63

Notability Evaluation

Points	3	9	15	21	27	Score
Feature	Local	District	Regional	National	International	0
Form	Local	District	Regional	National	International	0
Age 100+	Local	District	Regional	National	International	0
Association	Local	District	Regional	National	International	0
Commemoration	Local	District	Regional	National	International	0
Remnant	Local	District	Regional	National	International	0
Relict	Local	District	Regional	National	International	0
Source	Local	District	Regional	National	International	0
Rarity	Local	District	Regional	National	International	0
Endangered	Local	District	Regional	National	International	0
<u> </u>	•	•	•	•	Subtotal:	0

Total Points 132

Notability Comments: Note: Only trees with particular values are awarded points under the


notability evaluation criteria.

General Comments • Height (in metres): 30.79

• Canopy Spread (in metres): 23.6

GBH (Girth at Breast Height in metres): 5.39

Picture Reference: 184g



Tree Evaluation Score Sheet

Existing Tree Number: 184 Ma

Name of Tree: Dacrydium cupressinum (Rimu)
Property Address: 6 Meura Street, matamata
Legal Description: Blk: X Twn: MATAMATA

Assessment: 3033 Parcel: 30891

matamata piako district council

Condition Evaluation

Points	3	9	15	21	27	Score
Form	Poor	Moderate	Good	Very good	Specimen	15
Occurrence	Predominant	Common	Infrequent	Rare	Very Rare	15
Vigour/Vitality	Poor	Some	Good	Very good	Excellent	21
Function	Minor	Useful	Important	Significant	Major	9
Age (years)	10+	20+	40+	80+	100+	15
					Subtotal:	75

Amenity Evaluation

Points	3	9	15	21	27	Score
Stature (m)	3 to 8	9 to 14	15 to 20	21 to 26	27+	21
Visibility (km)	0.5	1	2	4	8	3
Proximity	Forest	Parkland	Group 10+	Group3+	Solitary	15
Role	Minor	Moderate	Important	Significant	Major	15
Climate	Minor	Moderate	Important	Significant	Major	3
					Subtotal:	57

Notability Evaluation

Points	3	9	15	21	27	Score
Feature	Local	District	Regional	National	International	0
Form	Local	District	Regional	National	International	0
Age 100+	Local	District	Regional	National	International	0
Association	Local	District	Regional	National	International	0
Commemoration	Local	District	Regional	National	International	0
Remnant	Local	District	Regional	National	International	0
Relict	Local	District	Regional	National	International	0
Source	Local	District	Regional	National	International	0
Rarity	Local	District	Regional	National	International	0
Endangered	Local	District	Regional	National	International	0
					Subtotal:	0

Total Points 132

Notability Comments: Note: Only trees with particular values are awarded points under the

notability evaluation criteria.

General Comments • Height (in metres): 21.4

Canopy Spread (in metres): 11
GBH (Girth at Breast Height in metres): 3.1 @ 1m

Z43
UE GISTERED

REGISTERED

Picture Reference: 184i



Tree Evaluation Score Sheet

Existing Tree Number: 184 Ma

Name of Tree: Quercus robur (Oak)
Property Address: 6 Meura Street, matamata
Legal Description: Blk: X Twn: MATAMATA

Assessment: 3033 Parcel: 30891

Condition Evaluation

Points	3	9	15	21	27	Score
Form	Poor	Moderate	Good	Very good	Specimen	15
Occurrence	Predominant	Common	Infrequent	Rare	Very Rare	9
Vigour/Vitality	Poor	Some	Good	Very good	Excellent	15
Function	Minor	Useful	Important	Significant	Major	15
Age (years)	10+	20+	40+	80+	100+	21
					Subtotal:	75

Amenity Evaluation

Points	3	9	15	21	27	Score
Stature (m)	3 to 8	9 to 14	15 to 20	21 to 26	27+	27
Visibility (km)	0.5	1	2	4	8	3
Proximity	Forest	Parkland	Group 10+	Group3+	Solitary	15
Role	Minor	Moderate	Important	Significant	Major	15
Climate	Minor	Moderate	Important	Significant	Major	9
		•			Subtotal:	69

Notability Evaluation

Points	3	9	15	21	27	Score
Feature	Local	District	Regional	National	International	0
Form	Local	District	Regional	National	International	0
Age 100+	Local	District	Regional	National	International	0
Association	Local	District	Regional	National	International	0
Commemoration	Local	District	Regional	National	International	0
Remnant	Local	District	Regional	National	International	0
Relict	Local	District	Regional	National	International	0
Source	Local	District	Regional	National	International	0
Rarity	Local	District	Regional	National	International	0
Endangered	Local	District	Regional	National	International	0
					Subtotal:	0

Total Points 144

Notability Comments: Note: Only trees with particular values are awarded points under the

notability evaluation criteria.

General Comments • Height (in metres): 21.2

• Canopy Spread (in metres): 30

GBH (Girth at Breast Height in metres): 4.47

ISO 9001

Picture Reference: 184a



Tree Evaluation Score Sheet

Existing Tree Number: 87,87A

Name of Tree: Liriodendron tulipifra (Tulip)
Property Address: Mowbray Road, Waharoa
Legal Description: Sec 10 Blk: X Twn: WAHAROA

Assessment: 26183

Assessment: 26183 Parcel: 30629

Condition Evaluation

Points	3	9	15	21	27	Score
Form	Poor	Moderate	Good	Very good	Specimen	15
Occurrence	Predominant	Common	Infrequent	Rare	Very Rare	9
Vigour/Vitality	Poor	Some	Good	Very good	Excellent	15
Function	Minor	Useful	Important	Significant	Major	9
Age (years)	10+	20+	40+	80+	100+	21
					Subtotal:	69

Amenity Evaluation

Points	3	9	15	21	27	Score
Stature (m)	3 to 8	9 to 14	15 to 20	21 to 26	27+	27
Visibility (km)	0.5	1	2	4	8	9
Proximity	Forest	Parkland	Group 10+	Group3+	Solitary	21
Role	Minor	Moderate	Important	Significant	Major	15
Climate	Minor	Moderate	Important	Significant	Major	9
					Subtotal:	81

Notability Evaluation

Points	3	9	15	21	27	Score
Feature	Local	District	Regional	National	International	3
Form	Local	District	Regional	National	International	0
Age 100+	Local	District	Regional	National	International	0
Association	Local	District	Regional	National	International	0
Commemoration	Local	District	Regional	National	International	0
Remnant	Local	District	Regional	National	International	0
Relict	Local	District	Regional	National	International	0
Source	Local	District	Regional	National	International	0
Rarity	Local	District	Regional	National	International	0
Endangered	Local	District	Regional	National	International	0
					Subtotal:	3

Total Points 153


Notability Comments: Note: Only trees with particular values are awarded points under the

notability evaluation criteria.

General Comments • Height (in metres): 33.6

• Canopy Spread (in metres): 32

GBH (Girth at Breast Height in metres): 6.9



Tree Evaluation Score Sheet

Existing Tree Number: 87,87A

Name of Tree: Ulmus procera (Elm)
Property Address: Mowbray Road, Waharoa

Legal Description: Sec 10 Blk: X Twn: WAHAROA

Assessment: 26183 Parcel: 30629

Condition Evaluation

Points	3	9	15	21	27	Score
Form	Poor	Moderate	Good	Very good	Specimen	15
Occurrence	Predominant	Common	Infrequent	Rare	Very Rare	9
Vigour/Vitality	Poor	Some	Good	Very good	Excellent	15
Function	Minor	Useful	Important	Significant	Major	9
Age (years)	10+	20+	40+	80+	100+	21
					Subtotal:	69

Amenity Evaluation

Points	3	9	15	21	27	Score
Stature (m)	3 to 8	9 to 14	15 to 20	21 to 26	27+	27
Visibility (km)	0.5	1	2	4	8	9
Proximity	Forest	Parkland	Group 10+	Group3+	Solitary	21
Role	Minor	Moderate	Important	Significant	Major	15
Climate	Minor	Moderate	Important	Significant	Major	9
	•	•		•	Subtotal:	81

Notability Evaluation

Points	3	9	15	21	27	Score
Feature	Local	District	Regional	National	International	3
Form	Local	District	Regional	National	International	0
Age 100+	Local	District	Regional	National	International	0
Association	Local	District	Regional	National	International	0
Commemoration	Local	District	Regional	National	International	0
Remnant	Local	District	Regional	National	International	0
Relict	Local	District	Regional	National	International	0
Source	Local	District	Regional	National	International	0
Rarity	Local	District	Regional	National	International	0
Endangered	Local	District	Regional	National	International	0
					Subtotal:	3

Total Points 153

Notability Comments: Note: Only trees with particular values are awarded points under the


notability evaluation criteria.

General Comments • Height (in metres): 33.3

• Canopy Spread (in metres): 21

• GBH (Girth at Breast Height in metres): 4.9

Picture Reference: 87b



Tree Evaluation Score Sheet

Existing Tree Number: 108

Name of Tree: Quercus robor (English Oak)

Property Address: 198 Taihoa South Road, RD 3, Matamata

Legal Description: Lot 1 DP 14047

Assessment: 1156 Parcel: 13740

SUPERSEDED

matamata

Condition Evaluation

Points	3	9	15	21	27	Score
Form	Poor	Moderate	Good	Very good	Specimen	15
Occurrence	Predominant	Common	Infrequent	Rare	Very Rare	9
Vigour/Vitality	Poor	Some	Good	Very good	Excellent	15
Function	Minor	Useful	Important	Significant	Major	15
Age (years)	10+	20+	40+	80+	100+	15
			•		Subtotal:	69

Amenity Evaluation

Points	3	9	15	21	27	Score
Stature (m)	3 to 8	9 to 14	15 to 20	21 to 26	27+	27
Visibility (km)	0.5	1	2	4	8	3
Proximity	Forest	Parkland	Group 10+	Group3+	Solitary	15
Role	Minor	Moderate	Important	Significant	Major	15
Climate	Minor	Moderate	Important	Significant	Major	9
			<u> </u>		Subtotal:	69

Notability Evaluation

Points	3	9	15	21	27	Score
Feature	Local	District	Regional	National	International	0
Form	Local	District	Regional	National	International	15
Age 100+	Local	District	Regional	National	International	0
Association	Local	District	Regional	National	International	0
Commemoration	Local	District	Regional	National	International	0
Remnant	Local	District	Regional	National	International	3
Relict	Local	District	Regional	National	International	0
Source	Local	District	Regional	National	International	0
Rarity	Local	District	Regional	National	International	0
Endangered	Local	District	Regional	National	International	0
					Subtotal:	141

Total Points

Notability Comments: Note: Only trees with particular values are awarded points under the

notability evaluation criteria.

The trees form an avenue where the original road was located.

General Comments NA Height (in metres):

Canopy Spread (in metres): 20 GBH (Girth at Breast Height in metres): 3.19



ISO 9001

Picture Reference: 108



Tree Evaluation Score Sheet

Existing Tree Number: 108

Name of Tree: Quercus robor (English Oak)

Property Address: 198 Taihoa South Road, RD 3, Matamata

Legal Description: Lot 1 DP 14047

Assessment: 1156 Parcel: 13740

Condition Evaluation

Points	3	9	15	21	27	Score
Form	Poor	Moderate	Good	Very good	Specimen	15
Occurrence	Predominant	Common	Infrequent	Rare	Very Rare	9
Vigour/Vitality	Poor	Some	Good	Very good	Excellent	15
Function	Minor	Useful	Important	Significant	Major	15
Age (years)	10+	20+	40+	80+	100+	15
			-		Subtotal:	69

Amenity Evaluation

Points	3	9	15	21	27	Score
Stature (m)	3 to 8	9 to 14	15 to 20	21 to 26	27+	27
Visibility (km)	0.5	1	2	4	8	3
Proximity	Forest	Parkland	Group 10+	Group3+	Solitary	15
Role	Minor	Moderate	Important	Significant	Major	15
Climate	Minor	Moderate	Important	Significant	Major	9
		•		•	Subtotal:	69

Notability Evaluation

Points	3	9	15	21	27	Score
Feature	Local	District	Regional	National	International	0
Form	Local	District	Regional	National	International	0
Age 100+	Local	District	Regional	National	International	0
Association	Local	District	Regional	National	International	0
Commemoration	Local	District	Regional	National	International	0
Remnant	Local	District	Regional	National	International	3
Relict	Local	District	Regional	National	International	0
Source	Local	District	Regional	National	International	0
Rarity	Local	District	Regional	National	International	0
Endangered	Local	District	Regional	National	International	0
					Subtotal:	3

Total Points 141

Notability Comments: Note: Only trees with particular values are awarded points under the

notability evaluation criteria.

The trees form an avenue where the original road was located.

General Comments • Height (in metres): NA

Canopy Spread (in metres): 20GBH (Girth at Breast Height in metres): 3.19





Picture Reference: 108



Tree Evaluation Score Sheet

Existing Tree Number: 108A

Name of Tree: Quercus robur (English Oak)

Property Address: 366 Taihoa South Road, Matamata

Lot 1 DP 370679 Legal Description:

Assessment: 38491 Parcel: 38459

matamata

Condition Evaluation

Points	3	9	15	21	27	Score
Form	Poor	Moderate	Good	Very good	Specimen	15
Occurrence	Predominant	Common	Infrequent	Rare	Very Rare	9
Vigour/Vitality	Poor	Some	Good	Very good	Excellent	15
Function	Minor	Useful	Important	Significant	Major	15
Age (years)	10+	20+	40+	80+	100+	15
					Subtotal:	69

Amenity Evaluation

Points	3	9	15	21	27	Score
Stature (m)	3 to 8	9 to 14	15 to 20	21 to 26	27+	27
Visibility (km)	0.5	1	2	4	8	3
Proximity	Forest	Parkland	Group 10+	Group3+	Solitary	15
Role	Minor	Moderate	Important	Significant	Major	15
Climate	Minor	Moderate	Important	Significant	Major	9
	•	•	•	•	Subtotal:	69

Notability Evaluation

Points	3	9	15	21	27	Score
Feature	Local	District	Regional	National	International	0
Form	Local	District	Regional	National	International	15
Age 100+	Local	District	Regional	National	International	0
Association	Local	District	Regional	National	International	0
Commemoration	Local	District	Regional	National	International	0
Remnant	Local	District	Regional	National	International	3
Relict	Local	District	Regional	National	International	0
Source	Local	District	Regional	National	International	0
Rarity	Local	District	Regional	National	International	0
Endangered	Local	District	Regional	National	International	0
					Subtotal:	141

Total Points

UPERSEDED

Notability Comments: Note: Only trees with particular values are awarded points under the

notability evaluation criteria.

The trees form an avenue where the original road was located.

General Comments Height (in metres): 25

> Canopy Spread (in metres): 20 GBH (Girth at Breast Height in metres): 2.93



ISO 9001

Page 255

Picture Reference: 108a



Tree Evaluation Score Sheet

Existing Tree Number: 108A

Name of Tree: Quercus robur (English Oak)

Property Address: 366 Taihoa South Road, Matamata

Legal Description: Lot 1 DP 370679

Assessment: 38491 Parcel: 38459

Condition Evaluation

Points	3	9	15	21	27	Score
Form	Poor	Moderate	Good	Very good	Specimen	15
Occurrence	Predominant	Common	Infrequent	Rare	Very Rare	9
Vigour/Vitality	Poor	Some	Good	Very good	Excellent	15
Function	Minor	Useful	Important	Significant	Major	15
Age (years)	10+	20+	40+	80+	100+	15
					Subtotal:	69

Amenity Evaluation

Points	3	9	15	21	27	Score
Stature (m)	3 to 8	9 to 14	15 to 20	21 to 26	27+	27
Visibility (km)	0.5	1	2	4	8	3
Proximity	Forest	Parkland	Group 10+	Group3+	Solitary	15
Role	Minor	Moderate	Important	Significant	Major	15
Climate	Minor	Moderate	Important	Significant	Major	9
	•	•	•	•	Subtotal:	69

Notability Evaluation

Points	3	9	15	21	27	Score
Feature	Local	District	Regional	National	International	0
Form	Local	District	Regional	National	International	0
Age 100+	Local	District	Regional	National	International	0
Association	Local	District	Regional	National	International	0
Commemoration	Local	District	Regional	National	International	0
Remnant	Local	District	Regional	National	International	3
Relict	Local	District	Regional	National	International	0
Source	Local	District	Regional	National	International	0
Rarity	Local	District	Regional	National	International	0
Endangered	Local	District	Regional	National	International	0
					Subtotal:	3

Total Points 141

Notability Comments: Note: Only trees with particular values are awarded points under the

notability evaluation criteria.

The trees form an avenue where the original road was located.

General Comments • Height (in metres): 25

Canopy Spread (in metres): 20GBH (Girth at Breast Height in metres): 2.93



Picture Reference: 108a



Tree Evaluation Score Sheet

matamata

Existing Tree Number: 264

Name of Tree: Cedrus deodara (Cedar)

Property Address: 78 Seddon Street, Waharoa

Legal Description: Lot 7 DP 850

Assessment: 490 Parcel: 30648

Condition Evaluation

Points	3	9	15	21	27	Score
Form	Poor	Moderate	Good	Very good	Specimen	9
Occurrence	Predominant	Common	Infrequent	Rare	Very Rare	9
Vigour/Vitality	Poor	Some	Good	Very good	Excellent	15
Function	Minor	Useful	Important	Significant	Major	9
Age (years)	10+	20+	40+	80+	100+	15
					Subtotal:	57

Amenity Evaluation

Points	3	9	15	21	27	Score
Stature (m)	3 to 8	9 to 14	15 to 20	21 to 26	27+	21
Visibility (km)	0.5	1	2	4	8	9
Proximity	Forest	Parkland	Group 10+	Group3+	Solitary	21
Role	Minor	Moderate	Important	Significant	Major	21
Climate	Minor	Moderate	Important	Significant	Major	9
	•	•	•	•	Subtotal:	81

Notability Evaluation

Points	3	9	15	21	27	Score
Feature	Local	District	Regional	National	International	3
Form	Local	District	Regional	National	International	0
Age 100+	Local	District	Regional	National	International	0
Association	Local	District	Regional	National	International	0
Commemoration	Local	District	Regional	National	International	0
Remnant	Local	District	Regional	National	International	0
Relict	Local	District	Regional	National	International	0
Source	Local	District	Regional	National	International	0
Rarity	Local	District	Regional	National	International	0
Endangered	Local	District	Regional	National	International	0
					Subtotal:	3

Total Points 141

Notability Comments: Note: Only trees with particular values are awarded points under the

notability evaluation criteria.

General Comments 23 Height (in metres):

Canopy Spread (in metres): 26 3.9

GBH (Girth at Breast Height in metres):

ISO 9001

