# Matamata

# **Tree Evaluation Score Sheet**

7

Existing Tree Number:

901
matamata
<b>piako</b> district council

Name of Tree:	Fagus sylvatica purperea (Copper Beech)
Property Address:	331 Walton Road, RD 1, Walton 3475
Legal Description:	Lot 2 DP 427665
Assessment:	42313
Parcel:	47887

#### **Condition Evaluation**

Points	3	9	15	21	27	Score
Form	Poor	Moderate	Good	Very good	Specimen	15
Occurrence	Predominant	Common	Infrequent	Rare	Very Rare	15
Vigour/Vitality	Poor	Some	Good	Very good	Excellent	15
Function	Minor	Useful	Important	Significant	Major	9
Age (years)	10+	20+	40+	80+	100+	21
					Subtotal:	75

#### **Amenity Evaluation**

Points	3	9	15	21	27	Score
Stature (m)	3 to 8	9 to 14	15 to 20	21 to 26	27+	27
Visibility (km)	0.5	1	2	4	8	9
Proximity	Forest	Parkland	Group 10+	Group3+	Solitary	21
Role	Minor	Moderate	Important	Significant	Major	21
Climate	Minor	Moderate	Important	Significant	Major	9
					Subtotal:	87

#### **Notability Evaluation**

Points	3	9	15	21	27	Score
Feature	Local	District	Regional	National	International	0
Form	Local	District	Regional	National	International	0
Age 100+	Local	District	Regional	National	International	0
Association	Local	District	Regional	National	International	0
Commemoration	Local	District	Regional	National	International	0
Remnant	Local	District	Regional	National	International	0
Relict	Local	District	Regional	National	International	0
Source	Local	District	Regional	National	International	0
Rarity	Local	District	Regional	National	International	0
Endangered	Local	District	Regional	National	International	0
					Subtotal:	0

**Total Points** 

**162** 

**Notability Comments:** 

Note: Only trees with particular values are awarded points under the notability evaluation criteria.

**General Comments** 

.

- Height (in metres): 15.48
- Canopy Spread (in metres): 28
- GBH (Girth at Breast Height in metres): 5.83 •



# Picture Reference: 7b





# **Tree Evaluation Score Sheet**

Existing Tree Number: 7/1

Name of Tree: Property Address:	Agathis australis (Kauri) 303B Walton Road, RD 1, Walton 3475
Legal Description:	Lot 2 P 315233
Assessment:	6754
Parcel:	34518

#### **Condition Evaluation**

Points	3	9	15	21	27	Score
Form	Poor	Moderate	Good	Very good	Specimen	15
Occurrence	Predominant	Common	Infrequent	Rare	Very Rare	15
Vigour/Vitality	Poor	Some	Good	Very good	Excellent	15
Function	Minor	Useful	Important	Significant	Major	9
Age (years)	10+	20+	40+	80+	100+	21
					Subtotal:	75

#### **Amenity Evaluation**

Points	3	9	15	21	27	Score
Stature (m)	3 to 8	9 to 14	15 to 20	21 to 26	27+	15
Visibility (km)	0.5	1	2	4	8	9
Proximity	Forest	Parkland	Group 10+	Group3+	Solitary	21
Role	Minor	Moderate	Important	Significant	Major	21
Climate	Minor	Moderate	Important	Significant	Major	3
	·	•	•	·	Subtotal:	<mark>69</mark>

#### **Notability Evaluation**

Points	3	9	15	21	27	Score
Feature	Local	District	Regional	National	International	3
Form	Local	District	Regional	National	International	0
Age 100+	Local	District	Regional	National	International	0
Association	Local	District	Regional	National	International	0
Commemoration	Local	District	Regional	National	International	0
Remnant	Local	District	Regional	National	International	0
Relict	Local	District	Regional	National	International	0
Source	Local	District	Regional	National	International	0
Rarity	Local	District	Regional	National	International	0
Endangered	Local	District	Regional	National	International	0
					Subtotal:	3

**Total Points** 

17.6

147

**Notability Comments:** 

Note: Only trees with particular values are awarded points under the notability evaluation criteria.

**General Comments** 

- Height (in metres):
- Canopy Spread (in metres): 11 •
- GBH (Girth at Breast Height in metres): 3.06





# Picture Reference: 7a



# **Tree Evaluation Score Sheet**

8

**Existing Tree Number:** 



Name of Tree: Acer pseudoplatnus (Sycamore) Property Address: 274A-274B Walton Road, RD 1, Walton 3475 Part Lot 1 DP 7329 Legal Description: Assessment: 6896 Parcel: 28191

#### **Condition Evaluation**

Points	3	9	15	21	27	Score
Form	Poor	Moderate	Good	Very good	Specimen	9
Occurrence	Predominant	Common	Infrequent	Rare	Very Rare	15
Vigour/Vitality	Poor	Some	Good	Very good	Excellent	15
Function	Minor	Useful	Important	Significant	Major	9
Age (years)	10+	20+	40+	80+	100+	21
					Subtotal:	69

#### **Amenity Evaluation**

Points	3	9	15	21	27	Score
Stature (m)	3 to 8	9 to 14	15 to 20	21 to 26	27+	21
Visibility (km)	0.5	1	2	4	8	9
Proximity	Forest	Parkland	Group 10+	Group3+	Solitary	15
Role	Minor	Moderate	Important	Significant	Major	15
Climate	Minor	Moderate	Important	Significant	Major	9
					Subtotal:	<b>69</b>

#### **Notability Evaluation**

Points	3	9	15	21	27	Score
Feature	Local	District	Regional	National	International	0
Form	Local	District	Regional	National	International	0
Age 100+	Local	District	Regional	National	International	0
Association	Local	District	Regional	National	International	0
Commemoration	Local	District	Regional	National	International	0
Remnant	Local	District	Regional	National	International	0
Relict	Local	District	Regional	National	International	0
Source	Local	District	Regional	National	International	0
Rarity	Local	District	Regional	National	International	0
Endangered	Local	District	Regional	National	International	0
					Subtotal:	0

**Total Points** 

22.7

138

**Notability Comments:** 

Note: Only trees with particular values are awarded points under the notability evaluation criteria.

**General Comments** 

- Height (in metres):
- Canopy Spread (in metres): 21
- GBH (Girth at Breast Height in metres): 5.05



# Picture Reference: 8





# **Tree Evaluation Score Sheet**

**Existing Tree Number:** 



Name of Tree: Podocarpus totara (Totara) Property Address: 411-413 Wardville Road, RD 1, Waharoa Part Lot 9 DP 2838 Legal Description: Assessment: 7155 Parcel: 19739

9

#### **Condition Evaluation**

Points	3	9	15	21	27	Score
Form	Poor	Moderate	Good	Very good	Specimen	15
Occurrence	Predominant	Common	Infrequent	Rare	Very Rare	9
Vigour/Vitality	Poor	Some	Good	Very good	Excellent	15
Function	Minor	Useful	Important	Significant	Major	9
Age (years)	10+	20+	40+	80+	100+	15
					Subtotal:	63

#### **Amenity Evaluation**

Points	3	9	15	21	27	Score
Stature (m)	3 to 8	9 to 14	15 to 20	21 to 26	27+	15
Visibility (km)	0.5	1	2	4	8	3
Proximity	Forest	Parkland	Group 10+	Group3+	Solitary	15
Role	Minor	Moderate	Important	Significant	Major	9
Climate	Minor	Moderate	Important	Significant	Major	9
					Subtotal:	51

#### **Notability Evaluation**

Points	3	9	15	21	27	Score
Feature	Local	District	Regional	National	International	0
Form	Local	District	Regional	National	International	0
Age 100+	Local	District	Regional	National	International	0
Association	Local	District	Regional	National	International	0
Commemoration	Local	District	Regional	National	International	0
Remnant	Local	District	Regional	National	International	0
Relict	Local	District	Regional	National	International	0
Source	Local	District	Regional	National	International	0
Rarity	Local	District	Regional	National	International	0
Endangered	Local	District	Regional	National	International	0
					Subtotal:	0

**Total Points** 

17.5

114

**Notability Comments:** 

Note: Only trees with particular values are awarded points under the notability evaluation criteria.

**General Comments** 

- Height (in metres):
- Canopy Spread (in metres): 14
- GBH (Girth at Breast Height in metres): 3.93



# Picture Reference: 9b



# **Tree Evaluation Score Sheet**

**Existing Tree Number:** 



Name of Tree: Podocarpus totara (Totara) Property Address: 411-413 Wardville Road, RD 1, Waharoa Part Lot 9 DP 2838 Legal Description: Assessment: 7155 Parcel: 19739

9

#### **Condition Evaluation**

Points	3	9	15	21	27	Score
Form	Poor	Moderate	Good	Very good	Specimen	15
Occurrence	Predominant	Common	Infrequent	Rare	Very Rare	9
Vigour/Vitality	Poor	Some	Good	Very good	Excellent	15
Function	Minor	Useful	Important	Significant	Major	9
Age (years)	10+	20+	40+	80+	100+	15
					Subtotal:	63

#### **Amenity Evaluation**

Points	3	9	15	21	27	Score
Stature (m)	3 to 8	9 to 14	15 to 20	21 to 26	27+	15
Visibility (km)	0.5	1	2	4	8	3
Proximity	Forest	Parkland	Group 10+	Group3+	Solitary	15
Role	Minor	Moderate	Important	Significant	Major	9
Climate	Minor	Moderate	Important	Significant	Major	9
					Subtotal:	51

Subtotal:

#### **Notability Evaluation**

Points	3	9	15	21	27	Score
Feature	Local	District	Regional	National	International	0
Form	Local	District	Regional	National	International	0
Age 100+	Local	District	Regional	National	International	0
Association	Local	District	Regional	National	International	0
Commemoration	Local	District	Regional	National	International	0
Remnant	Local	District	Regional	National	International	0
Relict	Local	District	Regional	National	International	0
Source	Local	District	Regional	National	International	0
Rarity	Local	District	Regional	National	International	0
Endangered	Local	District	Regional	National	International	0
					Subtotal:	0

**Total Points** 

13.2

114

**Notability Comments:** 


Note: Only trees with particular values are awarded points under the notability evaluation criteria.

**General Comments** 

- Height (in metres):
- Canopy Spread (in metres): 12
- GBH (Girth at Breast Height in metres): 2.96



# Picture Reference: 9c



# **Tree Evaluation Score Sheet**

**Existing Tree Number:** 



Name of Tree: Podocarpus totara (Totara) Property Address: 411-413 Wardville Road, RD 1, Waharoa Part Lot 9 DP 2838 Legal Description: Assessment: 7155 Parcel: 19739

9

#### **Condition Evaluation**

Points	3	9	15	21	27	Score
Form	Poor	Moderate	Good	Very good	Specimen	15
Occurrence	Predominant	Common	Infrequent	Rare	Very Rare	9
Vigour/Vitality	Poor	Some	Good	Very good	Excellent	15
Function	Minor	Useful	Important	Significant	Major	9
Age (years)	10+	20+	40+	80+	100+	15
		-			Subtotal:	63

#### **Amenity Evaluation**

Points	3	9	15	21	27	Score
Stature (m)	3 to 8	9 to 14	15 to 20	21 to 26	27+	15
Visibility (km)	0.5	1	2	4	8	3
Proximity	Forest	Parkland	Group 10+	Group3+	Solitary	15
Role	Minor	Moderate	Important	Significant	Major	9
Climate	Minor	Moderate	Important	Significant	Major	9
					Subtotal:	51

Subtotal:

#### **Notability Evaluation**

Points	3	9	15	21	27	Score
Feature	Local	District	Regional	National	International	0
Form	Local	District	Regional	National	International	0
Age 100+	Local	District	Regional	National	International	0
Association	Local	District	Regional	National	International	0
Commemoration	Local	District	Regional	National	International	0
Remnant	Local	District	Regional	National	International	0
Relict	Local	District	Regional	National	International	0
Source	Local	District	Regional	National	International	0
Rarity	Local	District	Regional	National	International	0
Endangered	Local	District	Regional	National	International	0
					Subtotal:	0

**Total Points** 

17.3

114

**Notability Comments:** 

Note: Only trees with particular values are awarded points under the notability evaluation criteria.

**General Comments** 

- Height (in metres):
- Canopy Spread (in metres): 14
- GBH (Girth at Breast Height in metres): 3.15



# Picture Reference: 9d



# **Tree Evaluation Score Sheet**

9

Existing Tree Number:

Nome of Trees	Acor pool deplotance (Charmone)
Name of Tree:	Acer pseudoplatnus (Sycamore)
Property Address:	411-413 Wardville Road, RD 1, Waharoa
Legal Description:	Part Lot 9 DP 2838
Assessment:	7155
Parcel:	19739

#### **Condition Evaluation**

Points	3	9	15	21	27	Score
Form	Poor	Moderate	Good	Very good	Specimen	9
Occurrence	Predominant	Common	Infrequent	Rare	Very Rare	15
Vigour/Vitality	Poor	Some	Good	Very good	Excellent	15
Function	Minor	Useful	Important	Significant	Major	15
Age (years)	10+	20+	40+	80+	100+	15
					Subtotal:	69

#### **Amenity Evaluation**

Points	3	9	15	21	27	Score
Stature (m)	3 to 8	9 to 14	15 to 20	21 to 26	27+	15
Visibility (km)	0.5	1	2	4	8	3
Proximity	Forest	Parkland	Group 10+	Group3+	Solitary	15
Role	Minor	Moderate	Important	Significant	Major	9
Climate	Minor	Moderate	Important	Significant	Major	9
					Subtotal:	51

#### **Notability Evaluation**

Points	3	9	15	21	27	Score
Feature	Local	District	Regional	National	International	0
Form	Local	District	Regional	National	International	0
Age 100+	Local	District	Regional	National	International	0
Association	Local	District	Regional	National	International	0
Commemoration	Local	District	Regional	National	International	0
Remnant	Local	District	Regional	National	International	0
Relict	Local	District	Regional	National	International	0
Source	Local	District	Regional	National	International	0
Rarity	Local	District	Regional	National	International	0
Endangered	Local	District	Regional	National	International	0
					Subtotal:	0

**Total Points** 

15.5

120

matamata

district council

piako

**Notability Comments:** 


Note: Only trees with particular values are awarded points under the notability evaluation criteria.

**General Comments** 

- Height (in metres):
- Canopy Spread (in metres): 16 •
- GBH (Girth at Breast Height in metres): 2.73



# Picture Reference: 9a



# **Tree Evaluation Score Sheet**

Existing Tree Number:



Name of Tree:Agathis australis (Kauri)Property Address:411-413 Wardville Road, RD 1, WaharoaLegal Description:Part Lot 9 DP 2838Assessment:7155Parcel:19739

9

#### **Condition Evaluation**

Points	3	9	15	21	27	Score
Form	Poor	Moderate	Good	Very good	Specimen	15
Occurrence	Predominant	Common	Infrequent	Rare	Very Rare	15
Vigour/Vitality	Poor	Some	Good	Very good	Excellent	21
Function	Minor	Useful	Important	Significant	Major	9
Age (years)	10+	20+	40+	80+	100+	15
					Subtotal:	75

#### **Amenity Evaluation**

Points	3	9	15	21	27	Score
Stature (m)	3 to 8	9 to 14	15 to 20	21 to 26	27+	9
Visibility (km)	0.5	1	2	4	8	3
Proximity	Forest	Parkland	Group 10+	Group3+	Solitary	21
Role	Minor	Moderate	Important	Significant	Major	9
Climate	Minor	Moderate	Important	Significant	Major	9
	·				Subtotal:	51

Cubici

#### **Notability Evaluation**

Points	3	9	15	21	27	Score
Feature	Local	District	Regional	National	International	0
Form	Local	District	Regional	National	International	0
Age 100+	Local	District	Regional	National	International	0
Association	Local	District	Regional	National	International	0
Commemoration	Local	District	Regional	National	International	0
Remnant	Local	District	Regional	National	International	0
Relict	Local	District	Regional	National	International	0
Source	Local	District	Regional	National	International	0
Rarity	Local	District	Regional	National	International	0
Endangered	Local	District	Regional	National	International	0
					Subtotal:	0

**Total Points** 

13.3

8

126

Notability Comments:


**Note**: Only trees with particular values are awarded points under the notability evaluation criteria.

**General Comments** 

- Height (in metres):
- Canopy Spread (in metres):
- GBH (Girth at Breast Height in metres): 2.17



# Picture Reference: 9e



# **Tree Evaluation Score Sheet**

9

Existing Tree Number:

Name of Tree:	Ginkgo bilboba (Memorial Ginkgo)
Property Address:	411-413 Wardville Road, RD 1, Waharoa
Legal Description:	Part Lot 9 DP 2838
Assessment:	7155
Parcel:	19739

#### **Condition Evaluation**

Points	3	9	15	21	27	Score
Form	Poor	Moderate	Good	Very good	Specimen	15
Occurrence	Predominant	Common	Infrequent	Rare	Very Rare	15
Vigour/Vitality	Poor	Some	Good	Very good	Excellent	15
Function	Minor	Useful	Important	Significant	Major	9
Age (years)	10+	20+	40+	80+	100+	15
					Subtotal:	69

#### **Amenity Evaluation**

Points	3	9	15	21	27	Score
Stature (m)	3 to 8	9 to 14	15 to 20	21 to 26	27+	21
Visibility (km)	0.5	1	2	4	8	3
Proximity	Forest	Parkland	Group 10+	Group3+	Solitary	21
Role	Minor	Moderate	Important	Significant	Major	15
Climate	Minor	Moderate	Important	Significant	Major	9
	-	•	•	·	Subtotal:	<mark>69</mark>

matamata

district council

piako

#### **Notability Evaluation**

Points	3	9	15	21	27	Score
Feature	Local	District	Regional	National	International	0
Form	Local	District	Regional	National	International	0
Age 100+	Local	District	Regional	National	International	0
Association	Local	District	Regional	National	International	0
Commemoration	Local	District	Regional	National	International	3
Remnant	Local	District	Regional	National	International	0
Relict	Local	District	Regional	National	International	0
Source	Local	District	Regional	National	International	0
Rarity	Local	District	Regional	National	International	0
Endangered	Local	District	Regional	National	International	0
					Subtotal:	3

**Total Points** 

12

141

**Notability Comments:** 

Note: Only trees with particular values are awarded points under the notability evaluation criteria. Planted as a memorial to one of Wardville's early residents.

**General Comments** 

•

- Height (in metres):
  - Canopy Spread (in metres): 20.1
- GBH (Girth at Breast Height in metres): 3.13 @ 1m •



# Picture Reference: 9f





# **Tree Evaluation Score Sheet**

Existing Tree Number:	13
-----------------------	----

Name of Tree:	Acer pseudoplatnus (Sycamore)
Property Address:	Dunlop Road, Waharoa
Legal Description:	Part Lot 14 DP 850
Assessment:	933
Parcel:	13517

#### **Condition Evaluation**

Points	3	9	15	21	27	Score
Form	Poor	Moderate	Good	Very good	Specimen	9
Occurrence	Predominant	Common	Infrequent	Rare	Very Rare	15
Vigour/Vitality	Poor	Some	Good	Very good	Excellent	9
Function	Minor	Useful	Important	Significant	Major	9
Age (years)	10+	20+	40+	80+	100+	15
					Subtotal:	57

#### **Amenity Evaluation**

Points	3	9	15	21	27	Score
Stature (m)	3 to 8	9 to 14	15 to 20	21 to 26	27+	15
Visibility (km)	0.5	1	2	4	8	3
Proximity	Forest	Parkland	Group 10+	Group3+	Solitary	27
Role	Minor	Moderate	Important	Significant	Major	21
Climate	Minor	Moderate	Important	Significant	Major	3
		•	-	•	Subtotal:	69

#### **Notability Evaluation**

Points	3	9	15	21	27	Score
Feature	Local	District	Regional	National	International	0
Form	Local	District	Regional	National	International	0
Age 100+	Local	District	Regional	National	International	0
Association	Local	District	Regional	National	International	0
Commemoration	Local	District	Regional	National	International	0
Remnant	Local	District	Regional	National	International	0
Relict	Local	District	Regional	National	International	0
Source	Local	District	Regional	National	International	0
Rarity	Local	District	Regional	National	International	0
Endangered	Local	District	Regional	National	International	0
					Subtotal:	0

**Total Points** 

13.7

126

**Notability Comments:** 

Note: Only trees with particular values are awarded points under the notability evaluation criteria.

**General Comments** 

•

- Height (in metres):
- Canopy Spread (in metres): 17
- GBH (Girth at Breast Height in metres): 2.7







# Picture Reference: 13



# **Tree Evaluation Score Sheet**

Existing Tree Number:	88
Nome of Trees	

Name of Tree: Property Address:	Tilia europa (Linden Lime) 16 Mills Street, Waharoa
Legal Description:	Sec 26: Twn: WAHAROA
Assessment:	11709
Parcel:	30568

## **Condition Evaluation**

Points	3	9	15	21	27	Score
Form	Poor	Moderate	Good	Very good	Specimen	9
Occurrence	Predominant	Common	Infrequent	Rare	Very Rare	15
Vigour/Vitality	Poor	Some	Good	Very good	Excellent	15
Function	Minor	Useful	Important	Significant	Major	9
Age (years)	10+	20+	40+	80+	100+	15
					Subtotal:	63

#### **Amenity Evaluation**

Points	3	9	15	21	27	Score
Stature (m)	3 to 8	9 to 14	15 to 20	21 to 26	27+	27
Visibility (km)	0.5	1	2	4	8	3
Proximity	Forest	Parkland	Group 10+	Group3+	Solitary	15
Role	Minor	Moderate	Important	Significant	Major	15
Climate	Minor	Moderate	Important	Significant	Major	9
			•		Subtotal:	<b>69</b>

#### **Notability Evaluation**

Points	3	9	15	21	27	Score
Feature	Local	District	Regional	National	International	0
Form	Local	District	Regional	National	International	0
Age 100+	Local	District	Regional	National	International	0
Association	Local	District	Regional	National	International	0
Commemoration	Local	District	Regional	National	International	0
Remnant	Local	District	Regional	National	International	0
Relict	Local	District	Regional	National	International	0
Source	Local	District	Regional	National	International	0
Rarity	Local	District	Regional	National	International	0
Endangered	Local	District	Regional	National	International	0
					Subtotal:	0

**Total Points** 

132

**Notability Comments:** 

Note: Only trees with particular values are awarded points under the notability evaluation criteria.

**General Comments** 

.

- Height (in metres): 19.07
- Canopy Spread (in metres): 14 .
- GBH (Girth at Breast Height in metres): 2.22 •





# Picture Reference: 88





# **Tree Evaluation Score Sheet**

Existing Tree N	umber: 95
-----------------	-----------

Name of Tree:	Quercus robur (Oak)
Property Address:	Tower Road, RD 1, Matamata
Legal Description:	Lot 1 DPS 19768
Assessment:	42198
Parcel:	31057

#### **Condition Evaluation**

Points	3	9	15	21	27	Score
Form	Poor	Moderate	Good	Very good	Specimen	9
Occurrence	Predominant	Common	Infrequent	Rare	Very Rare	9
Vigour/Vitality	Poor	Some	Good	Very good	Excellent	15
Function	Minor	Useful	Important	Significant	Major	9
Age (years)	10+	20+	40+	80+	100+	27
					Subtotal:	69

#### **Amenity Evaluation**

Points	3	9	15	21	27	Score
Stature (m)	3 to 8	9 to 14	15 to 20	21 to 26	27+	15
Visibility (km)	0.5	1	2	4	8	9
Proximity	Forest	Parkland	Group 10+	Group3+	Solitary	21
Role	Minor	Moderate	Important	Significant	Major	15
Climate	Minor	Moderate	Important	Significant	Major	9
	•		•		Subtotal:	<b>69</b>

#### **Notability Evaluation**

Points	3	9	15	21	27	Score
Feature	Local	District	Regional	National	International	0
Form	Local	District	Regional	National	International	0
Age 100+	Local	District	Regional	National	International	0
Association	Local	District	Regional	National	International	0
Commemoration	Local	District	Regional	National	International	0
Remnant	Local	District	Regional	National	International	0
Relict	Local	District	Regional	National	International	0
Source	Local	District	Regional	National	International	0
Rarity	Local	District	Regional	National	International	0
Endangered	Local	District	Regional	National	International	0
					Subtotal:	0

**Total Points** 

20.6

138

**Notability Comments:** 

Note: Only trees with particular values are awarded points under the notability evaluation criteria.

**General Comments** 


•

- Height (in metres):
- Canopy Spread (in metres): 19
- GBH (Girth at Breast Height in metres): 3.01





Picture Reference: 95c



# **Tree Evaluation Score Sheet**

Existing Tree Number:	95
-----------------------	----

Name of Tree:	Quercus robur (Oak)
Property Address:	Tower Road, RD 1, Matamata
Legal Description:	Lot 1 DPS 19768
Assessment:	42198
Parcel:	31057

#### **Condition Evaluation**

Points	3	9	15	21	27	Score
Form	Poor	Moderate	Good	Very good	Specimen	9
Occurrence	Predominant	Common	Infrequent	Rare	Very Rare	9
Vigour/Vitality	Poor	Some	Good	Very good	Excellent	15
Function	Minor	Useful	Important	Significant	Major	9
Age (years)	10+	20+	40+	80+	100+	27
					Subtotal:	69

#### **Amenity Evaluation**

Points	3	9	15	21	27	Score
Stature (m)	3 to 8	9 to 14	15 to 20	21 to 26	27+	15
Visibility (km)	0.5	1	2	4	8	9
Proximity	Forest	Parkland	Group 10+	Group3+	Solitary	21
Role	Minor	Moderate	Important	Significant	Major	15
Climate	Minor	Moderate	Important	Significant	Major	9
		·	•	•	Subtotal:	<b>69</b>

#### **Notability Evaluation**

Points	3	9	15	21	27	Score
Feature	Local	District	Regional	National	International	0
Form	Local	District	Regional	National	International	0
Age 100+	Local	District	Regional	National	International	0
Association	Local	District	Regional	National	International	0
Commemoration	Local	District	Regional	National	International	0
Remnant	Local	District	Regional	National	International	0
Relict	Local	District	Regional	National	International	0
Source	Local	District	Regional	National	International	0
Rarity	Local	District	Regional	National	International	0
Endangered	Local	District	Regional	National	International	0
					Subtotal:	0

**Total Points** 

22.5

138

**Notability Comments:** 

Note: Only trees with particular values are awarded points under the notability evaluation criteria.


**General Comments** 

- Height (in metres):
- Canopy Spread (in metres): 15 •
- GBH (Girth at Breast Height in metres): 2.74





# Picture Reference: 95d



# **Tree Evaluation Score Sheet**

Existing Tree N	umber: 95
-----------------	-----------

Name of Tree:	Quercus robur (Oak)
Property Address:	Tower Road, RD 1, Matamata
Legal Description:	Lot 1 DPS 19768
Assessment:	42198
Parcel:	31057

#### **Condition Evaluation**

Points	3	9	15	21	27	Score
Form	Poor	Moderate	Good	Very good	Specimen	9
Occurrence	Predominant	Common	Infrequent	Rare	Very Rare	9
Vigour/Vitality	Poor	Some	Good	Very good	Excellent	15
Function	Minor	Useful	Important	Significant	Major	9
Age (years)	10+	20+	40+	80+	100+	27
					Subtotal:	69

#### **Amenity Evaluation**

Points	3	9	15	21	27	Score
Stature (m)	3 to 8	9 to 14	15 to 20	21 to 26	27+	21
Visibility (km)	0.5	1	2	4	8	9
Proximity	Forest	Parkland	Group 10+	Group3+	Solitary	21
Role	Minor	Moderate	Important	Significant	Major	15
Climate	Minor	Moderate	Important	Significant	Major	9
				·	Subtotal:	75

#### **Notability Evaluation**

Points	3	9	15	21	27	Score
Feature	Local	District	Regional	National	International	0
Form	Local	District	Regional	National	International	0
Age 100+	Local	District	Regional	National	International	0
Association	Local	District	Regional	National	International	0
Commemoration	Local	District	Regional	National	International	0
Remnant	Local	District	Regional	National	International	0
Relict	Local	District	Regional	National	International	0
Source	Local	District	Regional	National	International	0
Rarity	Local	District	Regional	National	International	0
Endangered	Local	District	Regional	National	International	0
					Subtotal:	0

**Total Points** 

17.2

144

**Notability Comments:** 

Note: Only trees with particular values are awarded points under the notability evaluation criteria.

**General Comments** 


•

- Height (in metres):
  - Canopy Spread (in metres): 25
- GBH (Girth at Breast Height in metres): 3.8





# Picture Reference: 95b



# **Tree Evaluation Score Sheet**

Existing Tree Number:	95
-----------------------	----

Name of Tree:	Quercus robur (Oak)
Property Address:	Tower Road, RD 1, Matamata
Legal Description:	Lot 1 DPS 19768
Assessment:	42198
Parcel:	31057

#### **Condition Evaluation**

Points	3	9	15	21	27	Score
Form	Poor	Moderate	Good	Very good	Specimen	15
Occurrence	Predominant	Common	Infrequent	Rare	Very Rare	9
Vigour/Vitality	Poor	Some	Good	Very good	Excellent	15
Function	Minor	Useful	Important	Significant	Major	9
Age (years)	10+	20+	40+	80+	100+	27
					Subtotal:	75

#### **Amenity Evaluation**

Points	3	9	15	21	27	Score
Stature (m)	3 to 8	9 to 14	15 to 20	21 to 26	27+	27
Visibility (km)	0.5	1	2	4	8	9
Proximity	Forest	Parkland	Group 10+	Group3+	Solitary	21
Role	Minor	Moderate	Important	Significant	Major	21
Climate	Minor	Moderate	Important	Significant	Major	9
	•				Subtotal:	87

#### **Notability Evaluation**

Points	3	9	15	21	27	Score
Feature	Local	District	Regional	National	International	3
Form	Local	District	Regional	National	International	0
Age 100+	Local	District	Regional	National	International	0
Association	Local	District	Regional	National	International	0
Commemoration	Local	District	Regional	National	International	0
Remnant	Local	District	Regional	National	International	0
Relict	Local	District	Regional	National	International	0
Source	Local	District	Regional	National	International	0
Rarity	Local	District	Regional	National	International	0
Endangered	Local	District	Regional	National	International	0
					Subtotal:	3

**Total Points** 

27.44

165

**Notability Comments:** 

Note: Only trees with particular values are awarded points under the notability evaluation criteria.

**General Comments** 

•

- Height (in metres):
  - Canopy Spread (in metres): 35
- GBH (Girth at Breast Height in metres): 6.2





# Picture Reference: 95a





# **Tree Evaluation Score Sheet**



**Existing Tree Number:** 96

Name of Tree:	Quercus robur (Oak)
Property Address:	202A Tower Road, RD 1, Matamata
Legal Description:	Lot 6 DP 310470
Assessment:	34207
Parcel:	34197

#### **Condition Evaluation**

Points	3	9	15	21	27	Score
Form	Poor	Moderate	Good	Very good	Specimen	9
Occurrence	Predominant	Common	Infrequent	Rare	Very Rare	9
Vigour/Vitality	Poor	Some	Good	Very good	Excellent	15
Function	Minor	Useful	Important	Significant	Major	9
Age (years)	10+	20+	40+	80+	100+	21
					Subtotal:	63

#### **Amenity Evaluation**

Points	3	9	15	21	27	Score
Stature (m)	3 to 8	9 to 14	15 to 20	21 to 26	27+	15
Visibility (km)	0.5	1	2	4	8	3
Proximity	Forest	Parkland	Group 10+	Group3+	Solitary	15
Role	Minor	Moderate	Important	Significant	Major	9
Climate	Minor	Moderate	Important	Significant	Major	3
	•	<u> </u>		•	Subtotal:	45

Subtotal:

#### **Notability Evaluation**

Points	3	9	15	21	27	Score
Feature	Local	District	Regional	National	International	0
Form	Local	District	Regional	National	International	0
Age 100+	Local	District	Regional	National	International	0
Association	Local	District	Regional	National	International	0
Commemoration	Local	District	Regional	National	International	0
Remnant	Local	District	Regional	National	International	0
Relict	Local	District	Regional	National	International	0
Source	Local	District	Regional	National	International	0
Rarity	Local	District	Regional	National	International	0
Endangered	Local	District	Regional	National	International	0
					Subtotal:	0

**Total Points** 

108

**Notability Comments:** 

Note: Only trees with particular values are awarded points under the notability evaluation criteria.

**General Comments** 

- Height (in metres): 17.9
- Canopy Spread (in metres): 16 •
- GBH (Girth at Breast Height in metres): 3.48 •



# Picture Reference: 96a





# **Tree Evaluation Score Sheet**



**Existing Tree Number:** 96

Name of Tree:	Quercus robur (Oak)
Property Address:	202A Tower Road, RD 1, Matamata
Legal Description:	Lot 6 DP 310470
Assessment:	34207
Parcel:	34197

#### **Condition Evaluation**

Points	3	9	15	21	27	Score
Form	Poor	Moderate	Good	Very good	Specimen	15
Occurrence	Predominant	Common	Infrequent	Rare	Very Rare	9
Vigour/Vitality	Poor	Some	Good	Very good	Excellent	15
Function	Minor	Useful	Important	Significant	Major	9
Age (years)	10+	20+	40+	80+	100+	21
				-	Subtotal:	<b>69</b>

#### **Amenity Evaluation**

Points	3	9	15	21	27	Score
Stature (m)	3 to 8	9 to 14	15 to 20	21 to 26	27+	21
Visibility (km)	0.5	1	2	4	8	3
Proximity	Forest	Parkland	Group 10+	Group3+	Solitary	15
Role	Minor	Moderate	Important	Significant	Major	9
Climate	Minor	Moderate	Important	Significant	Major	3
	•	·			Subtotal:	51

## Subtotal:

#### **Notability Evaluation**

Points	3	9	15	21	27	Score
Feature	Local	District	Regional	National	International	0
Form	Local	District	Regional	National	International	0
Age 100+	Local	District	Regional	National	International	0
Association	Local	District	Regional	National	International	0
Commemoration	Local	District	Regional	National	International	0
Remnant	Local	District	Regional	National	International	0
Relict	Local	District	Regional	National	International	0
Source	Local	District	Regional	National	International	0
Rarity	Local	District	Regional	National	International	0
Endangered	Local	District	Regional	National	International	0
					Subtotal:	0

**Total Points** 

120

**Notability Comments:** 

Note: Only trees with particular values are awarded points under the notability evaluation criteria.

**General Comments** 

- Height (in metres): 19.67
- Canopy Spread (in metres): 27.2 •
- GBH (Girth at Breast Height in metres): 4.31 •



Picture Reference: 96c





# **Tree Evaluation Score Sheet**



**Existing Tree Number:** 96

Name of Tree:	Quercus robur (Oak)
Property Address:	202A Tower Road, RD 1, Matamata
Legal Description:	Lot 6 DP 310470
Assessment:	34207
Parcel:	34197

#### **Condition Evaluation**

Points	3	9	15	21	27	Score
Form	Poor	Moderate	Good	Very good	Specimen	15
Occurrence	Predominant	Common	Infrequent	Rare	Very Rare	9
Vigour/Vitality	Poor	Some	Good	Very good	Excellent	15
Function	Minor	Useful	Important	Significant	Major	9
Age (years)	10+	20+	40+	80+	100+	21
				-	Subtotal:	<b>69</b>

#### **Amenity Evaluation**

Points	3	9	15	21	27	Score
Stature (m)	3 to 8	9 to 14	15 to 20	21 to 26	27+	27
Visibility (km)	0.5	1	2	4	8	3
Proximity	Forest	Parkland	Group 10+	Group3+	Solitary	15
Role	Minor	Moderate	Important	Significant	Major	9
Climate	Minor	Moderate	Important	Significant	Major	3
	•	•		•	Subtotal:	57

Subtotal:

#### **Notability Evaluation**

Points	3	9	15	21	27	Score
Feature	Local	District	Regional	National	International	0
Form	Local	District	Regional	National	International	0
Age 100+	Local	District	Regional	National	International	0
Association	Local	District	Regional	National	International	0
Commemoration	Local	District	Regional	National	International	0
Remnant	Local	District	Regional	National	International	0
Relict	Local	District	Regional	National	International	0
Source	Local	District	Regional	National	International	0
Rarity	Local	District	Regional	National	International	0
Endangered	Local	District	Regional	National	International	0
					Subtotal:	0

**Total Points** 

23.6

126

**Notability Comments:** 

Note: Only trees with particular values are awarded points under the notability evaluation criteria.

**General Comments** 

- Height (in metres):
- Canopy Spread (in metres): 28 •
- GBH (Girth at Breast Height in metres): 4.97 •



Picture Reference: 96b



### **Tree Evaluation Score Sheet**

Existing Tree Number: 99



Name of Tree:Liriodendron tulipifra, Quercus palustris,Acer pseudoplatanus, Platanus hispanica (Liquidambar, Pin Oak, Sycamore, Plane. Not the<br/>Birch or Ash)Property Address:632 Buckland Road, RD 2, Matamata<br/>Legal Description:Lot 1 DPS 90709Assessment:736Parcel:33152

#### **Condition Evaluation**

Points	3	9	15	21	27	Score
Form	Poor	Moderate	Good	Very good	Specimen	15
Occurrence	Predominant	Common	Infrequent	Rare	Very Rare	9
Vigour/Vitality	Poor	Some	Good	Very good	Excellent	15
Function	Minor	Useful	Important	Significant	Major	9
Age (years)	10+	20+	40+	80+	100+	15
					Subtotal:	<mark>63</mark>

#### **Amenity Evaluation**

Points	3	9	15	21	27	Score
Stature (m)	3 to 8	9 to 14	15 to 20	21 to 26	27+	27
Visibility (km)	0.5	1	2	4	8	3
Proximity	Forest	Parkland	Group 10+	Group3+	Solitary	15
Role	Minor	Moderate	Important	Significant	Major	15
Climate	Minor	Moderate	Important	Significant	Major	9
	-	•	•	•	Subtotal:	<b>69</b>

Cub

#### **Notability Evaluation**

Points	3	9	15	21	27	Score
Feature	Local	District	Regional	National	International	0
Form	Local	District	Regional	National	International	0
Age 100+	Local	District	Regional	National	International	0
Association	Local	District	Regional	National	International	0
Commemoration	Local	District	Regional	National	International	0
Remnant	Local	District	Regional	National	International	0
Relict	Local	District	Regional	National	International	0
Source	Local	District	Regional	National	International	0
Rarity	Local	District	Regional	National	International	0
Endangered	Local	District	Regional	National	International	0
					Subtotal:	0

Total Points

132

**Notability Comments:** 

**Note**: Only trees with particular values are awarded points under the notability evaluation criteria.

General Comments

.

Height (in metres): 21 Canopy Spread (in metres): 13

Canopy Spread (in metres): 13
GBH (Girth at Breast Height in metres): 2.55





Picture Reference: 99





## **Tree Evaluation Score Sheet**



<b>Existing Tree Numbe</b>	r: 100
----------------------------	--------

Name of Tree: hispanica (Oak, Elm, Plane)	Quercus robur, Ulmus procera, Platanus
Property Address:	835 Buckland Road, RD 2, Matamata Part Lot 2 DP 30676 750 13334

### **Condition Evaluation**

Points	3	9	15	21	27	Score
Form	Poor	Moderate	Good	Very good	Specimen	15
Occurrence	Predominant	Common	Infrequent	Rare	Very Rare	9
Vigour/Vitality	Poor	Some	Good	Very good	Excellent	15
Function	Minor	Useful	Important	Significant	Major	15
Age (years)	10+	20+	40+	80+	100+	15
					Subtotal:	69

### **Amenity Evaluation**

Points	3	9	15	21	27	Score
Stature (m)	3 to 8	9 to 14	15 to 20	21 to 26	27+	27
Visibility (km)	0.5	1	2	4	8	3
Proximity	Forest	Parkland	Group 10+	Group3+	Solitary	15
Role	Minor	Moderate	Important	Significant	Major	15
Climate	Minor	Moderate	Important	Significant	Major	9
			-	·	Subtotal:	<b>69</b>

#### **Notability Evaluation**

Points	3	9	15	21	27	Score
Feature	Local	District	Regional	National	International	0
Form	Local	District	Regional	National	International	0
Age 100+	Local	District	Regional	National	International	0
Association	Local	District	Regional	National	International	0
Commemoration	Local	District	Regional	National	International	0
Remnant	Local	District	Regional	National	International	0
Relict	Local	District	Regional	National	International	0
Source	Local	District	Regional	National	International	0
Rarity	Local	District	Regional	National	International	0
Endangered	Local	District	Regional	National	International	0
					Subtotal:	0

**Total Points** 

138

**Notability Comments:** 

**Note**: Only trees with particular values are awarded points under the notability evaluation criteria.

General Comments	٠	Height (in me
	•	Canopy Sprea

Height (in metres):23.74Canopy Spread (in metres):21

• GBH (Girth at Breast Height in metres): 3.32



## Picture Reference: 100



## **Tree Evaluation Score Sheet**



Existing Tree Number: 101

Name of Tree:	Acer pseudoplatnus (Sycamore)
Property Address:	543A Puketutu Road, RD 2, Matamata
Legal Description:	Sec 185 SET MATAMATA
Assessment:	684
Parcel:	31418

### **Condition Evaluation**

Points	3	9	15	21	27	Score
Form	Poor	Moderate	Good	Very good	Specimen	15
Occurrence	Predominant	Common	Infrequent	Rare	Very Rare	15
Vigour/Vitality	Poor	Some	Good	Very good	Excellent	15
Function	Minor	Useful	Important	Significant	Major	9
Age (years)	10+	20+	40+	80+	100+	21
					Subtotal:	75

#### **Amenity Evaluation**

Points	3	9	15	21	27	Score
Stature (m)	3 to 8	9 to 14	15 to 20	21 to 26	27+	15
Visibility (km)	0.5	1	2	4	8	9
Proximity	Forest	Parkland	Group 10+	Group3+	Solitary	21
Role	Minor	Moderate	Important	Significant	Major	15
Climate	Minor	Moderate	Important	Significant	Major	9
					Subtotal:	<b>69</b>

## Subtotal:

#### **Notability Evaluation**

Points	3	9	15	21	27	Score
Feature	Local	District	Regional	National	International	0
Form	Local	District	Regional	National	International	0
Age 100+	Local	District	Regional	National	International	0
Association	Local	District	Regional	National	International	0
Commemoration	Local	District	Regional	National	International	0
Remnant	Local	District	Regional	National	International	0
Relict	Local	District	Regional	National	International	0
Source	Local	District	Regional	National	International	0
Rarity	Local	District	Regional	National	International	0
Endangered	Local	District	Regional	National	International	0
					Subtotal:	0

**Total Points** 

144

**Notability Comments:** 

Note: Only trees with particular values are awarded points under the notability evaluation criteria.

**General Comments** 

- Height (in metres): 14.1
- Canopy Spread (in metres): 16 •
- GBH (Girth at Breast Height in metres): 3.02 •



## Picture Reference: 101





## **Tree Evaluation Score Sheet**



Existing Tree Number:	104
-----------------------	-----

Name of Tree:	Quercus palustris (Pin Oak)
Property Address:	277 Taotaoroa Road, RD 2, Matamata
Legal Description:	Lot 4 DPS 90341
Assessment:	43147
Parcel:	33142

### **Condition Evaluation**

Points	3	9	15	21	27	Score
Form	Poor	Moderate	Good	Very good	Specimen	15
Occurrence	Predominant	Common	Infrequent	Rare	Very Rare	9
Vigour/Vitality	Poor	Some	Good	Very good	Excellent	15
Function	Minor	Useful	Important	Significant	Major	9
Age (years)	10+	20+	40+	80+	100+	15
				-	Subtotal:	<b>63</b>

#### **Amenity Evaluation**

Points	3	9	15	21	27	Score
Stature (m)	3 to 8	9 to 14	15 to 20	21 to 26	27+	27
Visibility (km)	0.5	1	2	4	8	9
Proximity	Forest	Parkland	Group 10+	Group3+	Solitary	15
Role	Minor	Moderate	Important	Significant	Major	21
Climate	Minor	Moderate	Important	Significant	Major	9
	•				Subtotal:	81

Subtotal:

#### **Notability Evaluation**

Points	3	9	15	21	27	Score
Feature	Local	District	Regional	National	International	0
Form	Local	District	Regional	National	International	0
Age 100+	Local	District	Regional	National	International	0
Association	Local	District	Regional	National	International	0
Commemoration	Local	District	Regional	National	International	0
Remnant	Local	District	Regional	National	International	0
Relict	Local	District	Regional	National	International	0
Source	Local	District	Regional	National	International	0
Rarity	Local	District	Regional	National	International	0
Endangered	Local	District	Regional	National	International	0
					Subtotal:	0

**Total Points** 

25.4

144

**Notability Comments:** 

Note: Only trees with particular values are awarded points under the notability evaluation criteria.

**General Comments** 

- Height (in metres):
- Canopy Spread (in metres): 18 •
- GBH (Girth at Breast Height in metres): 2.45



Picture Reference: 104





## **Tree Evaluation Score Sheet**

Existing Tree Number:	106
Name of Tree: Blackwood)	Acacia melananoxylum (Tasmanian
Property Address: Legal Description:	4873 State Highway 29, RD 2, Matamata Part Lot 1 DP 7128
Assessment:	666
Parcel:	31488

### **Condition Evaluation**

Points	3	9	15	21	27	Score
Form	Poor	Moderate	Good	Very good	Specimen	15
Occurrence	Predominant	Common	Infrequent	Rare	Very Rare	15
Vigour/Vitality	Poor	Some	Good	Very good	Excellent	15
Function	Minor	Useful	Important	Significant	Major	9
Age (years)	10+	20+	40+	80+	100+	21
					Subtotal:	75

### **Amenity Evaluation**

Points	3	9	15	21	27	Score
Stature (m)	3 to 8	9 to 14	15 to 20	21 to 26	27+	15
Visibility (km)	0.5	1	2	4	8	9
Proximity	Forest	Parkland	Group 10+	Group3+	Solitary	21
Role	Minor	Moderate	Important	Significant	Major	15
Climate	Minor	Moderate	Important	Significant	Major	9
	·	·			Subtotal:	<b>69</b>

#### **Notability Evaluation**

Points	3	9	15	21	27	Score
Feature	Local	District	Regional	National	International	0
Form	Local	District	Regional	National	International	0
Age 100+	Local	District	Regional	National	International	0
Association	Local	District	Regional	National	International	0
Commemoration	Local	District	Regional	National	International	0
Remnant	Local	District	Regional	National	International	0
Relict	Local	District	Regional	National	International	0
Source	Local	District	Regional	National	International	0
Rarity	Local	District	Regional	National	International	0
Endangered	Local	District	Regional	National	International	0
					Subtotal:	0

Total Points

144

matamata

district council

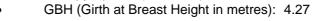
piako

**Notability Comments:** 

Note: Only trees with particular values are awarded points under the notability evaluation criteria.

General Comments	•	
	•	

- Height (in metres): 20.12 18
- Canopy Spread (in metres): •





## Picture Reference: 106





## **Tree Evaluation Score Sheet**

60	
matamata	
<b>piako</b> district council	

Existing Tree Number:	170
-----------------------	-----

Name of Tree:	Juglans regia (Eglish Walnut)
Property Address:	132 Burwood Road, Matamata
Legal Description:	Lot 2 DP 13321
Assessment:	2263
Parcel:	14847

### **Condition Evaluation**

Points	3	9	15	21	27	Score
Form	Poor	Moderate	Good	Very good	Specimen	9
Occurrence	Predominant	Common	Infrequent	Rare	Very Rare	15
Vigour/Vitality	Poor	Some	Good	Very good	Excellent	15
Function	Minor	Useful	Important	Significant	Major	3
Age (years)	10+	20+	40+	80+	100+	15
					Subtotal:	57

#### **Amenity Evaluation**

Points	3	9	15	21	27	Score
Stature (m)	3 to 8	9 to 14	15 to 20	21 to 26	27+	15
Visibility (km)	0.5	1	2	4	8	3
Proximity	Forest	Parkland	Group 10+	Group3+	Solitary	21
Role	Minor	Moderate	Important	Significant	Major	9
Climate	Minor	Moderate	Important	Significant	Major	3
	÷		•		Subtotal:	51

# Notability Evaluation

Points	3	9	15	21	27	Score
Feature	Local	District	Regional	National	International	0
Form	Local	District	Regional	National	International	0
Age 100+	Local	District	Regional	National	International	0
Association	Local	District	Regional	National	International	0
Commemoration	Local	District	Regional	National	International	0
Remnant	Local	District	Regional	National	International	0
Relict	Local	District	Regional	National	International	0
Source	Local	District	Regional	National	International	0
Rarity	Local	District	Regional	National	International	0
Endangered	Local	District	Regional	National	International	0
					Subtotal:	0

**Total Points** 

108

**Notability Comments:** 

**Note**: Only trees with particular values are awarded points under the notability evaluation criteria.

**General Comments** 

.

- Height (in metres): 14.6
- Canopy Spread (in metres): 18
- GBH (Girth at Breast Height in metres): 3.5



## Picture Reference: 170





## **Tree Evaluation Score Sheet**

Existing Tree Number:	171
-----------------------	-----

Name of Tree:	Quercus robur (English Oak)
Property Address:	104 Burwood Road, Matamata
Legal Description:	Lot 13 DPS 17200
Assessment:	2271
Parcel:	14855

### **Condition Evaluation**

Points	3	9	15	21	27	Score
Form	Poor	Moderate	Good	Very good	Specimen	9
Occurrence	Predominant	Common	Infrequent	Rare	Very Rare	9
Vigour/Vitality	Poor	Some	Good	Very good	Excellent	15
Function	Minor	Useful	Important	Significant	Major	9
Age (years)	10+	20+	40+	80+	100+	15
					Subtotal:	57

#### **Amenity Evaluation**

Points	3	9	15	21	27	Score
Stature (m)	3 to 8	9 to 14	15 to 20	21 to 26	27+	15
Visibility (km)	0.5	1	2	4	8	3
Proximity	Forest	Parkland	Group 10+	Group3+	Solitary	21
Role	Minor	Moderate	Important	Significant	Major	15
Climate	Minor	Moderate	Important	Significant	Major	3
					Subtotal:	57

#### **Notability Evaluation**

Points	3	9	15	21	27	Score
Feature	Local	District	Regional	National	International	0
Form	Local	District	Regional	National	International	0
Age 100+	Local	District	Regional	National	International	0
Association	Local	District	Regional	National	International	0
Commemoration	Local	District	Regional	National	International	0
Remnant	Local	District	Regional	National	International	0
Relict	Local	District	Regional	National	International	0
Source	Local	District	Regional	National	International	0
Rarity	Local	District	Regional	National	International	0
Endangered	Local	District	Regional	National	International	0
					Subtotal:	0

**Total Points** 

13

114

**Notability Comments:** 

Note: Only trees with particular values are awarded points under the notability evaluation criteria.


**General Comments** 

- Height (in metres):
- Canopy Spread (in metres): 16 •
- GBH (Girth at Breast Height in metres): 2.78





Picture Reference: 171e



## **Tree Evaluation Score Sheet**

Existing Tree Number:	171
-----------------------	-----

Name of Tree:	Quercus robur (English Oak)
Property Address:	106 Burwood Road, Matamata
Legal Description:	Lot 1 DP 486913
Assessment:	43164
Parcel:	49451

### **Condition Evaluation**

Points	3	9	15	21	27	Score
Form	Poor	Moderate	Good	Very good	Specimen	15
Occurrence	Predominant	Common	Infrequent	Rare	Very Rare	9
Vigour/Vitality	Poor	Some	Good	Very good	Excellent	15
Function	Minor	Useful	Important	Significant	Major	9
Age (years)	10+	20+	40+	80+	100+	15
					Subtotal:	63

#### **Amenity Evaluation**

Points	3	9	15	21	27	Score
Stature (m)	3 to 8	9 to 14	15 to 20	21 to 26	27+	15
Visibility (km)	0.5	1	2	4	8	3
Proximity	Forest	Parkland	Group 10+	Group3+	Solitary	21
Role	Minor	Moderate	Important	Significant	Major	15
Climate	Minor	Moderate	Important	Significant	Major	3
					Subtotal:	57

#### **Notability Evaluation**

Points	3	9	15	21	27	Score
Feature	Local	District	Regional	National	International	0
Form	Local	District	Regional	National	International	0
Age 100+	Local	District	Regional	National	International	0
Association	Local	District	Regional	National	International	0
Commemoration	Local	District	Regional	National	International	0
Remnant	Local	District	Regional	National	International	0
Relict	Local	District	Regional	National	International	0
Source	Local	District	Regional	National	International	0
Rarity	Local	District	Regional	National	International	0
Endangered	Local	District	Regional	National	International	0
					Subtotal:	0

**Total Points** 

10

120

**Notability Comments:** 

Note: Only trees with particular values are awarded points under the notability evaluation criteria.

**General Comments** 

- Height (in metres):
- Canopy Spread (in metres): 18 •
- GBH (Girth at Breast Height in metres): 2.2





## Picture Reference: 171b





## **Tree Evaluation Score Sheet**

Existing Tree Number:	171
-----------------------	-----

Name of Tree:	Quercus robur (English Oak)
Property Address:	106 Burwood Road, Matamata
Legal Description:	Lot 1 DP 486913
Assessment:	43164
Parcel:	49451

### **Condition Evaluation**

Points	3	9	15	21	27	Score
Form	Poor	Moderate	Good	Very good	Specimen	9
Occurrence	Predominant	Common	Infrequent	Rare	Very Rare	9
Vigour/Vitality	Poor	Some	Good	Very good	Excellent	15
Function	Minor	Useful	Important	Significant	Major	9
Age (years)	10+	20+	40+	80+	100+	15
					Subtotal:	57

#### **Amenity Evaluation**

Points	3	9	15	21	27	Score
Stature (m)	3 to 8	9 to 14	15 to 20	21 to 26	27+	21
Visibility (km)	0.5	1	2	4	8	3
Proximity	Forest	Parkland	Group 10+	Group3+	Solitary	21
Role	Minor	Moderate	Important	Significant	Major	15
Climate	Minor	Moderate	Important	Significant	Major	3
		•	•		Subtotal:	63

#### **Notability Evaluation**

Points	3	9	15	21	27	Score
Feature	Local	District	Regional	National	International	0
Form	Local	District	Regional	National	International	0
Age 100+	Local	District	Regional	National	International	0
Association	Local	District	Regional	National	International	0
Commemoration	Local	District	Regional	National	International	0
Remnant	Local	District	Regional	National	International	0
Relict	Local	District	Regional	National	International	0
Source	Local	District	Regional	National	International	0
Rarity	Local	District	Regional	National	International	0
Endangered	Local	District	Regional	National	International	0
					Subtotal:	0

**Total Points** 

120

**Notability Comments:** 

Note: Only trees with particular values are awarded points under the notability evaluation criteria.

**General Comments** 

- Height (in metres): 14.3
- Canopy Spread (in metres): 20 •
- GBH (Girth at Breast Height in metres): 2.8



Picture Reference: 171c



## **Tree Evaluation Score Sheet**

Existing Tree Number:	171
-----------------------	-----

Name of Tree:	Quercus robur (English Oak)
Property Address:	106 Burwood Road, Matamata
Legal Description:	Lot 1 DP 486913
Assessment:	43164
Parcel:	49451

### **Condition Evaluation**

Points	3	9	15	21	27	Score
Form	Poor	Moderate	Good	Very good	Specimen	15
Occurrence	Predominant	Common	Infrequent	Rare	Very Rare	9
Vigour/Vitality	Poor	Some	Good	Very good	Excellent	15
Function	Minor	Useful	Important	Significant	Major	9
Age (years)	10+	20+	40+	80+	100+	15
					Subtotal:	63

#### **Amenity Evaluation**

Points	3	9	15	21	27	Score
Stature (m)	3 to 8	9 to 14	15 to 20	21 to 26	27+	15
Visibility (km)	0.5	1	2	4	8	3
Proximity	Forest	Parkland	Group 10+	Group3+	Solitary	21
Role	Minor	Moderate	Important	Significant	Major	15
Climate	Minor	Moderate	Important	Significant	Major	3
					Subtotal:	57

#### **Notability Evaluation**

Points	3	9	15	21	27	Score
Feature	Local	District	Regional	National	International	0
Form	Local	District	Regional	National	International	0
Age 100+	Local	District	Regional	National	International	0
Association	Local	District	Regional	National	International	0
Commemoration	Local	District	Regional	National	International	0
Remnant	Local	District	Regional	National	International	0
Relict	Local	District	Regional	National	International	0
Source	Local	District	Regional	National	International	0
Rarity	Local	District	Regional	National	International	0
Endangered	Local	District	Regional	National	International	0
					Subtotal:	0

**Total Points** 

120

**Notability Comments:** 

Note: Only trees with particular values are awarded points under the notability evaluation criteria.

**General Comments** 

- 18.07 Height (in metres):
- Canopy Spread (in metres): 24 •
- GBH (Girth at Breast Height in metres): 3.21





Picture Reference: 171f



## **Tree Evaluation Score Sheet**

Existing Tree Number:	171
-----------------------	-----

Name of Tree:	Quercus robur (English Oak)
Property Address:	106 Burwood Road, Matamata
Legal Description:	Lot 1 DP 486913
Assessment:	43164
Parcel:	49451

### **Condition Evaluation**

Points	3	9	15	21	27	Score
Form	Poor	Moderate	Good	Very good	Specimen	15
Occurrence	Predominant	Common	Infrequent	Rare	Very Rare	9
Vigour/Vitality	Poor	Some	Good	Very good	Excellent	15
Function	Minor	Useful	Important	Significant	Major	9
Age (years)	10+	20+	40+	80+	100+	15
					Subtotal:	63

#### **Amenity Evaluation**

Points	3	9	15	21	27	Score
Stature (m)	3 to 8	9 to 14	15 to 20	21 to 26	27+	21
Visibility (km)	0.5	1	2	4	8	3
Proximity	Forest	Parkland	Group 10+	Group3+	Solitary	21
Role	Minor	Moderate	Important	Significant	Major	15
Climate	Minor	Moderate	Important	Significant	Major	3
		•	•		Subtotal:	63

#### **Notability Evaluation**

Points	3	9	15	21	27	Score
Feature	Local	District	Regional	National	International	0
Form	Local	District	Regional	National	International	0
Age 100+	Local	District	Regional	National	International	0
Association	Local	District	Regional	National	International	0
Commemoration	Local	District	Regional	National	International	0
Remnant	Local	District	Regional	National	International	0
Relict	Local	District	Regional	National	International	0
Source	Local	District	Regional	National	International	0
Rarity	Local	District	Regional	National	International	0
Endangered	Local	District	Regional	National	International	0
					Subtotal:	0

**Total Points** 

12

126

matamata

district council

piako

**Notability Comments:** 

Note: Only trees with particular values are awarded points under the notability evaluation criteria.

**General Comments** 

- Height (in metres):
- Canopy Spread (in metres): 21
- GBH (Girth at Breast Height in metres): 2.48



## Picture Reference: 171a





## **Tree Evaluation Score Sheet**

Existing Tree Number:	171
-----------------------	-----

Name of Tree:	Quercus robur (English Oak)
Property Address:	106 Burwood Road, Matamata
Legal Description:	Lot 1 DP 486913
Assessment:	43164
Parcel:	49451

#### **Condition Evaluation**

Points	3	9	15	21	27	Score
Form	Poor	Moderate	Good	Very good	Specimen	15
Occurrence	Predominant	Common	Infrequent	Rare	Very Rare	9
Vigour/Vitality	Poor	Some	Good	Very good	Excellent	15
Function	Minor	Useful	Important	Significant	Major	9
Age (years)	10+	20+	40+	80+	100+	15
					Subtotal:	63

#### **Amenity Evaluation**

Points	3	9	15	21	27	Score
Stature (m)	3 to 8	9 to 14	15 to 20	21 to 26	27+	21
Visibility (km)	0.5	1	2	4	8	3
Proximity	Forest	Parkland	Group 10+	Group3+	Solitary	21
Role	Minor	Moderate	Important	Significant	Major	15
Climate	Minor	Moderate	Important	Significant	Major	3
		•	•		Subtotal:	63

matamata

district council

piako

#### **Notability Evaluation**

Points	3	9	15	21	27	Score
Feature	Local	District	Regional	National	International	0
Form	Local	District	Regional	National	International	0
Age 100+	Local	District	Regional	National	International	0
Association	Local	District	Regional	National	International	0
Commemoration	Local	District	Regional	National	International	0
Remnant	Local	District	Regional	National	International	0
Relict	Local	District	Regional	National	International	0
Source	Local	District	Regional	National	International	0
Rarity	Local	District	Regional	National	International	0
Endangered	Local	District	Regional	National	International	0
					Subtotal:	0

**Total Points** 

21

20

126

**Notability Comments:** 

Note: Only trees with particular values are awarded points under the notability evaluation criteria.

**General Comments** 

- Height (in metres):
- Canopy Spread (in metres): •
- GBH (Girth at Breast Height in metres): 3.37



Picture Reference: 171d



## **Tree Evaluation Score Sheet**

Existing Tree Number:	171
-----------------------	-----

Name of Tree:	Quercus robur (English Oak)
Property Address:	106 Burwood Road, Matamata
Legal Description:	Lot 1 DP 486913
Assessment:	43164
Parcel:	49451

### **Condition Evaluation**

Points	3	9	15	21	27	Score
Form	Poor	Moderate	Good	Very good	Specimen	15
Occurrence	Predominant	Common	Infrequent	Rare	Very Rare	9
Vigour/Vitality	Poor	Some	Good	Very good	Excellent	15
Function	Minor	Useful	Important	Significant	Major	9
Age (years)	10+	20+	40+	80+	100+	15
					Subtotal:	63

#### **Amenity Evaluation**

Points	3	9	15	21	27	Score
Stature (m)	3 to 8	9 to 14	15 to 20	21 to 26	27+	27
Visibility (km)	0.5	1	2	4	8	3
Proximity	Forest	Parkland	Group 10+	Group3+	Solitary	21
Role	Minor	Moderate	Important	Significant	Major	21
Climate	Minor	Moderate	Important	Significant	Major	3
		•	-	•	Subtotal:	75

#### **Notability Evaluation**

Points	3	9	15	21	27	Score
Feature	Local	District	Regional	National	International	0
Form	Local	District	Regional	National	International	0
Age 100+	Local	District	Regional	National	International	0
Association	Local	District	Regional	National	International	0
Commemoration	Local	District	Regional	National	International	0
Remnant	Local	District	Regional	National	International	0
Relict	Local	District	Regional	National	International	0
Source	Local	District	Regional	National	International	0
Rarity	Local	District	Regional	National	International	0
Endangered	Local	District	Regional	National	International	0
					Subtotal:	0

**Total Points** 

19

138

**Notability Comments:** 

Note: Only trees with particular values are awarded points under the notability evaluation criteria.

**General Comments** 

•

- Height (in metres):
- Canopy Spread (in metres): 27
- GBH (Girth at Breast Height in metres): 3.87





# Picture Reference: 171g





## **Tree Evaluation Score Sheet**

Existing Tree Number:	173
-----------------------	-----



Name of Tree: Property Address:	Fagus sylvatica purperea (Copper Beech) 52 Burwood Road, Matamata
Legal Description:	Lot 1 DPS 83787
Assessment:	2375
Parcel:	14959

#### **Condition Evaluation**

Points	3	9	15	21	27	Score
Form	Poor	Moderate	Good	Very good	Specimen	21
Occurrence	Predominant	Common	Infrequent	Rare	Very Rare	9
Vigour/Vitality	Poor	Some	Good	Very good	Excellent	15
Function	Minor	Useful	Important	Significant	Major	9
Age (years)	10+	20+	40+	80+	100+	21
					Subtotal:	75

#### **Amenity Evaluation**

Points	3	9	15	21	27	Score
Stature (m)	3 to 8	9 to 14	15 to 20	21 to 26	27+	15
Visibility (km)	0.5	1	2	4	8	3
Proximity	Forest	Parkland	Group 10+	Group3+	Solitary	15
Role	Minor	Moderate	Important	Significant	Major	9
Climate	Minor	Moderate	Important	Significant	Major	3
			•		Subtotal:	45

CANTO

#### **Notability Evaluation**

Points	3	9	15	21	27	Score
Feature	Local	District	Regional	National	International	0
Form	Local	District	Regional	National	International	0
Age 100+	Local	District	Regional	National	International	0
Association	Local	District	Regional	National	International	0
Commemoration	Local	District	Regional	National	International	0
Remnant	Local	District	Regional	National	International	0
Relict	Local	District	Regional	National	International	0
Source	Local	District	Regional	National	International	0
Rarity	Local	District	Regional	National	International	0
Endangered	Local	District	Regional	National	International	0
					Subtotal:	0

Total Points

17

s **120** 

Notability Comments:

**Note**: Only trees with particular values are awarded points under the notability evaluation criteria.

**General Comments** 

- Height (in metres):
- Canopy Spread (in metres): 16
- GBH (Girth at Breast Height in metres): 3.07



## Picture Reference: 173



## **Tree Evaluation Score Sheet**

90
matamata
<b>piako</b> district council

Existing Tree Number: 177

Name of Tree:	Phoenix canariensis (Palms)
Property Address:	121 Firth Street, Matamata
Legal Description:	Part Section 79 Blk: II SD: TAPAPA
Assessment:	3369
Parcel:	30725

### **Condition Evaluation**

Points	3	9	15	21	27	Score
Form	Poor	Moderate	Good	Very good	Specimen	15
Occurrence	Predominant	Common	Infrequent	Rare	Very Rare	9
Vigour/Vitality	Poor	Some	Good	Very good	Excellent	15
Function	Minor	Useful	Important	Significant	Major	9
Age (years)	10+	20+	40+	80+	100+	15
				-	Subtotal:	<b>63</b>

#### **Amenity Evaluation**

Points	3	9	15	21	27	Score
Stature (m)	3 to 8	9 to 14	15 to 20	21 to 26	27+	9
Visibility (km)	0.5	1	2	4	8	3
Proximity	Forest	Parkland	Group 10+	Group3+	Solitary	15
Role	Minor	Moderate	Important	Significant	Major	9
Climate	Minor	Moderate	Important	Significant	Major	3
	•	•		•	Subtotal:	39

#### **Notability Evaluation**

Points	3	9	15	21	27	Score
Feature	Local	District	Regional	National	International	0
Form	Local	District	Regional	National	International	0
Age 100+	Local	District	Regional	National	International	0
Association	Local	District	Regional	National	International	0
Commemoration	Local	District	Regional	National	International	0
Remnant	Local	District	Regional	National	International	0
Relict	Local	District	Regional	National	International	0
Source	Local	District	Regional	National	International	0
Rarity	Local	District	Regional	National	International	0
Endangered	Local	District	Regional	National	International	0
					Subtotal:	0

**Total Points** 

13.6

8

102

**Notability Comments:** 

Note: Only trees with particular values are awarded points under the notability evaluation criteria.


**General Comments** 

.

- Height (in metres):
- Canopy Spread (in metres):
- GBH (Girth at Breast Height in metres): 2.38 •



## Picture Reference: 177a



## **Tree Evaluation Score Sheet**

90
matamata
<b>piako</b> district council

Existing Tree Number: 177

Name of Tree:	Phoenix canariensis (Palms)
Property Address:	121 Firth Street, Matamata
Legal Description:	Part Section 79 Blk: II SD: TAPAPA
Assessment:	3369
Parcel:	30725

### **Condition Evaluation**

Points	3	9	15	21	27	Score
Form	Poor	Moderate	Good	Very good	Specimen	15
Occurrence	Predominant	Common	Infrequent	Rare	Very Rare	9
Vigour/Vitality	Poor	Some	Good	Very good	Excellent	15
Function	Minor	Useful	Important	Significant	Major	9
Age (years)	10+	20+	40+	80+	100+	15
				-	Subtotal:	<b>63</b>

#### **Amenity Evaluation**

Points	3	9	15	21	27	Score
Stature (m)	3 to 8	9 to 14	15 to 20	21 to 26	27+	9
Visibility (km)	0.5	1	2	4	8	3
Proximity	Forest	Parkland	Group 10+	Group3+	Solitary	15
Role	Minor	Moderate	Important	Significant	Major	9
Climate	Minor	Moderate	Important	Significant	Major	3
	•	·			Subtotal:	39

Subtotal:

#### **Notability Evaluation**

Points	3	9	15	21	27	Score
Feature	Local	District	Regional	National	International	0
Form	Local	District	Regional	National	International	0
Age 100+	Local	District	Regional	National	International	0
Association	Local	District	Regional	National	International	0
Commemoration	Local	District	Regional	National	International	0
Remnant	Local	District	Regional	National	International	0
Relict	Local	District	Regional	National	International	0
Source	Local	District	Regional	National	International	0
Rarity	Local	District	Regional	National	International	0
Endangered	Local	District	Regional	National	International	0
					Subtotal:	0

**Total Points** 

13.2

8

102

**Notability Comments:** 

Note: Only trees with particular values are awarded points under the notability evaluation criteria.

**General Comments** 

.

- Height (in metres):
  - Canopy Spread (in metres):
- GBH (Girth at Breast Height in metres): 2.4 •



## Picture Reference: 177b



## **Tree Evaluation Score Sheet**

90
matamata
<b>piako</b> district council

Existing Tree Number: 177

Name of Tree:	Phoenix canariensis (Palms)
Property Address:	121 Firth Street, Matamata
Legal Description:	Part Section 79 Blk: II SD: TAPAPA
Assessment:	3369
Parcel:	30725

### **Condition Evaluation**

Points	3	9	15	21	27	Score
Form	Poor	Moderate	Good	Very good	Specimen	15
Occurrence	Predominant	Common	Infrequent	Rare	Very Rare	9
Vigour/Vitality	Poor	Some	Good	Very good	Excellent	15
Function	Minor	Useful	Important	Significant	Major	9
Age (years)	10+	20+	40+	80+	100+	15
				-	Subtotal:	<b>63</b>

#### **Amenity Evaluation**

Points	3	9	15	21	27	Score
Stature (m)	3 to 8	9 to 14	15 to 20	21 to 26	27+	9
Visibility (km)	0.5	1	2	4	8	3
Proximity	Forest	Parkland	Group 10+	Group3+	Solitary	15
Role	Minor	Moderate	Important	Significant	Major	9
Climate	Minor	Moderate	Important	Significant	Major	3
	•	•		•	Subtotal:	39

#### **Notability Evaluation**

Points	3	9	15	21	27	Score
Feature	Local	District	Regional	National	International	0
Form	Local	District	Regional	National	International	0
Age 100+	Local	District	Regional	National	International	0
Association	Local	District	Regional	National	International	0
Commemoration	Local	District	Regional	National	International	0
Remnant	Local	District	Regional	National	International	0
Relict	Local	District	Regional	National	International	0
Source	Local	District	Regional	National	International	0
Rarity	Local	District	Regional	National	International	0
Endangered	Local	District	Regional	National	International	0
					Subtotal:	0

**Total Points** 

13.8

8

102

**Notability Comments:** 

Note: Only trees with particular values are awarded points under the notability evaluation criteria.

**General Comments** 

.

- Height (in metres):
- Canopy Spread (in metres): •
- GBH (Girth at Breast Height in metres): 2.37 •



## Picture Reference: 177c



## **Tree Evaluation Score Sheet**

90
matamata
<b>piako</b> district council

Existing Tree Number: 177

Name of Tree:	Phoenix canariensis (Palms)
Property Address:	121 Firth Street, Matamata
Legal Description:	Part Section 79 Blk: II SD: TAPAPA
Assessment:	3369
Parcel:	30725

### **Condition Evaluation**

Points	3	9	15	21	27	Score
Form	Poor	Moderate	Good	Very good	Specimen	15
Occurrence	Predominant	Common	Infrequent	Rare	Very Rare	9
Vigour/Vitality	Poor	Some	Good	Very good	Excellent	15
Function	Minor	Useful	Important	Significant	Major	9
Age (years)	10+	20+	40+	80+	100+	15
				-	Subtotal:	<b>63</b>

#### **Amenity Evaluation**

Points	3	9	15	21	27	Score
Stature (m)	3 to 8	9 to 14	15 to 20	21 to 26	27+	9
Visibility (km)	0.5	1	2	4	8	3
Proximity	Forest	Parkland	Group 10+	Group3+	Solitary	15
Role	Minor	Moderate	Important	Significant	Major	9
Climate	Minor	Moderate	Important	Significant	Major	3
		÷			Subtotal:	39

Subtotal:

#### **Notability Evaluation**

Points	3	9	15	21	27	Score
Feature	Local	District	Regional	National	International	0
Form	Local	District	Regional	National	International	0
Age 100+	Local	District	Regional	National	International	0
Association	Local	District	Regional	National	International	0
Commemoration	Local	District	Regional	National	International	0
Remnant	Local	District	Regional	National	International	0
Relict	Local	District	Regional	National	International	0
Source	Local	District	Regional	National	International	0
Rarity	Local	District	Regional	National	International	0
Endangered	Local	District	Regional	National	International	0
					Subtotal:	0

**Total Points** 

13.6

8

102

**Notability Comments:** 

Note: Only trees with particular values are awarded points under the notability evaluation criteria.


**General Comments** 

.

- Height (in metres):
- Canopy Spread (in metres):
- GBH (Girth at Breast Height in metres): 2.3 •



Picture Reference: 177d



# **Tree Evaluation Score Sheet**

90
matamata
<b>piako</b> district council

Existing Tree Number: 177

Name of Tree:	Phoenix canariensis (Palms)
Property Address:	121 Firth Street, Matamata
Legal Description:	Part Section 79 Blk: II SD: TAPAPA
Assessment:	3369
Parcel:	30725

## **Condition Evaluation**

Points	3	9	15	21	27	Score
Form	Poor	Moderate	Good	Very good	Specimen	15
Occurrence	Predominant	Common	Infrequent	Rare	Very Rare	9
Vigour/Vitality	Poor	Some	Good	Very good	Excellent	15
Function	Minor	Useful	Important	Significant	Major	9
Age (years)	10+	20+	40+	80+	100+	15
		-			Subtotal:	63

#### **Amenity Evaluation**

Points	3	9	15	21	27	Score
Stature (m)	3 to 8	9 to 14	15 to 20	21 to 26	27+	9
Visibility (km)	0.5	1	2	4	8	3
Proximity	Forest	Parkland	Group 10+	Group3+	Solitary	15
Role	Minor	Moderate	Important	Significant	Major	9
Climate	Minor	Moderate	Important	Significant	Major	3
	•	÷		•	Subtotal:	39

#### **Notability Evaluation**

Points	3	9	15	21	27	Score
Feature	Local	District	Regional	National	International	0
Form	Local	District	Regional	National	International	0
Age 100+	Local	District	Regional	National	International	0
Association	Local	District	Regional	National	International	0
Commemoration	Local	District	Regional	National	International	0
Remnant	Local	District	Regional	National	International	0
Relict	Local	District	Regional	National	International	0
Source	Local	District	Regional	National	International	0
Rarity	Local	District	Regional	National	International	0
Endangered	Local	District	Regional	National	International	0
					Subtotal:	0

**Total Points** 

13.5

102

**Notability Comments:** 


Note: Only trees with particular values are awarded points under the notability evaluation criteria.

**General Comments** 

- Height (in metres):
- Canopy Spread (in metres): 8 •
- GBH (Girth at Breast Height in metres): 2.39 •



Picture Reference: 177e



# **Tree Evaluation Score Sheet**

90
matamata
<b>piako</b> district council

Existing Tree Number: 177

Name of Tree:	Phoenix canariensis (Palms)
Property Address:	121 Firth Street, Matamata
Legal Description:	Part Section 79 Blk: II SD: TAPAPA
Assessment:	3369
Parcel:	30725

## **Condition Evaluation**

Points	3	9	15	21	27	Score
Form	Poor	Moderate	Good	Very good	Specimen	15
Occurrence	Predominant	Common	Infrequent	Rare	Very Rare	9
Vigour/Vitality	Poor	Some	Good	Very good	Excellent	15
Function	Minor	Useful	Important	Significant	Major	9
Age (years)	10+	20+	40+	80+	100+	15
				-	Subtotal:	<b>63</b>

#### **Amenity Evaluation**

Points	3	9	15	21	27	Score
Stature (m)	3 to 8	9 to 14	15 to 20	21 to 26	27+	9
Visibility (km)	0.5	1	2	4	8	3
Proximity	Forest	Parkland	Group 10+	Group3+	Solitary	15
Role	Minor	Moderate	Important	Significant	Major	9
Climate	Minor	Moderate	Important	Significant	Major	3
	•	·			Subtotal:	39

Subtotal:

### **Notability Evaluation**

Points	3	9	15	21	27	Score
Feature	Local	District	Regional	National	International	0
Form	Local	District	Regional	National	International	0
Age 100+	Local	District	Regional	National	International	0
Association	Local	District	Regional	National	International	0
Commemoration	Local	District	Regional	National	International	0
Remnant	Local	District	Regional	National	International	0
Relict	Local	District	Regional	National	International	0
Source	Local	District	Regional	National	International	0
Rarity	Local	District	Regional	National	International	0
Endangered	Local	District	Regional	National	International	0
					Subtotal:	0

**Total Points** 

13.6

102

**Notability Comments:** 

Note: Only trees with particular values are awarded points under the notability evaluation criteria.

**General Comments** 

- Height (in metres):
- Canopy Spread (in metres): 8 •
- GBH (Girth at Breast Height in metres): 2.36 •



Picture Reference: 177f



# **Tree Evaluation Score Sheet**

80
matamata
<b>piako</b> district council

Existing Tree Number: 177

Name of Tree:	Liriodendron tulipifira (Tulip)
Property Address:	121 Firth Street, Matamata
Legal Description:	Part Section 79 Blk: II SD: TAPAPA
Assessment:	3369
Parcel:	30725

## **Condition Evaluation**

Points	3	9	15	21	27	Score
Form	Poor	Moderate	Good	Very good	Specimen	15
Occurrence	Predominant	Common	Infrequent	Rare	Very Rare	9
Vigour/Vitality	Poor	Some	Good	Very good	Excellent	15
Function	Minor	Useful	Important	Significant	Major	9
Age (years)	10+	20+	40+	80+	100+	21
					Subtotal:	69

#### **Amenity Evaluation**

Points	3	9	15	21	27	Score
Stature (m)	3 to 8	9 to 14	15 to 20	21 to 26	27+	27
Visibility (km)	0.5	1	2	4	8	3
Proximity	Forest	Parkland	Group 10+	Group3+	Solitary	15
Role	Minor	Moderate	Important	Significant	Major	9
Climate	Minor	Moderate	Important	Significant	Major	9
		·			Subtotal:	<b>63</b>

Custott

#### **Notability Evaluation**

Points	3	9	15	21	27	Score
Feature	Local	District	Regional	National	International	0
Form	Local	District	Regional	National	International	0
Age 100+	Local	District	Regional	National	International	0
Association	Local	District	Regional	National	International	0
Commemoration	Local	District	Regional	National	International	0
Remnant	Local	District	Regional	National	International	0
Relict	Local	District	Regional	National	International	0
Source	Local	District	Regional	National	International	0
Rarity	Local	District	Regional	National	International	0
Endangered	Local	District	Regional	National	International	0
					Subtotal:	0

**Total Points** 

28.7

132

Notability Comments:

**Note**: Only trees with particular values are awarded points under the notability evaluation criteria.

**General Comments** 

- Height (in metres):
- Canopy Spread (in metres): 15
   CPUL (Citth at Preset Unight in metres): 12
- GBH (Girth at Breast Height in metres): 4.23



Picture Reference: 177g



# **Tree Evaluation Score Sheet**

Existing Tree Number:	178
Name of Tree:	Liriodendron tulipifira (Tulip Tree)
Property Address:	54 Smith Street, Matamata
Legal Description:	Lot 2 DP 27301
Assessment:	2149
Parcel:	14733

## **Condition Evaluation**

Points	3	9	15	21	27	Score
Form	Poor	Moderate	Good	Very good	Specimen	15
Occurrence	Predominant	Common	Infrequent	Rare	Very Rare	15
Vigour/Vitality	Poor	Some	Good	Very good	Excellent	15
Function	Minor	Useful	Important	Significant	Major	9
Age (years)	10+	20+	40+	80+	100+	21
					Subtotal:	75

#### **Amenity Evaluation**

Points	3	9	15	21	27	Score
Stature (m)	3 to 8	9 to 14	15 to 20	21 to 26	27+	27
Visibility (km)	0.5	1	2	4	8	9
Proximity	Forest	Parkland	Group 10+	Group3+	Solitary	21
Role	Minor	Moderate	Important	Significant	Major	15
Climate	Minor	Moderate	Important	Significant	Major	9
				•	Subtotal:	81

matamata

district council

piako

#### **Notability Evaluation**

Points	3	9	15	21	27	Score
Feature	Local	District	Regional	National	International	0
Form	Local	District	Regional	National	International	0
Age 100+	Local	District	Regional	National	International	0
Association	Local	District	Regional	National	International	0
Commemoration	Local	District	Regional	National	International	0
Remnant	Local	District	Regional	National	International	0
Relict	Local	District	Regional	National	International	0
Source	Local	District	Regional	National	International	0
Rarity	Local	District	Regional	National	International	0
Endangered	Local	District	Regional	National	International	0
					Subtotal:	0

**Total Points** 

156

**Notability Comments:** 


Note: Only trees with particular values are awarded points under the notability evaluation criteria.

**General Comments** 

- Height (in metres): 29.2
- Canopy Spread (in metres): 24 .
- GBH (Girth at Breast Height in metres): 6.52 •



# Picture Reference: 178



## **Tree Evaluation Score Sheet**

90
matamata
<b>piako</b> district council

Existing	Tree	Number:	182
LAISUNG	1166	number.	102

Name of Tree:	Quercus robur (Oak)
Property Address:	15 Gordon Terrace, Matamata
Legal Description:	Part Lot 7 DPS 20292
Assessment:	2071
Parcel:	14655

### **Condition Evaluation**

Points	3	9	15	21	27	Score
Form	Poor	Moderate	Good	Very good	Specimen	9
Occurrence	Predominant	Common	Infrequent	Rare	Very Rare	9
Vigour/Vitality	Poor	Some	Good	Very good	Excellent	15
Function	Minor	Useful	Important	Significant	Major	9
Age (years)	10+	20+	40+	80+	100+	27
					Subtotal:	69

#### **Amenity Evaluation**

Points	3	9	15	21	27	Score
Stature (m)	3 to 8	9 to 14	15 to 20	21 to 26	27+	27
Visibility (km)	0.5	1	2	4	8	3
Proximity	Forest	Parkland	Group 10+	Group3+	Solitary	15
Role	Minor	Moderate	Important	Significant	Major	15
Climate	Minor	Moderate	Important	Significant	Major	3
					Subtotal:	<b>63</b>

Subtotal:

### **Notability Evaluation**

Points	3	9	15	21	27	Score
Feature	Local	District	Regional	National	International	0
Form	Local	District	Regional	National	International	0
Age 100+	Local	District	Regional	National	International	3
Association	Local	District	Regional	National	International	0
Commemoration	Local	District	Regional	National	International	0
Remnant	Local	District	Regional	National	International	0
Relict	Local	District	Regional	National	International	0
Source	Local	District	Regional	National	International	0
Rarity	Local	District	Regional	National	International	0
Endangered	Local	District	Regional	National	International	0
					Subtotal:	3

**Total Points** 

25

30

135

**Notability Comments:** 


Note: Only trees with particular values are awarded points under the notability evaluation criteria.

**General Comments** 

- Height (in metres):
- Canopy Spread (in metres): .
- GBH (Girth at Breast Height in metres): 4.35 •



# Picture Reference: 182



# **Tree Evaluation Score Sheet**

80
matamata
<b>piako</b> district council

	Existing	Tree Number:	185
--	----------	--------------	-----

Name of Tree:	Platanus hispanica (London Plane)
Property Address:	36 Tainui Street, Matamata
Legal Description:	PSc 83 SET MATAMATA
Assessment:	2712
Parcel:	15296

## **Condition Evaluation**

Points	3	9	15	21	27	Score
Form	Poor	Moderate	Good	Very good	Specimen	9
Occurrence	Predominant	Common	Infrequent	Rare	Very Rare	9
Vigour/Vitality	Poor	Some	Good	Very good	Excellent	15
Function	Minor	Useful	Important	Significant	Major	9
Age (years)	10+	20+	40+	80+	100+	15
					Subtotal:	57

#### **Amenity Evaluation**

Points	3	9	15	21	27	Score
Stature (m)	3 to 8	9 to 14	15 to 20	21 to 26	27+	21
Visibility (km)	0.5	1	2	4	8	3
Proximity	Forest	Parkland	Group 10+	Group3+	Solitary	21
Role	Minor	Moderate	Important	Significant	Major	15
Climate	Minor	Moderate	Important	Significant	Major	9
					Subtotal:	69

#### **Notability Evaluation**

Points	3	9	15	21	27	Score
Feature	Local	District	Regional	National	International	0
Form	Local	District	Regional	National	International	0
Age 100+	Local	District	Regional	National	International	0
Association	Local	District	Regional	National	International	0
Commemoration	Local	District	Regional	National	International	0
Remnant	Local	District	Regional	National	International	0
Relict	Local	District	Regional	National	International	0
Source	Local	District	Regional	National	International	0
Rarity	Local	District	Regional	National	International	0
Endangered	Local	District	Regional	National	International	0
					Subtotal:	0

**Total Points** 

126

**Notability Comments:** 


Note: Only trees with particular values are awarded points under the notability evaluation criteria.

**General Comments** 

- Height (in metres): 21.8
- 23 Canopy Spread (in metres): .
- GBH (Girth at Breast Height in metres): 4.42 •



Picture Reference: 185a



# **Tree Evaluation Score Sheet**



Existing	Tree Number:	185
----------	--------------	-----

Name of Tree:	Platanus hispanica (London Plane)
Property Address:	36 Tainui Street, Matamata
Legal Description:	PSc 83 SET MATAMATA
Assessment:	2712
Parcel:	15296

## **Condition Evaluation**

Points	3	9	15	21	27	Score
Form	Poor	Moderate	Good	Very good	Specimen	9
Occurrence	Predominant	Common	Infrequent	Rare	Very Rare	9
Vigour/Vitality	Poor	Some	Good	Very good	Excellent	15
Function	Minor	Useful	Important	Significant	Major	9
Age (years)	10+	20+	40+	80+	100+	15
					Subtotal:	57

#### **Amenity Evaluation**

Points	3	9	15	21	27	Score
Stature (m)	3 to 8	9 to 14	15 to 20	21 to 26	27+	21
Visibility (km)	0.5	1	2	4	8	3
Proximity	Forest	Parkland	Group 10+	Group3+	Solitary	21
Role	Minor	Moderate	Important	Significant	Major	15
Climate	Minor	Moderate	Important	Significant	Major	9
					Subtotal:	69

#### **Notability Evaluation**

Points	3	9	15	21	27	Score
Feature	Local	District	Regional	National	International	0
Form	Local	District	Regional	National	International	0
Age 100+	Local	District	Regional	National	International	0
Association	Local	District	Regional	National	International	0
Commemoration	Local	District	Regional	National	International	0
Remnant	Local	District	Regional	National	International	0
Relict	Local	District	Regional	National	International	0
Source	Local	District	Regional	National	International	0
Rarity	Local	District	Regional	National	International	0
Endangered	Local	District	Regional	National	International	0
					Subtotal:	0

**Total Points** 

22.1

126

**Notability Comments:** 

Note: Only trees with particular values are awarded points under the notability evaluation criteria.

**General Comments** 

- Height (in metres):
- Canopy Spread (in metres): 23 •
- GBH (Girth at Breast Height in metres): 3.82 •



Picture Reference: 185b



# **Tree Evaluation Score Sheet**



Existing	Tree Number:	185
----------	--------------	-----

Name of Tree:	Platanus hispanica (London Plane)
Property Address:	36 Tainui Street, Matamata
Legal Description:	PSc 83 SET MATAMATA
Assessment:	2712
Parcel:	15296

## **Condition Evaluation**

Points	3	9	15	21	27	Score
Form	Poor	Moderate	Good	Very good	Specimen	9
Occurrence	Predominant	Common	Infrequent	Rare	Very Rare	9
Vigour/Vitality	Poor	Some	Good	Very good	Excellent	15
Function	Minor	Useful	Important	Significant	Major	9
Age (years)	10+	20+	40+	80+	100+	15
					Subtotal:	57

#### **Amenity Evaluation**

Points	3	9	15	21	27	Score
Stature (m)	3 to 8	9 to 14	15 to 20	21 to 26	27+	21
Visibility (km)	0.5	1	2	4	8	3
Proximity	Forest	Parkland	Group 10+	Group3+	Solitary	21
Role	Minor	Moderate	Important	Significant	Major	15
Climate	Minor	Moderate	Important	Significant	Major	9
					Subtotal:	69

#### **Notability Evaluation**

Points	3	9	15	21	27	Score
Feature	Local	District	Regional	National	International	0
Form	Local	District	Regional	National	International	0
Age 100+	Local	District	Regional	National	International	0
Association	Local	District	Regional	National	International	0
Commemoration	Local	District	Regional	National	International	0
Remnant	Local	District	Regional	National	International	0
Relict	Local	District	Regional	National	International	0
Source	Local	District	Regional	National	International	0
Rarity	Local	District	Regional	National	International	0
Endangered	Local	District	Regional	National	International	0
					Subtotal:	0

**Total Points** 

22.7

126

**Notability Comments:** 

Note: Only trees with particular values are awarded points under the notability evaluation criteria.

**General Comments** 

- Height (in metres):
- Canopy Spread (in metres): 23 .
- GBH (Girth at Breast Height in metres): 3.66 •



Picture Reference: 185c



# **Tree Evaluation Score Sheet**



Existing	Tree Number:	185
----------	--------------	-----

Name of Tree:	Platanus hispanica (London Plane)
Property Address:	36 Tainui Street, Matamata
Legal Description:	PSc 83 SET MATAMATA
Assessment:	2712
Parcel:	15296

### **Condition Evaluation**

Points	3	9	15	21	27	Score
Form	Poor	Moderate	Good	Very good	Specimen	9
Occurrence	Predominant	Common	Infrequent	Rare	Very Rare	9
Vigour/Vitality	Poor	Some	Good	Very good	Excellent	15
Function	Minor	Useful	Important	Significant	Major	9
Age (years)	10+	20+	40+	80+	100+	15
				-	Subtotal:	57

#### **Amenity Evaluation**

Points	3	9	15	21	27	Score
Stature (m)	3 to 8	9 to 14	15 to 20	21 to 26	27+	21
Visibility (km)	0.5	1	2	4	8	3
Proximity	Forest	Parkland	Group 10+	Group3+	Solitary	21
Role	Minor	Moderate	Important	Significant	Major	15
Climate	Minor	Moderate	Important	Significant	Major	9
	•	·			Subtotal:	<b>69</b>

### Subtotal:

#### **Notability Evaluation**

Points	3	9	15	21	27	Score
Feature	Local	District	Regional	National	International	0
Form	Local	District	Regional	National	International	0
Age 100+	Local	District	Regional	National	International	0
Association	Local	District	Regional	National	International	0
Commemoration	Local	District	Regional	National	International	0
Remnant	Local	District	Regional	National	International	0
Relict	Local	District	Regional	National	International	0
Source	Local	District	Regional	National	International	0
Rarity	Local	District	Regional	National	International	0
Endangered	Local	District	Regional	National	International	0
					Subtotal:	0

**Total Points** 

126

**Notability Comments:** 

Note: Only trees with particular values are awarded points under the notability evaluation criteria.

**General Comments** 

- Height (in metres): 20.66
- Canopy Spread (in metres): 23 .
- GBH (Girth at Breast Height in metres): 3.85 •



Picture Reference: 185d



# **Tree Evaluation Score Sheet**



Existing	Tree Number:	185
----------	--------------	-----

Name of Tree:	Platanus hispanica (London Plane)
Property Address:	36 Tainui Street, Matamata
Legal Description:	PSc 83 SET MATAMATA
Assessment:	2712
Parcel:	15296

## **Condition Evaluation**

Points	3	9	15	21	27	Score
Form	Poor	Moderate	Good	Very good	Specimen	9
Occurrence	Predominant	Common	Infrequent	Rare	Very Rare	9
Vigour/Vitality	Poor	Some	Good	Very good	Excellent	15
Function	Minor	Useful	Important	Significant	Major	9
Age (years)	10+	20+	40+	80+	100+	15
					Subtotal:	57

#### **Amenity Evaluation**

Points	3	9	15	21	27	Score
Stature (m)	3 to 8	9 to 14	15 to 20	21 to 26	27+	27
Visibility (km)	0.5	1	2	4	8	3
Proximity	Forest	Parkland	Group 10+	Group3+	Solitary	21
Role	Minor	Moderate	Important	Significant	Major	15
Climate	Minor	Moderate	Important	Significant	Major	9
	•	·			Subtotal:	75

Subtotal:

#### **Notability Evaluation**

Points	3	9	15	21	27	Score
Feature	Local	District	Regional	National	International	0
Form	Local	District	Regional	National	International	0
Age 100+	Local	District	Regional	National	International	0
Association	Local	District	Regional	National	International	0
Commemoration	Local	District	Regional	National	International	0
Remnant	Local	District	Regional	National	International	0
Relict	Local	District	Regional	National	International	0
Source	Local	District	Regional	National	International	0
Rarity	Local	District	Regional	National	International	0
Endangered	Local	District	Regional	National	International	0
					Subtotal:	0

**Total Points** 

132

**Notability Comments:** 

Note: Only trees with particular values are awarded points under the notability evaluation criteria.

**General Comments** 

- Height (in metres): 28.6
- Canopy Spread (in metres): 28 .
- GBH (Girth at Breast Height in metres): 5.03 •



Picture Reference: 185e



## **Tree Evaluation Score Sheet**

Existing Tree Number: 186



Name of Tree:	Quercus robur, Larix decidua, Castania
sativa, Fraxinus sp. (Oak, La	arch, Chestnut, Ash)
Property Address:	Arawa Street, Matamata
Legal Description:	Section 2 SO 332296
Assessment:	36167
Parcel:	32934 & 36170

## **Condition Evaluation**

Points	3	9	15	21	27	Score
Form	Poor	Moderate	Good	Very good	Specimen	9
Occurrence	Predominant	Common	Infrequent	Rare	Very Rare	9
Vigour/Vitality	Poor	Some	Good	Very good	Excellent	15
Function	Minor	Useful	Important	Significant	Major	15
Age (years)	10+	20+	40+	80+	100+	15
					Subtotal:	<b>63</b>

### **Amenity Evaluation**

Points	3	9	15	21	27	Score
Stature (m)	3 to 8	9 to 14	15 to 20	21 to 26	27+	27
Visibility (km)	0.5	1	2	4	8	9
Proximity	Forest	Parkland	Group 10+	Group3+	Solitary	15
Role	Minor	Moderate	Important	Significant	Major	21
Climate	Minor	Moderate	Important	Significant	Major	9
	•	·	·		Subtotal:	81

#### **Notability Evaluation**

Points	3	9	15	21	27	Score
Feature	Local	District	Regional	National	International	3
Form	Local	District	Regional	National	International	0
Age 100+	Local	District	Regional	National	International	0
Association	Local	District	Regional	National	International	0
Commemoration	Local	District	Regional	National	International	0
Remnant	Local	District	Regional	National	International	9
Relict	Local	District	Regional	National	International	0
Source	Local	District	Regional	National	International	0
Rarity	Local	District	Regional	National	International	0
Endangered	Local	District	Regional	National	International	0
					Subtotal:	12

Total Points

156

**Notability Comments:** 

**Note**: Only trees with particular values are awarded points under the notability evaluation criteria.

General Comments	•	Heig
	•	Cano

Height (in metres):22.86Canopy Spread (in metres):15

• GBH (Girth at Breast Height in metres): 2.86



# Picture Reference: 186



# **Tree Evaluation Score Sheet**

14877

Existing Tree Number:	187
Name of Tree:	Quercus coccinea (Scarlet Oak)
Property Address:	1 Totara Avenue, Matamata
Legal Description:	Lot 28 DPS 7004
Assessment:	2293

## **Condition Evaluation**

Parcel:

Points	3	9	15	21	27	Score
Form	Poor	Moderate	Good	Very good	Specimen	21
Occurrence	Predominant	Common	Infrequent	Rare	Very Rare	15
Vigour/Vitality	Poor	Some	Good	Very good	Excellent	15
Function	Minor	Useful	Important	Significant	Major	9
Age (years)	10+	20+	40+	80+	100+	15
					Subtotal:	75

#### **Amenity Evaluation**

Points	3	9	15	21	27	Score
Stature (m)	3 to 8	9 to 14	15 to 20	21 to 26	27+	21
Visibility (km)	0.5	1	2	4	8	3
Proximity	Forest	Parkland	Group 10+	Group3+	Solitary	21
Role	Minor	Moderate	Important	Significant	Major	21
Climate	Minor	Moderate	Important	Significant	Major	9
	•			•	Subtotal:	75

#### **Notability Evaluation**

Points	3	9	15	21	27	Score
Feature	Local	District	Regional	National	International	9
Form	Local	District	Regional	National	International	9
Age 100+	Local	District	Regional	National	International	0
Association	Local	District	Regional	National	International	0
Commemoration	Local	District	Regional	National	International	0
Remnant	Local	District	Regional	National	International	0
Relict	Local	District	Regional	National	International	0
Source	Local	District	Regional	National	International	0
Rarity	Local	District	Regional	National	International	0
Endangered	Local	District	Regional	National	International	0
					Subtotal:	18

**Total Points** 

19.8

168

matamata

district council

piako

**Notability Comments:** 

Note: Only trees with particular values are awarded points under the notability evaluation criteria.

**General Comments** 

•

•

- Height (in metres):
  - Canopy Spread (in metres): 24
- GBH (Girth at Breast Height in metres): 4.1



Picture Reference: 187



# **Tree Evaluation Score Sheet**



Existing Tree Number:	188
-----------------------	-----

Name of Tree: Fagus sylvatica (European Beech) Property Address: 9-11 Cranswick Crescent, Matamata Legal Description: Lot 27 DP 34573 Assessment: 2764 Parcel: 30853

## **Condition Evaluation**

Points	3	9	15	21	27	Score
Form	Poor	Moderate	Good	Very good	Specimen	9
Occurrence	Predominant	Common	Infrequent	Rare	Very Rare	15
Vigour/Vitality	Poor	Some	Good	Very good	Excellent	15
Function	Minor	Useful	Important	Significant	Major	9
Age (years)	10+	20+	40+	80+	100+	15
					Subtotal:	63

#### **Amenity Evaluation**

Points	3	9	15	21	27	Score
Stature (m)	3 to 8	9 to 14	15 to 20	21 to 26	27+	21
Visibility (km)	0.5	1	2	4	8	3
Proximity	Forest	Parkland	Group 10+	Group3+	Solitary	15
Role	Minor	Moderate	Important	Significant	Major	9
Climate	Minor	Moderate	Important	Significant	Major	3
	•	·			Subtotal:	51

Subtotal:

#### **Notability Evaluation**

Points	3	9	15	21	27	Score
Feature	Local	District	Regional	National	International	0
Form	Local	District	Regional	National	International	0
Age 100+	Local	District	Regional	National	International	0
Association	Local	District	Regional	National	International	0
Commemoration	Local	District	Regional	National	International	0
Remnant	Local	District	Regional	National	International	0
Relict	Local	District	Regional	National	International	0
Source	Local	District	Regional	National	International	0
Rarity	Local	District	Regional	National	International	0
Endangered	Local	District	Regional	National	International	0
					Subtotal:	0

**Total Points** 

114

**Notability Comments:** 

Note: Only trees with particular values are awarded points under the notability evaluation criteria.

**General Comments** 

•

- Height (in metres): 22.2
- Canopy Spread (in metres): 19
- GBH (Girth at Breast Height in metres): 2.96



# Picture Reference: 188



# **Tree Evaluation Score Sheet**

Existing Tree Number:	192
Name of Tree: Cypress)	Chamaecyparis Pisifera (Sawara
Property Address:	Elizabeth Street, Matamata
Legal Description:	Road Reserve
Assessment:	Road Reserve
Parcel:	Road Reserve

## **Condition Evaluation**

Points	3	9	15	21	27	Score
Form	Poor	Moderate	Good	Very good	Specimen	9
Occurrence	Predominant	Common	Infrequent	Rare	Very Rare	15
Vigour/Vitality	Poor	Some	Good	Very good	Excellent	15
Function	Minor	Useful	Important	Significant	Major	9
Age (years)	10+	20+	40+	80+	100+	15
					Subtotal:	63

## **Amenity Evaluation**

Points	3	9	15	21	27	Score
Stature (m)	3 to 8	9 to 14	15 to 20	21 to 26	27+	15
Visibility (km)	0.5	1	2	4	8	3
Proximity	Forest	Parkland	Group 10+	Group3+	Solitary	21
Role	Minor	Moderate	Important	Significant	Major	9
Climate	Minor	Moderate	Important	Significant	Major	9
				•	Subtotal:	57

#### **Notability Evaluation**

Points	3	9	15	21	27	Score
Feature	Local	District	Regional	National	International	0
Form	Local	District	Regional	National	International	0
Age 100+	Local	District	Regional	National	International	0
Association	Local	District	Regional	National	International	0
Commemoration	Local	District	Regional	National	International	0
Remnant	Local	District	Regional	National	International	0
Relict	Local	District	Regional	National	International	0
Source	Local	District	Regional	National	International	0
Rarity	Local	District	Regional	National	International	0
Endangered	Local	District	Regional	National	International	0
					Subtotal:	0

Total Points

120

**Notability Comments:** 

Note: Only trees with particular values are awarded points under the notability evaluation criteria.

General (	Comments	٠
		-

- Height (in metres): 19 10
- Canopy Spread (in metres):
- GBH (Girth at Breast Height in metres): 3.28 •







# **Tree Evaluation Score Sheet**

Existing Tree Number:	192
Name of Tree: Cypress)	Chamaecyparis Pisifera (Sawara
Property Address:	Elizabeth Street, Matamata
Legal Description:	Road Reserve
Assessment:	Road Reserve
Parcel:	Road Reserve

## **Condition Evaluation**

Points	3	9	15	21	27	Score
Form	Poor	Moderate	Good	Very good	Specimen	9
Occurrence	Predominant	Common	Infrequent	Rare	Very Rare	15
Vigour/Vitality	Poor	Some	Good	Very good	Excellent	15
Function	Minor	Useful	Important	Significant	Major	9
Age (years)	10+	20+	40+	80+	100+	15
					Subtotal:	63

## **Amenity Evaluation**

Points	3	9	15	21	27	Score
Stature (m)	3 to 8	9 to 14	15 to 20	21 to 26	27+	15
Visibility (km)	0.5	1	2	4	8	3
Proximity	Forest	Parkland	Group 10+	Group3+	Solitary	21
Role	Minor	Moderate	Important	Significant	Major	9
Climate	Minor	Moderate	Important	Significant	Major	9
				•	Subtotal:	57

#### **Notability Evaluation**

Points	3	9	15	21	27	Score
Feature	Local	District	Regional	National	International	0
Form	Local	District	Regional	National	International	0
Age 100+	Local	District	Regional	National	International	0
Association	Local	District	Regional	National	International	0
Commemoration	Local	District	Regional	National	International	0
Remnant	Local	District	Regional	National	International	0
Relict	Local	District	Regional	National	International	0
Source	Local	District	Regional	National	International	0
Rarity	Local	District	Regional	National	International	0
Endangered	Local	District	Regional	National	International	0
					Subtotal:	0

Total Points

7

120

**Notability Comments:** 

Note: Only trees with particular values are awarded points under the notability evaluation criteria.

**General Comments** 

- Height (in metres): 17.7
- Canopy Spread (in metres): •
- GBH (Girth at Breast Height in metres): 2.9 ٠







# **Tree Evaluation Score Sheet**

Existing Tree Number:	192
Name of Tree: Cypress)	Chamaecyparis Pisifera (Sawara
Property Address:	Elizabeth Street, Matamata
Legal Description:	Road Reserve
Assessment:	Road Reserve
Parcel:	Road Reserve

## **Condition Evaluation**

Points	3	9	15	21	27	Score
Form	Poor	Moderate	Good	Very good	Specimen	15
Occurrence	Predominant	Common	Infrequent	Rare	Very Rare	15
Vigour/Vitality	Poor	Some	Good	Very good	Excellent	15
Function	Minor	Useful	Important	Significant	Major	9
Age (years)	10+	20+	40+	80+	100+	15
					Subtotal:	69

## **Amenity Evaluation**

Points	3	9	15	21	27	Score
Stature (m)	3 to 8	9 to 14	15 to 20	21 to 26	27+	15
Visibility (km)	0.5	1	2	4	8	3
Proximity	Forest	Parkland	Group 10+	Group3+	Solitary	21
Role	Minor	Moderate	Important	Significant	Major	9
Climate	Minor	Moderate	Important	Significant	Major	9
				•	Subtotal:	57

#### **Notability Evaluation**

Points	3	9	15	21	27	Score
Feature	Local	District	Regional	National	International	0
Form	Local	District	Regional	National	International	0
Age 100+	Local	District	Regional	National	International	0
Association	Local	District	Regional	National	International	0
Commemoration	Local	District	Regional	National	International	0
Remnant	Local	District	Regional	National	International	0
Relict	Local	District	Regional	National	International	0
Source	Local	District	Regional	National	International	0
Rarity	Local	District	Regional	National	International	0
Endangered	Local	District	Regional	National	International	0
					Subtotal:	0

Total Points

126

Notability Comments:

Note: Only trees with particular values are awarded points under the notability evaluation criteria.

General	Comments	•

- Height (in metres): 19 10
- Canopy Spread (in metres): •
- GBH (Girth at Breast Height in metres): 3.22 •







# **Tree Evaluation Score Sheet**

Existing Tree Number:	192
Name of Tree: Cypress)	Chamaecyparis Pisifera (Sawara
Property Address:	Elizabeth Street, Matamata
Legal Description:	Road Reserve
Assessment:	Road Reserve
Parcel:	Road Reserve

## **Condition Evaluation**

Points	3	9	15	21	27	Score
Form	Poor	Moderate	Good	Very good	Specimen	15
Occurrence	Predominant	Common	Infrequent	Rare	Very Rare	15
Vigour/Vitality	Poor	Some	Good	Very good	Excellent	15
Function	Minor	Useful	Important	Significant	Major	9
Age (years)	10+	20+	40+	80+	100+	15
					Subtotal:	69

## **Amenity Evaluation**

Points	3	9	15	21	27	Score
Stature (m)	3 to 8	9 to 14	15 to 20	21 to 26	27+	15
Visibility (km)	0.5	1	2	4	8	3
Proximity	Forest	Parkland	Group 10+	Group3+	Solitary	21
Role	Minor	Moderate	Important	Significant	Major	9
Climate	Minor	Moderate	Important	Significant	Major	9
				•	Subtotal:	57

#### **Notability Evaluation**

Points	3	9	15	21	27	Score
Feature	Local	District	Regional	National	International	0
Form	Local	District	Regional	National	International	0
Age 100+	Local	District	Regional	National	International	0
Association	Local	District	Regional	National	International	0
Commemoration	Local	District	Regional	National	International	0
Remnant	Local	District	Regional	National	International	0
Relict	Local	District	Regional	National	International	0
Source	Local	District	Regional	National	International	0
Rarity	Local	District	Regional	National	International	0
Endangered	Local	District	Regional	National	International	0
					Subtotal:	0

**Total Points** 

9

126

matamata

district council

piako

Notability Comments:

**Note**: Only trees with particular values are awarded points under the notability evaluation criteria.

General	Comments

•

- Height (in metres): 19
- Canopy Spread (in metres):
- GBH (Girth at Breast Height in metres): 2.85





# **Tree Evaluation Score Sheet**

Existing Tree Number:	192
Name of Tree: Cypress)	Chamaecyparis Pisifera (Sawara
Property Address:	Elizabeth Street, Matamata
Legal Description:	Road Reserve
Assessment:	Road Reserve
Parcel:	Road Reserve

## **Condition Evaluation**

Points	3	9	15	21	27	Score
Form	Poor	Moderate	Good	Very good	Specimen	15
Occurrence	Predominant	Common	Infrequent	Rare	Very Rare	15
Vigour/Vitality	Poor	Some	Good	Very good	Excellent	15
Function	Minor	Useful	Important	Significant	Major	9
Age (years)	10+	20+	40+	80+	100+	15
					Subtotal:	69

## **Amenity Evaluation**

Points	3	9	15	21	27	Score
Stature (m)	3 to 8	9 to 14	15 to 20	21 to 26	27+	15
Visibility (km)	0.5	1	2	4	8	3
Proximity	Forest	Parkland	Group 10+	Group3+	Solitary	21
Role	Minor	Moderate	Important	Significant	Major	9
Climate	Minor	Moderate	Important	Significant	Major	9
				•	Subtotal:	57

#### **Notability Evaluation**

Points	3	9	15	21	27	Score
Feature	Local	District	Regional	National	International	0
Form	Local	District	Regional	National	International	0
Age 100+	Local	District	Regional	National	International	0
Association	Local	District	Regional	National	International	0
Commemoration	Local	District	Regional	National	International	0
Remnant	Local	District	Regional	National	International	0
Relict	Local	District	Regional	National	International	0
Source	Local	District	Regional	National	International	0
Rarity	Local	District	Regional	National	International	0
Endangered	Local	District	Regional	National	International	0
					Subtotal:	0

**Total Points** 

9

126

Notability Comments:

**Note**: Only trees with particular values are awarded points under the notability evaluation criteria.

General Comments
------------------

•

- Height (in metres): 17
- Canopy Spread (in metres):
- GBH (Girth at Breast Height in metres): 2.45



35 Kenrick Street - PO Box 266 - Te Aroha 3342 - www.mpdc.govt.nz Morrinsville & Te Aroha 07 884 0060 - Matamata 07 881 9050 - Fax 07 884 8865



# **Tree Evaluation Score Sheet**

Existing Tree Number:	192
Name of Tree: Cypress)	Chamaecyparis Pisifera (Sawara
Property Address:	Elizabeth Street, Matamata
Legal Description:	Road Reserve
Assessment:	Road Reserve
Parcel:	Road Reserve

## **Condition Evaluation**

Points	3	9	15	21	27	Score
Form	Poor	Moderate	Good	Very good	Specimen	15
Occurrence	Predominant	Common	Infrequent	Rare	Very Rare	15
Vigour/Vitality	Poor	Some	Good	Very good	Excellent	15
Function	Minor	Useful	Important	Significant	Major	9
Age (years)	10+	20+	40+	80+	100+	15
					Subtotal:	69

## **Amenity Evaluation**

Points	3	9	15	21	27	Score
Stature (m)	3 to 8	9 to 14	15 to 20	21 to 26	27+	15
Visibility (km)	0.5	1	2	4	8	3
Proximity	Forest	Parkland	Group 10+	Group3+	Solitary	21
Role	Minor	Moderate	Important	Significant	Major	9
Climate	Minor	Moderate	Important	Significant	Major	9
				•	Subtotal:	57

#### **Notability Evaluation**

Points	3	9	15	21	27	Score
Feature	Local	District	Regional	National	International	0
Form	Local	District	Regional	National	International	0
Age 100+	Local	District	Regional	National	International	0
Association	Local	District	Regional	National	International	0
Commemoration	Local	District	Regional	National	International	0
Remnant	Local	District	Regional	National	International	0
Relict	Local	District	Regional	National	International	0
Source	Local	District	Regional	National	International	0
Rarity	Local	District	Regional	National	International	0
Endangered	Local	District	Regional	National	International	0
					Subtotal:	0

Total Points

126

Notability Comments:

**Note**: Only trees with particular values are awarded points under the notability evaluation criteria.

General	Comments	

•

- Height (in metres): 19
- Canopy Spread (in metres): 10
  - GBH (Girth at Breast Height in metres): 2.8





# **Tree Evaluation Score Sheet**

Existing Tree Number:	192
Name of Tree: Cypress)	Chamaecyparis Pisifera (Sawara
Property Address:	Elizabeth Street, Matamata
Legal Description:	Road Reserve
Assessment:	Road Reserve
Parcel:	Road Reserve

## **Condition Evaluation**

Points	3	9	15	21	27	Score
Form	Poor	Moderate	Good	Very good	Specimen	15
Occurrence	Predominant	Common	Infrequent	Rare	Very Rare	15
Vigour/Vitality	Poor	Some	Good	Very good	Excellent	15
Function	Minor	Useful	Important	Significant	Major	9
Age (years)	10+	20+	40+	80+	100+	15
					Subtotal:	69

## **Amenity Evaluation**

Points	3	9	15	21	27	Score
Stature (m)	3 to 8	9 to 14	15 to 20	21 to 26	27+	15
Visibility (km)	0.5	1	2	4	8	3
Proximity	Forest	Parkland	Group 10+	Group3+	Solitary	21
Role	Minor	Moderate	Important	Significant	Major	9
Climate	Minor	Moderate	Important	Significant	Major	9
				•	Subtotal:	57

#### **Notability Evaluation**

Points	3	9	15	21	27	Score
Feature	Local	District	Regional	National	International	0
Form	Local	District	Regional	National	International	0
Age 100+	Local	District	Regional	National	International	0
Association	Local	District	Regional	National	International	0
Commemoration	Local	District	Regional	National	International	0
Remnant	Local	District	Regional	National	International	0
Relict	Local	District	Regional	National	International	0
Source	Local	District	Regional	National	International	0
Rarity	Local	District	Regional	National	International	0
Endangered	Local	District	Regional	National	International	0
					Subtotal:	0

**Total Points** 

9

126

Notability Comments:

**Note**: Only trees with particular values are awarded points under the notability evaluation criteria.

General	Comments

•

- Height (in metres): 19
- Canopy Spread (in metres):
- GBH (Girth at Breast Height in metres): 2.66





# **Tree Evaluation Score Sheet**

Existing Tree Number:	192
Name of Tree: Cypress)	Chamaecyparis Pisifera (Sawara
Property Address:	Elizabeth Street, Matamata
Legal Description:	Road Reserve
Assessment:	Road Reserve
Parcel:	Road Reserve

## **Condition Evaluation**

Points	3	9	15	21	27	Score
Form	Poor	Moderate	Good	Very good	Specimen	15
Occurrence	Predominant	Common	Infrequent	Rare	Very Rare	15
Vigour/Vitality	Poor	Some	Good	Very good	Excellent	15
Function	Minor	Useful	Important	Significant	Major	9
Age (years)	10+	20+	40+	80+	100+	15
					Subtotal:	69

## **Amenity Evaluation**

Points	3	9	15	21	27	Score
Stature (m)	3 to 8	9 to 14	15 to 20	21 to 26	27+	15
Visibility (km)	0.5	1	2	4	8	3
Proximity	Forest	Parkland	Group 10+	Group3+	Solitary	21
Role	Minor	Moderate	Important	Significant	Major	9
Climate	Minor	Moderate	Important	Significant	Major	9
				•	Subtotal:	57

#### **Notability Evaluation**

Points	3	9	15	21	27	Score
Feature	Local	District	Regional	National	International	0
Form	Local	District	Regional	National	International	0
Age 100+	Local	District	Regional	National	International	0
Association	Local	District	Regional	National	International	0
Commemoration	Local	District	Regional	National	International	0
Remnant	Local	District	Regional	National	International	0
Relict	Local	District	Regional	National	International	0
Source	Local	District	Regional	National	International	0
Rarity	Local	District	Regional	National	International	0
Endangered	Local	District	Regional	National	International	0
					Subtotal:	0

**Total Points** 

126

**Notability Comments:** 

Note: Only trees with particular values are awarded points under the notability evaluation criteria.

General	Comments	•
		_

- Height (in metres): 19 10
- Canopy Spread (in metres):
- GBH (Girth at Breast Height in metres): 2.92 •





# **Tree Evaluation Score Sheet**

Existing Tree Number:	192
Name of Tree: Cypress)	Chamaecyparis Pisifera (Sawara
Property Address:	Elizabeth Street, Matamata
Legal Description:	Road Reserve
Assessment:	Road Reserve
Parcel:	Road Reserve

## **Condition Evaluation**

Points	3	9	15	21	27	Score
Form	Poor	Moderate	Good	Very good	Specimen	15
Occurrence	Predominant	Common	Infrequent	Rare	Very Rare	15
Vigour/Vitality	Poor	Some	Good	Very good	Excellent	15
Function	Minor	Useful	Important	Significant	Major	9
Age (years)	10+	20+	40+	80+	100+	15
					Subtotal:	69

## **Amenity Evaluation**

Points	3	9	15	21	27	Score
Stature (m)	3 to 8	9 to 14	15 to 20	21 to 26	27+	15
Visibility (km)	0.5	1	2	4	8	3
Proximity	Forest	Parkland	Group 10+	Group3+	Solitary	21
Role	Minor	Moderate	Important	Significant	Major	9
Climate	Minor	Moderate	Important	Significant	Major	9
				•	Subtotal:	57

#### **Notability Evaluation**

Points	3	9	15	21	27	Score
Feature	Local	District	Regional	National	International	0
Form	Local	District	Regional	National	International	0
Age 100+	Local	District	Regional	National	International	0
Association	Local	District	Regional	National	International	0
Commemoration	Local	District	Regional	National	International	0
Remnant	Local	District	Regional	National	International	0
Relict	Local	District	Regional	National	International	0
Source	Local	District	Regional	National	International	0
Rarity	Local	District	Regional	National	International	0
Endangered	Local	District	Regional	National	International	0
					Subtotal:	0

**Total Points** 

9

126

matamata

district council

piako

Notability Comments:

**Note**: Only trees with particular values are awarded points under the notability evaluation criteria.

General (	Comments
-----------	----------

•

- Height (in metres): 20
- Canopy Spread (in metres):
- GBH (Girth at Breast Height in metres): 3.38





# **Tree Evaluation Score Sheet**

Existing Tree Number:	192
Name of Tree: Cypress)	Chamaecyparis Pisifera (Sawara
Property Address:	Elizabeth Street, Matamata
Legal Description:	Road Reserve
Assessment:	Road Reserve
Parcel:	Road Reserve

### **Condition Evaluation**

Points	3	9	15	21	27	Score
Form	Poor	Moderate	Good	Very good	Specimen	15
Occurrence	Predominant	Common	Infrequent	Rare	Very Rare	15
Vigour/Vitality	Poor	Some	Good	Very good	Excellent	15
Function	Minor	Useful	Important	Significant	Major	9
Age (years)	10+	20+	40+	80+	100+	15
					Subtotal:	69

### **Amenity Evaluation**

Points	3	9	15	21	27	Score
Stature (m)	3 to 8	9 to 14	15 to 20	21 to 26	27+	15
Visibility (km)	0.5	1	2	4	8	3
Proximity	Forest	Parkland	Group 10+	Group3+	Solitary	21
Role	Minor	Moderate	Important	Significant	Major	9
Climate	Minor	Moderate	Important	Significant	Major	9
				•	Subtotal:	57

#### **Notability Evaluation**

Points	3	9	15	21	27	Score
Feature	Local	District	Regional	National	International	0
Form	Local	District	Regional	National	International	0
Age 100+	Local	District	Regional	National	International	0
Association	Local	District	Regional	National	International	0
Commemoration	Local	District	Regional	National	International	0
Remnant	Local	District	Regional	National	International	0
Relict	Local	District	Regional	National	International	0
Source	Local	District	Regional	National	International	0
Rarity	Local	District	Regional	National	International	0
Endangered	Local	District	Regional	National	International	0
					Subtotal:	0

Total Points

126

**Notability Comments:** 

Note: Only trees with particular values are awarded points under the notability evaluation criteria.

General Comments	•	
	•	

- Height (in metres): 18.3 9
- Canopy Spread (in metres):
- GBH (Girth at Breast Height in metres): 2.7 •





# **Tree Evaluation Score Sheet**

Existing Tree Number:	192
Name of Tree: Cypress)	Chamaecyparis Pisifera (Sawara
Property Address:	Elizabeth Street, Matamata
Legal Description:	Road Reserve
Assessment:	Road Reserve
Parcel:	Road Reserve

### **Condition Evaluation**

Points	3	9	15	21	27	Score
Form	Poor	Moderate	Good	Very good	Specimen	15
Occurrence	Predominant	Common	Infrequent	Rare	Very Rare	15
Vigour/Vitality	Poor	Some	Good	Very good	Excellent	15
Function	Minor	Useful	Important	Significant	Major	9
Age (years)	10+	20+	40+	80+	100+	15
					Subtotal:	69

### **Amenity Evaluation**

Points	3	9	15	21	27	Score
Stature (m)	3 to 8	9 to 14	15 to 20	21 to 26	27+	15
Visibility (km)	0.5	1	2	4	8	3
Proximity	Forest	Parkland	Group 10+	Group3+	Solitary	21
Role	Minor	Moderate	Important	Significant	Major	9
Climate	Minor	Moderate	Important	Significant	Major	9
				•	Subtotal:	57

#### **Notability Evaluation**

Points	3	9	15	21	27	Score
Feature	Local	District	Regional	National	International	0
Form	Local	District	Regional	National	International	0
Age 100+	Local	District	Regional	National	International	0
Association	Local	District	Regional	National	International	0
Commemoration	Local	District	Regional	National	International	0
Remnant	Local	District	Regional	National	International	0
Relict	Local	District	Regional	National	International	0
Source	Local	District	Regional	National	International	0
Rarity	Local	District	Regional	National	International	0
Endangered	Local	District	Regional	National	International	0
					Subtotal:	0

**Total Points** 

126

**Notability Comments:** 

**Note**: Only trees with particular values are awarded points under the notability evaluation criteria.

General Comments	•	Height
	•	Canopy

Height (in metres):18.8Canopy Spread (in metres):10

• GBH (Girth at Breast Height in metres): 3.1





# **Tree Evaluation Score Sheet**

Existing Tree Number:	192
Name of Tree: Cypress)	Chamaecyparis Pisifera (Sawara
Property Address:	Elizabeth Street, Matamata
Legal Description:	Road Reserve
Assessment:	Road Reserve
Parcel:	Road Reserve

### **Condition Evaluation**

Points	3	9	15	21	27	Score
Form	Poor	Moderate	Good	Very good	Specimen	15
Occurrence	Predominant	Common	Infrequent	Rare	Very Rare	15
Vigour/Vitality	Poor	Some	Good	Very good	Excellent	15
Function	Minor	Useful	Important	Significant	Major	9
Age (years)	10+	20+	40+	80+	100+	15
					Subtotal:	69

### **Amenity Evaluation**

Points	3	9	15	21	27	Score
Stature (m)	3 to 8	9 to 14	15 to 20	21 to 26	27+	15
Visibility (km)	0.5	1	2	4	8	3
Proximity	Forest	Parkland	Group 10+	Group3+	Solitary	21
Role	Minor	Moderate	Important	Significant	Major	9
Climate	Minor	Moderate	Important	Significant	Major	9
				•	Subtotal:	57

#### **Notability Evaluation**

Points	3	9	15	21	27	Score
Feature	Local	District	Regional	National	International	0
Form	Local	District	Regional	National	International	0
Age 100+	Local	District	Regional	National	International	0
Association	Local	District	Regional	National	International	0
Commemoration	Local	District	Regional	National	International	0
Remnant	Local	District	Regional	National	International	0
Relict	Local	District	Regional	National	International	0
Source	Local	District	Regional	National	International	0
Rarity	Local	District	Regional	National	International	0
Endangered	Local	District	Regional	National	International	0
					Subtotal:	0

**Total Points** 

126

**Notability Comments:** 

**Note**: Only trees with particular values are awarded points under the notability evaluation criteria.

General Comments	•	Height (in m	
	٠	Canopy Spr	

Height (in metres):18.98Canopy Spread (in metres):10

• GBH (Girth at Breast Height in metres): 3.32



35 Kenrick Street - PO Box 266 - Te Aroha 3342 - www.mpdc.govt.nz Morrinsville & Te Aroha 07 884 0060 - Matamata 07 881 9050 - Fax 07 884 8865



# **Tree Evaluation Score Sheet**

Existing Tree Number:	192
Name of Tree: Cypress)	Chamaecyparis Pisifera (Sawara
Property Address:	Elizabeth Street, Matamata
Legal Description:	Road Reserve
Assessment:	Road Reserve
Parcel:	Road Reserve

### **Condition Evaluation**

Points	3	9	15	21	27	Score
Form	Poor	Moderate	Good	Very good	Specimen	15
Occurrence	Predominant	Common	Infrequent	Rare	Very Rare	15
Vigour/Vitality	Poor	Some	Good	Very good	Excellent	15
Function	Minor	Useful	Important	Significant	Major	9
Age (years)	10+	20+	40+	80+	100+	15
					Subtotal:	69

### **Amenity Evaluation**

Points	3	9	15	21	27	Score
Stature (m)	3 to 8	9 to 14	15 to 20	21 to 26	27+	15
Visibility (km)	0.5	1	2	4	8	3
Proximity	Forest	Parkland	Group 10+	Group3+	Solitary	21
Role	Minor	Moderate	Important	Significant	Major	9
Climate	Minor	Moderate	Important	Significant	Major	9
				•	Subtotal:	57

#### **Notability Evaluation**

Points	3	9	15	21	27	Score
Feature	Local	District	Regional	National	International	0
Form	Local	District	Regional	National	International	0
Age 100+	Local	District	Regional	National	International	0
Association	Local	District	Regional	National	International	0
Commemoration	Local	District	Regional	National	International	0
Remnant	Local	District	Regional	National	International	0
Relict	Local	District	Regional	National	International	0
Source	Local	District	Regional	National	International	0
Rarity	Local	District	Regional	National	International	0
Endangered	Local	District	Regional	National	International	0
					Subtotal:	0

**Total Points** 

126

**Notability Comments:** 

Note: Only trees with particular values are awarded points under the notability evaluation criteria.

General Comments	•	Height (in m
	٠	Canopy Spre

netres): 18.3 read (in metres): 11

GBH (Girth at Breast Height in metres): 3.26



ISO 9001



# **Tree Evaluation Score Sheet**

Existing Tree Number:	192
Name of Tree: Cypress)	Chamaecyparis Pisifera (Sawara
Property Address:	Elizabeth Street, Matamata
Legal Description:	Road Reserve
Assessment:	Road Reserve
Parcel:	Road Reserve

### **Condition Evaluation**

Points	3	9	15	21	27	Score
Form	Poor	Moderate	Good	Very good	Specimen	15
Occurrence	Predominant	Common	Infrequent	Rare	Very Rare	15
Vigour/Vitality	Poor	Some	Good	Very good	Excellent	15
Function	Minor	Useful	Important	Significant	Major	9
Age (years)	10+	20+	40+	80+	100+	15
					Subtotal:	69

### **Amenity Evaluation**

Points	3	9	15	21	27	Score
Stature (m)	3 to 8	9 to 14	15 to 20	21 to 26	27+	15
Visibility (km)	0.5	1	2	4	8	3
Proximity	Forest	Parkland	Group 10+	Group3+	Solitary	21
Role	Minor	Moderate	Important	Significant	Major	9
Climate	Minor	Moderate	Important	Significant	Major	9
				•	Subtotal:	57

#### **Notability Evaluation**

Points	3	9	15	21	27	Score
Feature	Local	District	Regional	National	International	0
Form	Local	District	Regional	National	International	0
Age 100+	Local	District	Regional	National	International	0
Association	Local	District	Regional	National	International	0
Commemoration	Local	District	Regional	National	International	0
Remnant	Local	District	Regional	National	International	0
Relict	Local	District	Regional	National	International	0
Source	Local	District	Regional	National	International	0
Rarity	Local	District	Regional	National	International	0
Endangered	Local	District	Regional	National	International	0
					Subtotal:	0

**Total Points** 

**126** 

**Notability Comments:** 

**Note**: Only trees with particular values are awarded points under the notability evaluation criteria.

General Comments	•	Height
	•	Canopy

Height (in metres):17.7Canopy Spread (in metres):10

• GBH (Girth at Breast Height in metres): 2.61



35 Kenrick Street - PO Box 266 - Te Aroha 3342 - www.mpdc.govt.nz Morrinsville & Te Aroha 07 884 0060 - Matamata 07 881 9050 - Fax 07 884 8865



# **Tree Evaluation Score Sheet**

Existing Tree Number:	192
Name of Tree: Cypress)	Chamaecyparis Pisifera (Sawara
Property Address:	Elizabeth Street, Matamata
Legal Description:	Road Reserve
Assessment:	Road Reserve
Parcel:	Road Reserve

### **Condition Evaluation**

Points	3	9	15	21	27	Score
Form	Poor	Moderate	Good	Very good	Specimen	15
Occurrence	Predominant	Common	Infrequent	Rare	Very Rare	15
Vigour/Vitality	Poor	Some	Good	Very good	Excellent	15
Function	Minor	Useful	Important	Significant	Major	9
Age (years)	10+	20+	40+	80+	100+	15
					Subtotal:	69

### **Amenity Evaluation**

Points	3	9	15	21	27	Score
Stature (m)	3 to 8	9 to 14	15 to 20	21 to 26	27+	15
Visibility (km)	0.5	1	2	4	8	3
Proximity	Forest	Parkland	Group 10+	Group3+	Solitary	21
Role	Minor	Moderate	Important	Significant	Major	9
Climate	Minor	Moderate	Important	Significant	Major	9
				•	Subtotal:	57

#### **Notability Evaluation**

Points	3	9	15	21	27	Score
Feature	Local	District	Regional	National	International	0
Form	Local	District	Regional	National	International	0
Age 100+	Local	District	Regional	National	International	0
Association	Local	District	Regional	National	International	0
Commemoration	Local	District	Regional	National	International	0
Remnant	Local	District	Regional	National	International	0
Relict	Local	District	Regional	National	International	0
Source	Local	District	Regional	National	International	0
Rarity	Local	District	Regional	National	International	0
Endangered	Local	District	Regional	National	International	0
					Subtotal:	0

**Total Points** 

16.9

12

**126** 

**Notability Comments:** 

**Note**: Only trees with particular values are awarded points under the notability evaluation criteria.

General Comments	•	Height (in metres):
	•	Canopy Spread (in metres):

• GBH (Girth at Breast Height in metres): 2.96





# **Tree Evaluation Score Sheet**

90
matamata
<b>piako</b> district council

	Existing	Tree Number:	194
--	----------	--------------	-----

Name of Tree:	Agathis australis (Kauri)
Property Address:	540 Peria Road, RD 2, Matamata
Legal Description:	Sec 150 SET: MATAMATA
Assessment:	979
Parcel:	13563

### **Condition Evaluation**

Points	3	9	15	21	27	Score
Form	Poor	Moderate	Good	Very good	Specimen	15
Occurrence	Predominant	Common	Infrequent	Rare	Very Rare	9
Vigour/Vitality	Poor	Some	Good	Very good	Excellent	9
Function	Minor	Useful	Important	Significant	Major	9
Age (years)	10+	20+	40+	80+	100+	21
					Subtotal:	63

#### **Amenity Evaluation**

**Notability Evaluation** 

Points	3	9	15	21	27	Score
Stature (m)	3 to 8	9 to 14	15 to 20	21 to 26	27+	27
Visibility (km)	0.5	1	2	4	8	3
Proximity	Forest	Parkland	Group 10+	Group3+	Solitary	15
Role	Minor	Moderate	Important	Significant	Major	3
Climate	Minor	Moderate	Important	Significant	Major	3
	•	·			Subtotal:	51

Points	3	9	15	21	27	Score
Feature	Local	District	Regional	National	International	0
Form	Local	District	Regional	National	International	0
Age 100+	Local	District	Regional	National	International	0
Association	Local	District	Regional	National	International	0
Commemoration	Local	District	Regional	National	International	0
Remnant	Local	District	Regional	National	International	0
Relict	Local	District	Regional	National	International	0
Source	Local	District	Regional	National	International	0
Rarity	Local	District	Regional	National	International	0
Endangered	Local	District	Regional	National	International	0
					Subtotal:	0

**Total Points** 

ts 114

Notability Comments:

**Note**: Only trees with particular values are awarded points under the notability evaluation criteria.

**General Comments** 

Height (in metres):


.

.

- 27.8 8
- Canopy Spread (in metres): 8 GBH (Girth at Breast Height in metres):



# Picture Reference: 194b



2

# **Tree Evaluation Score Sheet**



C C	
Name of Tree:	Liriodendron tulipifira (Tulip)
Property Address:	540 Peria Road, RD 2, Matamata
Legal Description:	Sec 150 SET: MATAMATA
Assessment:	979

194

13563

#### **Condition Evaluation**

Parcel:

Existing Tree Number:

Points	3	9	15	21	27	Score
Form	Poor	Moderate	Good	Very good	Specimen	15
Occurrence	Predominant	Common	Infrequent	Rare	Very Rare	15
Vigour/Vitality	Poor	Some	Good	Very good	Excellent	15
Function	Minor	Useful	Important	Significant	Major	9
Age (years)	10+	20+	40+	80+	100+	21
					Subtotal:	75

#### **Amenity Evaluation**

Points	3	9	15	21	27	Score
Stature (m)	3 to 8	9 to 14	15 to 20	21 to 26	27+	27
Visibility (km)	0.5	1	2	4	8	9
Proximity	Forest	Parkland	Group 10+	Group3+	Solitary	15
Role	Minor	Moderate	Important	Significant	Major	21
Climate	Minor	Moderate	Important	Significant	Major	9
	<u>.</u>				Subtotal:	81

#### **Notability Evaluation**

Points	3	9	15	21	27	Score
Feature	Local	District	Regional	National	International	9
Form	Local	District	Regional	National	International	0
Age 100+	Local	District	Regional	National	International	0
Association	Local	District	Regional	National	International	0
Commemoration	Local	District	Regional	National	International	0
Remnant	Local	District	Regional	National	International	0
Relict	Local	District	Regional	National	International	0
Source	Local	District	Regional	National	International	0
Rarity	Local	District	Regional	National	International	0
Endangered	Local	District	Regional	National	International	0
					Subtotal:	9

**Total Points** 

30

22

165

**Notability Comments:** 

Note: Only trees with particular values are awarded points under the notability evaluation criteria.

**General Comments** 

- Height (in metres):
- Canopy Spread (in metres):
- GBH (Girth at Breast Height in metres): 9.12



# Picture Reference: 194a



2

# **Tree Evaluation Score Sheet**

Coronocarpus lavegatus (Karaka) 498 Peria Road, RD 2, Matamata Lot 3 DP 368092 40250
40244

195

### **Condition Evaluation**

Existing Tree Number:

Points	3	9	15	21	27	Score
Form	Poor	Moderate	Good	Very good	Specimen	9
Occurrence	Predominant	Common	Infrequent	Rare	Very Rare	15
Vigour/Vitality	Poor	Some	Good	Very good	Excellent	15
Function	Minor	Useful	Important	Significant	Major	9
Age (years)	10+	20+	40+	80+	100+	21
					Subtotal:	69

#### **Amenity Evaluation**

Points	3	9	15	21	27	Score
Stature (m)	3 to 8	9 to 14	15 to 20	21 to 26	27+	9
Visibility (km)	0.5	1	2	4	8	9
Proximity	Forest	Parkland	Group 10+	Group3+	Solitary	27
Role	Minor	Moderate	Important	Significant	Major	15
Climate	Minor	Moderate	Important	Significant	Major	3
	-	•	•	•	Subtotal:	<b>63</b>

#### **Notability Evaluation**

Points	3	9	15	21	27	Score
Feature	Local	District	Regional	National	International	0
Form	Local	District	Regional	National	International	0
Age 100+	Local	District	Regional	National	International	0
Association	Local	District	Regional	National	International	9
Commemoration	Local	District	Regional	National	International	0
Remnant	Local	District	Regional	National	International	0
Relict	Local	District	Regional	National	International	0
Source	Local	District	Regional	National	International	0
Rarity	Local	District	Regional	National	International	0
Endangered	Local	District	Regional	National	International	0
					Subtotal:	9

**Total Points** 

10.8

141

matamata

district council

niako

**Notability Comments:** 

Note: Only trees with particular values are awarded points under the notability evaluation criteria. District heritage trail site 26

**General Comments** 

Height (in metres):

- Canopy Spread (in metres): •
- GBH (Girth at Breast Height in metres): N/A too much ivy to • measure



# Picture Reference: 195





# **Tree Evaluation Score Sheet**

Existing Tree Number: 196



Name of Tree:	Dacrycarpus dacrydioides, Alectryon
excelsus, Beilschmiedia tawa	a (Kahikatea, Titoki, Tawa)
Property Address:	438 Peria Road, RD 2, Matamata
Legal Description:	Lot 23 DP 1297
Assessment:	982
Parcel:	35056

### **Condition Evaluation**

Points	3	9	15	21	27	Score
Form	Poor	Moderate	Good	Very good	Specimen	15
Occurrence	Predominant	Common	Infrequent	Rare	Very Rare	15
Vigour/Vitality	Poor	Some	Good	Very good	Excellent	15
Function	Minor	Useful	Important	Significant	Major	15
Age (years)	10+	20+	40+	80+	100+	21
					Subtotal:	81

### **Amenity Evaluation**

Points	3	9	15	21	27	Score
Stature (m)	3 to 8	9 to 14	15 to 20	21 to 26	27+	27
Visibility (km)	0.5	1	2	4	8	9
Proximity	Forest	Parkland	Group 10+	Group3+	Solitary	15
Role	Minor	Moderate	Important	Significant	Major	21
Climate	Minor	Moderate	Important	Significant	Major	15
		•			Subtotal:	87

#### **Notability Evaluation**

Points	3	9	15	21	27	Score
Feature	Local	District	Regional	National	International	0
Form	Local	District	Regional	National	International	0
Age 100+	Local	District	Regional	National	International	0
Association	Local	District	Regional	National	International	0
Commemoration	Local	District	Regional	National	International	0
Remnant	Local	District	Regional	National	International	0
Relict	Local	District	Regional	National	International	0
Source	Local	District	Regional	National	International	0
Rarity	Local	District	Regional	National	International	0
Endangered	Local	District	Regional	National	International	0
					Subtotal:	0

**Total Points** 

168

**Notability Comments:** 

**Note**: Only trees with particular values are awarded points under the notability evaluation criteria.

General	Comments

- Height (in metres): 33
- Canopy Spread (in metres): 10
- GBH (Girth at Breast Height in metres): 2.24



Picture Reference: 196



# **Tree Evaluation Score Sheet**



Existing Tree Number: 197

Name of Tree: Property Address: Legal Description:	Quercus robur (Oak) Hohaia Street, Matamata PtB: XII & XXII Twn: MATAMATA
Assessment:	2863
Parcel:	15447

### **Condition Evaluation**

Points	3	9	15	21	27	Score
Form	Poor	Moderate	Good	Very good	Specimen	15
Occurrence	Predominant	Common	Infrequent	Rare	Very Rare	9
Vigour/Vitality	Poor	Some	Good	Very good	Excellent	15
Function	Minor	Useful	Important	Significant	Major	15
Age (years)	10+	20+	40+	80+	100+	21
				-	Subtotal:	75

#### **Amenity Evaluation**

Points	3	9	15	21	27	Score
Stature (m)	3 to 8	9 to 14	15 to 20	21 to 26	27+	21
Visibility (km)	0.5	1	2	4	8	3
Proximity	Forest	Parkland	Group 10+	Group3+	Solitary	21
Role	Minor	Moderate	Important	Significant	Major	15
Climate	Minor	Moderate	Important	Significant	Major	9
	·			·	Subtotal:	69

#### **Notability Evaluation**

Points	3	9	15	21	27	Score
Feature	Local	District	Regional	National	International	0
Form	Local	District	Regional	National	International	0
Age 100+	Local	District	Regional	National	International	3
Association	Local	District	Regional	National	International	0
Commemoration	Local	District	Regional	National	International	9
Remnant	Local	District	Regional	National	International	0
Relict	Local	District	Regional	National	International	0
Source	Local	District	Regional	National	International	0
Rarity	Local	District	Regional	National	International	0
Endangered	Local	District	Regional	National	International	0
					Subtotal:	12

**Total Points** 

18.7

156

**Notability Comments:** 

Note: Only trees with particular values are awarded points under the notability evaluation criteria. Planted in 1917 to commemorate the first four locals to die at Gallipoli.

**General Comments** 

- Height (in metres):
- Canopy Spread (in metres): 26 .
- GBH (Girth at Breast Height in metres): 3.44 •



# Picture Reference: 197a





# **Tree Evaluation Score Sheet**



Existing Tree Number: 197

Name of Tree: Property Address: Legal Description:	Quercus robur (Oak) Hohaia Street, Matamata PtB: XII & XXII Twn: MATAMATA
Assessment:	2863
Parcel:	15447

### **Condition Evaluation**

Points	3	9	15	21	27	Score
Form	Poor	Moderate	Good	Very good	Specimen	15
Occurrence	Predominant	Common	Infrequent	Rare	Very Rare	9
Vigour/Vitality	Poor	Some	Good	Very good	Excellent	15
Function	Minor	Useful	Important	Significant	Major	15
Age (years)	10+	20+	40+	80+	100+	21
					Subtotal:	75

#### **Amenity Evaluation**

Points	3	9	15	21	27	Score
Stature (m)	3 to 8	9 to 14	15 to 20	21 to 26	27+	21
Visibility (km)	0.5	1	2	4	8	3
Proximity	Forest	Parkland	Group 10+	Group3+	Solitary	21
Role	Minor	Moderate	Important	Significant	Major	15
Climate	Minor	Moderate	Important	Significant	Major	9
					Subtotal:	69

#### **Notability Evaluation**

Points	3	9	15	21	27	Score
Feature	Local	District	Regional	National	International	0
Form	Local	District	Regional	National	International	0
Age 100+	Local	District	Regional	National	International	3
Association	Local	District	Regional	National	International	0
Commemoration	Local	District	Regional	National	International	9
Remnant	Local	District	Regional	National	International	0
Relict	Local	District	Regional	National	International	0
Source	Local	District	Regional	National	International	0
Rarity	Local	District	Regional	National	International	0
Endangered	Local	District	Regional	National	International	0
					Subtotal:	12

**Total Points** 

16.7

156

**Notability Comments:** 

Note: Only trees with particular values are awarded points under the notability evaluation criteria. Planted in 1917 to commemorate the first four locals to die at Gallipoli.

**General Comments** 

- Height (in metres):
- Canopy Spread (in metres): 22 .
- GBH (Girth at Breast Height in metres): 3.27 •



Picture Reference: 197b



# **Tree Evaluation Score Sheet**

5	
Name of Tree:	Dacrycarpus dacrydioides (Kahikatea)
Property Address:	434 Waharoa Road East, Waharoa
Legal Description:	Lot 1 DPS 69701
Assessment:	892
Parcel:	13476

200

### **Condition Evaluation**

Existing Tree Number:

Points	3	9	15	21	27	Score
Form	Poor	Moderate	Good	Very good	Specimen	15
Occurrence	Predominant	Common	Infrequent	Rare	Very Rare	15
Vigour/Vitality	Poor	Some	Good	Very good	Excellent	15
Function	Minor	Useful	Important	Significant	Major	15
Age (years)	10+	20+	40+	80+	100+	21
					Subtotal:	81

#### **Amenity Evaluation**

Points	3	9	15	21	27	Score
Stature (m)	3 to 8	9 to 14	15 to 20	21 to 26	27+	27
Visibility (km)	0.5	1	2	4	8	9
Proximity	Forest	Parkland	Group 10+	Group3+	Solitary	15
Role	Minor	Moderate	Important	Significant	Major	15
Climate	Minor	Moderate	Important	Significant	Major	9
	•	·			Subtotal:	75

#### **Notability Evaluation**

Points	3	9	15	21	27	Score
Feature	Local	District	Regional	National	International	0
Form	Local	District	Regional	National	International	0
Age 100+	Local	District	Regional	National	International	0
Association	Local	District	Regional	National	International	0
Commemoration	Local	District	Regional	National	International	0
Remnant	Local	District	Regional	National	International	3
Relict	Local	District	Regional	National	International	0
Source	Local	District	Regional	National	International	0
Rarity	Local	District	Regional	National	International	0
Endangered	Local	District	Regional	National	International	0
					Subtotal:	3

**Total Points** 

159

matamata

district council

niako

**Notability Comments:** 

Note: Only trees with particular values are awarded points under the notability evaluation criteria.

**General Comments** 

- Height (in metres): 28.6
- Canopy Spread (in metres): 12 •
- GBH (Girth at Breast Height in metres): 2.52 •



# Picture Reference: 200





# **Tree Evaluation Score Sheet**

Existing Tree Number:	201
-----------------------	-----



Name of Tree:	Quercus robur (Oak)
Property Address:	(immediately to North of number 49) Factory Road, Waharoa
Legal Description:	Lot 2 DP 387299
Assessment:	40495
Parcel:	40492

### **Condition Evaluation**

Points	3	9	15	21	27	Score
Form	Poor	Moderate	Good	Very good	Specimen	9
Occurrence	Predominant	Common	Infrequent	Rare	Very Rare	9
Vigour/Vitality	Poor	Some	Good	Very good	Excellent	9
Function	Minor	Useful	Important	Significant	Major	9
Age (years)	10+	20+	40+	80+	100+	21
					Subtotal:	57

#### **Amenity Evaluation**

Points	3	9	15	21	27	Score
Stature (m)	3 to 8	9 to 14	15 to 20	21 to 26	27+	27
Visibility (km)	0.5	1	2	4	8	3
Proximity	Forest	Parkland	Group 10+	Group3+	Solitary	15
Role	Minor	Moderate	Important	Significant	Major	9
Climate	Minor	Moderate	Important	Significant	Major	9
	÷	÷	·	•	Subtotal:	<b>63</b>

#### **Notability Evaluation**

Points	3	9	15	21	27	Score
Feature	Local	District	Regional	National	International	0
Form	Local	District	Regional	National	International	0
Age 100+	Local	District	Regional	National	International	0
Association	Local	District	Regional	National	International	0
Commemoration	Local	District	Regional	National	International	0
Remnant	Local	District	Regional	National	International	0
Relict	Local	District	Regional	National	International	0
Source	Local	District	Regional	National	International	0
Rarity	Local	District	Regional	National	International	0
Endangered	Local	District	Regional	National	International	0
					Subtotal:	0

**Total Points** 

28.7

120

**Notability Comments:** 

Note: Only trees with particular values are awarded points under the notability evaluation criteria.

**General Comments** 

- Height (in metres):
- Canopy Spread (in metres): 15 •
- GBH (Girth at Breast Height in metres): 2.77

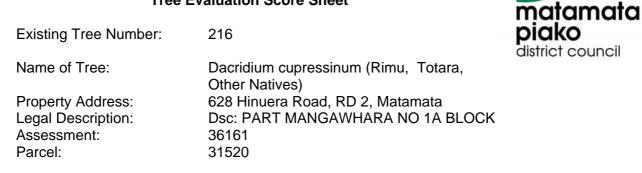


# Picture Reference: 201





# **Tree Evaluation Score Sheet**



### **Condition Evaluation**

Points	3	9	15	21	27	Score
Form	Poor	Moderate	Good	Very good	Specimen	9
Occurrence	Predominant	Common	Infrequent	Rare	Very Rare	9
Vigour/Vitality	Poor	Some	Good	Very good	Excellent	15
Function	Minor	Useful	Important	Significant	Major	15
Age (years)	10+	20+	40+	80+	100+	15
					Subtotal:	<b>63</b>

#### **Amenity Evaluation**

Points	3	9	15	21	27	Score
Stature (m)	3 to 8	9 to 14	15 to 20	21 to 26	27+	27
Visibility (km)	0.5	1	2	4	8	9
Proximity	Forest	Parkland	Group 10+	Group3+	Solitary	15
Role	Minor	Moderate	Important	Significant	Major	15
Climate	Minor	Moderate	Important	Significant	Major	9
				·	Subtotal:	75

#### **Notability Evaluation**

Points	3	9	15	21	27	Score
Feature	Local	District	Regional	National	International	0
Form	Local	District	Regional	National	International	0
Age 100+	Local	District	Regional	National	International	0
Association	Local	District	Regional	National	International	0
Commemoration	Local	District	Regional	National	International	0
Remnant	Local	District	Regional	National	International	0
Relict	Local	District	Regional	National	International	0
Source	Local	District	Regional	National	International	0
Rarity	Local	District	Regional	National	International	0
Endangered	Local	District	Regional	National	International	0
					Subtotal:	0

**Total Points** 

138

**Notability Comments:** 

**Note**: Only trees with particular values are awarded points under the notability evaluation criteria.

General Comments	٠	Height (ir
	•	Canopy S

Height (in metres):22.9Canopy Spread (in metres):10

• GBH (Girth at Breast Height in metres): 2.63



# Picture Reference: 216





# **Tree Evaluation Score Sheet**

Existing Tree Number: 2	33
Property Address:1Legal Description:LAssessment:8	Platanus hispanica (Plane) 43 Station Road, RD 2, Matamata ot 1 DPS 14362 336 3420

### **Condition Evaluation**

Points	3	9	15	21	27	Score
Form	Poor	Moderate	Good	Very good	Specimen	15
Occurrence	Predominant	Common	Infrequent	Rare	Very Rare	9
Vigour/Vitality	Poor	Some	Good	Very good	Excellent	15
Function	Minor	Useful	Important	Significant	Major	9
Age (years)	10+	20+	40+	80+	100+	15
					Subtotal:	63

#### **Amenity Evaluation**

Points	3	9	15	21	27	Score
Stature (m)	3 to 8	9 to 14	15 to 20	21 to 26	27+	15
Visibility (km)	0.5	1	2	4	8	9
Proximity	Forest	Parkland	Group 10+	Group3+	Solitary	21
Role	Minor	Moderate	Important	Significant	Major	3
Climate	Minor	Moderate	Important	Significant	Major	9
	•			•	Subtotal:	57

#### **Notability Evaluation**

Points	3	9	15	21	27	Score
Feature	Local	District	Regional	National	International	0
Form	Local	District	Regional	National	International	0
Age 100+	Local	District	Regional	National	International	0
Association	Local	District	Regional	National	International	0
Commemoration	Local	District	Regional	National	International	0
Remnant	Local	District	Regional	National	International	0
Relict	Local	District	Regional	National	International	0
Source	Local	District	Regional	National	International	0
Rarity	Local	District	Regional	National	International	0
Endangered	Local	District	Regional	National	International	0
					Subtotal:	0

**Total Points** 

20

20

120

**Notability Comments:** 

Note: Only trees with particular values are awarded points under the notability evaluation criteria.

**General Comments** 

- Height (in metres):
- Canopy Spread (in metres): .
- GBH (Girth at Breast Height in metres): 2.94 •



# **Tree Evaluation Score Sheet**

Existing Tree Number: 2	33
Property Address:1Legal Description:LAssessment:8	Platanus hispanica (Plane) 43 Station Road, RD 2, Matamata ot 1 DPS 14362 336 3420

### **Condition Evaluation**

Points	3	9	15	21	27	Score
Form	Poor	Moderate	Good	Very good	Specimen	15
Occurrence	Predominant	Common	Infrequent	Rare	Very Rare	9
Vigour/Vitality	Poor	Some	Good	Very good	Excellent	15
Function	Minor	Useful	Important	Significant	Major	9
Age (years)	10+	20+	40+	80+	100+	15
					Subtotal:	63

#### **Amenity Evaluation**

Points	3	9	15	21	27	Score
Stature (m)	3 to 8	9 to 14	15 to 20	21 to 26	27+	15
Visibility (km)	0.5	1	2	4	8	9
Proximity	Forest	Parkland	Group 10+	Group3+	Solitary	21
Role	Minor	Moderate	Important	Significant	Major	3
Climate	Minor	Moderate	Important	Significant	Major	9
	•	·			Subtotal:	57

#### **Notability Evaluation**

Points	3	9	15	21	27	Score
Feature	Local	District	Regional	National	International	0
Form	Local	District	Regional	National	International	0
Age 100+	Local	District	Regional	National	International	0
Association	Local	District	Regional	National	International	0
Commemoration	Local	District	Regional	National	International	0
Remnant	Local	District	Regional	National	International	0
Relict	Local	District	Regional	National	International	0
Source	Local	District	Regional	National	International	0
Rarity	Local	District	Regional	National	International	0
Endangered	Local	District	Regional	National	International	0
					Subtotal:	0

**Total Points** 

120

**Notability Comments:** 

Note: Only trees with particular values are awarded points under the notability evaluation criteria.

**General Comments** 

- Height (in metres): 19.8
- Canopy Spread (in metres): 16 .
- GBH (Girth at Breast Height in metres): 3.4 •





# **Tree Evaluation Score Sheet**

Existing Tree Number:	233
Name of Tree:	Salix babalonica (Willow)
Property Address:	143 Station Road, RD 2, Matamata
Legal Description:	Lot 1 DPS 14362
Assessment:	836
Parcel:	13420

### **Condition Evaluation**

Points	3	9	15	21	27	Score
Form	Poor	Moderate	Good	Very good	Specimen	15
Occurrence	Predominant	Common	Infrequent	Rare	Very Rare	9
Vigour/Vitality	Poor	Some	Good	Very good	Excellent	15
Function	Minor	Useful	Important	Significant	Major	9
Age (years)	10+	20+	40+	80+	100+	15
					Subtotal:	63

#### **Amenity Evaluation**

Points	3	9	15	21	27	Score
Stature (m)	3 to 8	9 to 14	15 to 20	21 to 26	27+	15
Visibility (km)	0.5	1	2	4	8	9
Proximity	Forest	Parkland	Group 10+	Group3+	Solitary	21
Role	Minor	Moderate	Important	Significant	Major	3
Climate	Minor	Moderate	Important	Significant	Major	9
	•			•	Subtotal:	57

#### **Notability Evaluation**

Points	3	9	15	21	27	Score
Feature	Local	District	Regional	National	International	0
Form	Local	District	Regional	National	International	0
Age 100+	Local	District	Regional	National	International	0
Association	Local	District	Regional	National	International	0
Commemoration	Local	District	Regional	National	International	0
Remnant	Local	District	Regional	National	International	0
Relict	Local	District	Regional	National	International	0
Source	Local	District	Regional	National	International	0
Rarity	Local	District	Regional	National	International	0
Endangered	Local	District	Regional	National	International	0
					Subtotal:	0

**Total Points** 

15

120

**Notability Comments:** 

Note: Only trees with particular values are awarded points under the notability evaluation criteria.

**General Comments** 

- Height (in metres):
- Canopy Spread (in metres): 16 .
- GBH (Girth at Breast Height in metres): 2.7 •





# **Tree Evaluation Score Sheet**

Existing Tree Number:	234
-----------------------	-----

Name of Tree:	Quercus palustris (Oak)
Property Address:	127 Station Road, Matamata
Legal Description:	Lot 1 DPS 65481
Assessment:	12468
Parcel:	25052

### **Condition Evaluation**

Points	3	9	15	21	27	Score
Form	Poor	Moderate	Good	Very good	Specimen	15
Occurrence	Predominant	Common	Infrequent	Rare	Very Rare	9
Vigour/Vitality	Poor	Some	Good	Very good	Excellent	15
Function	Minor	Useful	Important	Significant	Major	9
Age (years)	10+	20+	40+	80+	100+	15
					Subtotal:	63

#### **Amenity Evaluation**

Points	3	9	15	21	27	Score
Stature (m)	3 to 8	9 to 14	15 to 20	21 to 26	27+	21
Visibility (km)	0.5	1	2	4	8	3
Proximity	Forest	Parkland	Group 10+	Group3+	Solitary	21
Role	Minor	Moderate	Important	Significant	Major	15
Climate	Minor	Moderate	Important	Significant	Major	3
		•	•		Subtotal:	63

Subtotal:

#### **Notability Evaluation**

Points	3	9	15	21	27	Score
Feature	Local	District	Regional	National	International	0
Form	Local	District	Regional	National	International	0
Age 100+	Local	District	Regional	National	International	0
Association	Local	District	Regional	National	International	0
Commemoration	Local	District	Regional	National	International	0
Remnant	Local	District	Regional	National	International	0
Relict	Local	District	Regional	National	International	0
Source	Local	District	Regional	National	International	0
Rarity	Local	District	Regional	National	International	0
Endangered	Local	District	Regional	National	International	0
					Subtotal:	0

**Total Points** 

14.3

126

matamata

district council

piako

**Notability Comments:** 

Note: Only trees with particular values are awarded points under the notability evaluation criteria.

**General Comments** 

- Height (in metres):
- Canopy Spread (in metres): 21 •
- GBH (Girth at Breast Height in metres): 3.22



# **Tree Evaluation Score Sheet**

5	
Name of Tree:	Quercus palustris (Pin Oak)
Property Address:	16 Jellicoe Road, Matamata
Legal Description:	Lot 2 DP 471184
Assessment:	42960
Parcel:	49393

236

### **Condition Evaluation**

Existing Tree Number:

Points	3	9	15	21	27	Score
Form	Poor	Moderate	Good	Very good	Specimen	15
Occurrence	Predominant	Common	Infrequent	Rare	Very Rare	9
Vigour/Vitality	Poor	Some	Good	Very good	Excellent	15
Function	Minor	Useful	Important	Significant	Major	9
Age (years)	10+	20+	40+	80+	100+	15
			-		Subtotal:	63

#### **Amenity Evaluation**

Points	3	9	15	21	27	Score
Stature (m)	3 to 8	9 to 14	15 to 20	21 to 26	27+	15
Visibility (km)	0.5	1	2	4	8	3
Proximity	Forest	Parkland	Group 10+	Group3+	Solitary	21
Role	Minor	Moderate	Important	Significant	Major	9
Climate	Minor	Moderate	Important	Significant	Major	3
					Subtotal:	51

#### **Notability Evaluation**

Points	3	9	15	21	27	Score
Feature	Local	District	Regional	National	International	0
Form	Local	District	Regional	National	International	0
Age 100+	Local	District	Regional	National	International	0
Association	Local	District	Regional	National	International	0
Commemoration	Local	District	Regional	National	International	0
Remnant	Local	District	Regional	National	International	0
Relict	Local	District	Regional	National	International	0
Source	Local	District	Regional	National	International	0
Rarity	Local	District	Regional	National	International	0
Endangered	Local	District	Regional	National	International	0
					Subtotal:	0

**Total Points** 

18.5

114

matamata

district council

piako

**Notability Comments:** 


Note: Only trees with particular values are awarded points under the notability evaluation criteria.

**General Comments** 

- Height (in metres):
- Canopy Spread (in metres): 12 •
- GBH (Girth at Breast Height in metres): 2.54 •



Picture Reference: 236a



2

# **Tree Evaluation Score Sheet**

Existing Tree Number:	236
Name of Tree:	Quercus palustris (Pin Oak)
Property Address:	16 Jellicoe Road, Matamata
Legal Description:	Lot 2 DP 471184
Assessment:	42960
Parcel:	49393

### **Condition Evaluation**

Points	3	9	15	21	27	Score
Form	Poor	Moderate	Good	Very good	Specimen	15
Occurrence	Predominant	Common	Infrequent	Rare	Very Rare	9
Vigour/Vitality	Poor	Some	Good	Very good	Excellent	15
Function	Minor	Useful	Important	Significant	Major	9
Age (years)	10+	20+	40+	80+	100+	15
			-		Subtotal:	63

#### **Amenity Evaluation**

Points	3	9	15	21	27	Score
Stature (m)	3 to 8	9 to 14	15 to 20	21 to 26	27+	15
Visibility (km)	0.5	1	2	4	8	3
Proximity	Forest	Parkland	Group 10+	Group3+	Solitary	21
Role	Minor	Moderate	Important	Significant	Major	9
Climate	Minor	Moderate	Important	Significant	Major	3
					Subtotal:	51

#### **Notability Evaluation**

Points	3	9	15	21	27	Score
Feature	Local	District	Regional	National	International	0
Form	Local	District	Regional	National	International	0
Age 100+	Local	District	Regional	National	International	0
Association	Local	District	Regional	National	International	0
Commemoration	Local	District	Regional	National	International	0
Remnant	Local	District	Regional	National	International	0
Relict	Local	District	Regional	National	International	0
Source	Local	District	Regional	National	International	0
Rarity	Local	District	Regional	National	International	0
Endangered	Local	District	Regional	National	International	0
					Subtotal:	0

**Total Points** 

19.4

114

**Notability Comments:** 

Note: Only trees with particular values are awarded points under the notability evaluation criteria.

**General Comments** 

•

- Height (in metres):
  - Canopy Spread (in metres): 14
- GBH (Girth at Breast Height in metres): 2.5 •





Picture Reference: 236b



2

# **Tree Evaluation Score Sheet**

5	
Name of Tree:	Quercus palustris (Pin Oak)
Property Address:	16 Jellicoe Road, Matamata
Legal Description:	Lot 2 DP 471184
Assessment:	42960
Parcel:	49393

236

### **Condition Evaluation**

Existing Tree Number:

Points	3	9	15	21	27	Score
Form	Poor	Moderate	Good	Very good	Specimen	15
Occurrence	Predominant	Common	Infrequent	Rare	Very Rare	9
Vigour/Vitality	Poor	Some	Good	Very good	Excellent	15
Function	Minor	Useful	Important	Significant	Major	9
Age (years)	10+	20+	40+	80+	100+	15
					Subtotal:	63

#### **Amenity Evaluation**

Points	3	9	15	21	27	Score
Stature (m)	3 to 8	9 to 14	15 to 20	21 to 26	27+	15
Visibility (km)	0.5	1	2	4	8	3
Proximity	Forest	Parkland	Group 10+	Group3+	Solitary	21
Role	Minor	Moderate	Important	Significant	Major	9
Climate	Minor	Moderate	Important	Significant	Major	3
					Subtotal:	51

#### **Notability Evaluation**

Points	3	9	15	21	27	Score
Feature	Local	District	Regional	National	International	0
Form	Local	District	Regional	National	International	0
Age 100+	Local	District	Regional	National	International	0
Association	Local	District	Regional	National	International	0
Commemoration	Local	District	Regional	National	International	0
Remnant	Local	District	Regional	National	International	0
Relict	Local	District	Regional	National	International	0
Source	Local	District	Regional	National	International	0
Rarity	Local	District	Regional	National	International	0
Endangered	Local	District	Regional	National	International	0
					Subtotal:	0

**Total Points** 

114

matamata

district council

niako

**Notability Comments:** 

Note: Only trees with particular values are awarded points under the notability evaluation criteria.

**General Comments** 

- Height (in metres): 16.8
- Canopy Spread (in metres): 18 •
- GBH (Girth at Breast Height in metres): 2.36 •



Picture Reference: 236c



2

# **Tree Evaluation Score Sheet**

Existing	Tree Number:	237
----------	--------------	-----

Name of Tree:	Quercus robur (Oak)
Property Address:	14 Beatty Road, Matamata
Legal Description:	Lot 1 DP 464394
Assessment:	42849
Parcel:	49053

### **Condition Evaluation**

Points	3	9	15	21	27	Score
Form	Poor	Moderate	Good	Very good	Specimen	9
Occurrence	Predominant	Common	Infrequent	Rare	Very Rare	9
Vigour/Vitality	Poor	Some	Good	Very good	Excellent	15
Function	Minor	Useful	Important	Significant	Major	9
Age (years)	10+	20+	40+	80+	100+	15
					Subtotal:	57

#### **Amenity Evaluation**

Points	3	9	15	21	27	Score
Stature (m)	3 to 8	9 to 14	15 to 20	21 to 26	27+	15
Visibility (km)	0.5	1	2	4	8	9
Proximity	Forest	Parkland	Group 10+	Group3+	Solitary	21
Role	Minor	Moderate	Important	Significant	Major	9
Climate	Minor	Moderate	Important	Significant	Major	9
			•		Subtotal:	<mark>63</mark>

#### **Notability Evaluation**

Points	3	9	15	21	27	Score
Feature	Local	District	Regional	National	International	0
Form	Local	District	Regional	National	International	0
Age 100+	Local	District	Regional	National	International	0
Association	Local	District	Regional	National	International	0
Commemoration	Local	District	Regional	National	International	0
Remnant	Local	District	Regional	National	International	0
Relict	Local	District	Regional	National	International	0
Source	Local	District	Regional	National	International	0
Rarity	Local	District	Regional	National	International	0
Endangered	Local	District	Regional	National	International	0
					Subtotal:	0

**Total Points** 

20.22

120

matamata

district council

piako

**Notability Comments:** 

Note: Only trees with particular values are awarded points under the notability evaluation criteria.

**General Comments** 

•

- Height (in metres):
  - Canopy Spread (in metres): 14
- GBH (Girth at Breast Height in metres): 3.3



# Picture Reference: 237



2

## **Tree Evaluation Score Sheet**

15948

Existing	Tree	Number:	241
----------	------	---------	-----



#### **Condition Evaluation**

Name of Tree:

Parcel:

Property Address:

Legal Description: Assessment:

Points	3	9	15	21	27	Score
Form	Poor	Moderate	Good	Very good	Specimen	15
Occurrence	Predominant	Common	Infrequent	Rare	Very Rare	15
Vigour/Vitality	Poor	Some	Good	Very good	Excellent	15
Function	Minor	Useful	Important	Significant	Major	9
Age (years)	10+	20+	40+	80+	100+	15
					Subtotal:	69

#### **Amenity Evaluation**

Points	3	9	15	21	27	Score
Stature (m)	3 to 8	9 to 14	15 to 20	21 to 26	27+	15
Visibility (km)	0.5	1	2	4	8	9
Proximity	Forest	Parkland	Group 10+	Group3+	Solitary	15
Role	Minor	Moderate	Important	Significant	Major	15
Climate	Minor	Moderate	Important	Significant	Major	9
	-	•	•	•	Subtotal:	<mark>63</mark>

## Notability Evaluation

Points	3	9	15	21	27	Score
Feature	Local	District	Regional	National	International	0
Form	Local	District	Regional	National	International	0
Age 100+	Local	District	Regional	National	International	0
Association	Local	District	Regional	National	International	0
Commemoration	Local	District	Regional	National	International	0
Remnant	Local	District	Regional	National	International	0
Relict	Local	District	Regional	National	International	0
Source	Local	District	Regional	National	International	0
Rarity	Local	District	Regional	National	International	0
Endangered	Local	District	Regional	National	International	0
					Subtotal:	0

**Total Points** 

17.8

132

Notability Comments:

**Note**: Only trees with particular values are awarded points under the notability evaluation criteria.

**General Comments** 

- Height (in metres):
- Canopy Spread (in metres): 17
- GBH (Girth at Breast Height in metres): 3.74







## **Tree Evaluation Score Sheet**

Existing Tree Number:	242
Name of Tree:	Quercus robur (English Oak)
Property Address:	2 Tower Road, Matamata
Legal Description:	Lot 26 DP 14540
Assessment:	2738
Parcel:	15322

~ . .

### **Condition Evaluation**

. ..

-

...

Points	3	9	15	21	27	Score
Form	Poor	Moderate	Good	Very good	Specimen	15
Occurrence	Predominant	Common	Infrequent	Rare	Very Rare	9
Vigour/Vitality	Poor	Some	Good	Very good	Excellent	15
Function	Minor	Useful	Important	Significant	Major	9
Age (years)	10+	20+	40+	80+	100+	21
					Subtotal:	69

#### **Amenity Evaluation**

Points	3	9	15	21	27	Score
Stature (m)	3 to 8	9 to 14	15 to 20	21 to 26	27+	21
Visibility (km)	0.5	1	2	4	8	3
Proximity	Forest	Parkland	Group 10+	Group3+	Solitary	21
Role	Minor	Moderate	Important	Significant	Major	15
Climate	Minor	Moderate	Important	Significant	Major	9
	-	•	•	•	Subtotal:	<mark>69</mark>

#### **Notability Evaluation**

Points	3	9	15	21	27	Score
Feature	Local	District	Regional	National	International	0
Form	Local	District	Regional	National	International	0
Age 100+	Local	District	Regional	National	International	0
Association	Local	District	Regional	National	International	0
Commemoration	Local	District	Regional	National	International	0
Remnant	Local	District	Regional	National	International	0
Relict	Local	District	Regional	National	International	0
Source	Local	District	Regional	National	International	0
Rarity	Local	District	Regional	National	International	0
Endangered	Local	District	Regional	National	International	0
					Subtotal:	0

**Total Points** 

138

**Notability Comments:** 

Note: Only trees with particular values are awarded points under the notability evaluation criteria.

**General Comments** 

•

- Height (in metres): 19.81
- Canopy Spread (in metres): 25
- GBH (Girth at Breast Height in metres): 4.1 •











## **Tree Evaluation Score Sheet**

Existing Tree Number:	243
Name of Tree: Cypress)	Chamaecyparis Pisifera (Sawara
Property Address: Legal Description: Assessment: Parcel:	8 Hohaia Street, Matamata Sec 2 Blk XI Twn: MATAMATA 2802 30848

## **Condition Evaluation**

Points	3	9	15	21	27	Score
Form	Poor	Moderate	Good	Very good	Specimen	15
Occurrence	Predominant	Common	Infrequent	Rare	Very Rare	15
Vigour/Vitality	Poor	Some	Good	Very good	Excellent	15
Function	Minor	Useful	Important	Significant	Major	3
Age (years)	10+	20+	40+	80+	100+	21
					Subtotal:	69

## **Amenity Evaluation**

Points	3	9	15	21	27	Score
Stature (m)	3 to 8	9 to 14	15 to 20	21 to 26	27+	21
Visibility (km)	0.5	1	2	4	8	3
Proximity	Forest	Parkland	Group 10+	Group3+	Solitary	21
Role	Minor	Moderate	Important	Significant	Major	9
Climate	Minor	Moderate	Important	Significant	Major	3
					Subtotal:	57

#### **Notability Evaluation**

Points	3	9	15	21	27	Score
Feature	Local	District	Regional	National	International	0
Form	Local	District	Regional	National	International	0
Age 100+	Local	District	Regional	National	International	0
Association	Local	District	Regional	National	International	0
Commemoration	Local	District	Regional	National	International	0
Remnant	Local	District	Regional	National	International	0
Relict	Local	District	Regional	National	International	0
Source	Local	District	Regional	National	International	0
Rarity	Local	District	Regional	National	International	0
Endangered	Local	District	Regional	National	International	0
					Subtotal:	0

**Total Points** 

126

**Notability Comments:** 

**Note**: Only trees with particular values are awarded points under the notability evaluation criteria.

General Comments	•	H
	•	C

Height (in metres):21.3Canopy Spread (in metres):10

• GBH (Girth at Breast Height in metres): 3.68







## **Tree Evaluation Score Sheet**

Existing Tree Number:	244
Name of Tree:	Ulmus procera (English Elm)
Property Address:	10 York Place, Matamata
Legal Description:	Lot 20 DPS 7582
Assessment:	2115
Parcel:	14699

### **Condition Evaluation**

Points	3	9	15	21	27	Score
Form	Poor	Moderate	Good	Very good	Specimen	9
Occurrence	Predominant	Common	Infrequent	Rare	Very Rare	15
Vigour/Vitality	Poor	Some	Good	Very good	Excellent	15
Function	Minor	Useful	Important	Significant	Major	9
Age (years)	10+	20+	40+	80+	100+	15
					Subtotal:	63

#### **Amenity Evaluation**

Points	3	9	15	21	27	Score
Stature (m)	3 to 8	9 to 14	15 to 20	21 to 26	27+	15
Visibility (km)	0.5	1	2	4	8	3
Proximity	Forest	Parkland	Group 10+	Group3+	Solitary	21
Role	Minor	Moderate	Important	Significant	Major	15
Climate	Minor	Moderate	Important	Significant	Major	9
	•	•	•	•	Subtotal:	<mark>63</mark>

### **Notability Evaluation**

Points	3	9	15	21	27	Score
Feature	Local	District	Regional	National	International	0
Form	Local	District	Regional	National	International	0
Age 100+	Local	District	Regional	National	International	0
Association	Local	District	Regional	National	International	0
Commemoration	Local	District	Regional	National	International	0
Remnant	Local	District	Regional	National	International	0
Relict	Local	District	Regional	National	International	0
Source	Local	District	Regional	National	International	0
Rarity	Local	District	Regional	National	International	0
Endangered	Local	District	Regional	National	International	0
					Subtotal:	0

**Total Points** 

126

**Notability Comments:** 

Note: Only trees with particular values are awarded points under the notability evaluation criteria.

**General Comments** 

.

- 13.3 Height (in metres):
- Canopy Spread (in metres): 17 .
- GBH (Girth at Breast Height in metres): 3.39 •









## **Tree Evaluation Score Sheet**



Existing	Tree	Number:	245
----------	------	---------	-----

Name of Tree:	Dacridium cupressinum (Rimu)
Property Address:	15 Waharoa Road East, Matamata
Legal Description:	Lot 6 DP 20193
Assessment:	34128
Parcel:	30817

## **Condition Evaluation**

Points	3	9	15	21	27	Score
Form	Poor	Moderate	Good	Very good	Specimen	15
Occurrence	Predominant	Common	Infrequent	Rare	Very Rare	15
Vigour/Vitality	Poor	Some	Good	Very good	Excellent	15
Function	Minor	Useful	Important	Significant	Major	9
Age (years)	10+	20+	40+	80+	100+	15
					Subtotal:	<b>69</b>

### **Amenity Evaluation**

Points	3	9	15	21	27	Score
Stature (m)	3 to 8	9 to 14	15 to 20	21 to 26	27+	15
Visibility (km)	0.5	1	2	4	8	3
Proximity	Forest	Parkland	Group 10+	Group3+	Solitary	15
Role	Minor	Moderate	Important	Significant	Major	9
Climate	Minor	Moderate	Important	Significant	Major	9
					Subtotal:	51

## **Notability Evaluation**

Points	3	9	15	21	27	Score
Feature	Local	District	Regional	National	International	0
Form	Local	District	Regional	National	International	0
Age 100+	Local	District	Regional	National	International	0
Association	Local	District	Regional	National	International	0
Commemoration	Local	District	Regional	National	International	0
Remnant	Local	District	Regional	National	International	0
Relict	Local	District	Regional	National	International	0
Source	Local	District	Regional	National	International	0
Rarity	Local	District	Regional	National	International	0
Endangered	Local	District	Regional	National	International	0
					Subtotal:	0

**Total Points** 

16.8

120

Notability Comments:

**Note**: Only trees with particular values are awarded points under the notability evaluation criteria.

**General Comments** 

- Height (in metres):
- Canopy Spread (in metres): 12
- GBH (Girth at Breast Height in metres): 2.9





## **Tree Evaluation Score Sheet**



Existing	Tree	Number:	246
----------	------	---------	-----

Name of Tree: Property Address:	Ascelus hippocastenia (Horse Chestnut) 18 Elizabeth Street, Matamata
Legal Description:	Lot 2 DPS 78614
Assessment:	43003
Parcel:	16094

## **Condition Evaluation**

Points	3	9	15	21	27	Score
Form	Poor	Moderate	Good	Very good	Specimen	9
Occurrence	Predominant	Common	Infrequent	Rare	Very Rare	15
Vigour/Vitality	Poor	Some	Good	Very good	Excellent	15
Function	Minor	Useful	Important	Significant	Major	9
Age (years)	10+	20+	40+	80+	100+	21
					Subtotal:	69

### **Amenity Evaluation**

Points	3	9	15	21	27	Score
Stature (m)	3 to 8	9 to 14	15 to 20	21 to 26	27+	15
Visibility (km)	0.5	1	2	4	8	3
Proximity	Forest	Parkland	Group 10+	Group3+	Solitary	15
Role	Minor	Moderate	Important	Significant	Major	15
Climate	Minor	Moderate	Important	Significant	Major	9
	•	•		•	Subtotal:	57

Subtotal:

### **Notability Evaluation**

Points	3	9	15	21	27	Score
Feature	Local	District	Regional	National	International	3
Form	Local	District	Regional	National	International	0
Age 100+	Local	District	Regional	National	International	0
Association	Local	District	Regional	National	International	0
Commemoration	Local	District	Regional	National	International	0
Remnant	Local	District	Regional	National	International	0
Relict	Local	District	Regional	National	International	0
Source	Local	District	Regional	National	International	0
Rarity	Local	District	Regional	National	International	0
Endangered	Local	District	Regional	National	International	0
					Subtotal:	3

**Total Points** 

18

129

**Notability Comments:** 

Note: Only trees with particular values are awarded points under the notability evaluation criteria.

**General Comments** 

Height (in metres):

•

- Canopy Spread (in metres): 20
- GBH (Girth at Breast Height in metres): 6.42 @ 300mm



## **Tree Evaluation Score Sheet**

Existing	Tree	Number:	247
----------	------	---------	-----

Name of Tree:	Juglands regia (Walnut)
Property Address:	18 Elizabeth Street, Matamata
Legal Description:	Lot 2 DPS 78614
Assessment:	43003
Parcel:	16094

### **Condition Evaluation**

Points	3	9	15	21	27	Score
Form	Poor	Moderate	Good	Very good	Specimen	15
Occurrence	Predominant	Common	Infrequent	Rare	Very Rare	9
Vigour/Vitality	Poor	Some	Good	Very good	Excellent	15
Function	Minor	Useful	Important	Significant	Major	9
Age (years)	10+	20+	40+	80+	100+	15
					Subtotal:	<b>63</b>

#### **Amenity Evaluation**

Points	3	9	15	21	27	Score
Stature (m)	3 to 8	9 to 14	15 to 20	21 to 26	27+	9
Visibility (km)	0.5	1	2	4	8	3
Proximity	Forest	Parkland	Group 10+	Group3+	Solitary	15
Role	Minor	Moderate	Important	Significant	Major	9
Climate	Minor	Moderate	Important	Significant	Major	3
	•	•		•	Subtotal:	39

### **Notability Evaluation**

Points	3	9	15	21	27	Score
Feature	Local	District	Regional	National	International	0
Form	Local	District	Regional	National	International	0
Age 100+	Local	District	Regional	National	International	0
Association	Local	District	Regional	National	International	0
Commemoration	Local	District	Regional	National	International	0
Remnant	Local	District	Regional	National	International	0
Relict	Local	District	Regional	National	International	0
Source	Local	District	Regional	National	International	0
Rarity	Local	District	Regional	National	International	0
Endangered	Local	District	Regional	National	International	0
					Subtotal:	0

**Total Points** 

102

**Notability Comments:** 

Note: Only trees with particular values are awarded points under the notability evaluation criteria.

**General Comments** 

.

- Height (in metres): 10.8
- Canopy Spread (in metres): 14 .
- GBH (Girth at Breast Height in metres): 2.2





matamata piako district council

## **Tree Evaluation Score Sheet**



Existing Tree Number: 248

Name of Tree: Property Address:	Fagus sylvatica purperea (Copper Beech) 26 Western Street, Matamata
Legal Description:	Lot 62 DP 13191
Assessment:	11921
Parcel:	38386

### **Condition Evaluation**

Points	3	9	15	21	27	Score
Form	Poor	Moderate	Good	Very good	Specimen	15
Occurrence	Predominant	Common	Infrequent	Rare	Very Rare	15
Vigour/Vitality	Poor	Some	Good	Very good	Excellent	15
Function	Minor	Useful	Important	Significant	Major	9
Age (years)	10+	20+	40+	80+	100+	21
					Subtotal:	75

#### **Amenity Evaluation**

Points	3	9	15	21	27	Score
Stature (m)	3 to 8	9 to 14	15 to 20	21 to 26	27+	21
Visibility (km)	0.5	1	2	4	8	9
Proximity	Forest	Parkland	Group 10+	Group3+	Solitary	21
Role	Minor	Moderate	Important	Significant	Major	21
Climate	Minor	Moderate	Important	Significant	Major	9
	•				Subtotal:	81

Subtotal:

### **Notability Evaluation**

Points	3	9	15	21	27	Score
Feature	Local	District	Regional	National	International	0
Form	Local	District	Regional	National	International	0
Age 100+	Local	District	Regional	National	International	0
Association	Local	District	Regional	National	International	0
Commemoration	Local	District	Regional	National	International	0
Remnant	Local	District	Regional	National	International	0
Relict	Local	District	Regional	National	International	0
Source	Local	District	Regional	National	International	0
Rarity	Local	District	Regional	National	International	0
Endangered	Local	District	Regional	National	International	0
					Subtotal:	0

**Total Points** 

21

156

**Notability Comments:** 

Note: Only trees with particular values are awarded points under the notability evaluation criteria.

**General Comments** 

Height (in metres):

•

- Canopy Spread (in metres): 21
- GBH (Girth at Breast Height in metres): 3.71 •





## **Tree Evaluation Score Sheet**

Existing Tree Number:	249
Name of Tree:	Liriodendron tulipifra (Tulip Tree)
Property Address:	35 Elizabeth Street, Matamata
Legal Description:	Lot 81 DP 13191
Assessment:	3477
Parcel:	16061

## **Condition Evaluation**

Points	3	9	15	21	27	Score
Form	Poor	Moderate	Good	Very good	Specimen	15
Occurrence	Predominant	Common	Infrequent	Rare	Very Rare	15
Vigour/Vitality	Poor	Some	Good	Very good	Excellent	15
Function	Minor	Useful	Important	Significant	Major	9
Age (years)	10+	20+	40+	80+	100+	15
					Subtotal:	<b>69</b>

#### **Amenity Evaluation**

Points	3	9	15	21	27	Score
Stature (m)	3 to 8	9 to 14	15 to 20	21 to 26	27+	21
Visibility (km)	0.5	1	2	4	8	9
Proximity	Forest	Parkland	Group 10+	Group3+	Solitary	21
Role	Minor	Moderate	Important	Significant	Major	15
Climate	Minor	Moderate	Important	Significant	Major	9
				·	Subtotal:	75

### **Notability Evaluation**

Points	3	9	15	21	27	Score
Feature	Local	District	Regional	National	International	0
Form	Local	District	Regional	National	International	0
Age 100+	Local	District	Regional	National	International	0
Association	Local	District	Regional	National	International	0
Commemoration	Local	District	Regional	National	International	0
Remnant	Local	District	Regional	National	International	0
Relict	Local	District	Regional	National	International	0
Source	Local	District	Regional	National	International	0
Rarity	Local	District	Regional	National	International	0
Endangered	Local	District	Regional	National	International	0
					Subtotal:	0

**Total Points** 

26.6

144

matamata

district council

piako

**Notability Comments:** 

Note: Only trees with particular values are awarded points under the notability evaluation criteria.

**General Comments** 

.

- Height (in metres):
- Canopy Spread (in metres): 20 .
- GBH (Girth at Breast Height in metres): 4.78 •





## **Tree Evaluation Score Sheet**



Existing Tree Number:	250
-----------------------	-----

Name of Tree:	Fagus sylvatica (Beech)
Property Address:	40 Tamihana Street, Matamata
Legal Description:	Lot 1 DPS 12681
Assessment:	2907
Parcel:	15491

### **Condition Evaluation**

Points	3	9	15	21	27	Score
Form	Poor	Moderate	Good	Very good	Specimen	15
Occurrence	Predominant	Common	Infrequent	Rare	Very Rare	15
Vigour/Vitality	Poor	Some	Good	Very good	Excellent	15
Function	Minor	Useful	Important	Significant	Major	9
Age (years)	10+	20+	40+	80+	100+	15
					Subtotal:	69

#### **Amenity Evaluation**

Points	3	9	15	21	27	Score
Stature (m)	3 to 8	9 to 14	15 to 20	21 to 26	27+	21
Visibility (km)	0.5	1	2	4	8	9
Proximity	Forest	Parkland	Group 10+	Group3+	Solitary	21
Role	Minor	Moderate	Important	Significant	Major	9
Climate	Minor	Moderate	Important	Significant	Major	9
	•			•	Subtotal:	<b>69</b>

### **Notability Evaluation**

Points	3	9	15	21	27	Score
Feature	Local	District	Regional	National	International	0
Form	Local	District	Regional	National	International	0
Age 100+	Local	District	Regional	National	International	0
Association	Local	District	Regional	National	International	0
Commemoration	Local	District	Regional	National	International	0
Remnant	Local	District	Regional	National	International	0
Relict	Local	District	Regional	National	International	0
Source	Local	District	Regional	National	International	0
Rarity	Local	District	Regional	National	International	0
Endangered	Local	District	Regional	National	International	0
					Subtotal:	0

**Total Points** 

21.6

138

**Notability Comments:** 

Note: Only trees with particular values are awarded points under the notability evaluation criteria.

**General Comments** 

•

- Height (in metres):
  - Canopy Spread (in metres): 25
- GBH (Girth at Breast Height in metres): 3.8 •





## **Tree Evaluation Score Sheet**

Existing Tree Number:	251
Name of Tree:	Sequoia sempervirens (Redwood)
Property Address:	63 Station Road, Matamata
Legal Description:	Lot 9 DPS 4107
Assessment:	2104
Parcel:	14688

054

## **Condition Evaluation**

-

. .

. ..

Points	3	9	15	21	27	Score
Form	Poor	Moderate	Good	Very good	Specimen	15
Occurrence	Predominant	Common	Infrequent	Rare	Very Rare	15
Vigour/Vitality	Poor	Some	Good	Very good	Excellent	15
Function	Minor	Useful	Important	Significant	Major	9
Age (years)	10+	20+	40+	80+	100+	21
					Subtotal:	75

### **Amenity Evaluation**

Points	3	9	15	21	27	Score
Stature (m)	3 to 8	9 to 14	15 to 20	21 to 26	27+	27
Visibility (km)	0.5	1	2	4	8	9
Proximity	Forest	Parkland	Group 10+	Group3+	Solitary	27
Role	Minor	Moderate	Important	Significant	Major	21
Climate	Minor	Moderate	Important	Significant	Major	3
					Subtotal:	87

matamata

district council

piako

### **Notability Evaluation**

Points	3	9	15	21	27	Score
Feature	Local	District	Regional	National	International	0
Form	Local	District	Regional	National	International	0
Age 100+	Local	District	Regional	National	International	0
Association	Local	District	Regional	National	International	0
Commemoration	Local	District	Regional	National	International	0
Remnant	Local	District	Regional	National	International	0
Relict	Local	District	Regional	National	International	0
Source	Local	District	Regional	National	International	0
Rarity	Local	District	Regional	National	International	0
Endangered	Local	District	Regional	National	International	0
					Subtotal:	0

**Total Points** 

33.3

**162** 

**Notability Comments:** 

Note: Only trees with particular values are awarded points under the notability evaluation criteria.

**General Comments** 

.

- Height (in metres):
- Canopy Spread (in metres): 15 .
- GBH (Girth at Breast Height in metres): 5.51 •





## **Tree Evaluation Score Sheet**

60
matamata
<b>piako</b> district council

Existing Tree Number:	255
-----------------------	-----

Name of Tree:	Quercus robur (English Oak)
Property Address:	121 Firth Street, Matamata
Legal Description:	Part Section 79 Blk: II SD: TAPAPA
Assessment:	3369
Parcel:	30725

## **Condition Evaluation**

Points	3	9	15	21	27	Score
Form	Poor	Moderate	Good	Very good	Specimen	15
Occurrence	Predominant	Common	Infrequent	Rare	Very Rare	9
Vigour/Vitality	Poor	Some	Good	Very good	Excellent	15
Function	Minor	Useful	Important	Significant	Major	9
Age (years)	10+	20+	40+	80+	100+	21
					Subtotal:	69

### **Amenity Evaluation**

Points	3	9	15	21	27	Score
Stature (m)	3 to 8	9 to 14	15 to 20	21 to 26	27+	27
Visibility (km)	0.5	1	2	4	8	9
Proximity	Forest	Parkland	Group 10+	Group3+	Solitary	15
Role	Minor	Moderate	Important	Significant	Major	15
Climate	Minor	Moderate	Important	Significant	Major	9
	Ł	÷	·	•	Subtotal:	75

### **Notability Evaluation**

Points	3	9	15	21	27	Score
Feature	Local	District	Regional	National	International	0
Form	Local	District	Regional	National	International	0
Age 100+	Local	District	Regional	National	International	0
Association	Local	District	Regional	National	International	0
Commemoration	Local	District	Regional	National	International	0
Remnant	Local	District	Regional	National	International	0
Relict	Local	District	Regional	National	International	0
Source	Local	District	Regional	National	International	0
Rarity	Local	District	Regional	National	International	0
Endangered	Local	District	Regional	National	International	0
					Subtotal:	0

**Total Points** 

144

**Notability Comments:** 

Note: Only trees with particular values are awarded points under the notability evaluation criteria.

**General Comments** 

.

- Height (in metres): 22.9
- Canopy Spread (in metres): 38 .
- GBH (Girth at Breast Height in metres): 5.07



Picture Reference: 255b



## **Tree Evaluation Score Sheet**

68
matamata
<b>piako</b> district council

Existing	Tree Number:	255

Name of Tree:	Quercus robur (English Oak)
Property Address:	121 Firth Street, Matamata
Legal Description:	Part Section 79 Blk: II SD: TAPAPA
Assessment:	3369
Parcel:	30725

## **Condition Evaluation**

Points	3	9	15	21	27	Score
Form	Poor	Moderate	Good	Very good	Specimen	15
Occurrence	Predominant	Common	Infrequent	Rare	Very Rare	9
Vigour/Vitality	Poor	Some	Good	Very good	Excellent	15
Function	Minor	Useful	Important	Significant	Major	15
Age (years)	10+	20+	40+	80+	100+	27
					Subtotal:	81

### **Amenity Evaluation**

Points	3	9	15	21	27	Score
Stature (m)	3 to 8	9 to 14	15 to 20	21 to 26	27+	27
Visibility (km)	0.5	1	2	4	8	9
Proximity	Forest	Parkland	Group 10+	Group3+	Solitary	21
Role	Minor	Moderate	Important	Significant	Major	21
Climate	Minor	Moderate	Important	Significant	Major	9
	·				Subtotal:	87

### **Notability Evaluation**

Points	3	9	15	21	27	Score
Feature	Local	District	Regional	National	International	9
Form	Local	District	Regional	National	International	0
Age 100+	Local	District	Regional	National	International	3
Association	Local	District	Regional	National	International	0
Commemoration	Local	District	Regional	National	International	0
Remnant	Local	District	Regional	National	International	0
Relict	Local	District	Regional	National	International	0
Source	Local	District	Regional	National	International	0
Rarity	Local	District	Regional	National	International	0
Endangered	Local	District	Regional	National	International	0
					Subtotal:	12

**Total Points** 

180

**Notability Comments:** 

Note: Only trees with particular values are awarded points under the notability evaluation criteria.


**General Comments** 

.

- Height (in metres): 25.3
- Canopy Spread (in metres): 40 .
- GBH (Girth at Breast Height in metres): 7.07 •



Picture Reference: 255a



## **Tree Evaluation Score Sheet**

98
matamata
<b>piako</b> district council

Existing Tree Number:	256
-----------------------	-----

Name of Tree:	Quercus palustris (Red Oak)
Property Address:	121 Firth Street, Matamata
Legal Description:	Part Section 79 Blk: II SD: TAPAPA
Assessment:	3369
Parcel:	30725

## **Condition Evaluation**

Points	3	9	15	21	27	Score
Form	Poor	Moderate	Good	Very good	Specimen	9
Occurrence	Predominant	Common	Infrequent	Rare	Very Rare	9
Vigour/Vitality	Poor	Some	Good	Very good	Excellent	15
Function	Minor	Useful	Important	Significant	Major	9
Age (years)	10+	20+	40+	80+	100+	21
					Subtotal:	63

### **Amenity Evaluation**

Points	3	9	15	21	27	Score
Stature (m)	3 to 8	9 to 14	15 to 20	21 to 26	27+	21
Visibility (km)	0.5	1	2	4	8	3
Proximity	Forest	Parkland	Group 10+	Group3+	Solitary	15
Role	Minor	Moderate	Important	Significant	Major	15
Climate	Minor	Moderate	Important	Significant	Major	3
					Subtotal:	57

### **Notability Evaluation**

Points	3	9	15	21	27	Score
Feature	Local	District	Regional	National	International	0
Form	Local	District	Regional	National	International	0
Age 100+	Local	District	Regional	National	International	0
Association	Local	District	Regional	National	International	0
Commemoration	Local	District	Regional	National	International	0
Remnant	Local	District	Regional	National	International	0
Relict	Local	District	Regional	National	International	0
Source	Local	District	Regional	National	International	0
Rarity	Local	District	Regional	National	International	0
Endangered	Local	District	Regional	National	International	0
					Subtotal:	0

**Total Points** 

120


**Notability Comments:** 

Note: Only trees with particular values are awarded points under the notability evaluation criteria.

**General Comments** 

- Height (in metres): 25.8
- Canopy Spread (in metres): 20 •
- GBH (Girth at Breast Height in metres): 3.75





## **Tree Evaluation Score Sheet**

901
matamata
<b>piako</b> district council

Existing	Tree	Number:	257
----------	------	---------	-----

Name of Tree:	Platanus hispanica (Plane)
Property Address:	121 Firth Street, Matamata
Legal Description:	Part Section 79 Blk: II SD: TAPAPA
Assessment:	3369
Parcel:	30725

## **Condition Evaluation**

Points	3	9	15	21	27	Score
Form	Poor	Moderate	Good	Very good	Specimen	15
Occurrence	Predominant	Common	Infrequent	Rare	Very Rare	9
Vigour/Vitality	Poor	Some	Good	Very good	Excellent	15
Function	Minor	Useful	Important	Significant	Major	9
Age (years)	10+	20+	40+	80+	100+	21
					Subtotal:	69

### **Amenity Evaluation**

Points	3	9	15	21	27	Score
Stature (m)	3 to 8	9 to 14	15 to 20	21 to 26	27+	27
Visibility (km)	0.5	1	2	4	8	3
Proximity	Forest	Parkland	Group 10+	Group3+	Solitary	15
Role	Minor	Moderate	Important	Significant	Major	15
Climate	Minor	Moderate	Important	Significant	Major	9
	•			•	Subtotal:	<b>69</b>

### **Notability Evaluation**

Points	3	9	15	21	27	Score
Feature	Local	District	Regional	National	International	0
Form	Local	District	Regional	National	International	0
Age 100+	Local	District	Regional	National	International	0
Association	Local	District	Regional	National	International	0
Commemoration	Local	District	Regional	National	International	0
Remnant	Local	District	Regional	National	International	0
Relict	Local	District	Regional	National	International	0
Source	Local	District	Regional	National	International	0
Rarity	Local	District	Regional	National	International	0
Endangered	Local	District	Regional	National	International	0
					Subtotal:	0

**Total Points** 

24.1

138

**Notability Comments:** 

Note: Only trees with particular values are awarded points under the notability evaluation criteria.


**General Comments** 

.

.

- Height (in metres):
- Canopy Spread (in metres): 27
- GBH (Girth at Breast Height in metres): 4.37 •





## **Tree Evaluation Score Sheet**

Existing Tree Number:	258
Name of Tree:	Taxodium distichum (Swamp Cypress)
Property Address:	121 Firth Street, Matamata
Legal Description:	Part Section 79 Blk: II SD: TAPAPA
Assessment:	3369
Parcel:	30725

### **Condition Evaluation**

Points	3	9	15	21	27	Score
Form	Poor	Moderate	Good	Very good	Specimen	9
Occurrence	Predominant	Common	Infrequent	Rare	Very Rare	15
Vigour/Vitality	Poor	Some	Good	Very good	Excellent	15
Function	Minor	Useful	Important	Significant	Major	9
Age (years)	10+	20+	40+	80+	100+	21
					Subtotal:	69

### **Amenity Evaluation**

Points	3	9	15	21	27	Score
Stature (m)	3 to 8	9 to 14	15 to 20	21 to 26	27+	27
Visibility (km)	0.5	1	2	4	8	3
Proximity	Forest	Parkland	Group 10+	Group3+	Solitary	15
Role	Minor	Moderate	Important	Significant	Major	9
Climate	Minor	Moderate	Important	Significant	Major	3
	•	•		•	Subtotal:	57

matamata

district council

piako

#### **Notability Evaluation**

Points	3	9	15	21	27	Score
Feature	Local	District	Regional	National	International	0
Form	Local	District	Regional	National	International	0
Age 100+	Local	District	Regional	National	International	0
Association	Local	District	Regional	National	International	0
Commemoration	Local	District	Regional	National	International	0
Remnant	Local	District	Regional	National	International	0
Relict	Local	District	Regional	National	International	0
Source	Local	District	Regional	National	International	0
Rarity	Local	District	Regional	National	International	0
Endangered	Local	District	Regional	National	International	0
					Subtotal:	0

**Total Points** 

126

**Notability Comments:** 

Note: Only trees with particular values are awarded points under the notability evaluation criteria.

**General Comments** 

.

.

- Height (in metres): 27.64
  - Canopy Spread (in metres): 14
- GBH (Girth at Breast Height in metres): 3.92 •





## **Tree Evaluation Score Sheet**



Existing Tree Number: 259

Name of Tree:	Quercus robur (English Oak)
Property Address:	7 Tainui Street, Matamata
Legal Description:	Part Section 9 Blk VII Twn: MATAMATA
Assessment:	37422
Parcel:	30874

## **Condition Evaluation**

Points	3	9	15	21	27	Score
Form	Poor	Moderate	Good	Very good	Specimen	15
Occurrence	Predominant	Common	Infrequent	Rare	Very Rare	9
Vigour/Vitality	Poor	Some	Good	Very good	Excellent	15
Function	Minor	Useful	Important	Significant	Major	9
Age (years)	10+	20+	40+	80+	100+	21
					Subtotal:	69

### **Amenity Evaluation**

Points	3	9	15	21	27	Score
Stature (m)	3 to 8	9 to 14	15 to 20	21 to 26	27+	27
Visibility (km)	0.5	1	2	4	8	9
Proximity	Forest	Parkland	Group 10+	Group3+	Solitary	27
Role	Minor	Moderate	Important	Significant	Major	21
Climate	Minor	Moderate	Important	Significant	Major	9
					Subtotal:	93

# Notability Evaluation

Points	3	9	15	21	27	Score
Feature	Local	District	Regional	National	International	3
Form	Local	District	Regional	National	International	0
Age 100+	Local	District	Regional	National	International	0
Association	Local	District	Regional	National	International	0
Commemoration	Local	District	Regional	National	International	0
Remnant	Local	District	Regional	National	International	0
Relict	Local	District	Regional	National	International	0
Source	Local	District	Regional	National	International	0
Rarity	Local	District	Regional	National	International	0
Endangered	Local	District	Regional	National	International	0
					Subtotal:	3

**Total Points** 

ints

165

Notability Comments:

**Note**: Only trees with particular values are awarded points under the notability evaluation criteria.

**General Comments** 

Height (in metres): Canopy Spread (in metres):

- 20.75 29
- GBH (Girth at Breast Height in metres): 5.22 @ 300 mm





## **Tree Evaluation Score Sheet**

Existing Tree Number:	260
Name of Tree: Property Address: Legal Description: Assessment: Parcel:	Platanus hispanica (Plane) Station Road, Matamata Part Lot 3 DP 15176 3225 15809

### **Condition Evaluation**

Points	3	9	15	21	27	Score
Form	Poor	Moderate	Good	Very good	Specimen	15
Occurrence	Predominant	Common	Infrequent	Rare	Very Rare	9
Vigour/Vitality	Poor	Some	Good	Very good	Excellent	21
Function	Minor	Useful	Important	Significant	Major	9
Age (years)	10+	20+	40+	80+	100+	21
					Subtotal:	75

### **Amenity Evaluation**

Points	3	9	15	21	27	Score
Stature (m)	3 to 8	9 to 14	15 to 20	21 to 26	27+	27
Visibility (km)	0.5	1	2	4	8	3
Proximity	Forest	Parkland	Group 10+	Group3+	Solitary	15
Role	Minor	Moderate	Important	Significant	Major	9
Climate	Minor	Moderate	Important	Significant	Major	9
			•		Subtotal:	63

Subtotal:

### **Notability Evaluation**

Points	3	9	15	21	27	Score
Feature	Local	District	Regional	National	International	0
Form	Local	District	Regional	National	International	0
Age 100+	Local	District	Regional	National	International	0
Association	Local	District	Regional	National	International	0
Commemoration	Local	District	Regional	National	International	0
Remnant	Local	District	Regional	National	International	0
Relict	Local	District	Regional	National	International	0
Source	Local	District	Regional	National	International	0
Rarity	Local	District	Regional	National	International	0
Endangered	Local	District	Regional	National	International	0
					Subtotal:	0

**Total Points** 

29.3

138

**Notability Comments:** 

Note: Only trees with particular values are awarded points under the notability evaluation criteria.


**General Comments** 

- Height (in metres):
- Canopy Spread (in metres): 28 •
- GBH (Girth at Breast Height in metres): 4.67 •





Picture Reference: 260b



## **Tree Evaluation Score Sheet**

Existing Tree Number:	260
Name of Tree: Property Address: Legal Description: Assessment: Parcel:	Platanus hispanica (Plane) Station Road, Matamata Part Lot 3 DP 15176 3225 15809

### **Condition Evaluation**

Points	3	9	15	21	27	Score
Form	Poor	Moderate	Good	Very good	Specimen	15
Occurrence	Predominant	Common	Infrequent	Rare	Very Rare	9
Vigour/Vitality	Poor	Some	Good	Very good	Excellent	21
Function	Minor	Useful	Important	Significant	Major	9
Age (years)	10+	20+	40+	80+	100+	21
					Subtotal:	75

### **Amenity Evaluation**

Points	3	9	15	21	27	Score
Stature (m)	3 to 8	9 to 14	15 to 20	21 to 26	27+	27
Visibility (km)	0.5	1	2	4	8	3
Proximity	Forest	Parkland	Group 10+	Group3+	Solitary	15
Role	Minor	Moderate	Important	Significant	Major	9
Climate	Minor	Moderate	Important	Significant	Major	9
					Subtotal:	63

### **Notability Evaluation**

Points	3	9	15	21	27	Score
Feature	Local	District	Regional	National	International	0
Form	Local	District	Regional	National	International	0
Age 100+	Local	District	Regional	National	International	0
Association	Local	District	Regional	National	International	0
Commemoration	Local	District	Regional	National	International	0
Remnant	Local	District	Regional	National	International	0
Relict	Local	District	Regional	National	International	0
Source	Local	District	Regional	National	International	0
Rarity	Local	District	Regional	National	International	0
Endangered	Local	District	Regional	National	International	0
					Subtotal:	0

**Total Points** 

28.3

138

**Notability Comments:** 

Note: Only trees with particular values are awarded points under the notability evaluation criteria.


**General Comments** 

•

- Height (in metres):
- Canopy Spread (in metres): 25
- GBH (Girth at Breast Height in metres): 5.1 •



Picture Reference: 260c



# **Tree Evaluation Score Sheet**

Existing Tree Number:	260
Name of Tree:	Platanus hispanica (Plane)
Property Address:	Station Road, Matamata
Legal Description:	Part Lot 3 DP 15176
Assessment:	3225
Parcel:	15809

### **Condition Evaluation**

Points	3	9	15	21	27	Score
Form	Poor	Moderate	Good	Very good	Specimen	21
Occurrence	Predominant	Common	Infrequent	Rare	Very Rare	9
Vigour/Vitality	Poor	Some	Good	Very good	Excellent	21
Function	Minor	Useful	Important	Significant	Major	9
Age (years)	10+	20+	40+	80+	100+	21
					Subtotal:	81

#### **Amenity Evaluation**

Points	3	9	15	21	27	Score
Stature (m)	3 to 8	9 to 14	15 to 20	21 to 26	27+	27
Visibility (km)	0.5	1	2	4	8	3
Proximity	Forest	Parkland	Group 10+	Group3+	Solitary	15
Role	Minor	Moderate	Important	Significant	Major	9
Climate	Minor	Moderate	Important	Significant	Major	9
			•		Subtotal:	63

Subtotal:

#### **Notability Evaluation**

Points	3	9	15	21	27	Score
Feature	Local	District	Regional	National	International	0
Form	Local	District	Regional	National	International	0
Age 100+	Local	District	Regional	National	International	0
Association	Local	District	Regional	National	International	0
Commemoration	Local	District	Regional	National	International	0
Remnant	Local	District	Regional	National	International	0
Relict	Local	District	Regional	National	International	0
Source	Local	District	Regional	National	International	0
Rarity	Local	District	Regional	National	International	0
Endangered	Local	District	Regional	National	International	0
					Subtotal:	0

**Total Points** 

31.2

144

**Notability Comments:** 

Note: Only trees with particular values are awarded points under the notability evaluation criteria.

**General Comments** 


•

- Height (in metres):
- Canopy Spread (in metres): 18 •
- GBH (Girth at Breast Height in metres): 3.97 •





Picture Reference: 260a





# **Tree Evaluation Score Sheet**

Existing Tree Number:	262
Name of Tree:	Ginkgo bilboba (Ginkgo)
Property Address:	Station Road, Matamata
Legal Description:	Part Lot 3 DP 15176
Assessment:	3225
Parcel:	15809

### **Condition Evaluation**

Points	3	9	15	21	27	Score
Form	Poor	Moderate	Good	Very good	Specimen	9
Occurrence	Predominant	Common	Infrequent	Rare	Very Rare	15
Vigour/Vitality	Poor	Some	Good	Very good	Excellent	15
Function	Minor	Useful	Important	Significant	Major	9
Age (years)	10+	20+	40+	80+	100+	15
					Subtotal:	<b>63</b>

#### **Amenity Evaluation**

Points	3	9	15	21	27	Score
Stature (m)	3 to 8	9 to 14	15 to 20	21 to 26	27+	21
Visibility (km)	0.5	1	2	4	8	3
Proximity	Forest	Parkland	Group 10+	Group3+	Solitary	21
Role	Minor	Moderate	Important	Significant	Major	15
Climate	Minor	Moderate	Important	Significant	Major	3
	•	·		•	Subtotal:	63

Subtotal:

#### **Notability Evaluation**

Points	3	9	15	21	27	Score
Feature	Local	District	Regional	National	International	0
Form	Local	District	Regional	National	International	0
Age 100+	Local	District	Regional	National	International	0
Association	Local	District	Regional	National	International	0
Commemoration	Local	District	Regional	National	International	0
Remnant	Local	District	Regional	National	International	0
Relict	Local	District	Regional	National	International	0
Source	Local	District	Regional	National	International	0
Rarity	Local	District	Regional	National	International	0
Endangered	Local	District	Regional	National	International	0
					Subtotal:	0

**Total Points** 

126

**Notability Comments:** 

Note: Only trees with particular values are awarded points under the notability evaluation criteria.

**General Comments** 

•

- Height (in metres): 13.8
- Canopy Spread (in metres): 21 •
- GBH (Girth at Breast Height in metres): 3.95





matamata piako district council

# Picture Reference: 262





# **Tree Evaluation Score Sheet**

Existing Tree Number:	263
Name of Tree:	Quercus robur (English Oak)
Property Address:	Station Road, Matamata
Legal Description:	Part Lot 3 DP 15176
Assessment:	3225
Parcel:	15809

### **Condition Evaluation**

Points	3	9	15	21	27	Score
Form	Poor	Moderate	Good	Very good	Specimen	9
Occurrence	Predominant	Common	Infrequent	Rare	Very Rare	9
Vigour/Vitality	Poor	Some	Good	Very good	Excellent	15
Function	Minor	Useful	Important	Significant	Major	9
Age (years)	10+	20+	40+	80+	100+	21
					Subtotal:	63

#### **Amenity Evaluation**

Points	3	9	15	21	27	Score
Stature (m)	3 to 8	9 to 14	15 to 20	21 to 26	27+	21
Visibility (km)	0.5	1	2	4	8	3
Proximity	Forest	Parkland	Group 10+	Group3+	Solitary	15
Role	Minor	Moderate	Important	Significant	Major	9
Climate	Minor	Moderate	Important	Significant	Major	9
	•	•	·	•	Subtotal:	57

#### **Notability Evaluation**

Points	3	9	15	21	27	Score
Feature	Local	District	Regional	National	International	0
Form	Local	District	Regional	National	International	0
Age 100+	Local	District	Regional	National	International	0
Association	Local	District	Regional	National	International	0
Commemoration	Local	District	Regional	National	International	0
Remnant	Local	District	Regional	National	International	0
Relict	Local	District	Regional	National	International	0
Source	Local	District	Regional	National	International	0
Rarity	Local	District	Regional	National	International	0
Endangered	Local	District	Regional	National	International	0
					Subtotal:	0

**Total Points** 

21

120

**Notability Comments:** 

Note: Only trees with particular values are awarded points under the notability evaluation criteria.

**General Comments** 

.

- Height (in metres):
- Canopy Spread (in metres): 17
- GBH (Girth at Breast Height in metres): 3.78 •





# Picture Reference: 263j





# **Tree Evaluation Score Sheet**

Existing Tree Number:	263
Name of Tree:	Quercus robur (English Oak)
Property Address:	Station Road, Matamata
Legal Description:	Part Lot 3 DP 15176
Assessment:	3225
Parcel:	15809

### **Condition Evaluation**

Points	3	9	15	21	27	Score
Form	Poor	Moderate	Good	Very good	Specimen	15
Occurrence	Predominant	Common	Infrequent	Rare	Very Rare	9
Vigour/Vitality	Poor	Some	Good	Very good	Excellent	15
Function	Minor	Useful	Important	Significant	Major	9
Age (years)	10+	20+	40+	80+	100+	21
					Subtotal:	69

#### **Amenity Evaluation**

Points	3	9	15	21	27	Score
Stature (m)	3 to 8	9 to 14	15 to 20	21 to 26	27+	27
Visibility (km)	0.5	1	2	4	8	3
Proximity	Forest	Parkland	Group 10+	Group3+	Solitary	15
Role	Minor	Moderate	Important	Significant	Major	15
Climate	Minor	Moderate	Important	Significant	Major	9
					Subtotal:	<b>69</b>

#### **Notability Evaluation**

Points	3	9	15	21	27	Score
Feature	Local	District	Regional	National	International	0
Form	Local	District	Regional	National	International	0
Age 100+	Local	District	Regional	National	International	0
Association	Local	District	Regional	National	International	0
Commemoration	Local	District	Regional	National	International	0
Remnant	Local	District	Regional	National	International	0
Relict	Local	District	Regional	National	International	0
Source	Local	District	Regional	National	International	0
Rarity	Local	District	Regional	National	International	0
Endangered	Local	District	Regional	National	International	0
					Subtotal:	0

**Total Points** 

138

matamata

district council

piako

**Notability Comments:** 

Note: Only trees with particular values are awarded points under the notability evaluation criteria.

**General Comments** 

.

- Height (in metres): 18.68
  - Canopy Spread (in metres): 32
- GBH (Girth at Breast Height in metres): 4.8 •





# Picture Reference: 263e





# **Tree Evaluation Score Sheet**

Existing Tree Number:	263
Name of Tree:	Platanus hispanica (Plane)
Property Address:	Station Road, Matamata
Legal Description:	Part Lot 3 DP 15176
Assessment:	3225
Parcel:	15809

### **Condition Evaluation**

Points	3	9	15	21	27	Score
Form	Poor	Moderate	Good	Very good	Specimen	15
Occurrence	Predominant	Common	Infrequent	Rare	Very Rare	9
Vigour/Vitality	Poor	Some	Good	Very good	Excellent	15
Function	Minor	Useful	Important	Significant	Major	9
Age (years)	10+	20+	40+	80+	100+	21
					Subtotal:	<b>69</b>

#### **Amenity Evaluation**

Points	3	9	15	21	27	Score
Stature (m)	3 to 8	9 to 14	15 to 20	21 to 26	27+	27
Visibility (km)	0.5	1	2	4	8	3
Proximity	Forest	Parkland	Group 10+	Group3+	Solitary	15
Role	Minor	Moderate	Important	Significant	Major	15
Climate	Minor	Moderate	Important	Significant	Major	9
			•		Subtotal:	<b>69</b>

Subtotal:

#### **Notability Evaluation**

Points	3	9	15	21	27	Score
Feature	Local	District	Regional	National	International	0
Form	Local	District	Regional	National	International	0
Age 100+	Local	District	Regional	National	International	0
Association	Local	District	Regional	National	International	0
Commemoration	Local	District	Regional	National	International	0
Remnant	Local	District	Regional	National	International	0
Relict	Local	District	Regional	National	International	0
Source	Local	District	Regional	National	International	0
Rarity	Local	District	Regional	National	International	0
Endangered	Local	District	Regional	National	International	0
					Subtotal:	0

**Total Points** 

138

matamata

district council

piako

**Notability Comments:** 

Note: Only trees with particular values are awarded points under the notability evaluation criteria.

**General Comments** 

.

- Height (in metres): 32.63
  - Canopy Spread (in metres): 29
- GBH (Girth at Breast Height in metres): 5.39 •



Picture Reference: 263a



# **Tree Evaluation Score Sheet**

Existing Tree Number:	263
Name of Tree:	Platanus hispanica (Plane)
Property Address:	Station Road, Matamata
Legal Description:	Part Lot 3 DP 15176
Assessment:	3225
Parcel:	15809

### **Condition Evaluation**

Points	3	9	15	21	27	Score
Form	Poor	Moderate	Good	Very good	Specimen	15
Occurrence	Predominant	Common	Infrequent	Rare	Very Rare	9
Vigour/Vitality	Poor	Some	Good	Very good	Excellent	15
Function	Minor	Useful	Important	Significant	Major	9
Age (years)	10+	20+	40+	80+	100+	21
					Subtotal:	<b>69</b>

#### **Amenity Evaluation**

Points	3	9	15	21	27	Score
Stature (m)	3 to 8	9 to 14	15 to 20	21 to 26	27+	27
Visibility (km)	0.5	1	2	4	8	3
Proximity	Forest	Parkland	Group 10+	Group3+	Solitary	15
Role	Minor	Moderate	Important	Significant	Major	15
Climate	Minor	Moderate	Important	Significant	Major	9
	•			•	Subtotal:	<b>69</b>

#### **Notability Evaluation**

Points	3	9	15	21	27	Score
Feature	Local	District	Regional	National	International	0
Form	Local	District	Regional	National	International	0
Age 100+	Local	District	Regional	National	International	0
Association	Local	District	Regional	National	International	0
Commemoration	Local	District	Regional	National	International	0
Remnant	Local	District	Regional	National	International	0
Relict	Local	District	Regional	National	International	0
Source	Local	District	Regional	National	International	0
Rarity	Local	District	Regional	National	International	0
Endangered	Local	District	Regional	National	International	0
					Subtotal:	0

**Total Points** 

26

28

138

**Notability Comments:** 

Note: Only trees with particular values are awarded points under the notability evaluation criteria.


**General Comments** 

.

- Height (in metres):
- Canopy Spread (in metres):
- GBH (Girth at Breast Height in metres): 4.27



Picture Reference: 263b



# **Tree Evaluation Score Sheet**

Existing Tree Number:	263
Name of Tree:	Platanus hispanica (Plane)
Property Address:	Station Road, Matamata
Legal Description:	Part Lot 3 DP 15176
Assessment:	3225
Parcel:	15809

### **Condition Evaluation**

Points	3	9	15	21	27	Score
Form	Poor	Moderate	Good	Very good	Specimen	15
Occurrence	Predominant	Common	Infrequent	Rare	Very Rare	9
Vigour/Vitality	Poor	Some	Good	Very good	Excellent	15
Function	Minor	Useful	Important	Significant	Major	9
Age (years)	10+	20+	40+	80+	100+	21
					Subtotal:	<b>69</b>

#### **Amenity Evaluation**

Points	3	9	15	21	27	Score
Stature (m)	3 to 8	9 to 14	15 to 20	21 to 26	27+	27
Visibility (km)	0.5	1	2	4	8	3
Proximity	Forest	Parkland	Group 10+	Group3+	Solitary	15
Role	Minor	Moderate	Important	Significant	Major	15
Climate	Minor	Moderate	Important	Significant	Major	9
			•		Subtotal:	<b>69</b>

Subtotal:

#### **Notability Evaluation**

Points	3	9	15	21	27	Score
Feature	Local	District	Regional	National	International	0
Form	Local	District	Regional	National	International	0
Age 100+	Local	District	Regional	National	International	0
Association	Local	District	Regional	National	International	0
Commemoration	Local	District	Regional	National	International	0
Remnant	Local	District	Regional	National	International	0
Relict	Local	District	Regional	National	International	0
Source	Local	District	Regional	National	International	0
Rarity	Local	District	Regional	National	International	0
Endangered	Local	District	Regional	National	International	0
					Subtotal:	0

**Total Points** 

25.5

138

matamata

district council

piako

**Notability Comments:** 


Note: Only trees with particular values are awarded points under the notability evaluation criteria.

**General Comments** 

- Height (in metres):
- Canopy Spread (in metres): 27 .
- GBH (Girth at Breast Height in metres): 3.64



Picture Reference: 263c



# **Tree Evaluation Score Sheet**

Existing Tree Number:	263
Name of Tree:	Platanus hispanica (Plane)
Property Address:	Station Road, Matamata
Legal Description:	Part Lot 3 DP 15176
Assessment:	3225
Parcel:	15809

### **Condition Evaluation**

Points	3	9	15	21	27	Score
Form	Poor	Moderate	Good	Very good	Specimen	15
Occurrence	Predominant	Common	Infrequent	Rare	Very Rare	9
Vigour/Vitality	Poor	Some	Good	Very good	Excellent	15
Function	Minor	Useful	Important	Significant	Major	9
Age (years)	10+	20+	40+	80+	100+	21
					Subtotal:	69

#### **Amenity Evaluation**

Points	3	9	15	21	27	Score
Stature (m)	3 to 8	9 to 14	15 to 20	21 to 26	27+	27
Visibility (km)	0.5	1	2	4	8	3
Proximity	Forest	Parkland	Group 10+	Group3+	Solitary	15
Role	Minor	Moderate	Important	Significant	Major	15
Climate	Minor	Moderate	Important	Significant	Major	9
			•		Subtotal:	<b>69</b>

Subtotal:

#### **Notability Evaluation**

Points	3	9	15	21	27	Score
Feature	Local	District	Regional	National	International	0
Form	Local	District	Regional	National	International	0
Age 100+	Local	District	Regional	National	International	0
Association	Local	District	Regional	National	International	0
Commemoration	Local	District	Regional	National	International	0
Remnant	Local	District	Regional	National	International	0
Relict	Local	District	Regional	National	International	0
Source	Local	District	Regional	National	International	0
Rarity	Local	District	Regional	National	International	0
Endangered	Local	District	Regional	National	International	0
					Subtotal:	0

**Total Points** 

24.6

138

**Notability Comments:** 

Note: Only trees with particular values are awarded points under the notability evaluation criteria.

**General Comments** 


•

- Height (in metres):
  - Canopy Spread (in metres): 28
- GBH (Girth at Breast Height in metres): 3.4





# Picture Reference: 263d



# **Tree Evaluation Score Sheet**

Existing Tree Number: 26	33
Property Address:StLegal Description:PaAssessment:32	atanus hispanica (Plane) ation Road, Matamata art Lot 3 DP 15176 225 5809

### **Condition Evaluation**

Points	3	9	15	21	27	Score
Form	Poor	Moderate	Good	Very good	Specimen	15
Occurrence	Predominant	Common	Infrequent	Rare	Very Rare	9
Vigour/Vitality	Poor	Some	Good	Very good	Excellent	15
Function	Minor	Useful	Important	Significant	Major	9
Age (years)	10+	20+	40+	80+	100+	21
					Subtotal:	69

#### **Amenity Evaluation**

Points	3	9	15	21	27	Score
Stature (m)	3 to 8	9 to 14	15 to 20	21 to 26	27+	27
Visibility (km)	0.5	1	2	4	8	3
Proximity	Forest	Parkland	Group 10+	Group3+	Solitary	15
Role	Minor	Moderate	Important	Significant	Major	15
Climate	Minor	Moderate	Important	Significant	Major	9
			•		Subtotal:	<b>69</b>

Subtotal:

#### **Notability Evaluation**

Points	3	9	15	21	27	Score
Feature	Local	District	Regional	National	International	0
Form	Local	District	Regional	National	International	0
Age 100+	Local	District	Regional	National	International	0
Association	Local	District	Regional	National	International	0
Commemoration	Local	District	Regional	National	International	0
Remnant	Local	District	Regional	National	International	0
Relict	Local	District	Regional	National	International	0
Source	Local	District	Regional	National	International	0
Rarity	Local	District	Regional	National	International	0
Endangered	Local	District	Regional	National	International	0
					Subtotal:	0

**Total Points** 

138

matamata

district council

piako

**Notability Comments:** 


Note: Only trees with particular values are awarded points under the notability evaluation criteria.

**General Comments** 

- Height (in metres): 28.6
- Canopy Spread (in metres): 29 .
- GBH (Girth at Breast Height in metres): 4.88 •



# Picture Reference: 263f



# **Tree Evaluation Score Sheet**

Existing Tree Number:	263
Name of Tree: Property Address: Legal Description: Assessment: Parcel:	Platanus hispanica (Plane) Station Road, Matamata Part Lot 3 DP 15176 3225 15809
raiuti.	12009

### **Condition Evaluation**

Points	3	9	15	21	27	Score
Form	Poor	Moderate	Good	Very good	Specimen	15
Occurrence	Predominant	Common	Infrequent	Rare	Very Rare	9
Vigour/Vitality	Poor	Some	Good	Very good	Excellent	15
Function	Minor	Useful	Important	Significant	Major	9
Age (years)	10+	20+	40+	80+	100+	21
					Subtotal:	69

#### **Amenity Evaluation**

Points	3	9	15	21	27	Score
Stature (m)	3 to 8	9 to 14	15 to 20	21 to 26	27+	27
Visibility (km)	0.5	1	2	4	8	3
Proximity	Forest	Parkland	Group 10+	Group3+	Solitary	15
Role	Minor	Moderate	Important	Significant	Major	15
Climate	Minor	Moderate	Important	Significant	Major	9
			•		Subtotal:	<b>69</b>

Subtotal:

#### **Notability Evaluation**

Points	3	9	15	21	27	Score
Feature	Local	District	Regional	National	International	0
Form	Local	District	Regional	National	International	0
Age 100+	Local	District	Regional	National	International	0
Association	Local	District	Regional	National	International	0
Commemoration	Local	District	Regional	National	International	0
Remnant	Local	District	Regional	National	International	0
Relict	Local	District	Regional	National	International	0
Source	Local	District	Regional	National	International	0
Rarity	Local	District	Regional	National	International	0
Endangered	Local	District	Regional	National	International	0
					Subtotal:	0

**Total Points** 

28.3

138

**Notability Comments:** 

Note: Only trees with particular values are awarded points under the notability evaluation criteria.


**General Comments** 

- Height (in metres):
- Canopy Spread (in metres): 28 .
- GBH (Girth at Breast Height in metres): 4.37 •





# Picture Reference: 263g



# **Tree Evaluation Score Sheet**

Existing Tree Number:	263
Name of Tree:	Platanus hispanica (Plane)
Property Address:	Station Road, Matamata
Legal Description:	Part Lot 3 DP 15176
Assessment:	3225
Parcel:	15809

### **Condition Evaluation**

Points	3	9	15	21	27	Score
Form	Poor	Moderate	Good	Very good	Specimen	15
Occurrence	Predominant	Common	Infrequent	Rare	Very Rare	9
Vigour/Vitality	Poor	Some	Good	Very good	Excellent	15
Function	Minor	Useful	Important	Significant	Major	9
Age (years)	10+	20+	40+	80+	100+	21
					Subtotal:	<b>69</b>

#### **Amenity Evaluation**

Points	3	9	15	21	27	Score
Stature (m)	3 to 8	9 to 14	15 to 20	21 to 26	27+	27
Visibility (km)	0.5	1	2	4	8	3
Proximity	Forest	Parkland	Group 10+	Group3+	Solitary	15
Role	Minor	Moderate	Important	Significant	Major	15
Climate	Minor	Moderate	Important	Significant	Major	9
			•		Subtotal:	<b>69</b>

Subtotal:

#### **Notability Evaluation**

Points	3	9	15	21	27	Score
Feature	Local	District	Regional	National	International	0
Form	Local	District	Regional	National	International	0
Age 100+	Local	District	Regional	National	International	0
Association	Local	District	Regional	National	International	0
Commemoration	Local	District	Regional	National	International	0
Remnant	Local	District	Regional	National	International	0
Relict	Local	District	Regional	National	International	0
Source	Local	District	Regional	National	International	0
Rarity	Local	District	Regional	National	International	0
Endangered	Local	District	Regional	National	International	0
					Subtotal:	0

**Total Points** 

28

28

138

**Notability Comments:** 

Note: Only trees with particular values are awarded points under the notability evaluation criteria.

**General Comments** 

- Height (in metres):
- Canopy Spread (in metres): .
- GBH (Girth at Breast Height in metres): 4.35





# Picture Reference: 263h



# **Tree Evaluation Score Sheet**

Existing Tree Number:	263
Name of Tree:	Platanus hispanica (Plane)
Property Address:	Station Road, Matamata
Legal Description:	Part Lot 3 DP 15176
Assessment:	3225
Parcel:	15809

### **Condition Evaluation**

Points	3	9	15	21	27	Score
Form	Poor	Moderate	Good	Very good	Specimen	15
Occurrence	Predominant	Common	Infrequent	Rare	Very Rare	9
Vigour/Vitality	Poor	Some	Good	Very good	Excellent	15
Function	Minor	Useful	Important	Significant	Major	9
Age (years)	10+	20+	40+	80+	100+	21
					Subtotal:	<b>69</b>

#### **Amenity Evaluation**

Points	3	9	15	21	27	Score
Stature (m)	3 to 8	9 to 14	15 to 20	21 to 26	27+	27
Visibility (km)	0.5	1	2	4	8	3
Proximity	Forest	Parkland	Group 10+	Group3+	Solitary	15
Role	Minor	Moderate	Important	Significant	Major	15
Climate	Minor	Moderate	Important	Significant	Major	9
	•	•			Subtotal:	<b>69</b>

Subtotal:

#### **Notability Evaluation**

Points	3	9	15	21	27	Score
Feature	Local	District	Regional	National	International	0
Form	Local	District	Regional	National	International	0
Age 100+	Local	District	Regional	National	International	0
Association	Local	District	Regional	National	International	0
Commemoration	Local	District	Regional	National	International	0
Remnant	Local	District	Regional	National	International	0
Relict	Local	District	Regional	National	International	0
Source	Local	District	Regional	National	International	0
Rarity	Local	District	Regional	National	International	0
Endangered	Local	District	Regional	National	International	0
					Subtotal:	0

**Total Points** 

31

138

**Notability Comments:** 

Note: Only trees with particular values are awarded points under the notability evaluation criteria.

**General Comments** 

- Height (in metres):
- Canopy Spread (in metres): 30 .
- GBH (Girth at Breast Height in metres): 4.1





Picture Reference: 263i



# **Tree Evaluation Score Sheet**

Existing Tree Number:	183 Ma
Name of Tree:	Fagus sylvatica purperea (Copper Beech)
Property Address:	2 Burwood Road, Matamata
Legal Description:	Lot 2 DP 31194
Assessment:	2450
Parcel:	15034

### **Condition Evaluation**

Points	3	9	15	21	27	Score
Form	Poor	Moderate	Good	Very good	Specimen	15
Occurrence	Predominant	Common	Infrequent	Rare	Very Rare	15
Vigour/Vitality	Poor	Some	Good	Very good	Excellent	15
Function	Minor	Useful	Important	Significant	Major	9
Age (years)	10+	20+	40+	80+	100+	15
					Subtotal:	69

#### **Amenity Evaluation**

Points	3	9	15	21	27	Score
Stature (m)	3 to 8	9 to 14	15 to 20	21 to 26	27+	21
Visibility (km)	0.5	1	2	4	8	3
Proximity	Forest	Parkland	Group 10+	Group3+	Solitary	21
Role	Minor	Moderate	Important	Significant	Major	15
Climate	Minor	Moderate	Important	Significant	Major	9
					Subtotal:	69

#### **Notability Evaluation**

Points	3	9	15	21	27	Score
Feature	Local	District	Regional	National	International	0
Form	Local	District	Regional	National	International	0
Age 100+	Local	District	Regional	National	International	0
Association	Local	District	Regional	National	International	0
Commemoration	Local	District	Regional	National	International	0
Remnant	Local	District	Regional	National	International	0
Relict	Local	District	Regional	National	International	0
Source	Local	District	Regional	National	International	0
Rarity	Local	District	Regional	National	International	0
Endangered	Local	District	Regional	National	International	0
					Subtotal:	0

**Total Points** 

138

**Notability Comments:** 

Note: Only trees with particular values are awarded points under the notability evaluation criteria.

**General Comments** 


•

- Height (in metres): 20.24
- Canopy Spread (in metres): 21 .
- GBH (Girth at Breast Height in metres): 4.59





Picture Reference: 183



# **Tree Evaluation Score Sheet**

Existing Tree Number:	184 Ma
Name of Tree:	Podocarpus totara (Totara)
Property Address:	6 Meura Street, matamata
Legal Description:	Blk: X Twn: MATAMATA
Assessment:	3033
Parcel:	30891

#### **Condition Evaluation**

Points	3	9	15	21	27	Score
Form	Poor	Moderate	Good	Very good	Specimen	9
Occurrence	Predominant	Common	Infrequent	Rare	Very Rare	9
Vigour/Vitality	Poor	Some	Good	Very good	Excellent	15
Function	Minor	Useful	Important	Significant	Major	9
Age (years)	10+	20+	40+	80+	100+	21
					Subtotal:	63

#### **Amenity Evaluation**

Points	3	9	15	21	27	Score
Stature (m)	3 to 8	9 to 14	15 to 20	21 to 26	27+	15
Visibility (km)	0.5	1	2	4	8	3
Proximity	Forest	Parkland	Group 10+	Group3+	Solitary	15
Role	Minor	Moderate	Important	Significant	Major	3
Climate	Minor	Moderate	Important	Significant	Major	9
	-	•	•	•	Subtotal:	45

#### **Notability Evaluation**

Points	3	9	15	21	27	Score
Feature	Local	District	Regional	National	International	0
Form	Local	District	Regional	National	International	0
Age 100+	Local	District	Regional	National	International	0
Association	Local	District	Regional	National	International	0
Commemoration	Local	District	Regional	National	International	0
Remnant	Local	District	Regional	National	International	0
Relict	Local	District	Regional	National	International	0
Source	Local	District	Regional	National	International	0
Rarity	Local	District	Regional	National	International	0
Endangered	Local	District	Regional	National	International	0
					Subtotal:	0

**Total Points** 

19.5

108

**Notability Comments:** 

**Note**: Only trees with particular values are awarded points under the notability evaluation criteria.

**General Comments** 

•


- Height (in metres):
- Canopy Spread (in metres): 17
- GBH (Girth at Breast Height in metres): 3.12







# Picture Reference: 184b



# **Tree Evaluation Score Sheet**

5	
Name of Tree:	Liriodendron tulipifra (Tulip Tree)
Property Address:	6 Meura Street, matamata
Legal Description:	Blk: XXI Twn: MATAMATA
Assessment:	3033
Parcel:	30892

184 Ma

### **Condition Evaluation**

Existing Tree Number:

Points	3	9	15	21	27	Score
Form	Poor	Moderate	Good	Very good	Specimen	9
Occurrence	Predominant	Common	Infrequent	Rare	Very Rare	9
Vigour/Vitality	Poor	Some	Good	Very good	Excellent	15
Function	Minor	Useful	Important	Significant	Major	9
Age (years)	10+	20+	40+	80+	100+	21
					Subtotal:	63

#### **Amenity Evaluation**

Points	3	9	15	21	27	Score
Stature (m)	3 to 8	9 to 14	15 to 20	21 to 26	27+	27
Visibility (km)	0.5	1	2	4	8	3
Proximity	Forest	Parkland	Group 10+	Group3+	Solitary	15
Role	Minor	Moderate	Important	Significant	Major	15
Climate	Minor	Moderate	Important	Significant	Major	3
			•	•	Subtotal:	<b>63</b>

Subtotal:

#### **Notability Evaluation**

Points	3	9	15	21	27	Score
Feature	Local	District	Regional	National	International	0
Form	Local	District	Regional	National	International	0
Age 100+	Local	District	Regional	National	International	0
Association	Local	District	Regional	National	International	0
Commemoration	Local	District	Regional	National	International	0
Remnant	Local	District	Regional	National	International	0
Relict	Local	District	Regional	National	International	0
Source	Local	District	Regional	National	International	0
Rarity	Local	District	Regional	National	International	0
Endangered	Local	District	Regional	National	International	0
					Subtotal:	0

**Total Points** 

27.3

126

**Notability Comments:** 

Note: Only trees with particular values are awarded points under the notability evaluation criteria.

**General Comments** 


•

- Height (in metres):
- Canopy Spread (in metres): 27 •
- GBH (Girth at Breast Height in metres): 3.43 •





Picture Reference: 184h



# **Tree Evaluation Score Sheet**

Existing Tree Number:	184 Ma
Name of Tree: Property Address: Legal Description: Assessment: Parcel:	Platanus hispanica (Planes) 6 Meura Street, matamata Blk: X Twn: MATAMATA 3033 30891
	50031

### **Condition Evaluation**

Points	3	9	15	21	27	Score
Form	Poor	Moderate	Good	Very good	Specimen	15
Occurrence	Predominant	Common	Infrequent	Rare	Very Rare	9
Vigour/Vitality	Poor	Some	Good	Very good	Excellent	15
Function	Minor	Useful	Important	Significant	Major	9
Age (years)	10+	20+	40+	80+	100+	21
					Subtotal:	<b>69</b>

#### **Amenity Evaluation**

Points	3	9	15	21	27	Score
Stature (m)	3 to 8	9 to 14	15 to 20	21 to 26	27+	27
Visibility (km)	0.5	1	2	4	8	3
Proximity	Forest	Parkland	Group 10+	Group3+	Solitary	15
Role	Minor	Moderate	Important	Significant	Major	15
Climate	Minor	Moderate	Important	Significant	Major	3
	•		•	•	Subtotal:	63

Subtotal:

#### **Notability Evaluation**

Points	3	9	15	21	27	Score
Feature	Local	District	Regional	National	International	0
Form	Local	District	Regional	National	International	0
Age 100+	Local	District	Regional	National	International	0
Association	Local	District	Regional	National	International	0
Commemoration	Local	District	Regional	National	International	0
Remnant	Local	District	Regional	National	International	0
Relict	Local	District	Regional	National	International	0
Source	Local	District	Regional	National	International	0
Rarity	Local	District	Regional	National	International	0
Endangered	Local	District	Regional	National	International	0
					Subtotal:	0

**Total Points** 

132

**Notability Comments:** 

Note: Only trees with particular values are awarded points under the notability evaluation criteria.

**General Comments** 

•


•

- Height (in metres): 26.58
  - Canopy Spread (in metres): 32
- GBH (Girth at Breast Height in metres): 4.73 •





Picture Reference: 184c



# **Tree Evaluation Score Sheet**

Existing Tree Number:	184 Ma
Name of Tree: Property Address: Legal Description: Assessment:	Platanus hispanica (Planes) 6 Meura Street, matamata Blk: X Twn: MATAMATA 3033
Parcel:	30891

### **Condition Evaluation**

Points	3	9	15	21	27	Score
Form	Poor	Moderate	Good	Very good	Specimen	15
Occurrence	Predominant	Common	Infrequent	Rare	Very Rare	9
Vigour/Vitality	Poor	Some	Good	Very good	Excellent	15
Function	Minor	Useful	Important	Significant	Major	9
Age (years)	10+	20+	40+	80+	100+	21
					Subtotal:	<b>69</b>

#### **Amenity Evaluation**

Points	3	9	15	21	27	Score
Stature (m)	3 to 8	9 to 14	15 to 20	21 to 26	27+	27
Visibility (km)	0.5	1	2	4	8	3
Proximity	Forest	Parkland	Group 10+	Group3+	Solitary	15
Role	Minor	Moderate	Important	Significant	Major	15
Climate	Minor	Moderate	Important	Significant	Major	3
		·	•	•	Subtotal:	<b>63</b>

#### **Notability Evaluation**

Points	3	9	15	21	27	Score
Feature	Local	District	Regional	National	International	0
Form	Local	District	Regional	National	International	0
Age 100+	Local	District	Regional	National	International	0
Association	Local	District	Regional	National	International	0
Commemoration	Local	District	Regional	National	International	0
Remnant	Local	District	Regional	National	International	0
Relict	Local	District	Regional	National	International	0
Source	Local	District	Regional	National	International	0
Rarity	Local	District	Regional	National	International	0
Endangered	Local	District	Regional	National	International	0
					Subtotal:	0

Total Points

29.3

132

Notability Comments:

**Note**: Only trees with particular values are awarded points under the notability evaluation criteria.

**General Comments** 

.

•

- Height (in metres):
- Canopy Spread (in metres): 28
- GBH (Girth at Breast Height in metres): 3.3





Picture Reference: 184d



# **Tree Evaluation Score Sheet**

Existing Tree Number:	184 Ma
Name of Tree: Property Address: Legal Description: Assessment:	Platanus hispanica (Planes) 6 Meura Street, matamata Blk: X Twn: MATAMATA 3033
Parcel:	30891

### **Condition Evaluation**

Points	3	9	15	21	27	Score
Form	Poor	Moderate	Good	Very good	Specimen	15
Occurrence	Predominant	Common	Infrequent	Rare	Very Rare	9
Vigour/Vitality	Poor	Some	Good	Very good	Excellent	15
Function	Minor	Useful	Important	Significant	Major	9
Age (years)	10+	20+	40+	80+	100+	21
					Subtotal:	<b>69</b>

#### **Amenity Evaluation**

Points	3	9	15	21	27	Score
Stature (m)	3 to 8	9 to 14	15 to 20	21 to 26	27+	27
Visibility (km)	0.5	1	2	4	8	3
Proximity	Forest	Parkland	Group 10+	Group3+	Solitary	15
Role	Minor	Moderate	Important	Significant	Major	15
Climate	Minor	Moderate	Important	Significant	Major	3
	•		•	•	Subtotal:	63

Subtotal:

#### **Notability Evaluation**

Points	3	9	15	21	27	Score
Feature	Local	District	Regional	National	International	0
Form	Local	District	Regional	National	International	0
Age 100+	Local	District	Regional	National	International	0
Association	Local	District	Regional	National	International	0
Commemoration	Local	District	Regional	National	International	0
Remnant	Local	District	Regional	National	International	0
Relict	Local	District	Regional	National	International	0
Source	Local	District	Regional	National	International	0
Rarity	Local	District	Regional	National	International	0
Endangered	Local	District	Regional	National	International	0
					Subtotal:	0

**Total Points** 

29.2

132

**Notability Comments:** 


Note: Only trees with particular values are awarded points under the notability evaluation criteria.

**General Comments** 

- Height (in metres):
- Canopy Spread (in metres): 27.5 .
- GBH (Girth at Breast Height in metres): 3.6 •



# Picture Reference: 184e



## **Tree Evaluation Score Sheet**

Existing Tree Number:	184 Ma
Name of Tree: Property Address: Legal Description: Assessment: Parcel:	Platanus hispanica (Planes) 6 Meura Street, matamata Blk: XXI Twn: MATAMATA 3033 30892

### **Condition Evaluation**

Points	3	9	15	21	27	Score
Form	Poor	Moderate	Good	Very good	Specimen	15
Occurrence	Predominant	Common	Infrequent	Rare	Very Rare	9
Vigour/Vitality	Poor	Some	Good	Very good	Excellent	15
Function	Minor	Useful	Important	Significant	Major	9
Age (years)	10+	20+	40+	80+	100+	21
					Subtotal:	69

#### **Amenity Evaluation**

Points	3	9	15	21	27	Score
Stature (m)	3 to 8	9 to 14	15 to 20	21 to 26	27+	27
Visibility (km)	0.5	1	2	4	8	3
Proximity	Forest	Parkland	Group 10+	Group3+	Solitary	15
Role	Minor	Moderate	Important	Significant	Major	15
Climate	Minor	Moderate	Important	Significant	Major	3
	•		•	•	Subtotal:	63

Subtotal:

#### **Notability Evaluation**

Points	3	9	15	21	27	Score
Feature	Local	District	Regional	National	International	0
Form	Local	District	Regional	National	International	0
Age 100+	Local	District	Regional	National	International	0
Association	Local	District	Regional	National	International	0
Commemoration	Local	District	Regional	National	International	0
Remnant	Local	District	Regional	National	International	0
Relict	Local	District	Regional	National	International	0
Source	Local	District	Regional	National	International	0
Rarity	Local	District	Regional	National	International	0
Endangered	Local	District	Regional	National	International	0
					Subtotal:	0

**Total Points** 

132

**Notability Comments:** 

Note: Only trees with particular values are awarded points under the notability evaluation criteria.

**General Comments** 

•

•

- Height (in metres): 25.74
  - Canopy Spread (in metres): 32
- GBH (Girth at Breast Height in metres): 4.54 •





matamata piako district council

# Picture Reference: 184f





## **Tree Evaluation Score Sheet**

3	
Name of Tree:	Liriodendron tulipifra (Tulip Tree)
Property Address:	6 Meura Street, matamata
Legal Description:	Blk: XXI Twn: MATAMATA
Assessment:	3033
Parcel:	30892

184 Ma

### **Condition Evaluation**

Existing Tree Number:

Points	3	9	15	21	27	Score
Form	Poor	Moderate	Good	Very good	Specimen	15
Occurrence	Predominant	Common	Infrequent	Rare	Very Rare	9
Vigour/Vitality	Poor	Some	Good	Very good	Excellent	15
Function	Minor	Useful	Important	Significant	Major	9
Age (years)	10+	20+	40+	80+	100+	21
					Subtotal:	<b>69</b>

#### **Amenity Evaluation**

Points	3	9	15	21	27	Score
Stature (m)	3 to 8	9 to 14	15 to 20	21 to 26	27+	27
Visibility (km)	0.5	1	2	4	8	3
Proximity	Forest	Parkland	Group 10+	Group3+	Solitary	15
Role	Minor	Moderate	Important	Significant	Major	15
Climate	Minor	Moderate	Important	Significant	Major	3
			•	•	Subtotal:	<b>63</b>

Subtotal:

#### **Notability Evaluation**

Points	3	9	15	21	27	Score
Feature	Local	District	Regional	National	International	0
Form	Local	District	Regional	National	International	0
Age 100+	Local	District	Regional	National	International	0
Association	Local	District	Regional	National	International	0
Commemoration	Local	District	Regional	National	International	0
Remnant	Local	District	Regional	National	International	0
Relict	Local	District	Regional	National	International	0
Source	Local	District	Regional	National	International	0
Rarity	Local	District	Regional	National	International	0
Endangered	Local	District	Regional	National	International	0
					Subtotal:	0

**Total Points** 

132

**Notability Comments:** 

Note: Only trees with particular values are awarded points under the notability evaluation criteria.

**General Comments** 

- Height (in metres): 30.79
- Canopy Spread (in metres): 23.6 •
- GBH (Girth at Breast Height in metres): 5.39 •



Picture Reference: 184g



## **Tree Evaluation Score Sheet**

184 Ma

5	
Name of Tree:	Dacrydium cupressinum (Rimu)
Property Address:	6 Meura Street, matamata
Legal Description:	Blk: X Twn: MATAMATA
Assessment:	3033
Parcel:	30891

### **Condition Evaluation**

Existing Tree Number:

Points	3	9	15	21	27	Score
Form	Poor	Moderate	Good	Very good	Specimen	15
Occurrence	Predominant	Common	Infrequent	Rare	Very Rare	15
Vigour/Vitality	Poor	Some	Good	Very good	Excellent	21
Function	Minor	Useful	Important	Significant	Major	9
Age (years)	10+	20+	40+	80+	100+	15
					Subtotal:	75

#### **Amenity Evaluation**

Points	3	9	15	21	27	Score
Stature (m)	3 to 8	9 to 14	15 to 20	21 to 26	27+	21
Visibility (km)	0.5	1	2	4	8	3
Proximity	Forest	Parkland	Group 10+	Group3+	Solitary	15
Role	Minor	Moderate	Important	Significant	Major	15
Climate	Minor	Moderate	Important	Significant	Major	3
	÷		·	•	Subtotal:	57

Subtotal:

#### **Notability Evaluation**

Points	3	9	15	21	27	Score
Feature	Local	District	Regional	National	International	0
Form	Local	District	Regional	National	International	0
Age 100+	Local	District	Regional	National	International	0
Association	Local	District	Regional	National	International	0
Commemoration	Local	District	Regional	National	International	0
Remnant	Local	District	Regional	National	International	0
Relict	Local	District	Regional	National	International	0
Source	Local	District	Regional	National	International	0
Rarity	Local	District	Regional	National	International	0
Endangered	Local	District	Regional	National	International	0
					Subtotal:	0

**Total Points** 

132

**Notability Comments:** 

Note: Only trees with particular values are awarded points under the notability evaluation criteria.

**General Comments** 

•

.

- Height (in metres): Canopy Spread (in metres):
- 21.4 11
- GBH (Girth at Breast Height in metres): 3.1 @ 1m •





# Picture Reference: 184i



## **Tree Evaluation Score Sheet**

184 Ma

Ũ	
Name of Tree:	Quercus robur (Oak)
Property Address:	6 Meura Street, matamata
Legal Description:	Blk: X Twn: MATAMATA
Assessment:	3033
Parcel:	30891

### **Condition Evaluation**

Existing Tree Number:

Points	3	9	15	21	27	Score
Form	Poor	Moderate	Good	Very good	Specimen	15
Occurrence	Predominant	Common	Infrequent	Rare	Very Rare	9
Vigour/Vitality	Poor	Some	Good	Very good	Excellent	15
Function	Minor	Useful	Important	Significant	Major	15
Age (years)	10+	20+	40+	80+	100+	21
					Subtotal:	75

#### **Amenity Evaluation**

Points	3	9	15	21	27	Score
Stature (m)	3 to 8	9 to 14	15 to 20	21 to 26	27+	27
Visibility (km)	0.5	1	2	4	8	3
Proximity	Forest	Parkland	Group 10+	Group3+	Solitary	15
Role	Minor	Moderate	Important	Significant	Major	15
Climate	Minor	Moderate	Important	Significant	Major	9
	•	•			Subtotal:	<b>69</b>

Subtotal:

#### **Notability Evaluation**

Points	3	9	15	21	27	Score
Feature	Local	District	Regional	National	International	0
Form	Local	District	Regional	National	International	0
Age 100+	Local	District	Regional	National	International	0
Association	Local	District	Regional	National	International	0
Commemoration	Local	District	Regional	National	International	0
Remnant	Local	District	Regional	National	International	0
Relict	Local	District	Regional	National	International	0
Source	Local	District	Regional	National	International	0
Rarity	Local	District	Regional	National	International	0
Endangered	Local	District	Regional	National	International	0
					Subtotal:	0

**Total Points** 

21.2

144

**Notability Comments:** 

Note: Only trees with particular values are awarded points under the notability evaluation criteria.

**General Comments** 

- Height (in metres):
- Canopy Spread (in metres): 30 •
- GBH (Girth at Breast Height in metres): 4.47 •





# Picture Reference: 184a



## **Tree Evaluation Score Sheet**

87,87A

5	,
Name of Tree:	Liriodendron tulipifra (Tulip)
Property Address:	Mowbray Road, Waharoa
Legal Description:	Sec 10 Blk: X Twn: WAHAROA
Assessment:	26183
Parcel:	30629

### **Condition Evaluation**

Existing Tree Number:

Points	3	9	15	21	27	Score
Form	Poor	Moderate	Good	Very good	Specimen	15
Occurrence	Predominant	Common	Infrequent	Rare	Very Rare	9
Vigour/Vitality	Poor	Some	Good	Very good	Excellent	15
Function	Minor	Useful	Important	Significant	Major	9
Age (years)	10+	20+	40+	80+	100+	21
					Subtotal:	<b>69</b>

#### **Amenity Evaluation**

Points	3	9	15	21	27	Score
Stature (m)	3 to 8	9 to 14	15 to 20	21 to 26	27+	27
Visibility (km)	0.5	1	2	4	8	9
Proximity	Forest	Parkland	Group 10+	Group3+	Solitary	21
Role	Minor	Moderate	Important	Significant	Major	15
Climate	Minor	Moderate	Important	Significant	Major	9
	·	·			Subtotal:	81

Subtotal:

#### **Notability Evaluation**

Points	3	9	15	21	27	Score
Feature	Local	District	Regional	National	International	3
Form	Local	District	Regional	National	International	0
Age 100+	Local	District	Regional	National	International	0
Association	Local	District	Regional	National	International	0
Commemoration	Local	District	Regional	National	International	0
Remnant	Local	District	Regional	National	International	0
Relict	Local	District	Regional	National	International	0
Source	Local	District	Regional	National	International	0
Rarity	Local	District	Regional	National	International	0
Endangered	Local	District	Regional	National	International	0
					Subtotal:	3

**Total Points** 

33.6

153

matamata

district council

niako

**Notability Comments:** 

Note: Only trees with particular values are awarded points under the notability evaluation criteria.

**General Comments** 


•

- Height (in metres):
- Canopy Spread (in metres): 32
- GBH (Girth at Breast Height in metres): 6.9 •





# Picture Reference: 87a



## **Tree Evaluation Score Sheet**

Existing Tree Number:	87,87A
Name of Tree:	Ulmus procera (Elm)
Property Address:	Mowbray Road, Waharoa
Legal Description:	Sec 10 Blk: X Twn: WAHAROA
Assessment:	26183
Parcel:	30629

### **Condition Evaluation**

Points	3	9	15	21	27	Score
Form	Poor	Moderate	Good	Very good	Specimen	15
Occurrence	Predominant	Common	Infrequent	Rare	Very Rare	9
Vigour/Vitality	Poor	Some	Good	Very good	Excellent	15
Function	Minor	Useful	Important	Significant	Major	9
Age (years)	10+	20+	40+	80+	100+	21
					Subtotal:	69

#### **Amenity Evaluation**

Points	3	9	15	21	27	Score
Stature (m)	3 to 8	9 to 14	15 to 20	21 to 26	27+	27
Visibility (km)	0.5	1	2	4	8	9
Proximity	Forest	Parkland	Group 10+	Group3+	Solitary	21
Role	Minor	Moderate	Important	Significant	Major	15
Climate	Minor	Moderate	Important	Significant	Major	9
	•	·			Subtotal:	81

#### **Notability Evaluation**

Points	3	9	15	21	27	Score
Feature	Local	District	Regional	National	International	3
Form	Local	District	Regional	National	International	0
Age 100+	Local	District	Regional	National	International	0
Association	Local	District	Regional	National	International	0
Commemoration	Local	District	Regional	National	International	0
Remnant	Local	District	Regional	National	International	0
Relict	Local	District	Regional	National	International	0
Source	Local	District	Regional	National	International	0
Rarity	Local	District	Regional	National	International	0
Endangered	Local	District	Regional	National	International	0
					Subtotal:	3

**Total Points** 

33.3

153

Notability Comments:

**Note**: Only trees with particular values are awarded points under the notability evaluation criteria.

**General Comments** 


•

- Height (in metres):
- Canopy Spread (in metres): 21
- GBH (Girth at Breast Height in metres): 4.9





# Picture Reference: 87b



## **Tree Evaluation Score Sheet**

Existing Tree Number:	108
Name of Tree:	Quercus robor (English Oak)
Property Address: Legal Description: Assessment: Parcel:	198 Taihoa South Road, RD 3, Matamata Lot 1 DP 14047 1156 13740

### **Condition Evaluation**

Points	3	9	15	21	27	Score
Form	Poor	Moderate	Good	Very good	Specimen	15
Occurrence	Predominant	Common	Infrequent	Rare	Very Rare	9
Vigour/Vitality	Poor	Some	Good	Very good	Excellent	15
Function	Minor	Useful	Important	Significant	Major	15
Age (years)	10+	20+	40+	80+	100+	15
					Subtotal:	<b>69</b>

#### **Amenity Evaluation**

Points	3	9	15	21	27	Score
Stature (m)	3 to 8	9 to 14	15 to 20	21 to 26	27+	27
Visibility (km)	0.5	1	2	4	8	3
Proximity	Forest	Parkland	Group 10+	Group3+	Solitary	15
Role	Minor	Moderate	Important	Significant	Major	15
Climate	Minor	Moderate	Important	Significant	Major	9
				-	Subtotal:	<mark>69</mark>

# **Notability Evaluation**

Points	3	9	15	21	27	Score
Feature	Local	District	Regional	National	International	0
Form	Local	District	Regional	National	International	15
Age 100+	Local	District	Regional	National	International	0
Association	Local	District	Regional	National	International	0
Commemoration	Local	District	Regional	National	International	0
Remnant	Local	District	Regional	National	International	3
Relict	Local	District	Regional	National	International	0
Source	Local	District	Regional	National	International	0
Rarity	Local	District	Regional	National	International	0
Endangered	Local	District	Regional	National	International	0
					Subtotal:	141

**Total Points** 

**Notability Comments:** Note: Only trees with particular values are awarded points under the notability evaluation criteria.

The trees form an avenue where the original road was located.

**General Comments** 

- Height (in metres): NA 20
- Canopy Spread (in metres): •

•

GBH (Girth at Breast Height in metres): 3.19 •







# Picture Reference: 108



## **Tree Evaluation Score Sheet**

Existing Tree Number:	108A
Name of Tree:	Quercus robur (English Oak)
Property Address: Legal Description: Assessment: Parcel:	366 Taihoa South Road, Matamata Lot 1 DP 370679 38491 38459

## **Condition Evaluation**

Points	3	9	15	21	27	Score
Form	Poor	Moderate	Good	Very good	Specimen	15
Occurrence	Predominant	Common	Infrequent	Rare	Very Rare	9
Vigour/Vitality	Poor	Some	Good	Very good	Excellent	15
Function	Minor	Useful	Important	Significant	Major	15
Age (years)	10+	20+	40+	80+	100+	15
					Subtotal:	69

#### **Amenity Evaluation**

Points	3	9	15	21	27	Score
Stature (m)	3 to 8	9 to 14	15 to 20	21 to 26	27+	27
Visibility (km)	0.5	1	2	4	8	3
Proximity	Forest	Parkland	Group 10+	Group3+	Solitary	15
Role	Minor	Moderate	Important	Significant	Major	15
Climate	Minor	Moderate	Important	Significant	Major	9
		·	·		Subtotal:	69

#### **Notability Evaluation**

Points	3	9	15	21	27	Score
Feature	Local	District	Regional	National	International	0
Form	Local	District	Regional	National	International	15
Age 100+	Local	District	Regional	National	International	0
Association	Local	District	Regional	National	International	0
Commemoration	Local	District	Regional	National	International	0
Remnant	Local	District	Regional	National	International	3
Relict	Local	District	Regional	National	International	0
Source	Local	District	Regional	National	International	0
Rarity	Local	District	Regional	National	International	0
Endangered	Local	District	Regional	National	International	0
					Subtotal:	141

matamata

district council

piako

**Total Points** 

**Notability Comments:** Note: Only trees with particular values are awarded points under the notability evaluation criteria.

The trees form an avenue where the original road was located.

**General Comments** 

- Height (in metres): 25 20
- Canopy Spread (in metres): •
  - GBH (Girth at Breast Height in metres): 2.93 •



Picture Reference: 108a

