Matamata

Tree Evaluation Score Sheet

7

Existing Tree Number:



Name of Tree: Fagus sylvatica purperea (Copper Beech) Property Address: 331 303A Walton Road, RD 1, Walton 3475 Lot 2 DP 427665 Lot 1 DP 315233 Legal Description: Assessment: 42313-34540 Parcel: 47887 34517

Condition Evaluation

Points	3	9	15	21	27	Score
Form	Poor	Moderate	Good	Very good	Specimen	15
Occurrence	Predominant	Common	Infrequent	Rare	Very Rare	15
Vigour/Vitality	Poor	Some	Good	Very good	Excellent	15
Function	Minor	Useful	Important	Significant	Major	9
Age (years)	10+	20+	40+	80+	100+	21
					Subtotal:	75

Amenity Evaluation

Points	3	9	15	21	27	Score
Stature (m)	3 to 8	9 to 14	15 to 20	21 to 26	27+	27
Visibility (km)	0.5	1	2	4	8	9
Proximity	Forest	Parkland	Group 10+	Group3+	Solitary	21
Role	Minor	Moderate	Important	Significant	Major	21
Climate	Minor	Moderate	Important	Significant	Major	9
		•			Subtotal:	87

Notability Evaluation

Points	3	9	15	21	27	Score
Feature	Local	District	Regional	National	International	0
Form	Local	District	Regional	National	International	0
Age 100+	Local	District	Regional	National	International	0
Association	Local	District	Regional	National	International	0
Commemoration	Local	District	Regional	National	International	0
Remnant	Local	District	Regional	National	International	0
Relict	Local	District	Regional	National	International	0
Source	Local	District	Regional	National	International	0
Rarity	Local	District	Regional	National	International	0
Endangered	Local	District	Regional	National	International	0
					Subtotal:	0

Total Points

162

Notability Comments:

Note: Only trees with particular values are awarded points under the notability evaluation criteria.

General Comments

- Height (in metres): 15.48
- Canopy Spread (in metres): 28
- GBH (Girth at Breast Height in metres): 5.83



Picture Reference: 7b





Tree Evaluation Score Sheet

Existing Tree Number: 7/1



Name of Tree: Agathis australis (Kauri) Property Address: 303BA Walton Road, RD 1, Walton 3475 Legal Description: Lot 2 1 DP 315233 Assessment: 6754 34540 Parcel: 34518 34517

Condition Evaluation

Points	3	9	15	21	27	Score
Form	Poor	Moderate	Good	Very good	Specimen	15
Occurrence	Predominant	Common	Infrequent	Rare	Very Rare	15
Vigour/Vitality	Poor	Some	Good	Very good	Excellent	15
Function	Minor	Useful	Important	Significant	Major	9
Age (years)	10+	20+	40+	80+	100+	21
					Subtotal:	75

Amenity Evaluation

Points	3	9	15	21	27	Score
Stature (m)	3 to 8	9 to 14	15 to 20	21 to 26	27+	15
Visibility (km)	0.5	1	2	4	8	9
Proximity	Forest	Parkland	Group 10+	Group3+	Solitary	21
Role	Minor	Moderate	Important	Significant	Major	21
Climate	Minor	Moderate	Important	Significant	Major	3
					Subtotal:	69

Notability Evaluation

Points	3	9	15	21	27	Score
Feature	Local	District	Regional	National	International	3
Form	Local	District	Regional	National	International	0
Age 100+	Local	District	Regional	National	International	0
Association	Local	District	Regional	National	International	0
Commemoration	Local	District	Regional	National	International	0
Remnant	Local	District	Regional	National	International	0
Relict	Local	District	Regional	National	International	0
Source	Local	District	Regional	National	International	0
Rarity	Local	District	Regional	National	International	0
Endangered	Local	District	Regional	National	International	0
					Subtotal:	3

Total Points

17.6

147

Notability Comments:

Note: Only trees with particular values are awarded points under the notability evaluation criteria.

General Comments

- Height (in metres):
- Canopy Spread (in metres): 11
- GBH (Girth at Breast Height in metres): 3.06



Picture Reference: 7a



Tree Evaluation Score Sheet

8

Existing Tree Number:



Name of Tree: Acer pseudoplatnus (Sycamore) Property Address: 274A-274B Walton Road, RD 1, Walton 3475 Part Lot 1 DP 7329 Legal Description: Assessment: 6896 Parcel: 28191

Condition Evaluation

Points	3	9	15	21	27	Score
Form	Poor	Moderate	Good	Very good	Specimen	9
Occurrence	Predominant	Common	Infrequent	Rare	Very Rare	15
Vigour/Vitality	Poor	Some	Good	Very good	Excellent	15
Function	Minor	Useful	Important	Significant	Major	9
Age (years)	10+	20+	40+	80+	100+	21
	-				Subtotal:	69

Amenity Evaluation

Points	3	9	15	21	27	Score
Stature (m)	3 to 8	9 to 14	15 to 20	21 to 26	27+	21
Visibility (km)	0.5	1	2	4	8	9
Proximity	Forest	Parkland	Group 10+	Group3+	Solitary	15
Role	Minor	Moderate	Important	Significant	Major	15
Climate	Minor	Moderate	Important	Significant	Major	9
					Subtotal:	69

Notability Evaluation

Points	3	9	15	21	27	Score
Feature	Local	District	Regional	National	International	0
Form	Local	District	Regional	National	International	0
Age 100+	Local	District	Regional	National	International	0
Association	Local	District	Regional	National	International	0
Commemoration	Local	District	Regional	National	International	0
Remnant	Local	District	Regional	National	International	0
Relict	Local	District	Regional	National	International	0
Source	Local	District	Regional	National	International	0
Rarity	Local	District	Regional	National	International	0
Endangered	Local	District	Regional	National	International	0
					Subtotal:	0

Total Points

22.7

138

Notability Comments:

Note: Only trees with particular values are awarded points under the notability evaluation criteria.

General Comments

- Height (in metres):
- Canopy Spread (in metres): 21
- GBH (Girth at Breast Height in metres): 5.05



Picture Reference: 8





Tree Evaluation Score Sheet

Existing Tree Number:



Name of Tree: Podocarpus totara (Totara) Property Address: 411-413 Wardville Road, RD 1, Waharoa Part Lot 9 DP 2838 Legal Description: Assessment: 7155 Parcel: 19739

9

Condition Evaluation

Points	3	9	15	21	27	Score
Form	Poor	Moderate	Good	Very good	Specimen	15
Occurrence	Predominant	Common	Infrequent	Rare	Very Rare	9
Vigour/Vitality	Poor	Some	Good	Very good	Excellent	15
Function	Minor	Useful	Important	Significant	Major	9
Age (years)	10+	20+	40+	80+	100+	15
					Subtotal:	63

Amenity Evaluation

Points	3	9	15	21	27	Score
Stature (m)	3 to 8	9 to 14	15 to 20	21 to 26	27+	15
Visibility (km)	0.5	1	2	4	8	3
Proximity	Forest	Parkland	Group 10+	Group3+	Solitary	15
Role	Minor	Moderate	Important	Significant	Major	9
Climate	Minor	Moderate	Important	Significant	Major	9
	•	·			Subtotal:	51

Subtotal:

Notability Evaluation

Points	3	9	15	21	27	Score
Feature	Local	District	Regional	National	International	0
Form	Local	District	Regional	National	International	0
Age 100+	Local	District	Regional	National	International	0
Association	Local	District	Regional	National	International	0
Commemoration	Local	District	Regional	National	International	0
Remnant	Local	District	Regional	National	International	0
Relict	Local	District	Regional	National	International	0
Source	Local	District	Regional	National	International	0
Rarity	Local	District	Regional	National	International	0
Endangered	Local	District	Regional	National	International	0
					Subtotal:	0

Total Points

17.5

114

Notability Comments:

Note: Only trees with particular values are awarded points under the notability evaluation criteria.

General Comments

- Height (in metres):
- Canopy Spread (in metres): 14
- GBH (Girth at Breast Height in metres): 3.93



Picture Reference: 9b



Tree Evaluation Score Sheet

Existing Tree Number:



Name of Tree: Podocarpus totara (Totara) Property Address: 411-413 Wardville Road, RD 1, Waharoa Part Lot 9 DP 2838 Legal Description: Assessment: 7155 Parcel: 19739

9

Condition Evaluation

Points	3	9	15	21	27	Score
Form	Poor	Moderate	Good	Very good	Specimen	15
Occurrence	Predominant	Common	Infrequent	Rare	Very Rare	9
Vigour/Vitality	Poor	Some	Good	Very good	Excellent	15
Function	Minor	Useful	Important	Significant	Major	9
Age (years)	10+	20+	40+	80+	100+	15
					Subtotal:	63

Amenity Evaluation

Points	3	9	15	21	27	Score
Stature (m)	3 to 8	9 to 14	15 to 20	21 to 26	27+	15
Visibility (km)	0.5	1	2	4	8	3
Proximity	Forest	Parkland	Group 10+	Group3+	Solitary	15
Role	Minor	Moderate	Important	Significant	Major	9
Climate	Minor	Moderate	Important	Significant	Major	9
					Subtotal:	51

Subtotal:

Notability Evaluation

Points	3	9	15	21	27	Score
Feature	Local	District	Regional	National	International	0
Form	Local	District	Regional	National	International	0
Age 100+	Local	District	Regional	National	International	0
Association	Local	District	Regional	National	International	0
Commemoration	Local	District	Regional	National	International	0
Remnant	Local	District	Regional	National	International	0
Relict	Local	District	Regional	National	International	0
Source	Local	District	Regional	National	International	0
Rarity	Local	District	Regional	National	International	0
Endangered	Local	District	Regional	National	International	0
					Subtotal:	0

Total Points

13.2

114

Notability Comments:


Note: Only trees with particular values are awarded points under the notability evaluation criteria.

General Comments

- Height (in metres):
- Canopy Spread (in metres): 12
- GBH (Girth at Breast Height in metres): 2.96



Picture Reference: 9c



Tree Evaluation Score Sheet

Existing Tree Number:



Name of Tree: Podocarpus totara (Totara) Property Address: 411-413 Wardville Road, RD 1, Waharoa Part Lot 9 DP 2838 Legal Description: Assessment: 7155 Parcel: 19739

9

Condition Evaluation

Points	3	9	15	21	27	Score
Form	Poor	Moderate	Good	Very good	Specimen	15
Occurrence	Predominant	Common	Infrequent	Rare	Very Rare	9
Vigour/Vitality	Poor	Some	Good	Very good	Excellent	15
Function	Minor	Useful	Important	Significant	Major	9
Age (years)	10+	20+	40+	80+	100+	15
					Subtotal:	63

Amenity Evaluation

Points	3	9	15	21	27	Score
Stature (m)	3 to 8	9 to 14	15 to 20	21 to 26	27+	15
Visibility (km)	0.5	1	2	4	8	3
Proximity	Forest	Parkland	Group 10+	Group3+	Solitary	15
Role	Minor	Moderate	Important	Significant	Major	9
Climate	Minor	Moderate	Important	Significant	Major	9
	•	·			Subtotal:	51

Subtotal:

Notability Evaluation

Points	3	9	15	21	27	Score
Feature	Local	District	Regional	National	International	0
Form	Local	District	Regional	National	International	0
Age 100+	Local	District	Regional	National	International	0
Association	Local	District	Regional	National	International	0
Commemoration	Local	District	Regional	National	International	0
Remnant	Local	District	Regional	National	International	0
Relict	Local	District	Regional	National	International	0
Source	Local	District	Regional	National	International	0
Rarity	Local	District	Regional	National	International	0
Endangered	Local	District	Regional	National	International	0
					Subtotal:	0

Total Points

17.3

114

Notability Comments:

Note: Only trees with particular values are awarded points under the notability evaluation criteria.

General Comments

- Height (in metres):
- Canopy Spread (in metres): 14
- GBH (Girth at Breast Height in metres): 3.15



Picture Reference: 9d



Tree Evaluation Score Sheet

9

Existing Tree Number:

Nome of Trees	Acor pool deplotance (Charmone)
Name of Tree:	Acer pseudoplatnus (Sycamore)
Property Address:	411-413 Wardville Road, RD 1, Waharoa
Legal Description:	Part Lot 9 DP 2838
Assessment:	7155
Parcel:	19739

Condition Evaluation

Points	3	9	15	21	27	Score
Form	Poor	Moderate	Good	Very good	Specimen	9
Occurrence	Predominant	Common	Infrequent	Rare	Very Rare	15
Vigour/Vitality	Poor	Some	Good	Very good	Excellent	15
Function	Minor	Useful	Important	Significant	Major	15
Age (years)	10+	20+	40+	80+	100+	15
		-			Subtotal:	69

Amenity Evaluation

Points	3	9	15	21	27	Score
Stature (m)	3 to 8	9 to 14	15 to 20	21 to 26	27+	15
Visibility (km)	0.5	1	2	4	8	3
Proximity	Forest	Parkland	Group 10+	Group3+	Solitary	15
Role	Minor	Moderate	Important	Significant	Major	9
Climate	Minor	Moderate	Important	Significant	Major	9
					Subtotal:	51

Notability Evaluation

Points	3	9	15	21	27	Score
Feature	Local	District	Regional	National	International	0
Form	Local	District	Regional	National	International	0
Age 100+	Local	District	Regional	National	International	0
Association	Local	District	Regional	National	International	0
Commemoration	Local	District	Regional	National	International	0
Remnant	Local	District	Regional	National	International	0
Relict	Local	District	Regional	National	International	0
Source	Local	District	Regional	National	International	0
Rarity	Local	District	Regional	National	International	0
Endangered	Local	District	Regional	National	International	0
					Subtotal:	0

Total Points

15.5

120

matamata

district council

piako

Notability Comments:


Note: Only trees with particular values are awarded points under the notability evaluation criteria.

General Comments

- Height (in metres):
- Canopy Spread (in metres): 16 •
- GBH (Girth at Breast Height in metres): 2.73



Picture Reference: 9a



Tree Evaluation Score Sheet

Existing Tree Number:



Name of Tree:Agathis australis (Kauri)Property Address:411-413 Wardville Road, RD 1, WaharoaLegal Description:Part Lot 9 DP 2838Assessment:7155Parcel:19739

9

Condition Evaluation

Points	3	9	15	21	27	Score
Form	Poor	Moderate	Good	Very good	Specimen	15
Occurrence	Predominant	Common	Infrequent	Rare	Very Rare	15
Vigour/Vitality	Poor	Some	Good	Very good	Excellent	21
Function	Minor	Useful	Important	Significant	Major	9
Age (years)	10+	20+	40+	80+	100+	15
			-		Subtotal:	75

Amenity Evaluation

Points	3	9	15	21	27	Score
Stature (m)	3 to 8	9 to 14	15 to 20	21 to 26	27+	9
Visibility (km)	0.5	1	2	4	8	3
Proximity	Forest	Parkland	Group 10+	Group3+	Solitary	21
Role	Minor	Moderate	Important	Significant	Major	9
Climate	Minor	Moderate	Important	Significant	Major	9
	·				Subtotal:	51

Cubic

Notability Evaluation

Points	3	9	15	21	27	Score
Feature	Local	District	Regional	National	International	0
Form	Local	District	Regional	National	International	0
Age 100+	Local	District	Regional	National	International	0
Association	Local	District	Regional	National	International	0
Commemoration	Local	District	Regional	National	International	0
Remnant	Local	District	Regional	National	International	0
Relict	Local	District	Regional	National	International	0
Source	Local	District	Regional	National	International	0
Rarity	Local	District	Regional	National	International	0
Endangered	Local	District	Regional	National	International	0
					Subtotal:	0

Total Points

13.3

8

126

Notability Comments:


Note: Only trees with particular values are awarded points under the notability evaluation criteria.

General Comments

- Height (in metres):
- Canopy Spread (in metres):
- GBH (Girth at Breast Height in metres): 2.17



Picture Reference: 9e



Tree Evaluation Score Sheet

9

Existing Tree Number:

Name of Tree: Property Address:	Ginkgo bilboba (Memorial Ginkgo) 411-413 Wardville Road, RD 1, Waharoa
Legal Description:	Part Lot 9 DP 2838
Assessment:	7155
Parcel:	19739

Condition Evaluation

Points	3	9	15	21	27	Score
Form	Poor	Moderate	Good	Very good	Specimen	15
Occurrence	Predominant	Common	Infrequent	Rare	Very Rare	15
Vigour/Vitality	Poor	Some	Good	Very good	Excellent	15
Function	Minor	Useful	Important	Significant	Major	9
Age (years)	10+	20+	40+	80+	100+	15
		-			Subtotal:	69

Amenity Evaluation

Points	3	9	15	21	27	Score
Stature (m)	3 to 8	9 to 14	15 to 20	21 to 26	27+	21
Visibility (km)	0.5	1	2	4	8	3
Proximity	Forest	Parkland	Group 10+	Group3+	Solitary	21
Role	Minor	Moderate	Important	Significant	Major	15
Climate	Minor	Moderate	Important	Significant	Major	9
	-	•	•	·	Subtotal:	<mark>69</mark>

Notability Evaluation

Points	3	9	15	21	27	Score
Feature	Local	District	Regional	National	International	0
Form	Local	District	Regional	National	International	0
Age 100+	Local	District	Regional	National	International	0
Association	Local	District	Regional	National	International	0
Commemoration	Local	District	Regional	National	International	3
Remnant	Local	District	Regional	National	International	0
Relict	Local	District	Regional	National	International	0
Source	Local	District	Regional	National	International	0
Rarity	Local	District	Regional	National	International	0
Endangered	Local	District	Regional	National	International	0
					Subtotal:	3

Total Points

12

141

matamata

district council

piako

Notability Comments: Note: Only trees with particular values are awarded points under the notability evaluation criteria. Planted as a memorial to one of Wardville's early residents.

General Comments

•

- Height (in metres):
 - Canopy Spread (in metres): 20.1
- GBH (Girth at Breast Height in metres): 3.13 @ 1m •



Picture Reference: 9f





Tree Evaluation Score Sheet

Name of Tree:	Acer pseudoplatnus (Sycamore)
Property Address:	Dunlop Road, Waharoa
Legal Description:	Part Lot 14 DP 850
Assessment:	933
Parcel:	13517

Condition Evaluation

Points	3	9	15	21	27	Score
Form	Poor	Moderate	Good	Very good	Specimen	9
Occurrence	Predominant	Common	Infrequent	Rare	Very Rare	15
Vigour/Vitality	Poor	Some	Good	Very good	Excellent	9
Function	Minor	Useful	Important	Significant	Major	9
Age (years)	10+	20+	40+	80+	100+	15
					Subtotal:	57

Amenity Evaluation

Points	3	9	15	21	27	Score
Stature (m)	3 to 8	9 to 14	15 to 20	21 to 26	27+	15
Visibility (km)	0.5	1	2	4	8	3
Proximity	Forest	Parkland	Group 10+	Group3+	Solitary	27
Role	Minor	Moderate	Important	Significant	Major	21
Climate	Minor	Moderate	Important	Significant	Major	3
		•	-	•	Subtotal:	69

Notability Evaluation

Points	3	9	15	21	27	Score
Feature	Local	District	Regional	National	International	0
Form	Local	District	Regional	National	International	0
Age 100+	Local	District	Regional	National	International	0
Association	Local	District	Regional	National	International	0
Commemoration	Local	District	Regional	National	International	0
Remnant	Local	District	Regional	National	International	0
Relict	Local	District	Regional	National	International	0
Source	Local	District	Regional	National	International	0
Rarity	Local	District	Regional	National	International	0
Endangered	Local	District	Regional	National	International	0
					Subtotal:	0

Total Points

13.7

126

Notability Comments:

Note: Only trees with particular values are awarded points under the notability evaluation criteria.

General Comments

•

- Height (in metres):
 - Canopy Spread (in metres): 17
- GBH (Girth at Breast Height in metres): 2.7





Picture Reference: 13



Tree Evaluation Score Sheet

Name of Trees	
Existing Tree Number:	88

Name of Tree: Property Address:	Tilia europa (Linden Lime) 16 Mills Street, Waharoa
Legal Description:	Sec 26: Twn: WAHAROA
Assessment:	11709
Parcel:	30568

Condition Evaluation

Points	3	9	15	21	27	Score
Form	Poor	Moderate	Good	Very good	Specimen	9
Occurrence	Predominant	Common	Infrequent	Rare	Very Rare	15
Vigour/Vitality	Poor	Some	Good	Very good	Excellent	15
Function	Minor	Useful	Important	Significant	Major	9
Age (years)	10+	20+	40+	80+	100+	15
					Subtotal:	63

Amenity Evaluation

Points	3	9	15	21	27	Score
Stature (m)	3 to 8	9 to 14	15 to 20	21 to 26	27+	27
Visibility (km)	0.5	1	2	4	8	3
Proximity	Forest	Parkland	Group 10+	Group3+	Solitary	15
Role	Minor	Moderate	Important	Significant	Major	15
Climate	Minor	Moderate	Important	Significant	Major	9
			•		Subtotal:	69

Notability Evaluation

Points	3	9	15	21	27	Score
Feature	Local	District	Regional	National	International	0
Form	Local	District	Regional	National	International	0
Age 100+	Local	District	Regional	National	International	0
Association	Local	District	Regional	National	International	0
Commemoration	Local	District	Regional	National	International	0
Remnant	Local	District	Regional	National	International	0
Relict	Local	District	Regional	National	International	0
Source	Local	District	Regional	National	International	0
Rarity	Local	District	Regional	National	International	0
Endangered	Local	District	Regional	National	International	0
					Subtotal:	0

Total Points

132

Notability Comments:

Note: Only trees with particular values are awarded points under the notability evaluation criteria.

General Comments

.

- Height (in metres): 19.07
- Canopy Spread (in metres): 14 .
- GBH (Girth at Breast Height in metres): 2.22 •





Picture Reference: 88





Tree Evaluation Score Sheet

Existing Tree N	umber: 95
-----------------	-----------

Name of Tree:	Quercus robur (Oak)
Property Address:	Tower Road, RD 1, Matamata
Legal Description:	Lot 1 DPS 19768
Assessment:	42198
Parcel:	31057

Condition Evaluation

Points	3	9	15	21	27	Score
Form	Poor	Moderate	Good	Very good	Specimen	9
Occurrence	Predominant	Common	Infrequent	Rare	Very Rare	9
Vigour/Vitality	Poor	Some	Good	Very good	Excellent	15
Function	Minor	Useful	Important	Significant	Major	9
Age (years)	10+	20+	40+	80+	100+	27
					Subtotal:	69

Amenity Evaluation

Points	3	9	15	21	27	Score
Stature (m)	3 to 8	9 to 14	15 to 20	21 to 26	27+	15
Visibility (km)	0.5	1	2	4	8	9
Proximity	Forest	Parkland	Group 10+	Group3+	Solitary	21
Role	Minor	Moderate	Important	Significant	Major	15
Climate	Minor	Moderate	Important	Significant	Major	9
	•		•		Subtotal:	69

Notability Evaluation

Points	3	9	15	21	27	Score
Feature	Local	District	Regional	National	International	0
Form	Local	District	Regional	National	International	0
Age 100+	Local	District	Regional	National	International	0
Association	Local	District	Regional	National	International	0
Commemoration	Local	District	Regional	National	International	0
Remnant	Local	District	Regional	National	International	0
Relict	Local	District	Regional	National	International	0
Source	Local	District	Regional	National	International	0
Rarity	Local	District	Regional	National	International	0
Endangered	Local	District	Regional	National	International	0
					Subtotal:	0

Total Points

20.6

138

matamata

district council

piako

Notability Comments:


Note: Only trees with particular values are awarded points under the notability evaluation criteria.

General Comments

- Height (in metres):
- Canopy Spread (in metres): 19 •
- GBH (Girth at Breast Height in metres): 3.01



Picture Reference: 95c



Tree Evaluation Score Sheet

Existing Tree N	umber: 95
-----------------	-----------

Name of Tree:	Quercus robur (Oak)
Property Address:	Tower Road, RD 1, Matamata
Legal Description:	Lot 1 DPS 19768
Assessment:	42198
Parcel:	31057

Condition Evaluation

Points	3	9	15	21	27	Score
Form	Poor	Moderate	Good	Very good	Specimen	9
Occurrence	Predominant	Common	Infrequent	Rare	Very Rare	9
Vigour/Vitality	Poor	Some	Good	Very good	Excellent	15
Function	Minor	Useful	Important	Significant	Major	9
Age (years)	10+	20+	40+	80+	100+	27
					Subtotal:	69

Amenity Evaluation

Points	3	9	15	21	27	Score
Stature (m)	3 to 8	9 to 14	15 to 20	21 to 26	27+	15
Visibility (km)	0.5	1	2	4	8	9
Proximity	Forest	Parkland	Group 10+	Group3+	Solitary	21
Role	Minor	Moderate	Important	Significant	Major	15
Climate	Minor	Moderate	Important	Significant	Major	9
		·	•	•	Subtotal:	69

Notability Evaluation

Points	3	9	15	21	27	Score
Feature	Local	District	Regional	National	International	0
Form	Local	District	Regional	National	International	0
Age 100+	Local	District	Regional	National	International	0
Association	Local	District	Regional	National	International	0
Commemoration	Local	District	Regional	National	International	0
Remnant	Local	District	Regional	National	International	0
Relict	Local	District	Regional	National	International	0
Source	Local	District	Regional	National	International	0
Rarity	Local	District	Regional	National	International	0
Endangered	Local	District	Regional	National	International	0
					Subtotal:	0

Total Points

22.5

138

Notability Comments:

Note: Only trees with particular values are awarded points under the notability evaluation criteria.


General Comments

- Height (in metres):
- Canopy Spread (in metres): 15 •
- GBH (Girth at Breast Height in metres): 2.74





Picture Reference: 95d



Tree Evaluation Score Sheet

Existing Tree Number:	95
-----------------------	----

Name of Tree:	Quercus robur (Oak)
Property Address:	Tower Road, RD 1, Matamata
Legal Description:	Lot 1 DPS 19768
Assessment:	42198
Parcel:	31057

Condition Evaluation

Points	3	9	15	21	27	Score
Form	Poor	Moderate	Good	Very good	Specimen	9
Occurrence	Predominant	Common	Infrequent	Rare	Very Rare	9
Vigour/Vitality	Poor	Some	Good	Very good	Excellent	15
Function	Minor	Useful	Important	Significant	Major	9
Age (years)	10+	20+	40+	80+	100+	27
					Subtotal:	69

Amenity Evaluation

Points	3	9	15	21	27	Score
Stature (m)	3 to 8	9 to 14	15 to 20	21 to 26	27+	21
Visibility (km)	0.5	1	2	4	8	9
Proximity	Forest	Parkland	Group 10+	Group3+	Solitary	21
Role	Minor	Moderate	Important	Significant	Major	15
Climate	Minor	Moderate	Important	Significant	Major	9
				·	Subtotal:	75

Notability Evaluation

Points	3	9	15	21	27	Score
Feature	Local	District	Regional	National	International	0
Form	Local	District	Regional	National	International	0
Age 100+	Local	District	Regional	National	International	0
Association	Local	District	Regional	National	International	0
Commemoration	Local	District	Regional	National	International	0
Remnant	Local	District	Regional	National	International	0
Relict	Local	District	Regional	National	International	0
Source	Local	District	Regional	National	International	0
Rarity	Local	District	Regional	National	International	0
Endangered	Local	District	Regional	National	International	0
					Subtotal:	0

Total Points

17.2

144

matamata

district council

piako

Notability Comments:

Note: Only trees with particular values are awarded points under the notability evaluation criteria.


General Comments

•

- Height (in metres):
 - Canopy Spread (in metres): 25
- GBH (Girth at Breast Height in metres): 3.8



Picture Reference: 95b



Tree Evaluation Score Sheet

Existing Tree Number:	95
-----------------------	----

Name of Tree:	Quercus robur (Oak)
Property Address:	Tower Road, RD 1, Matamata
Legal Description:	Lot 1 DPS 19768
Assessment:	42198
Parcel:	31057

Condition Evaluation

Points	3	9	15	21	27	Score
Form	Poor	Moderate	Good	Very good	Specimen	15
Occurrence	Predominant	Common	Infrequent	Rare	Very Rare	9
Vigour/Vitality	Poor	Some	Good	Very good	Excellent	15
Function	Minor	Useful	Important	Significant	Major	9
Age (years)	10+	20+	40+	80+	100+	27
					Subtotal:	75

Amenity Evaluation

Points	3	9	15	21	27	Score
Stature (m)	3 to 8	9 to 14	15 to 20	21 to 26	27+	27
Visibility (km)	0.5	1	2	4	8	9
Proximity	Forest	Parkland	Group 10+	Group3+	Solitary	21
Role	Minor	Moderate	Important	Significant	Major	21
Climate	Minor	Moderate	Important	Significant	Major	9
	•				Subtotal:	87

Notability Evaluation

Points	3	9	15	21	27	Score
Feature	Local	District	Regional	National	International	3
Form	Local	District	Regional	National	International	0
Age 100+	Local	District	Regional	National	International	0
Association	Local	District	Regional	National	International	0
Commemoration	Local	District	Regional	National	International	0
Remnant	Local	District	Regional	National	International	0
Relict	Local	District	Regional	National	International	0
Source	Local	District	Regional	National	International	0
Rarity	Local	District	Regional	National	International	0
Endangered	Local	District	Regional	National	International	0
					Subtotal:	3

Total Points

27.44

165

Notability Comments:

Note: Only trees with particular values are awarded points under the notability evaluation criteria.

General Comments

•

- Height (in metres):
 - Canopy Spread (in metres): 35
- GBH (Girth at Breast Height in metres): 6.2





Picture Reference: 95a





Tree Evaluation Score Sheet



Existing Tree Number: 96

Name of Tree:	Quercus robur (Oak)
Property Address:	202A Tower Road, RD 1, Matamata
Legal Description:	Lot 6 DP 310470
Assessment:	34207
Parcel:	34197

Condition Evaluation

Points	3	9	15	21	27	Score
Form	Poor	Moderate	Good	Very good	Specimen	9
Occurrence	Predominant	Common	Infrequent	Rare	Very Rare	9
Vigour/Vitality	Poor	Some	Good	Very good	Excellent	15
Function	Minor	Useful	Important	Significant	Major	9
Age (years)	10+	20+	40+	80+	100+	21
					Subtotal:	63

Amenity Evaluation

Points	3	9	15	21	27	Score
Stature (m)	3 to 8	9 to 14	15 to 20	21 to 26	27+	15
Visibility (km)	0.5	1	2	4	8	3
Proximity	Forest	Parkland	Group 10+	Group3+	Solitary	15
Role	Minor	Moderate	Important	Significant	Major	9
Climate	Minor	Moderate	Important	Significant	Major	3
	•	<u> </u>		•	Subtotal:	45

Subtotal:

Notability Evaluation

Points	3	9	15	21	27	Score
Feature	Local	District	Regional	National	International	0
Form	Local	District	Regional	National	International	0
Age 100+	Local	District	Regional	National	International	0
Association	Local	District	Regional	National	International	0
Commemoration	Local	District	Regional	National	International	0
Remnant	Local	District	Regional	National	International	0
Relict	Local	District	Regional	National	International	0
Source	Local	District	Regional	National	International	0
Rarity	Local	District	Regional	National	International	0
Endangered	Local	District	Regional	National	International	0
					Subtotal:	0

Total Points

108

Notability Comments:

Note: Only trees with particular values are awarded points under the notability evaluation criteria.

General Comments

- Height (in metres): 17.9
- Canopy Spread (in metres): 16 •
- GBH (Girth at Breast Height in metres): 3.48 •



Picture Reference: 96a





Tree Evaluation Score Sheet



Existing Tree Number: 96

Name of Tree:	Quercus robur (Oak)
Property Address:	202A Tower Road, RD 1, Matamata
Legal Description:	Lot 6 DP 310470
Assessment:	34207
Parcel:	34197

Condition Evaluation

Points	3	9	15	21	27	Score
Form	Poor	Moderate	Good	Very good	Specimen	15
Occurrence	Predominant	Common	Infrequent	Rare	Very Rare	9
Vigour/Vitality	Poor	Some	Good	Very good	Excellent	15
Function	Minor	Useful	Important	Significant	Major	9
Age (years)	10+	20+	40+	80+	100+	21
				-	Subtotal:	69

Amenity Evaluation

Points	3	9	15	21	27	Score
Stature (m)	3 to 8	9 to 14	15 to 20	21 to 26	27+	21
Visibility (km)	0.5	1	2	4	8	3
Proximity	Forest	Parkland	Group 10+	Group3+	Solitary	15
Role	Minor	Moderate	Important	Significant	Major	9
Climate	Minor	Moderate	Important	Significant	Major	3
					Subtotal:	51

Subtotal:

Notability Evaluation

Points	3	9	15	21	27	Score
Feature	Local	District	Regional	National	International	0
Form	Local	District	Regional	National	International	0
Age 100+	Local	District	Regional	National	International	0
Association	Local	District	Regional	National	International	0
Commemoration	Local	District	Regional	National	International	0
Remnant	Local	District	Regional	National	International	0
Relict	Local	District	Regional	National	International	0
Source	Local	District	Regional	National	International	0
Rarity	Local	District	Regional	National	International	0
Endangered	Local	District	Regional	National	International	0
					Subtotal:	0

Total Points

120

Notability Comments:

Note: Only trees with particular values are awarded points under the notability evaluation criteria.

General Comments

- Height (in metres): 19.67
- Canopy Spread (in metres): 27.2 •
- GBH (Girth at Breast Height in metres): 4.31 •



Picture Reference: 96c





Tree Evaluation Score Sheet



Existing Tree Number: 96

Name of Tree:	Quercus robur (Oak)
Property Address:	202A Tower Road, RD 1, Matamata
Legal Description:	Lot 6 DP 310470
Assessment:	34207
Parcel:	34197

Condition Evaluation

Points	3	9	15	21	27	Score
Form	Poor	Moderate	Good	Very good	Specimen	15
Occurrence	Predominant	Common	Infrequent	Rare	Very Rare	9
Vigour/Vitality	Poor	Some	Good	Very good	Excellent	15
Function	Minor	Useful	Important	Significant	Major	9
Age (years)	10+	20+	40+	80+	100+	21
				-	Subtotal:	69

Amenity Evaluation

Points	3	9	15	21	27	Score
Stature (m)	3 to 8	9 to 14	15 to 20	21 to 26	27+	27
Visibility (km)	0.5	1	2	4	8	3
Proximity	Forest	Parkland	Group 10+	Group3+	Solitary	15
Role	Minor	Moderate	Important	Significant	Major	9
Climate	Minor	Moderate	Important	Significant	Major	3
	•	·			Subtotal:	57

Subtotal:

Notability Evaluation

Points	3	9	15	21	27	Score
Feature	Local	District	Regional	National	International	0
Form	Local	District	Regional	National	International	0
Age 100+	Local	District	Regional	National	International	0
Association	Local	District	Regional	National	International	0
Commemoration	Local	District	Regional	National	International	0
Remnant	Local	District	Regional	National	International	0
Relict	Local	District	Regional	National	International	0
Source	Local	District	Regional	National	International	0
Rarity	Local	District	Regional	National	International	0
Endangered	Local	District	Regional	National	International	0
					Subtotal:	0

Total Points

23.6

126

Notability Comments:

Note: Only trees with particular values are awarded points under the notability evaluation criteria.

General Comments

- Height (in metres):
- Canopy Spread (in metres): 28 •
- GBH (Girth at Breast Height in metres): 4.97 •



Picture Reference: 96b



Tree Evaluation Score Sheet

Existing Tree Number: 99



Name of Tree:Liriodendron tulipifra, Quercus palustris,Acer pseudoplatanus, Platanus hispanica (Liquidambar, Pin Oak, Sycamore, Plane. Not the
Birch or Ash)Property Address:632 Buckland Road, RD 2, Matamata
Legal Description:Lot 1 DPS 90709Assessment:736Parcel:33152

Condition Evaluation

Points	3	9	15	21	27	Score
Form	Poor	Moderate	Good	Very good	Specimen	15
Occurrence	Predominant	Common	Infrequent	Rare	Very Rare	9
Vigour/Vitality	Poor	Some	Good	Very good	Excellent	15
Function	Minor	Useful	Important	Significant	Major	9
Age (years)	10+	20+	40+	80+	100+	15
					Subtotal:	<mark>63</mark>

Amenity Evaluation

Points	3	9	15	21	27	Score
Stature (m)	3 to 8	9 to 14	15 to 20	21 to 26	27+	27
Visibility (km)	0.5	1	2	4	8	3
Proximity	Forest	Parkland	Group 10+	Group3+	Solitary	15
Role	Minor	Moderate	Important	Significant	Major	15
Climate	Minor	Moderate	Important	Significant	Major	9
	-	•	•	•	Subtotal:	69

Cub

Notability Evaluation

Points	3	9	15	21	27	Score
Feature	Local	District	Regional	National	International	0
Form	Local	District	Regional	National	International	0
Age 100+	Local	District	Regional	National	International	0
Association	Local	District	Regional	National	International	0
Commemoration	Local	District	Regional	National	International	0
Remnant	Local	District	Regional	National	International	0
Relict	Local	District	Regional	National	International	0
Source	Local	District	Regional	National	International	0
Rarity	Local	District	Regional	National	International	0
Endangered	Local	District	Regional	National	International	0
					Subtotal:	0

Total Points

132

Notability Comments:

Note: Only trees with particular values are awarded points under the notability evaluation criteria.

General Comments

.

Height (in metres): 21 Canopy Spread (in metres): 13

• GBH (Girth at Breast Height in metres): 2.55





Picture Reference: 99





Tree Evaluation Score Sheet



Existing Tree Numbe	r: 100
----------------------------	--------

Name of Tree: hispanica (Oak, Elm, Plane)	Quercus robur, Ulmus procera, Platanus
Property Address:	835 Buckland Road, RD 2, Matamata Part Lot 2 DP 30676 750 13334

Condition Evaluation

Points	3	9	15	21	27	Score
Form	Poor	Moderate	Good	Very good	Specimen	15
Occurrence	Predominant	Common	Infrequent	Rare	Very Rare	9
Vigour/Vitality	Poor	Some	Good	Very good	Excellent	15
Function	Minor	Useful	Important	Significant	Major	15
Age (years)	10+	20+	40+	80+	100+	15
					Subtotal:	69

Amenity Evaluation

Points	3	9	15	21	27	Score
Stature (m)	3 to 8	9 to 14	15 to 20	21 to 26	27+	27
Visibility (km)	0.5	1	2	4	8	3
Proximity	Forest	Parkland	Group 10+	Group3+	Solitary	15
Role	Minor	Moderate	Important	Significant	Major	15
Climate	Minor	Moderate	Important	Significant	Major	9
					Subtotal:	69

Notability Evaluation

Points	3	9	15	21	27	Score
Feature	Local	District	Regional	National	International	0
Form	Local	District	Regional	National	International	0
Age 100+	Local	District	Regional	National	International	0
Association	Local	District	Regional	National	International	0
Commemoration	Local	District	Regional	National	International	0
Remnant	Local	District	Regional	National	International	0
Relict	Local	District	Regional	National	International	0
Source	Local	District	Regional	National	International	0
Rarity	Local	District	Regional	National	International	0
Endangered	Local	District	Regional	National	International	0
					Subtotal:	0

Total Points

23.74

138

Notability Comments:

Note: Only trees with particular values are awarded points under the notability evaluation criteria.

General Comments	٠	Height (in met
	٠	Canopy Sprea

tres): ad (in metres): 21

GBH (Girth at Breast Height in metres): 3.32



Picture Reference: 100



Tree Evaluation Score Sheet



Existing Tree Number: 101

Name of Tree:	Acer pseudoplatnus (Sycamore)
Property Address:	543A Puketutu Road, RD 2, Matamata
Legal Description:	Sec 185 SET MATAMATA
Assessment:	684
Parcel:	31418

Condition Evaluation

Points	3	9	15	21	27	Score
Form	Poor	Moderate	Good	Very good	Specimen	15
Occurrence	Predominant	Common	Infrequent	Rare	Very Rare	15
Vigour/Vitality	Poor	Some	Good	Very good	Excellent	15
Function	Minor	Useful	Important	Significant	Major	9
Age (years)	10+	20+	40+	80+	100+	21
					Subtotal:	75

Amenity Evaluation

Points	3	9	15	21	27	Score
Stature (m)	3 to 8	9 to 14	15 to 20	21 to 26	27+	15
Visibility (km)	0.5	1	2	4	8	9
Proximity	Forest	Parkland	Group 10+	Group3+	Solitary	21
Role	Minor	Moderate	Important	Significant	Major	15
Climate	Minor	Moderate	Important	Significant	Major	9
					Subtotal:	69

Subtotal:

Notability Evaluation

Points	3	9	15	21	27	Score
Feature	Local	District	Regional	National	International	0
Form	Local	District	Regional	National	International	0
Age 100+	Local	District	Regional	National	International	0
Association	Local	District	Regional	National	International	0
Commemoration	Local	District	Regional	National	International	0
Remnant	Local	District	Regional	National	International	0
Relict	Local	District	Regional	National	International	0
Source	Local	District	Regional	National	International	0
Rarity	Local	District	Regional	National	International	0
Endangered	Local	District	Regional	National	International	0
					Subtotal:	0

Total Points

144

Notability Comments:

Note: Only trees with particular values are awarded points under the notability evaluation criteria.

General Comments

- Height (in metres): 14.1
- Canopy Spread (in metres): 16 •
- GBH (Girth at Breast Height in metres): 3.02 •



Picture Reference: 101





Tree Evaluation Score Sheet



Existing Tree Number:	104
-----------------------	-----

Name of Tree:	Quercus palustris (Pin Oak)
Property Address:	277 Taotaoroa Road, RD 2, Matamata
Legal Description:	Lot 4 DPS 90341
Assessment:	43147
Parcel:	33142

Condition Evaluation

Points	3	9	15	21	27	Score
Form	Poor	Moderate	Good	Very good	Specimen	15
Occurrence	Predominant	Common	Infrequent	Rare	Very Rare	9
Vigour/Vitality	Poor	Some	Good	Very good	Excellent	15
Function	Minor	Useful	Important	Significant	Major	9
Age (years)	10+	20+	40+	80+	100+	15
					Subtotal:	63

Amenity Evaluation

Points	3	9	15	21	27	Score
Stature (m)	3 to 8	9 to 14	15 to 20	21 to 26	27+	27
Visibility (km)	0.5	1	2	4	8	9
Proximity	Forest	Parkland	Group 10+	Group3+	Solitary	15
Role	Minor	Moderate	Important	Significant	Major	21
Climate	Minor	Moderate	Important	Significant	Major	9
	<u>.</u>				Subtotal:	81

Notability Evaluation

Points	3	9	15	21	27	Score
Feature	Local	District	Regional	National	International	0
Form	Local	District	Regional	National	International	0
Age 100+	Local	District	Regional	National	International	0
Association	Local	District	Regional	National	International	0
Commemoration	Local	District	Regional	National	International	0
Remnant	Local	District	Regional	National	International	0
Relict	Local	District	Regional	National	International	0
Source	Local	District	Regional	National	International	0
Rarity	Local	District	Regional	National	International	0
Endangered	Local	District	Regional	National	International	0
					Subtotal:	0

Total Points

25.4

144

Notability Comments:

Note: Only trees with particular values are awarded points under the notability evaluation criteria.

General Comments

- Height (in metres):
- Canopy Spread (in metres): 18 •
- GBH (Girth at Breast Height in metres): 2.45



Picture Reference: 104





Tree Evaluation Score Sheet

Existing Tree Number:	106
Name of Tree: Blackwood)	Acacia melananoxylum (Tasmanian
Property Address: Legal Description: Assessment: Parcel:	4873 State Highway 29, RD 2, Matamata Part Lot 1 DP 7128 666 31488
	51400

Condition Evaluation

Points	3	9	15	21	27	Score
Form	Poor	Moderate	Good	Very good	Specimen	15
Occurrence	Predominant	Common	Infrequent	Rare	Very Rare	15
Vigour/Vitality	Poor	Some	Good	Very good	Excellent	15
Function	Minor	Useful	Important	Significant	Major	9
Age (years)	10+	20+	40+	80+	100+	21
		-	_	•	Subtotal:	75

Amenity Evaluation

Points	3	9	15	21	27	Score
Stature (m)	3 to 8	9 to 14	15 to 20	21 to 26	27+	15
Visibility (km)	0.5	1	2	4	8	9
Proximity	Forest	Parkland	Group 10+	Group3+	Solitary	21
Role	Minor	Moderate	Important	Significant	Major	15
Climate	Minor	Moderate	Important	Significant	Major	9
	·	·			Subtotal:	69

Notability Evaluation

Points	3	9	15	21	27	Score
Feature	Local	District	Regional	National	International	0
Form	Local	District	Regional	National	International	0
Age 100+	Local	District	Regional	National	International	0
Association	Local	District	Regional	National	International	0
Commemoration	Local	District	Regional	National	International	0
Remnant	Local	District	Regional	National	International	0
Relict	Local	District	Regional	National	International	0
Source	Local	District	Regional	National	International	0
Rarity	Local	District	Regional	National	International	0
Endangered	Local	District	Regional	National	International	0
					Subtotal:	0

Total Points

144

matamata

district council

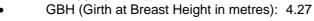
piako

Notability Comments:

Note: Only trees with particular values are awarded points under the notability evaluation criteria.

General Comments	٠	
	•	

- Height (in metres): 20.12 Canopy Spread (in metres): 18
- •







Picture Reference: 106





Tree Evaluation Score Sheet

20
matamata
piako district council

Existing Tree Number: 170

Name of Tree:	Juglans regia (Eglish Walnut)
Property Address:	132 Burwood Road, Matamata
Legal Description:	Lot 2 DP 13321
Assessment:	2263
Parcel:	14847

Condition Evaluation

Points	3	9	15	21	27	Score
Form	Poor	Moderate	Good	Very good	Specimen	9
Occurrence	Predominant	Common	Infrequent	Rare	Very Rare	15
Vigour/Vitality	Poor	Some	Good	Very good	Excellent	15
Function	Minor	Useful	Important	Significant	Major	3
Age (years)	10+	20+	40+	80+	100+	15
					Subtotal:	57

Amenity Evaluation

Points	3	9	15	21	27	Score
Stature (m)	3 to 8	9 to 14	15 to 20	21 to 26	27+	15
Visibility (km)	0.5	1	2	4	8	3
Proximity	Forest	Parkland	Group 10+	Group3+	Solitary	21
Role	Minor	Moderate	Important	Significant	Major	9
Climate	Minor	Moderate	Important	Significant	Major	3
	•	•	÷	•	Subtotal:	51

Notability Evaluation

Points	3	9	15	21	27	Score
Feature	Local	District	Regional	National	International	0
Form	Local	District	Regional	National	International	0
Age 100+	Local	District	Regional	National	International	0
Association	Local	District	Regional	National	International	0
Commemoration	Local	District	Regional	National	International	0
Remnant	Local	District	Regional	National	International	0
Relict	Local	District	Regional	National	International	0
Source	Local	District	Regional	National	International	0
Rarity	Local	District	Regional	National	International	0
Endangered	Local	District	Regional	National	International	0
					Subtotal:	0

Total Points

108

Notability Comments:

Note: Only trees with particular values are awarded points under the notability evaluation criteria.

General Comments

•

- Height (in metres): 14.6
- Canopy Spread (in metres): 18
- GBH (Girth at Breast Height in metres): 3.5



Picture Reference: 170



Tree Evaluation Score Sheet

Existing Tree Number:	171
-----------------------	-----

Name of Tree:	Quercus robur (English Oak)
Property Address:	104 Burwood Road, Matamata
Legal Description:	Lot 13 DPS 17200
Assessment:	2271
Parcel:	14855

Condition Evaluation

Points	3	9	15	21	27	Score
Form	Poor	Moderate	Good	Very good	Specimen	9
Occurrence	Predominant	Common	Infrequent	Rare	Very Rare	9
Vigour/Vitality	Poor	Some	Good	Very good	Excellent	15
Function	Minor	Useful	Important	Significant	Major	9
Age (years)	10+	20+	40+	80+	100+	15
					Subtotal:	57

Amenity Evaluation

Points	3	9	15	21	27	Score
Stature (m)	3 to 8	9 to 14	15 to 20	21 to 26	27+	15
Visibility (km)	0.5	1	2	4	8	3
Proximity	Forest	Parkland	Group 10+	Group3+	Solitary	21
Role	Minor	Moderate	Important	Significant	Major	15
Climate	Minor	Moderate	Important	Significant	Major	3
					Subtotal:	57

matamata

district council

piako

Notability Evaluation

Points	3	9	15	21	27	Score
Feature	Local	District	Regional	National	International	0
Form	Local	District	Regional	National	International	0
Age 100+	Local	District	Regional	National	International	0
Association	Local	District	Regional	National	International	0
Commemoration	Local	District	Regional	National	International	0
Remnant	Local	District	Regional	National	International	0
Relict	Local	District	Regional	National	International	0
Source	Local	District	Regional	National	International	0
Rarity	Local	District	Regional	National	International	0
Endangered	Local	District	Regional	National	International	0
					Subtotal:	0

Total Points

13

114

Notability Comments:


Note: Only trees with particular values are awarded points under the notability evaluation criteria.

General Comments

- Height (in metres):
- Canopy Spread (in metres): 16 •
- GBH (Girth at Breast Height in metres): 2.78



Picture Reference: 171e



Tree Evaluation Score Sheet

Existing Tree Number:	171
-----------------------	-----

Name of Tree:	Quercus robur (English Oak)
Property Address:	106 Burwood Road, Matamata
Legal Description:	Lot 1 DP 486913
Assessment:	43164
Parcel:	49451

Condition Evaluation

Points	3	9	15	21	27	Score
Form	Poor	Moderate	Good	Very good	Specimen	15
Occurrence	Predominant	Common	Infrequent	Rare	Very Rare	9
Vigour/Vitality	Poor	Some	Good	Very good	Excellent	15
Function	Minor	Useful	Important	Significant	Major	9
Age (years)	10+	20+	40+	80+	100+	15
					Subtotal:	63

Amenity Evaluation

Points	3	9	15	21	27	Score
Stature (m)	3 to 8	9 to 14	15 to 20	21 to 26	27+	15
Visibility (km)	0.5	1	2	4	8	3
Proximity	Forest	Parkland	Group 10+	Group3+	Solitary	21
Role	Minor	Moderate	Important	Significant	Major	15
Climate	Minor	Moderate	Important	Significant	Major	3
					Subtotal:	57

Notability Evaluation

Points	3	9	15	21	27	Score
Feature	Local	District	Regional	National	International	0
Form	Local	District	Regional	National	International	0
Age 100+	Local	District	Regional	National	International	0
Association	Local	District	Regional	National	International	0
Commemoration	Local	District	Regional	National	International	0
Remnant	Local	District	Regional	National	International	0
Relict	Local	District	Regional	National	International	0
Source	Local	District	Regional	National	International	0
Rarity	Local	District	Regional	National	International	0
Endangered	Local	District	Regional	National	International	0
					Subtotal:	0

Total Points

10

120

Notability Comments:

Note: Only trees with particular values are awarded points under the notability evaluation criteria.

General Comments

- Height (in metres):
- Canopy Spread (in metres): 18
- GBH (Girth at Breast Height in metres): 2.2





Picture Reference: 171b





Tree Evaluation Score Sheet

Existing Tree Number:	171
-----------------------	-----

Name of Tree:	Quercus robur (English Oak)
Property Address:	106 Burwood Road, Matamata
Legal Description:	Lot 1 DP 486913
Assessment:	43164
Parcel:	49451

Condition Evaluation

Points	3	9	15	21	27	Score
Form	Poor	Moderate	Good	Very good	Specimen	9
Occurrence	Predominant	Common	Infrequent	Rare	Very Rare	9
Vigour/Vitality	Poor	Some	Good	Very good	Excellent	15
Function	Minor	Useful	Important	Significant	Major	9
Age (years)	10+	20+	40+	80+	100+	15
					Subtotal:	57

Amenity Evaluation

Points	3	9	15	21	27	Score
Stature (m)	3 to 8	9 to 14	15 to 20	21 to 26	27+	21
Visibility (km)	0.5	1	2	4	8	3
Proximity	Forest	Parkland	Group 10+	Group3+	Solitary	21
Role	Minor	Moderate	Important	Significant	Major	15
Climate	Minor	Moderate	Important	Significant	Major	3
		•	•		Subtotal:	63

Notability Evaluation

Points	3	9	15	21	27	Score
Feature	Local	District	Regional	National	International	0
Form	Local	District	Regional	National	International	0
Age 100+	Local	District	Regional	National	International	0
Association	Local	District	Regional	National	International	0
Commemoration	Local	District	Regional	National	International	0
Remnant	Local	District	Regional	National	International	0
Relict	Local	District	Regional	National	International	0
Source	Local	District	Regional	National	International	0
Rarity	Local	District	Regional	National	International	0
Endangered	Local	District	Regional	National	International	0
					Subtotal:	0

Total Points

120

Notability Comments:

Note: Only trees with particular values are awarded points under the notability evaluation criteria.

General Comments

- Height (in metres): 14.3
- Canopy Spread (in metres): 20 •
- GBH (Girth at Breast Height in metres): 2.8







Picture Reference: 171c



Tree Evaluation Score Sheet

Existing Tree Number:	171
-----------------------	-----

Name of Tree:	Quercus robur (English Oak)
Property Address:	106 Burwood Road, Matamata
Legal Description:	Lot 1 DP 486913
Assessment:	43164
Parcel:	49451

Condition Evaluation

Points	3	9	15	21	27	Score
Form	Poor	Moderate	Good	Very good	Specimen	15
Occurrence	Predominant	Common	Infrequent	Rare	Very Rare	9
Vigour/Vitality	Poor	Some	Good	Very good	Excellent	15
Function	Minor	Useful	Important	Significant	Major	9
Age (years)	10+	20+	40+	80+	100+	15
					Subtotal:	63

Amenity Evaluation

Points	3	9	15	21	27	Score
Stature (m)	3 to 8	9 to 14	15 to 20	21 to 26	27+	15
Visibility (km)	0.5	1	2	4	8	3
Proximity	Forest	Parkland	Group 10+	Group3+	Solitary	21
Role	Minor	Moderate	Important	Significant	Major	15
Climate	Minor	Moderate	Important	Significant	Major	3
					Subtotal:	57

matamata

district council

niako

Notability Evaluation

Points	3	9	15	21	27	Score
Feature	Local	District	Regional	National	International	0
Form	Local	District	Regional	National	International	0
Age 100+	Local	District	Regional	National	International	0
Association	Local	District	Regional	National	International	0
Commemoration	Local	District	Regional	National	International	0
Remnant	Local	District	Regional	National	International	0
Relict	Local	District	Regional	National	International	0
Source	Local	District	Regional	National	International	0
Rarity	Local	District	Regional	National	International	0
Endangered	Local	District	Regional	National	International	0
					Subtotal:	0

Total Points

120

Notability Comments:

Note: Only trees with particular values are awarded points under the notability evaluation criteria.

General Comments

- 18.07 Height (in metres):
- Canopy Spread (in metres): 24 •
- GBH (Girth at Breast Height in metres): 3.21



Picture Reference: 171f



Tree Evaluation Score Sheet

Existing Tree Number:	171
-----------------------	-----

Name of Tree:	Quercus robur (English Oak)
Property Address:	106 Burwood Road, Matamata
Legal Description:	Lot 1 DP 486913
Assessment:	43164
Parcel:	49451

Condition Evaluation

Points	3	9	15	21	27	Score
Form	Poor	Moderate	Good	Very good	Specimen	15
Occurrence	Predominant	Common	Infrequent	Rare	Very Rare	9
Vigour/Vitality	Poor	Some	Good	Very good	Excellent	15
Function	Minor	Useful	Important	Significant	Major	9
Age (years)	10+	20+	40+	80+	100+	15
					Subtotal:	63

Amenity Evaluation

Points	3	9	15	21	27	Score
Stature (m)	3 to 8	9 to 14	15 to 20	21 to 26	27+	21
Visibility (km)	0.5	1	2	4	8	3
Proximity	Forest	Parkland	Group 10+	Group3+	Solitary	21
Role	Minor	Moderate	Important	Significant	Major	15
Climate	Minor	Moderate	Important	Significant	Major	3
		•	•		Subtotal:	63

Notability Evaluation

Points	3	9	15	21	27	Score
Feature	Local	District	Regional	National	International	0
Form	Local	District	Regional	National	International	0
Age 100+	Local	District	Regional	National	International	0
Association	Local	District	Regional	National	International	0
Commemoration	Local	District	Regional	National	International	0
Remnant	Local	District	Regional	National	International	0
Relict	Local	District	Regional	National	International	0
Source	Local	District	Regional	National	International	0
Rarity	Local	District	Regional	National	International	0
Endangered	Local	District	Regional	National	International	0
					Subtotal:	0

Total Points

12

126

Notability Comments:

Note: Only trees with particular values are awarded points under the notability evaluation criteria.

General Comments

- Height (in metres):
- Canopy Spread (in metres): 21
- GBH (Girth at Breast Height in metres): 2.48





Picture Reference: 171a





Tree Evaluation Score Sheet

Existing Tree Number:	171
-----------------------	-----

Name of Tree:	Quercus robur (English Oak)
Property Address:	106 Burwood Road, Matamata
Legal Description:	Lot 1 DP 486913
Assessment:	43164
Parcel:	49451

Condition Evaluation

Points	3	9	15	21	27	Score
Form	Poor	Moderate	Good	Very good	Specimen	15
Occurrence	Predominant	Common	Infrequent	Rare	Very Rare	9
Vigour/Vitality	Poor	Some	Good	Very good	Excellent	15
Function	Minor	Useful	Important	Significant	Major	9
Age (years)	10+	20+	40+	80+	100+	15
					Subtotal:	63

Amenity Evaluation

Points	3	9	15	21	27	Score
Stature (m)	3 to 8	9 to 14	15 to 20	21 to 26	27+	21
Visibility (km)	0.5	1	2	4	8	3
Proximity	Forest	Parkland	Group 10+	Group3+	Solitary	21
Role	Minor	Moderate	Important	Significant	Major	15
Climate	Minor	Moderate	Important	Significant	Major	3
		•	•		Subtotal:	63

Notability Evaluation

Points	3	9	15	21	27	Score
Feature	Local	District	Regional	National	International	0
Form	Local	District	Regional	National	International	0
Age 100+	Local	District	Regional	National	International	0
Association	Local	District	Regional	National	International	0
Commemoration	Local	District	Regional	National	International	0
Remnant	Local	District	Regional	National	International	0
Relict	Local	District	Regional	National	International	0
Source	Local	District	Regional	National	International	0
Rarity	Local	District	Regional	National	International	0
Endangered	Local	District	Regional	National	International	0
					Subtotal:	0

Total Points

21

20

126

Notability Comments:

Note: Only trees with particular values are awarded points under the notability evaluation criteria.

General Comments

- Height (in metres):
- Canopy Spread (in metres): •
- GBH (Girth at Breast Height in metres): 3.37







Picture Reference: 171d



Tree Evaluation Score Sheet

Existing Tree Number:	171
-----------------------	-----

Name of Tree:	Quercus robur (English Oak)
Property Address:	106 Burwood Road, Matamata
Legal Description:	Lot 1 DP 486913
Assessment:	43164
Parcel:	49451

Condition Evaluation

Points	3	9	15	21	27	Score
Form	Poor	Moderate	Good	Very good	Specimen	15
Occurrence	Predominant	Common	Infrequent	Rare	Very Rare	9
Vigour/Vitality	Poor	Some	Good	Very good	Excellent	15
Function	Minor	Useful	Important	Significant	Major	9
Age (years)	10+	20+	40+	80+	100+	15
					Subtotal:	63

Amenity Evaluation

Points	3	9	15	21	27	Score
Stature (m)	3 to 8	9 to 14	15 to 20	21 to 26	27+	27
Visibility (km)	0.5	1	2	4	8	3
Proximity	Forest	Parkland	Group 10+	Group3+	Solitary	21
Role	Minor	Moderate	Important	Significant	Major	21
Climate	Minor	Moderate	Important	Significant	Major	3
	•	·		•	Subtotal:	75

Notability Evaluation

Points	3	9	15	21	27	Score
Feature	Local	District	Regional	National	International	0
Form	Local	District	Regional	National	International	0
Age 100+	Local	District	Regional	National	International	0
Association	Local	District	Regional	National	International	0
Commemoration	Local	District	Regional	National	International	0
Remnant	Local	District	Regional	National	International	0
Relict	Local	District	Regional	National	International	0
Source	Local	District	Regional	National	International	0
Rarity	Local	District	Regional	National	International	0
Endangered	Local	District	Regional	National	International	0
					Subtotal:	0

Total Points

19

27

138

Notability Comments:

Note: Only trees with particular values are awarded points under the notability evaluation criteria.

General Comments

•

- Height (in metres):
- Canopy Spread (in metres):
- GBH (Girth at Breast Height in metres): 3.87





Picture Reference: 171g





Tree Evaluation Score Sheet

Existing Tree Number:	173
-----------------------	-----



Name of Tree: Property Address:	Fagus sylvatica purperea (Copper Beech) 52 Burwood Road, Matamata
Legal Description:	Lot 1 DPS 83787
Assessment:	2375
Parcel:	14959

Condition Evaluation

Points	3	9	15	21	27	Score
Form	Poor	Moderate	Good	Very good	Specimen	21
Occurrence	Predominant	Common	Infrequent	Rare	Very Rare	9
Vigour/Vitality	Poor	Some	Good	Very good	Excellent	15
Function	Minor	Useful	Important	Significant	Major	9
Age (years)	10+	20+	40+	80+	100+	21
					Subtotal:	75

Amenity Evaluation

Points	3	9	15	21	27	Score
Stature (m)	3 to 8	9 to 14	15 to 20	21 to 26	27+	15
Visibility (km)	0.5	1	2	4	8	3
Proximity	Forest	Parkland	Group 10+	Group3+	Solitary	15
Role	Minor	Moderate	Important	Significant	Major	9
Climate	Minor	Moderate	Important	Significant	Major	3
	÷	•	•	•	Subtotal:	45

Custon

Notability Evaluation

Points	3	9	15	21	27	Score
Feature	Local	District	Regional	National	International	0
Form	Local	District	Regional	National	International	0
Age 100+	Local	District	Regional	National	International	0
Association	Local	District	Regional	National	International	0
Commemoration	Local	District	Regional	National	International	0
Remnant	Local	District	Regional	National	International	0
Relict	Local	District	Regional	National	International	0
Source	Local	District	Regional	National	International	0
Rarity	Local	District	Regional	National	International	0
Endangered	Local	District	Regional	National	International	0
					Subtotal:	0

Total Points

17

120

Notability Comments:

Note: Only trees with particular values are awarded points under the notability evaluation criteria.

General Comments

- Height (in metres):
- Canopy Spread (in metres): 16
- GBH (Girth at Breast Height in metres): 3.07



Picture Reference: 173



Tree Evaluation Score Sheet

90
matamata
piako district council

Existing Tree Number: 177

Name of Tree:	Phoenix canariensis (Palms)
Property Address:	121 Firth Street, Matamata
Legal Description:	Part Section 79 Blk: II SD: TAPAPA
Assessment:	3369
Parcel:	30725

Condition Evaluation

Points	3	9	15	21	27	Score
Form	Poor	Moderate	Good	Very good	Specimen	15
Occurrence	Predominant	Common	Infrequent	Rare	Very Rare	9
Vigour/Vitality	Poor	Some	Good	Very good	Excellent	15
Function	Minor	Useful	Important	Significant	Major	9
Age (years)	10+	20+	40+	80+	100+	15
				-	Subtotal:	63

Amenity Evaluation

Points	3	9	15	21	27	Score
Stature (m)	3 to 8	9 to 14	15 to 20	21 to 26	27+	9
Visibility (km)	0.5	1	2	4	8	3
Proximity	Forest	Parkland	Group 10+	Group3+	Solitary	15
Role	Minor	Moderate	Important	Significant	Major	9
Climate	Minor	Moderate	Important	Significant	Major	3
	•	•		•	Subtotal:	39

Notability Evaluation

Points	3	9	15	21	27	Score
Feature	Local	District	Regional	National	International	0
Form	Local	District	Regional	National	International	0
Age 100+	Local	District	Regional	National	International	0
Association	Local	District	Regional	National	International	0
Commemoration	Local	District	Regional	National	International	0
Remnant	Local	District	Regional	National	International	0
Relict	Local	District	Regional	National	International	0
Source	Local	District	Regional	National	International	0
Rarity	Local	District	Regional	National	International	0
Endangered	Local	District	Regional	National	International	0
					Subtotal:	0

Total Points

13.6

102

Notability Comments:

Note: Only trees with particular values are awarded points under the notability evaluation criteria.


General Comments

.

- Height (in metres):
- Canopy Spread (in metres): 8 •
- GBH (Girth at Breast Height in metres): 2.38 •



Picture Reference: 177a



Tree Evaluation Score Sheet

90
matamata
piako district council

Existing Tree Number: 177

Name of Tree:	Phoenix canariensis (Palms)
Property Address:	121 Firth Street, Matamata
Legal Description:	Part Section 79 Blk: II SD: TAPAPA
Assessment:	3369
Parcel:	30725

Condition Evaluation

Points	3	9	15	21	27	Score
Form	Poor	Moderate	Good	Very good	Specimen	15
Occurrence	Predominant	Common	Infrequent	Rare	Very Rare	9
Vigour/Vitality	Poor	Some	Good	Very good	Excellent	15
Function	Minor	Useful	Important	Significant	Major	9
Age (years)	10+	20+	40+	80+	100+	15
		-			Subtotal:	63

Amenity Evaluation

Points	3	9	15	21	27	Score
Stature (m)	3 to 8	9 to 14	15 to 20	21 to 26	27+	9
Visibility (km)	0.5	1	2	4	8	3
Proximity	Forest	Parkland	Group 10+	Group3+	Solitary	15
Role	Minor	Moderate	Important	Significant	Major	9
Climate	Minor	Moderate	Important	Significant	Major	3
	•	·			Subtotal:	39

Subtotal:

Notability Evaluation

Points	3	9	15	21	27	Score
Feature	Local	District	Regional	National	International	0
Form	Local	District	Regional	National	International	0
Age 100+	Local	District	Regional	National	International	0
Association	Local	District	Regional	National	International	0
Commemoration	Local	District	Regional	National	International	0
Remnant	Local	District	Regional	National	International	0
Relict	Local	District	Regional	National	International	0
Source	Local	District	Regional	National	International	0
Rarity	Local	District	Regional	National	International	0
Endangered	Local	District	Regional	National	International	0
					Subtotal:	0

Total Points

102

Notability Comments:

Note: Only trees with particular values are awarded points under the notability evaluation criteria.

General Comments

.

- Height (in metres): Canopy Spread (in metres):
- 13.2 8
- GBH (Girth at Breast Height in metres): 2.4 •



Picture Reference: 177b



Tree Evaluation Score Sheet

90
matamata
piako district council

Existing Tree Number: 177

Name of Tree:	Phoenix canariensis (Palms)
Property Address:	121 Firth Street, Matamata
Legal Description:	Part Section 79 Blk: II SD: TAPAPA
Assessment:	3369
Parcel:	30725

Condition Evaluation

Points	3	9	15	21	27	Score
Form	Poor	Moderate	Good	Very good	Specimen	15
Occurrence	Predominant	Common	Infrequent	Rare	Very Rare	9
Vigour/Vitality	Poor	Some	Good	Very good	Excellent	15
Function	Minor	Useful	Important	Significant	Major	9
Age (years)	10+	20+	40+	80+	100+	15
				-	Subtotal:	63

Amenity Evaluation

Points	3	9	15	21	27	Score
Stature (m)	3 to 8	9 to 14	15 to 20	21 to 26	27+	9
Visibility (km)	0.5	1	2	4	8	3
Proximity	Forest	Parkland	Group 10+	Group3+	Solitary	15
Role	Minor	Moderate	Important	Significant	Major	9
Climate	Minor	Moderate	Important	Significant	Major	3
	•	·			Subtotal:	39

Subtotal:

Notability Evaluation

Points	3	9	15	21	27	Score
Feature	Local	District	Regional	National	International	0
Form	Local	District	Regional	National	International	0
Age 100+	Local	District	Regional	National	International	0
Association	Local	District	Regional	National	International	0
Commemoration	Local	District	Regional	National	International	0
Remnant	Local	District	Regional	National	International	0
Relict	Local	District	Regional	National	International	0
Source	Local	District	Regional	National	International	0
Rarity	Local	District	Regional	National	International	0
Endangered	Local	District	Regional	National	International	0
					Subtotal:	0

Total Points

13.8

8

102

Notability Comments:

Note: Only trees with particular values are awarded points under the notability evaluation criteria.

General Comments

.

- Height (in metres):
- Canopy Spread (in metres):
- GBH (Girth at Breast Height in metres): 2.37 •



Picture Reference: 177c



Tree Evaluation Score Sheet

90
matamata
piako district council

Existing Tree Number: 177

Name of Tree:	Phoenix canariensis (Palms)
Property Address:	121 Firth Street, Matamata
Legal Description:	Part Section 79 Blk: II SD: TAPAPA
Assessment:	3369
Parcel:	30725

Condition Evaluation

Points	3	9	15	21	27	Score
Form	Poor	Moderate	Good	Very good	Specimen	15
Occurrence	Predominant	Common	Infrequent	Rare	Very Rare	9
Vigour/Vitality	Poor	Some	Good	Very good	Excellent	15
Function	Minor	Useful	Important	Significant	Major	9
Age (years)	10+	20+	40+	80+	100+	15
				-	Subtotal:	63

Amenity Evaluation

Points	3	9	15	21	27	Score
Stature (m)	3 to 8	9 to 14	15 to 20	21 to 26	27+	9
Visibility (km)	0.5	1	2	4	8	3
Proximity	Forest	Parkland	Group 10+	Group3+	Solitary	15
Role	Minor	Moderate	Important	Significant	Major	9
Climate	Minor	Moderate	Important	Significant	Major	3
		÷			Subtotal:	39

Subtotal:

Notability Evaluation

Points	3	9	15	21	27	Score
Feature	Local	District	Regional	National	International	0
Form	Local	District	Regional	National	International	0
Age 100+	Local	District	Regional	National	International	0
Association	Local	District	Regional	National	International	0
Commemoration	Local	District	Regional	National	International	0
Remnant	Local	District	Regional	National	International	0
Relict	Local	District	Regional	National	International	0
Source	Local	District	Regional	National	International	0
Rarity	Local	District	Regional	National	International	0
Endangered	Local	District	Regional	National	International	0
					Subtotal:	0

Total Points

13.6

8

102

Notability Comments:

Note: Only trees with particular values are awarded points under the notability evaluation criteria.


General Comments

.

- Height (in metres):
- Canopy Spread (in metres):
- GBH (Girth at Breast Height in metres): 2.3 •



Picture Reference: 177d



Tree Evaluation Score Sheet

90
matamata
piako district council

Existing Tree Number: 177

Name of Tree:	Phoenix canariensis (Palms)
Property Address:	121 Firth Street, Matamata
Legal Description:	Part Section 79 Blk: II SD: TAPAPA
Assessment:	3369
Parcel:	30725

Condition Evaluation

Points	3	9	15	21	27	Score
Form	Poor	Moderate	Good	Very good	Specimen	15
Occurrence	Predominant	Common	Infrequent	Rare	Very Rare	9
Vigour/Vitality	Poor	Some	Good	Very good	Excellent	15
Function	Minor	Useful	Important	Significant	Major	9
Age (years)	10+	20+	40+	80+	100+	15
				-	Subtotal:	63

Amenity Evaluation

Points	3	9	15	21	27	Score
Stature (m)	3 to 8	9 to 14	15 to 20	21 to 26	27+	9
Visibility (km)	0.5	1	2	4	8	3
Proximity	Forest	Parkland	Group 10+	Group3+	Solitary	15
Role	Minor	Moderate	Important	Significant	Major	9
Climate	Minor	Moderate	Important	Significant	Major	3
	•	·			Subtotal:	39

Subtotal:

Notability Evaluation

Points	3	9	15	21	27	Score
Feature	Local	District	Regional	National	International	0
Form	Local	District	Regional	National	International	0
Age 100+	Local	District	Regional	National	International	0
Association	Local	District	Regional	National	International	0
Commemoration	Local	District	Regional	National	International	0
Remnant	Local	District	Regional	National	International	0
Relict	Local	District	Regional	National	International	0
Source	Local	District	Regional	National	International	0
Rarity	Local	District	Regional	National	International	0
Endangered	Local	District	Regional	National	International	0
					Subtotal:	0

Total Points

13.5

8

102

Notability Comments:

Note: Only trees with particular values are awarded points under the notability evaluation criteria.


General Comments

.

- Height (in metres):
- Canopy Spread (in metres):
- GBH (Girth at Breast Height in metres): 2.39 •



Picture Reference: 177e



Tree Evaluation Score Sheet

90
matamata
piako district council

Existing Tree Number: 177

Name of Tree:	Phoenix canariensis (Palms)
Property Address:	121 Firth Street, Matamata
Legal Description:	Part Section 79 Blk: II SD: TAPAPA
Assessment:	3369
Parcel:	30725

Condition Evaluation

Points	3	9	15	21	27	Score
Form	Poor	Moderate	Good	Very good	Specimen	15
Occurrence	Predominant	Common	Infrequent	Rare	Very Rare	9
Vigour/Vitality	Poor	Some	Good	Very good	Excellent	15
Function	Minor	Useful	Important	Significant	Major	9
Age (years)	10+	20+	40+	80+	100+	15
				-	Subtotal:	63

Amenity Evaluation

Points	3	9	15	21	27	Score
Stature (m)	3 to 8	9 to 14	15 to 20	21 to 26	27+	9
Visibility (km)	0.5	1	2	4	8	3
Proximity	Forest	Parkland	Group 10+	Group3+	Solitary	15
Role	Minor	Moderate	Important	Significant	Major	9
Climate	Minor	Moderate	Important	Significant	Major	3
	ż				Subtotal:	39

Subtotal:

Notability Evaluation

Points	3	9	15	21	27	Score
Feature	Local	District	Regional	National	International	0
Form	Local	District	Regional	National	International	0
Age 100+	Local	District	Regional	National	International	0
Association	Local	District	Regional	National	International	0
Commemoration	Local	District	Regional	National	International	0
Remnant	Local	District	Regional	National	International	0
Relict	Local	District	Regional	National	International	0
Source	Local	District	Regional	National	International	0
Rarity	Local	District	Regional	National	International	0
Endangered	Local	District	Regional	National	International	0
					Subtotal:	0

Total Points

13.6

102

Notability Comments:

Note: Only trees with particular values are awarded points under the notability evaluation criteria.

General Comments

- Height (in metres):
- Canopy Spread (in metres): 8 •
- GBH (Girth at Breast Height in metres): 2.36 •



Picture Reference: 177f



Tree Evaluation Score Sheet

80
matamata
piako district council

Existing Tree Number: 177

Name of Tree:	Liriodendron tulipifira (Tulip)
Property Address:	121 Firth Street, Matamata
Legal Description:	Part Section 79 Blk: II SD: TAPAPA
Assessment:	3369
Parcel:	30725

Condition Evaluation

Points	3	9	15	21	27	Score
Form	Poor	Moderate	Good	Very good	Specimen	15
Occurrence	Predominant	Common	Infrequent	Rare	Very Rare	9
Vigour/Vitality	Poor	Some	Good	Very good	Excellent	15
Function	Minor	Useful	Important	Significant	Major	9
Age (years)	10+	20+	40+	80+	100+	21
					Subtotal:	69

Amenity Evaluation

Points	3	9	15	21	27	Score
Stature (m)	3 to 8	9 to 14	15 to 20	21 to 26	27+	27
Visibility (km)	0.5	1	2	4	8	3
Proximity	Forest	Parkland	Group 10+	Group3+	Solitary	15
Role	Minor	Moderate	Important	Significant	Major	9
Climate	Minor	Moderate	Important	Significant	Major	9
	•	·			Subtotal:	63

Notability Evaluation

Points	3	9	15	21	27	Score
Feature	Local	District	Regional	National	International	0
Form	Local	District	Regional	National	International	0
Age 100+	Local	District	Regional	National	International	0
Association	Local	District	Regional	National	International	0
Commemoration	Local	District	Regional	National	International	0
Remnant	Local	District	Regional	National	International	0
Relict	Local	District	Regional	National	International	0
Source	Local	District	Regional	National	International	0
Rarity	Local	District	Regional	National	International	0
Endangered	Local	District	Regional	National	International	0
					Subtotal:	0

Total Points

28.7

132

Notability Comments:

Note: Only trees with particular values are awarded points under the notability evaluation criteria.

General Comments

- Height (in metres):
- Canopy Spread (in metres): 15 •
- GBH (Girth at Breast Height in metres): 4.23 •



Picture Reference: 177g



Tree Evaluation Score Sheet

Existing Tree Number:	178
Name of Tree:	Liriodendron tulipifira (Tulip Tree)
Property Address:	54 Smith Street, Matamata
Legal Description:	Lot 2 DP 27301
Assessment:	2149
Parcel:	14733

Condition Evaluation

Points	3	9	15	21	27	Score
Form	Poor	Moderate	Good	Very good	Specimen	15
Occurrence	Predominant	Common	Infrequent	Rare	Very Rare	15
Vigour/Vitality	Poor	Some	Good	Very good	Excellent	15
Function	Minor	Useful	Important	Significant	Major	9
Age (years)	10+	20+	40+	80+	100+	21
					Subtotal:	75

Amenity Evaluation

Points	3	9	15	21	27	Score
Stature (m)	3 to 8	9 to 14	15 to 20	21 to 26	27+	27
Visibility (km)	0.5	1	2	4	8	9
Proximity	Forest	Parkland	Group 10+	Group3+	Solitary	21
Role	Minor	Moderate	Important	Significant	Major	15
Climate	Minor	Moderate	Important	Significant	Major	9
				•	Subtotal:	81

Notability Evaluation

Points	3	9	15	21	27	Score
Feature	Local	District	Regional	National	International	0
Form	Local	District	Regional	National	International	0
Age 100+	Local	District	Regional	National	International	0
Association	Local	District	Regional	National	International	0
Commemoration	Local	District	Regional	National	International	0
Remnant	Local	District	Regional	National	International	0
Relict	Local	District	Regional	National	International	0
Source	Local	District	Regional	National	International	0
Rarity	Local	District	Regional	National	International	0
Endangered	Local	District	Regional	National	International	0
					Subtotal:	0

Total Points

156

Notability Comments:

Note: Only trees with particular values are awarded points under the notability evaluation criteria.


General Comments

- Height (in metres): 29.2
- Canopy Spread (in metres): 24 .
- GBH (Girth at Breast Height in metres): 6.52 •





Picture Reference: 178



Tree Evaluation Score Sheet

90
matamata
piako district council

Existing	Tree	Number:	182
LAISUNG	1166	number.	102

Name of Tree:	Quercus robur (Oak)
Property Address:	15 Gordon Terrace, Matamata
Legal Description:	Part Lot 7 DPS 20292
Assessment:	2071
Parcel:	14655

Condition Evaluation

Points	3	9	15	21	27	Score
Form	Poor	Moderate	Good	Very good	Specimen	9
Occurrence	Predominant	Common	Infrequent	Rare	Very Rare	9
Vigour/Vitality	Poor	Some	Good	Very good	Excellent	15
Function	Minor	Useful	Important	Significant	Major	9
Age (years)	10+	20+	40+	80+	100+	27
					Subtotal:	69

Amenity Evaluation

Points	3	9	15	21	27	Score
Stature (m)	3 to 8	9 to 14	15 to 20	21 to 26	27+	27
Visibility (km)	0.5	1	2	4	8	3
Proximity	Forest	Parkland	Group 10+	Group3+	Solitary	15
Role	Minor	Moderate	Important	Significant	Major	15
Climate	Minor	Moderate	Important	Significant	Major	3
					Subtotal:	63

Subtotal:

Notability Evaluation

Points	3	9	15	21	27	Score
Feature	Local	District	Regional	National	International	0
Form	Local	District	Regional	National	International	0
Age 100+	Local	District	Regional	National	International	3
Association	Local	District	Regional	National	International	0
Commemoration	Local	District	Regional	National	International	0
Remnant	Local	District	Regional	National	International	0
Relict	Local	District	Regional	National	International	0
Source	Local	District	Regional	National	International	0
Rarity	Local	District	Regional	National	International	0
Endangered	Local	District	Regional	National	International	0
					Subtotal:	3

Total Points

25

30

135

Notability Comments:


Note: Only trees with particular values are awarded points under the notability evaluation criteria.

General Comments

- Height (in metres):
- Canopy Spread (in metres): .
- GBH (Girth at Breast Height in metres): 4.35 •



Picture Reference: 182



Tree Evaluation Score Sheet



Existing	Tree Number:	185
----------	--------------	-----

Name of Tree:	Platanus hispanica (London Plane)
Property Address:	36 Tainui Street, Matamata
Legal Description:	PSc 83 SET MATAMATA
Assessment:	2712
Parcel:	15296

Condition Evaluation

Points	3	9	15	21	27	Score
Form	Poor	Moderate	Good	Very good	Specimen	9
Occurrence	Predominant	Common	Infrequent	Rare	Very Rare	9
Vigour/Vitality	Poor	Some	Good	Very good	Excellent	15
Function	Minor	Useful	Important	Significant	Major	9
Age (years)	10+	20+	40+	80+	100+	15
					Subtotal:	57

Amenity Evaluation

Points	3	9	15	21	27	Score
Stature (m)	3 to 8	9 to 14	15 to 20	21 to 26	27+	21
Visibility (km)	0.5	1	2	4	8	3
Proximity	Forest	Parkland	Group 10+	Group3+	Solitary	21
Role	Minor	Moderate	Important	Significant	Major	15
Climate	Minor	Moderate	Important	Significant	Major	9
					Subtotal:	69

Notability Evaluation

Points	3	9	15	21	27	Score
Feature	Local	District	Regional	National	International	0
Form	Local	District	Regional	National	International	0
Age 100+	Local	District	Regional	National	International	0
Association	Local	District	Regional	National	International	0
Commemoration	Local	District	Regional	National	International	0
Remnant	Local	District	Regional	National	International	0
Relict	Local	District	Regional	National	International	0
Source	Local	District	Regional	National	International	0
Rarity	Local	District	Regional	National	International	0
Endangered	Local	District	Regional	National	International	0
					Subtotal:	0

Total Points

21.8

126

Notability Comments:


Note: Only trees with particular values are awarded points under the notability evaluation criteria.

General Comments

- Height (in metres):
- Canopy Spread (in metres): 23 •
- GBH (Girth at Breast Height in metres): 4.42 •



Picture Reference: 185a



Tree Evaluation Score Sheet



Existing	Tree Number:	185
----------	--------------	-----

Name of Tree:	Platanus hispanica (London Plane)
Property Address:	36 Tainui Street, Matamata
Legal Description:	PSc 83 SET MATAMATA
Assessment:	2712
Parcel:	15296

Condition Evaluation

Points	3	9	15	21	27	Score
Form	Poor	Moderate	Good	Very good	Specimen	9
Occurrence	Predominant	Common	Infrequent	Rare	Very Rare	9
Vigour/Vitality	Poor	Some	Good	Very good	Excellent	15
Function	Minor	Useful	Important	Significant	Major	9
Age (years)	10+	20+	40+	80+	100+	15
				-	Subtotal:	57

Amenity Evaluation

Points	3	9	15	21	27	Score
Stature (m)	3 to 8	9 to 14	15 to 20	21 to 26	27+	21
Visibility (km)	0.5	1	2	4	8	3
Proximity	Forest	Parkland	Group 10+	Group3+	Solitary	21
Role	Minor	Moderate	Important	Significant	Major	15
Climate	Minor	Moderate	Important	Significant	Major	9
					Subtotal:	69

Notability Evaluation

Points	3	9	15	21	27	Score
Feature	Local	District	Regional	National	International	0
Form	Local	District	Regional	National	International	0
Age 100+	Local	District	Regional	National	International	0
Association	Local	District	Regional	National	International	0
Commemoration	Local	District	Regional	National	International	0
Remnant	Local	District	Regional	National	International	0
Relict	Local	District	Regional	National	International	0
Source	Local	District	Regional	National	International	0
Rarity	Local	District	Regional	National	International	0
Endangered	Local	District	Regional	National	International	0
					Subtotal:	0

Total Points

22.1

126

Notability Comments:

Note: Only trees with particular values are awarded points under the notability evaluation criteria.

General Comments

- Height (in metres):
- Canopy Spread (in metres): 23 •
- GBH (Girth at Breast Height in metres): 3.82 •



Picture Reference: 185b



Tree Evaluation Score Sheet



Existing	Tree Number:	185
----------	--------------	-----

Name of Tree:	Platanus hispanica (London Plane)
Property Address:	36 Tainui Street, Matamata
Legal Description:	PSc 83 SET MATAMATA
Assessment:	2712
Parcel:	15296

Condition Evaluation

Points	3	9	15	21	27	Score
Form	Poor	Moderate	Good	Very good	Specimen	9
Occurrence	Predominant	Common	Infrequent	Rare	Very Rare	9
Vigour/Vitality	Poor	Some	Good	Very good	Excellent	15
Function	Minor	Useful	Important	Significant	Major	9
Age (years)	10+	20+	40+	80+	100+	15
					Subtotal:	57

Amenity Evaluation

Points	3	9	15	21	27	Score
Stature (m)	3 to 8	9 to 14	15 to 20	21 to 26	27+	21
Visibility (km)	0.5	1	2	4	8	3
Proximity	Forest	Parkland	Group 10+	Group3+	Solitary	21
Role	Minor	Moderate	Important	Significant	Major	15
Climate	Minor	Moderate	Important	Significant	Major	9
					Subtotal:	69

Notability Evaluation

Points	3	9	15	21	27	Score
Feature	Local	District	Regional	National	International	0
Form	Local	District	Regional	National	International	0
Age 100+	Local	District	Regional	National	International	0
Association	Local	District	Regional	National	International	0
Commemoration	Local	District	Regional	National	International	0
Remnant	Local	District	Regional	National	International	0
Relict	Local	District	Regional	National	International	0
Source	Local	District	Regional	National	International	0
Rarity	Local	District	Regional	National	International	0
Endangered	Local	District	Regional	National	International	0
					Subtotal:	0

Total Points

22.7

126

Notability Comments:

Note: Only trees with particular values are awarded points under the notability evaluation criteria.

General Comments

- Height (in metres):
- Canopy Spread (in metres): 23 .
- GBH (Girth at Breast Height in metres): 3.66 •



Picture Reference: 185c



Tree Evaluation Score Sheet



Existing	Tree Number:	185
----------	--------------	-----

Name of Tree:	Platanus hispanica (London Plane)
Property Address:	36 Tainui Street, Matamata
Legal Description:	PSc 83 SET MATAMATA
Assessment:	2712
Parcel:	15296

Condition Evaluation

Points	3	9	15	21	27	Score
Form	Poor	Moderate	Good	Very good	Specimen	9
Occurrence	Predominant	Common	Infrequent	Rare	Very Rare	9
Vigour/Vitality	Poor	Some	Good	Very good	Excellent	15
Function	Minor	Useful	Important	Significant	Major	9
Age (years)	10+	20+	40+	80+	100+	15
				-	Subtotal:	57

Amenity Evaluation

Points	3	9	15	21	27	Score
Stature (m)	3 to 8	9 to 14	15 to 20	21 to 26	27+	21
Visibility (km)	0.5	1	2	4	8	3
Proximity	Forest	Parkland	Group 10+	Group3+	Solitary	21
Role	Minor	Moderate	Important	Significant	Major	15
Climate	Minor	Moderate	Important	Significant	Major	9
	•	·			Subtotal:	69

Subtotal:

Notability Evaluation

Points	3	9	15	21	27	Score
Feature	Local	District	Regional	National	International	0
Form	Local	District	Regional	National	International	0
Age 100+	Local	District	Regional	National	International	0
Association	Local	District	Regional	National	International	0
Commemoration	Local	District	Regional	National	International	0
Remnant	Local	District	Regional	National	International	0
Relict	Local	District	Regional	National	International	0
Source	Local	District	Regional	National	International	0
Rarity	Local	District	Regional	National	International	0
Endangered	Local	District	Regional	National	International	0
					Subtotal:	0

Total Points

126

Notability Comments:

Note: Only trees with particular values are awarded points under the notability evaluation criteria.

General Comments

.

- Height (in metres): 20.66
- Canopy Spread (in metres): 23
- GBH (Girth at Breast Height in metres): 3.85 •



Picture Reference: 185d



Tree Evaluation Score Sheet



Existing	Tree Number:	185
----------	--------------	-----

Name of Tree:	Platanus hispanica (London Plane)
Property Address:	36 Tainui Street, Matamata
Legal Description:	PSc 83 SET MATAMATA
Assessment:	2712
Parcel:	15296

Condition Evaluation

Points	3	9	15	21	27	Score
Form	Poor	Moderate	Good	Very good	Specimen	9
Occurrence	Predominant	Common	Infrequent	Rare	Very Rare	9
Vigour/Vitality	Poor	Some	Good	Very good	Excellent	15
Function	Minor	Useful	Important	Significant	Major	9
Age (years)	10+	20+	40+	80+	100+	15
				-	Subtotal:	57

Amenity Evaluation

Points	3	9	15	21	27	Score
Stature (m)	3 to 8	9 to 14	15 to 20	21 to 26	27+	27
Visibility (km)	0.5	1	2	4	8	3
Proximity	Forest	Parkland	Group 10+	Group3+	Solitary	21
Role	Minor	Moderate	Important	Significant	Major	15
Climate	Minor	Moderate	Important	Significant	Major	9
	•	·			Subtotal:	75

Subtotal:

Notability Evaluation

Points	3	9	15	21	27	Score
Feature	Local	District	Regional	National	International	0
Form	Local	District	Regional	National	International	0
Age 100+	Local	District	Regional	National	International	0
Association	Local	District	Regional	National	International	0
Commemoration	Local	District	Regional	National	International	0
Remnant	Local	District	Regional	National	International	0
Relict	Local	District	Regional	National	International	0
Source	Local	District	Regional	National	International	0
Rarity	Local	District	Regional	National	International	0
Endangered	Local	District	Regional	National	International	0
					Subtotal:	0

Total Points

132

Notability Comments:

Note: Only trees with particular values are awarded points under the notability evaluation criteria.

General Comments

- Height (in metres): 28.6
- Canopy Spread (in metres): 28 .
- GBH (Girth at Breast Height in metres): 5.03 •



Picture Reference: 185e



Tree Evaluation Score Sheet

Existing Tree Number: 186



Name of Tree:	Quercus robur, Larix decidua, Castania
sativa, Fraxinus sp. (Oak, La	arch, Chestnut, Ash)
Property Address:	Arawa Street, Matamata
Legal Description:	Section 2 SO 332296
Assessment:	36167
Parcel:	32934 & 36170

Condition Evaluation

Points	3	9	15	21	27	Score
Form	Poor	Moderate	Good	Very good	Specimen	9
Occurrence	Predominant	Common	Infrequent	Rare	Very Rare	9
Vigour/Vitality	Poor	Some	Good	Very good	Excellent	15
Function	Minor	Useful	Important	Significant	Major	15
Age (years)	10+	20+	40+	80+	100+	15
					Subtotal:	<mark>63</mark>

Amenity Evaluation

Points	3	9	15	21	27	Score
Stature (m)	3 to 8	9 to 14	15 to 20	21 to 26	27+	27
Visibility (km)	0.5	1	2	4	8	9
Proximity	Forest	Parkland	Group 10+	Group3+	Solitary	15
Role	Minor	Moderate	Important	Significant	Major	21
Climate	Minor	Moderate	Important	Significant	Major	9
				•	Subtotal:	81

Notability Evaluation

Points	3	9	15	21	27	Score
Feature	Local	District	Regional	National	International	3
Form	Local	District	Regional	National	International	0
Age 100+	Local	District	Regional	National	International	0
Association	Local	District	Regional	National	International	0
Commemoration	Local	District	Regional	National	International	0
Remnant	Local	District	Regional	National	International	9
Relict	Local	District	Regional	National	International	0
Source	Local	District	Regional	National	International	0
Rarity	Local	District	Regional	National	International	0
Endangered	Local	District	Regional	National	International	0
					Subtotal:	12

Total Points

156

Notability Comments:

Note: Only trees with particular values are awarded points under the notability evaluation criteria.

General Comments	•	Heig
	•	Can

Height (in metres):22.86Canopy Spread (in metres):15

• GBH (Girth at Breast Height in metres): 2.86



Picture Reference: 186



Tree Evaluation Score Sheet

14877

Existing Tree Number:	187
Name of Tree:	Quercus coccinea (Scarlet Oak)
Property Address:	1 Totara Avenue, Matamata
Legal Description:	Lot 28 DPS 7004
Assessment:	2293

Condition Evaluation

Parcel:

Points	3	9	15	21	27	Score
Form	Poor	Moderate	Good	Very good	Specimen	21
Occurrence	Predominant	Common	Infrequent	Rare	Very Rare	15
Vigour/Vitality	Poor	Some	Good	Very good	Excellent	15
Function	Minor	Useful	Important	Significant	Major	9
Age (years)	10+	20+	40+	80+	100+	15
					Subtotal:	75

Amenity Evaluation

Points	3	9	15	21	27	Score
Stature (m)	3 to 8	9 to 14	15 to 20	21 to 26	27+	21
Visibility (km)	0.5	1	2	4	8	3
Proximity	Forest	Parkland	Group 10+	Group3+	Solitary	21
Role	Minor	Moderate	Important	Significant	Major	21
Climate	Minor	Moderate	Important	Significant	Major	9
	·				Subtotal:	75

Notability Evaluation

Points	3	9	15	21	27	Score
Feature	Local	District	Regional	National	International	9
Form	Local	District	Regional	National	International	9
Age 100+	Local	District	Regional	National	International	0
Association	Local	District	Regional	National	International	0
Commemoration	Local	District	Regional	National	International	0
Remnant	Local	District	Regional	National	International	0
Relict	Local	District	Regional	National	International	0
Source	Local	District	Regional	National	International	0
Rarity	Local	District	Regional	National	International	0
Endangered	Local	District	Regional	National	International	0
					Subtotal:	18

Total Points

19.8

168

Notability Comments:

Note: Only trees with particular values are awarded points under the notability evaluation criteria.

General Comments

•

- Height (in metres):
 - Canopy Spread (in metres): 24
- GBH (Girth at Breast Height in metres): 4.1







Picture Reference: 187



Tree Evaluation Score Sheet



Existing Tree Number:	188
-----------------------	-----

Name of Tree: Fagus sylvatica (European Beech) Property Address: 9-11 Cranswick Crescent, Matamata Legal Description: Lot 27 DP 34573 Assessment: 2764 Parcel: 30853

Condition Evaluation

Points	3	9	15	21	27	Score
Form	Poor	Moderate	Good	Very good	Specimen	9
Occurrence	Predominant	Common	Infrequent	Rare	Very Rare	15
Vigour/Vitality	Poor	Some	Good	Very good	Excellent	15
Function	Minor	Useful	Important	Significant	Major	9
Age (years)	10+	20+	40+	80+	100+	15
					Subtotal:	63

Amenity Evaluation

Points	3	9	15	21	27	Score
Stature (m)	3 to 8	9 to 14	15 to 20	21 to 26	27+	21
Visibility (km)	0.5	1	2	4	8	3
Proximity	Forest	Parkland	Group 10+	Group3+	Solitary	15
Role	Minor	Moderate	Important	Significant	Major	9
Climate	Minor	Moderate	Important	Significant	Major	3
	•	·			Subtotal:	51

Subtotal:

Notability Evaluation

Points	3	9	15	21	27	Score
Feature	Local	District	Regional	National	International	0
Form	Local	District	Regional	National	International	0
Age 100+	Local	District	Regional	National	International	0
Association	Local	District	Regional	National	International	0
Commemoration	Local	District	Regional	National	International	0
Remnant	Local	District	Regional	National	International	0
Relict	Local	District	Regional	National	International	0
Source	Local	District	Regional	National	International	0
Rarity	Local	District	Regional	National	International	0
Endangered	Local	District	Regional	National	International	0
					Subtotal:	0

Total Points

114

Notability Comments:

Note: Only trees with particular values are awarded points under the notability evaluation criteria.

General Comments

- Height (in metres): 22.2
- Canopy Spread (in metres): 19
- GBH (Girth at Breast Height in metres): 2.96



Picture Reference: 188



Tree Evaluation Score Sheet

Existing Tree Number:	192
Name of Tree: Cypress)	Chamaecyparis Pisifera (Sawara
Property Address:	Elizabeth Street, Matamata
Legal Description:	Road Reserve
Assessment:	Road Reserve
Parcel:	Road Reserve

Condition Evaluation

Points	3	9	15	21	27	Score
Form	Poor	Moderate	Good	Very good	Specimen	9
Occurrence	Predominant	Common	Infrequent	Rare	Very Rare	15
Vigour/Vitality	Poor	Some	Good	Very good	Excellent	15
Function	Minor	Useful	Important	Significant	Major	9
Age (years)	10+	20+	40+	80+	100+	15
					Subtotal:	63

Amenity Evaluation

Points	3	9	15	21	27	Score
Stature (m)	3 to 8	9 to 14	15 to 20	21 to 26	27+	15
Visibility (km)	0.5	1	2	4	8	3
Proximity	Forest	Parkland	Group 10+	Group3+	Solitary	21
Role	Minor	Moderate	Important	Significant	Major	9
Climate	Minor	Moderate	Important	Significant	Major	9
				•	Subtotal:	57

Notability Evaluation

Points	3	9	15	21	27	Score
Feature	Local	District	Regional	National	International	0
Form	Local	District	Regional	National	International	0
Age 100+	Local	District	Regional	National	International	0
Association	Local	District	Regional	National	International	0
Commemoration	Local	District	Regional	National	International	0
Remnant	Local	District	Regional	National	International	0
Relict	Local	District	Regional	National	International	0
Source	Local	District	Regional	National	International	0
Rarity	Local	District	Regional	National	International	0
Endangered	Local	District	Regional	National	International	0
					Subtotal:	0

Total Points

120

matamata

district council

piako

Notability Comments:

Note: Only trees with particular values are awarded points under the notability evaluation criteria.

General	Comments	•

- Height (in metres): 19 10
- Canopy Spread (in metres):
- GBH (Girth at Breast Height in metres): 3.28





Tree Evaluation Score Sheet

Existing Tree Number:	192
Name of Tree: Cypress)	Chamaecyparis Pisifera (Sawara
Property Address:	Elizabeth Street, Matamata
Legal Description:	Road Reserve
Assessment:	Road Reserve
Parcel:	Road Reserve

Condition Evaluation

Points	3	9	15	21	27	Score
Form	Poor	Moderate	Good	Very good	Specimen	9
Occurrence	Predominant	Common	Infrequent	Rare	Very Rare	15
Vigour/Vitality	Poor	Some	Good	Very good	Excellent	15
Function	Minor	Useful	Important	Significant	Major	9
Age (years)	10+	20+	40+	80+	100+	15
					Subtotal:	<mark>63</mark>

Amenity Evaluation

Points	3	9	15	21	27	Score
Stature (m)	3 to 8	9 to 14	15 to 20	21 to 26	27+	15
Visibility (km)	0.5	1	2	4	8	3
Proximity	Forest	Parkland	Group 10+	Group3+	Solitary	21
Role	Minor	Moderate	Important	Significant	Major	9
Climate	Minor	Moderate	Important	Significant	Major	9
				•	Subtotal:	57

Notability Evaluation

Points	3	9	15	21	27	Score
Feature	Local	District	Regional	National	International	0
Form	Local	District	Regional	National	International	0
Age 100+	Local	District	Regional	National	International	0
Association	Local	District	Regional	National	International	0
Commemoration	Local	District	Regional	National	International	0
Remnant	Local	District	Regional	National	International	0
Relict	Local	District	Regional	National	International	0
Source	Local	District	Regional	National	International	0
Rarity	Local	District	Regional	National	International	0
Endangered	Local	District	Regional	National	International	0
					Subtotal:	0

Total Points

7

1**20**

matamata

district council

piako

Notability Comments:

Note: Only trees with particular values are awarded points under the notability evaluation criteria.

General Comments

- Height (in metres): 17.7
- Canopy Spread (in metres):
- GBH (Girth at Breast Height in metres): 2.9





Tree Evaluation Score Sheet

Existing Tree Number:	192
Name of Tree: Cypress)	Chamaecyparis Pisifera (Sawara
Property Address:	Elizabeth Street, Matamata
Legal Description:	Road Reserve
Assessment:	Road Reserve
Parcel:	Road Reserve

Condition Evaluation

Points	3	9	15	21	27	Score
Form	Poor	Moderate	Good	Very good	Specimen	15
Occurrence	Predominant	Common	Infrequent	Rare	Very Rare	15
Vigour/Vitality	Poor	Some	Good	Very good	Excellent	15
Function	Minor	Useful	Important	Significant	Major	9
Age (years)	10+	20+	40+	80+	100+	15
					Subtotal:	69

Amenity Evaluation

Points	3	9	15	21	27	Score
Stature (m)	3 to 8	9 to 14	15 to 20	21 to 26	27+	15
Visibility (km)	0.5	1	2	4	8	3
Proximity	Forest	Parkland	Group 10+	Group3+	Solitary	21
Role	Minor	Moderate	Important	Significant	Major	9
Climate	Minor	Moderate	Important	Significant	Major	9
				•	Subtotal:	57

Notability Evaluation

Points	3	9	15	21	27	Score
Feature	Local	District	Regional	National	International	0
Form	Local	District	Regional	National	International	0
Age 100+	Local	District	Regional	National	International	0
Association	Local	District	Regional	National	International	0
Commemoration	Local	District	Regional	National	International	0
Remnant	Local	District	Regional	National	International	0
Relict	Local	District	Regional	National	International	0
Source	Local	District	Regional	National	International	0
Rarity	Local	District	Regional	National	International	0
Endangered	Local	District	Regional	National	International	0
					Subtotal:	0

Total Points

126

Notability Comments:

Note: Only trees with particular values are awarded points under the notability evaluation criteria.

General	Comments	•

- Height (in metres): 19
- Canopy Spread (in metres): 10 •
- GBH (Girth at Breast Height in metres): 3.22 •







Tree Evaluation Score Sheet

Existing Tree Number:	192
Name of Tree: Cypress)	Chamaecyparis Pisifera (Sawara
Property Address:	Elizabeth Street, Matamata
Legal Description:	Road Reserve
Assessment:	Road Reserve
Parcel:	Road Reserve

Condition Evaluation

Points	3	9	15	21	27	Score
Form	Poor	Moderate	Good	Very good	Specimen	15
Occurrence	Predominant	Common	Infrequent	Rare	Very Rare	15
Vigour/Vitality	Poor	Some	Good	Very good	Excellent	15
Function	Minor	Useful	Important	Significant	Major	9
Age (years)	10+	20+	40+	80+	100+	15
					Subtotal:	69

Amenity Evaluation

Points	3	9	15	21	27	Score
Stature (m)	3 to 8	9 to 14	15 to 20	21 to 26	27+	15
Visibility (km)	0.5	1	2	4	8	3
Proximity	Forest	Parkland	Group 10+	Group3+	Solitary	21
Role	Minor	Moderate	Important	Significant	Major	9
Climate	Minor	Moderate	Important	Significant	Major	9
				•	Subtotal:	57

Notability Evaluation

Points	3	9	15	21	27	Score
Feature	Local	District	Regional	National	International	0
Form	Local	District	Regional	National	International	0
Age 100+	Local	District	Regional	National	International	0
Association	Local	District	Regional	National	International	0
Commemoration	Local	District	Regional	National	International	0
Remnant	Local	District	Regional	National	International	0
Relict	Local	District	Regional	National	International	0
Source	Local	District	Regional	National	International	0
Rarity	Local	District	Regional	National	International	0
Endangered	Local	District	Regional	National	International	0
					Subtotal:	0

Total Points

9

126

Notability Comments:

Note: Only trees with particular values are awarded points under the notability evaluation criteria.

omments

- Height (in metres): 19
- Canopy Spread (in metres):
- GBH (Girth at Breast Height in metres): 2.85







Tree Evaluation Score Sheet

Existing Tree Number:	192
Name of Tree: Cypress)	Chamaecyparis Pisifera (Sawara
Property Address:	Elizabeth Street, Matamata
Legal Description:	Road Reserve
Assessment:	Road Reserve
Parcel:	Road Reserve

Condition Evaluation

Points	3	9	15	21	27	Score
Form	Poor	Moderate	Good	Very good	Specimen	15
Occurrence	Predominant	Common	Infrequent	Rare	Very Rare	15
Vigour/Vitality	Poor	Some	Good	Very good	Excellent	15
Function	Minor	Useful	Important	Significant	Major	9
Age (years)	10+	20+	40+	80+	100+	15
	-	-	-		Subtotal:	69

Amenity Evaluation

Points	3	9	15	21	27	Score
Stature (m)	3 to 8	9 to 14	15 to 20	21 to 26	27+	15
Visibility (km)	0.5	1	2	4	8	3
Proximity	Forest	Parkland	Group 10+	Group3+	Solitary	21
Role	Minor	Moderate	Important	Significant	Major	9
Climate	Minor	Moderate	Important	Significant	Major	9
				•	Subtotal:	57

Notability Evaluation

Points	3	9	15	21	27	Score
Feature	Local	District	Regional	National	International	0
Form	Local	District	Regional	National	International	0
Age 100+	Local	District	Regional	National	International	0
Association	Local	District	Regional	National	International	0
Commemoration	Local	District	Regional	National	International	0
Remnant	Local	District	Regional	National	International	0
Relict	Local	District	Regional	National	International	0
Source	Local	District	Regional	National	International	0
Rarity	Local	District	Regional	National	International	0
Endangered	Local	District	Regional	National	International	0
					Subtotal:	0

Total Points

9

126

Notability Comments:

Note: Only trees with particular values are awarded points under the notability evaluation criteria.

General Comments

- Height (in metres): 17
- Canopy Spread (in metres):
- GBH (Girth at Breast Height in metres): 2.45







Tree Evaluation Score Sheet

Existing Tree Number:	192
Name of Tree: Cypress)	Chamaecyparis Pisifera (Sawara
Property Address:	Elizabeth Street, Matamata
Legal Description:	Road Reserve
Assessment:	Road Reserve
Parcel:	Road Reserve

Condition Evaluation

Points	3	9	15	21	27	Score
Form	Poor	Moderate	Good	Very good	Specimen	15
Occurrence	Predominant	Common	Infrequent	Rare	Very Rare	15
Vigour/Vitality	Poor	Some	Good	Very good	Excellent	15
Function	Minor	Useful	Important	Significant	Major	9
Age (years)	10+	20+	40+	80+	100+	15
					Subtotal:	69

Amenity Evaluation

Points	3	9	15	21	27	Score
Stature (m)	3 to 8	9 to 14	15 to 20	21 to 26	27+	15
Visibility (km)	0.5	1	2	4	8	3
Proximity	Forest	Parkland	Group 10+	Group3+	Solitary	21
Role	Minor	Moderate	Important	Significant	Major	9
Climate	Minor	Moderate	Important	Significant	Major	9
				•	Subtotal:	57

Notability Evaluation

Points	3	9	15	21	27	Score
Feature	Local	District	Regional	National	International	0
Form	Local	District	Regional	National	International	0
Age 100+	Local	District	Regional	National	International	0
Association	Local	District	Regional	National	International	0
Commemoration	Local	District	Regional	National	International	0
Remnant	Local	District	Regional	National	International	0
Relict	Local	District	Regional	National	International	0
Source	Local	District	Regional	National	International	0
Rarity	Local	District	Regional	National	International	0
Endangered	Local	District	Regional	National	International	0
					Subtotal:	0

Total Points

126

Notability Comments:

Note: Only trees with particular values are awarded points under the notability evaluation criteria.

General	Comments	

- Height (in metres): 19 10
- Canopy Spread (in metres): •
- GBH (Girth at Breast Height in metres): 2.8 •





Tree Evaluation Score Sheet

Existing Tree Number:	192
Name of Tree: Cypress)	Chamaecyparis Pisifera (Sawara
Property Address:	Elizabeth Street, Matamata
Legal Description:	Road Reserve
Assessment:	Road Reserve
Parcel:	Road Reserve

Condition Evaluation

Points	3	9	15	21	27	Score
Form	Poor	Moderate	Good	Very good	Specimen	15
Occurrence	Predominant	Common	Infrequent	Rare	Very Rare	15
Vigour/Vitality	Poor	Some	Good	Very good	Excellent	15
Function	Minor	Useful	Important	Significant	Major	9
Age (years)	10+	20+	40+	80+	100+	15
					Subtotal:	69

Amenity Evaluation

Points	3	9	15	21	27	Score
Stature (m)	3 to 8	9 to 14	15 to 20	21 to 26	27+	15
Visibility (km)	0.5	1	2	4	8	3
Proximity	Forest	Parkland	Group 10+	Group3+	Solitary	21
Role	Minor	Moderate	Important	Significant	Major	9
Climate	Minor	Moderate	Important	Significant	Major	9
				•	Subtotal:	57

Notability Evaluation

Points	3	9	15	21	27	Score
Feature	Local	District	Regional	National	International	0
Form	Local	District	Regional	National	International	0
Age 100+	Local	District	Regional	National	International	0
Association	Local	District	Regional	National	International	0
Commemoration	Local	District	Regional	National	International	0
Remnant	Local	District	Regional	National	International	0
Relict	Local	District	Regional	National	International	0
Source	Local	District	Regional	National	International	0
Rarity	Local	District	Regional	National	International	0
Endangered	Local	District	Regional	National	International	0
					Subtotal:	0

Total Points

126

Notability Comments:

Note: Only trees with particular values are awarded points under the notability evaluation criteria.

- Height (in metres): 19 9
- Canopy Spread (in metres): •
- GBH (Girth at Breast Height in metres): 2.66 •





Tree Evaluation Score Sheet

Existing Tree Number:	192
Name of Tree: Cypress)	Chamaecyparis Pisifera (Sawara
Property Address:	Elizabeth Street, Matamata
Legal Description:	Road Reserve
Assessment:	Road Reserve
Parcel:	Road Reserve

Condition Evaluation

Points	3	9	15	21	27	Score
Form	Poor	Moderate	Good	Very good	Specimen	15
Occurrence	Predominant	Common	Infrequent	Rare	Very Rare	15
Vigour/Vitality	Poor	Some	Good	Very good	Excellent	15
Function	Minor	Useful	Important	Significant	Major	9
Age (years)	10+	20+	40+	80+	100+	15
					Subtotal:	69

Amenity Evaluation

Points	3	9	15	21	27	Score
Stature (m)	3 to 8	9 to 14	15 to 20	21 to 26	27+	15
Visibility (km)	0.5	1	2	4	8	3
Proximity	Forest	Parkland	Group 10+	Group3+	Solitary	21
Role	Minor	Moderate	Important	Significant	Major	9
Climate	Minor	Moderate	Important	Significant	Major	9
	•				Subtotal:	57

Notability Evaluation

Points	3	9	15	21	27	Score
Feature	Local	District	Regional	National	International	0
Form	Local	District	Regional	National	International	0
Age 100+	Local	District	Regional	National	International	0
Association	Local	District	Regional	National	International	0
Commemoration	Local	District	Regional	National	International	0
Remnant	Local	District	Regional	National	International	0
Relict	Local	District	Regional	National	International	0
Source	Local	District	Regional	National	International	0
Rarity	Local	District	Regional	National	International	0
Endangered	Local	District	Regional	National	International	0
					Subtotal:	0

Total Points

126

Notability Comments:

Note: Only trees with particular values are awarded points under the notability evaluation criteria.

General	Comments	

- Height (in metres): 19 10
- Canopy Spread (in metres): •
- GBH (Girth at Breast Height in metres): 2.92 •





Tree Evaluation Score Sheet

Existing Tree Number:	192
Name of Tree: Cypress)	Chamaecyparis Pisifera (Sawara
Property Address:	Elizabeth Street, Matamata
Legal Description:	Road Reserve
Assessment:	Road Reserve
Parcel:	Road Reserve

Condition Evaluation

Points	3	9	15	21	27	Score
Form	Poor	Moderate	Good	Very good	Specimen	15
Occurrence	Predominant	Common	Infrequent	Rare	Very Rare	15
Vigour/Vitality	Poor	Some	Good	Very good	Excellent	15
Function	Minor	Useful	Important	Significant	Major	9
Age (years)	10+	20+	40+	80+	100+	15
					Subtotal:	69

Amenity Evaluation

Points	3	9	15	21	27	Score
Stature (m)	3 to 8	9 to 14	15 to 20	21 to 26	27+	15
Visibility (km)	0.5	1	2	4	8	3
Proximity	Forest	Parkland	Group 10+	Group3+	Solitary	21
Role	Minor	Moderate	Important	Significant	Major	9
Climate	Minor	Moderate	Important	Significant	Major	9
	•				Subtotal:	57

Notability Evaluation

Points	3	9	15	21	27	Score
Feature	Local	District	Regional	National	International	0
Form	Local	District	Regional	National	International	0
Age 100+	Local	District	Regional	National	International	0
Association	Local	District	Regional	National	International	0
Commemoration	Local	District	Regional	National	International	0
Remnant	Local	District	Regional	National	International	0
Relict	Local	District	Regional	National	International	0
Source	Local	District	Regional	National	International	0
Rarity	Local	District	Regional	National	International	0
Endangered	Local	District	Regional	National	International	0
					Subtotal:	0

Total Points

9

126

Notability Comments:

Note: Only trees with particular values are awarded points under the notability evaluation criteria.

General	Comments

- Height (in metres): 20
- Canopy Spread (in metres):
 - GBH (Girth at Breast Height in metres): 3.38





Tree Evaluation Score Sheet

Existing Tree Number:	192
Name of Tree: Cypress)	Chamaecyparis Pisifera (Sawara
Property Address:	Elizabeth Street, Matamata
Legal Description:	Road Reserve
Assessment:	Road Reserve
Parcel:	Road Reserve

Condition Evaluation

Points	3	9	15	21	27	Score
Form	Poor	Moderate	Good	Very good	Specimen	15
Occurrence	Predominant	Common	Infrequent	Rare	Very Rare	15
Vigour/Vitality	Poor	Some	Good	Very good	Excellent	15
Function	Minor	Useful	Important	Significant	Major	9
Age (years)	10+	20+	40+	80+	100+	15
					Subtotal:	69

Amenity Evaluation

Points	3	9	15	21	27	Score
Stature (m)	3 to 8	9 to 14	15 to 20	21 to 26	27+	15
Visibility (km)	0.5	1	2	4	8	3
Proximity	Forest	Parkland	Group 10+	Group3+	Solitary	21
Role	Minor	Moderate	Important	Significant	Major	9
Climate	Minor	Moderate	Important	Significant	Major	9
				•	Subtotal:	57

Notability Evaluation

Points	3	9	15	21	27	Score
Feature	Local	District	Regional	National	International	0
Form	Local	District	Regional	National	International	0
Age 100+	Local	District	Regional	National	International	0
Association	Local	District	Regional	National	International	0
Commemoration	Local	District	Regional	National	International	0
Remnant	Local	District	Regional	National	International	0
Relict	Local	District	Regional	National	International	0
Source	Local	District	Regional	National	International	0
Rarity	Local	District	Regional	National	International	0
Endangered	Local	District	Regional	National	International	0
					Subtotal:	0

Total Points

126

Notability Comments:

Note: Only trees with particular values are awarded points under the notability evaluation criteria.

General Comments	•	
	•	

- Height (in metres): 18.3 9
- Canopy Spread (in metres):
- GBH (Girth at Breast Height in metres): 2.7 •





Tree Evaluation Score Sheet

Existing Tree Number:	192
Name of Tree: Cypress)	Chamaecyparis Pisifera (Sawara
Property Address:	Elizabeth Street, Matamata
Legal Description:	Road Reserve
Assessment:	Road Reserve
Parcel:	Road Reserve

Condition Evaluation

Points	3	9	15	21	27	Score
Form	Poor	Moderate	Good	Very good	Specimen	15
Occurrence	Predominant	Common	Infrequent	Rare	Very Rare	15
Vigour/Vitality	Poor	Some	Good	Very good	Excellent	15
Function	Minor	Useful	Important	Significant	Major	9
Age (years)	10+	20+	40+	80+	100+	15
					Subtotal:	69

Amenity Evaluation

Points	3	9	15	21	27	Score
Stature (m)	3 to 8	9 to 14	15 to 20	21 to 26	27+	15
Visibility (km)	0.5	1	2	4	8	3
Proximity	Forest	Parkland	Group 10+	Group3+	Solitary	21
Role	Minor	Moderate	Important	Significant	Major	9
Climate	Minor	Moderate	Important	Significant	Major	9
				•	Subtotal:	57

Notability Evaluation

Points	3	9	15	21	27	Score
Feature	Local	District	Regional	National	International	0
Form	Local	District	Regional	National	International	0
Age 100+	Local	District	Regional	National	International	0
Association	Local	District	Regional	National	International	0
Commemoration	Local	District	Regional	National	International	0
Remnant	Local	District	Regional	National	International	0
Relict	Local	District	Regional	National	International	0
Source	Local	District	Regional	National	International	0
Rarity	Local	District	Regional	National	International	0
Endangered	Local	District	Regional	National	International	0
					Subtotal:	0

Total Points

18.8

126

matamata

district council

piako

Notability Comments:

Note: Only trees with particular values are awarded points under the notability evaluation criteria.

General Comments	٠	Height (in metres):
	•	Canopy Spread (in

Spread (in metres): 10

GBH (Girth at Breast Height in metres): 3.1





Tree Evaluation Score Sheet

Existing Tree Number:	192
Name of Tree: Cypress)	Chamaecyparis Pisifera (Sawara
Property Address:	Elizabeth Street, Matamata
Legal Description:	Road Reserve
Assessment:	Road Reserve
Parcel:	Road Reserve

Condition Evaluation

Points	3	9	15	21	27	Score
Form	Poor	Moderate	Good	Very good	Specimen	15
Occurrence	Predominant	Common	Infrequent	Rare	Very Rare	15
Vigour/Vitality	Poor	Some	Good	Very good	Excellent	15
Function	Minor	Useful	Important	Significant	Major	9
Age (years)	10+	20+	40+	80+	100+	15
					Subtotal:	69

Amenity Evaluation

Points	3	9	15	21	27	Score
Stature (m)	3 to 8	9 to 14	15 to 20	21 to 26	27+	15
Visibility (km)	0.5	1	2	4	8	3
Proximity	Forest	Parkland	Group 10+	Group3+	Solitary	21
Role	Minor	Moderate	Important	Significant	Major	9
Climate	Minor	Moderate	Important	Significant	Major	9
				•	Subtotal:	57

Notability Evaluation

Points	3	9	15	21	27	Score
Feature	Local	District	Regional	National	International	0
Form	Local	District	Regional	National	International	0
Age 100+	Local	District	Regional	National	International	0
Association	Local	District	Regional	National	International	0
Commemoration	Local	District	Regional	National	International	0
Remnant	Local	District	Regional	National	International	0
Relict	Local	District	Regional	National	International	0
Source	Local	District	Regional	National	International	0
Rarity	Local	District	Regional	National	International	0
Endangered	Local	District	Regional	National	International	0
					Subtotal:	0

Total Points

126

Notability Comments:

Note: Only trees with particular values are awarded points under the notability evaluation criteria.

General Comments	•	Height (in n	
	٠	Canopy Sp	

Height (in metres):18.98Canopy Spread (in metres):10

• GBH (Girth at Breast Height in metres): 3.32





Tree Evaluation Score Sheet

Existing Tree Number:	192
Name of Tree: Cypress)	Chamaecyparis Pisifera (Sawara
Property Address:	Elizabeth Street, Matamata
Legal Description:	Road Reserve
Assessment:	Road Reserve
Parcel:	Road Reserve

Condition Evaluation

Points	3	9	15	21	27	Score
Form	Poor	Moderate	Good	Very good	Specimen	15
Occurrence	Predominant	Common	Infrequent	Rare	Very Rare	15
Vigour/Vitality	Poor	Some	Good	Very good	Excellent	15
Function	Minor	Useful	Important	Significant	Major	9
Age (years)	10+	20+	40+	80+	100+	15
					Subtotal:	69

Amenity Evaluation

Points	3	9	15	21	27	Score
Stature (m)	3 to 8	9 to 14	15 to 20	21 to 26	27+	15
Visibility (km)	0.5	1	2	4	8	3
Proximity	Forest	Parkland	Group 10+	Group3+	Solitary	21
Role	Minor	Moderate	Important	Significant	Major	9
Climate	Minor	Moderate	Important	Significant	Major	9
				•	Subtotal:	57

Notability Evaluation

Points	3	9	15	21	27	Score
Feature	Local	District	Regional	National	International	0
Form	Local	District	Regional	National	International	0
Age 100+	Local	District	Regional	National	International	0
Association	Local	District	Regional	National	International	0
Commemoration	Local	District	Regional	National	International	0
Remnant	Local	District	Regional	National	International	0
Relict	Local	District	Regional	National	International	0
Source	Local	District	Regional	National	International	0
Rarity	Local	District	Regional	National	International	0
Endangered	Local	District	Regional	National	International	0
					Subtotal:	0

Total Points

18.3

126

Notability Comments:

Note: Only trees with particular values are awarded points under the notability evaluation criteria.

General Comments	•	Height (in metres):	
	٠	Canopy Spread (in	

Canopy Spread (in metres): 11

• GBH (Girth at Breast Height in metres): 3.26





Tree Evaluation Score Sheet

Existing Tree Number:	192
Name of Tree: Cypress)	Chamaecyparis Pisifera (Sawara
Property Address:	Elizabeth Street, Matamata
Legal Description:	Road Reserve
Assessment:	Road Reserve
Parcel:	Road Reserve

Condition Evaluation

Points	3	9	15	21	27	Score
Form	Poor	Moderate	Good	Very good	Specimen	15
Occurrence	Predominant	Common	Infrequent	Rare	Very Rare	15
Vigour/Vitality	Poor	Some	Good	Very good	Excellent	15
Function	Minor	Useful	Important	Significant	Major	9
Age (years)	10+	20+	40+	80+	100+	15
					Subtotal:	69

Amenity Evaluation

Points	3	9	15	21	27	Score
Stature (m)	3 to 8	9 to 14	15 to 20	21 to 26	27+	15
Visibility (km)	0.5	1	2	4	8	3
Proximity	Forest	Parkland	Group 10+	Group3+	Solitary	21
Role	Minor	Moderate	Important	Significant	Major	9
Climate	Minor	Moderate	Important	Significant	Major	9
				•	Subtotal:	57

Notability Evaluation

Points	3	9	15	21	27	Score
Feature	Local	District	Regional	National	International	0
Form	Local	District	Regional	National	International	0
Age 100+	Local	District	Regional	National	International	0
Association	Local	District	Regional	National	International	0
Commemoration	Local	District	Regional	National	International	0
Remnant	Local	District	Regional	National	International	0
Relict	Local	District	Regional	National	International	0
Source	Local	District	Regional	National	International	0
Rarity	Local	District	Regional	National	International	0
Endangered	Local	District	Regional	National	International	0
					Subtotal:	0

Total Points

126

matamata

district council

piako

Notability Comments:

Note: Only trees with particular values are awarded points under the notability evaluation criteria.

General Comments	•	Height
	•	Canopy

Height (in metres):17.7Canopy Spread (in metres):10

• GBH (Girth at Breast Height in metres): 2.61



Tree Evaluation Score Sheet

Existing Tree Number:	192
Name of Tree: Cypress)	Chamaecyparis Pisifera (Sawara
Property Address:	Elizabeth Street, Matamata
Legal Description:	Road Reserve
Assessment:	Road Reserve
Parcel:	Road Reserve

Condition Evaluation

Points	3	9	15	21	27	Score
Form	Poor	Moderate	Good	Very good	Specimen	15
Occurrence	Predominant	Common	Infrequent	Rare	Very Rare	15
Vigour/Vitality	Poor	Some	Good	Very good	Excellent	15
Function	Minor	Useful	Important	Significant	Major	9
Age (years)	10+	20+	40+	80+	100+	15
					Subtotal:	69

Amenity Evaluation

Points	3	9	15	21	27	Score
Stature (m)	3 to 8	9 to 14	15 to 20	21 to 26	27+	15
Visibility (km)	0.5	1	2	4	8	3
Proximity	Forest	Parkland	Group 10+	Group3+	Solitary	21
Role	Minor	Moderate	Important	Significant	Major	9
Climate	Minor	Moderate	Important	Significant	Major	9
				•	Subtotal:	57

Notability Evaluation

Points	3	9	15	21	27	Score
Feature	Local	District	Regional	National	International	0
Form	Local	District	Regional	National	International	0
Age 100+	Local	District	Regional	National	International	0
Association	Local	District	Regional	National	International	0
Commemoration	Local	District	Regional	National	International	0
Remnant	Local	District	Regional	National	International	0
Relict	Local	District	Regional	National	International	0
Source	Local	District	Regional	National	International	0
Rarity	Local	District	Regional	National	International	0
Endangered	Local	District	Regional	National	International	0
					Subtotal:	0

Total Points

16.9

126

Notability Comments:

Note: Only trees with particular values are awarded points under the notability evaluation criteria.

General Comments	•	Height (in metres):
	٠	Canopy Spread (in m

Canopy Spread (in metres): 12GBH (Girth at Breast Height in metres): 2.96



35 Kenrick Street - PO Box 266 - Te Aroha 3342 - www.mpdc.govt.nz Morrinsville & Te Aroha 07 884 0060 - Matamata 07 881 9050 - Fax 07 884 8865



Tree Evaluation Score Sheet

20
matamata
piako district council

Existing Tree Number:	194
-----------------------	-----

Name of Tree:	Agathis australis (Kauri)
Property Address:	540 Peria Road, RD 2, Matamata
Legal Description:	Sec 150 SET: MATAMATA
Assessment:	979
Parcel:	13563

Condition Evaluation

Points	3	9	15	21	27	Score
Form	Poor	Moderate	Good	Very good	Specimen	15
Occurrence	Predominant	Common	Infrequent	Rare	Very Rare	9
Vigour/Vitality	Poor	Some	Good	Very good	Excellent	9
Function	Minor	Useful	Important	Significant	Major	9
Age (years)	10+	20+	40+	80+	100+	21
					Subtotal:	63

Amenity Evaluation

Points	3	9	15	21	27	Score
Stature (m)	3 to 8	9 to 14	15 to 20	21 to 26	27+	27
Visibility (km)	0.5	1	2	4	8	3
Proximity	Forest	Parkland	Group 10+	Group3+	Solitary	15
Role	Minor	Moderate	Important	Significant	Major	3
Climate	Minor	Moderate	Important	Significant	Major	3
				•	Subtotal:	51

Notability Evaluation

Points	3	9	15	21	27	Score
Feature	Local	District	Regional	National	International	0
Form	Local	District	Regional	National	International	0
Age 100+	Local	District	Regional	National	International	0
Association	Local	District	Regional	National	International	0
Commemoration	Local	District	Regional	National	International	0
Remnant	Local	District	Regional	National	International	0
Relict	Local	District	Regional	National	International	0
Source	Local	District	Regional	National	International	0
Rarity	Local	District	Regional	National	International	0
Endangered	Local	District	Regional	National	International	0
					Subtotal:	0

Total Points

pints

114

Notability Comments:

Note: Only trees with particular values are awarded points under the notability evaluation criteria.

General Comments

Height (in metres):


.

.

- 27.8 8
- Canopy Spread (in metres): GBH (Girth at Breast Height in metres):



Picture Reference: 194b



2

Tree Evaluation Score Sheet



Existing Tree Number:	194
Name of Tree:	Liriodendron tulipifira (Tulip)

Name of Tree:	Liriodendron tulipitira (Tulip)
Property Address:	540 Peria Road, RD 2, Matamata
Legal Description:	Sec 150 SET: MATAMATA
Assessment:	979
Parcel:	13563

Condition Evaluation

Points	3	9	15	21	27	Score
Form	Poor	Moderate	Good	Very good	Specimen	15
Occurrence	Predominant	Common	Infrequent	Rare	Very Rare	15
Vigour/Vitality	Poor	Some	Good	Very good	Excellent	15
Function	Minor	Useful	Important	Significant	Major	9
Age (years)	10+	20+	40+	80+	100+	21
					Subtotal:	75

Amenity Evaluation

Points	3	9	15	21	27	Score
Stature (m)	3 to 8	9 to 14	15 to 20	21 to 26	27+	27
Visibility (km)	0.5	1	2	4	8	9
Proximity	Forest	Parkland	Group 10+	Group3+	Solitary	15
Role	Minor	Moderate	Important	Significant	Major	21
Climate	Minor	Moderate	Important	Significant	Major	9
	•	•		•	Subtotal:	81

Notability Evaluation

Points	3	9	15	21	27	Score
Feature	Local	District	Regional	National	International	9
Form	Local	District	Regional	National	International	0
Age 100+	Local	District	Regional	National	International	0
Association	Local	District	Regional	National	International	0
Commemoration	Local	District	Regional	National	International	0
Remnant	Local	District	Regional	National	International	0
Relict	Local	District	Regional	National	International	0
Source	Local	District	Regional	National	International	0
Rarity	Local	District	Regional	National	International	0
Endangered	Local	District	Regional	National	International	0
					Subtotal:	9

Total Points

30

22

165

Notability Comments:


Note: Only trees with particular values are awarded points under the notability evaluation criteria.

General Comments

- Height (in metres):
- Canopy Spread (in metres): .
- GBH (Girth at Breast Height in metres): 9.12 •



Picture Reference: 194a



2

Tree Evaluation Score Sheet

Coronocarpus lavegatus (Karaka) 498 Peria Road, RD 2, Matamata Lot 3 DP 368092 40250
40244

195

Condition Evaluation

Existing Tree Number:

Points	3	9	15	21	27	Score
Form	Poor	Moderate	Good	Very good	Specimen	9
Occurrence	Predominant	Common	Infrequent	Rare	Very Rare	15
Vigour/Vitality	Poor	Some	Good	Very good	Excellent	15
Function	Minor	Useful	Important	Significant	Major	9
Age (years)	10+	20+	40+	80+	100+	21
					Subtotal:	69

Amenity Evaluation

Points	3	9	15	21	27	Score
Stature (m)	3 to 8	9 to 14	15 to 20	21 to 26	27+	9
Visibility (km)	0.5	1	2	4	8	9
Proximity	Forest	Parkland	Group 10+	Group3+	Solitary	27
Role	Minor	Moderate	Important	Significant	Major	15
Climate	Minor	Moderate	Important	Significant	Major	3
	-	•	•	•	Subtotal:	63

Notability Evaluation

Points	3	9	15	21	27	Score
Feature	Local	District	Regional	National	International	0
Form	Local	District	Regional	National	International	0
Age 100+	Local	District	Regional	National	International	0
Association	Local	District	Regional	National	International	9
Commemoration	Local	District	Regional	National	International	0
Remnant	Local	District	Regional	National	International	0
Relict	Local	District	Regional	National	International	0
Source	Local	District	Regional	National	International	0
Rarity	Local	District	Regional	National	International	0
Endangered	Local	District	Regional	National	International	0
					Subtotal:	9

Total Points

10.8

141

Notability Comments:

Note: Only trees with particular values are awarded points under the notability evaluation criteria. District heritage trail site 26

General Comments

Height (in metres):

- Canopy Spread (in metres): •
- GBH (Girth at Breast Height in metres): N/A too much ivy to • measure





Picture Reference: 195





Tree Evaluation Score Sheet

Existing Tree Number: 196



Name of Tree:	Dacrycarpus dacrydioides, Alectryon
excelsus, Beilschmiedia tawa	a (Kahikatea, Titoki, Tawa)
Property Address:	438 Peria Road, RD 2, Matamata
Legal Description:	Lot 23 DP 1297 Lot 1 DP 328475
Assessment:	982
Parcel:	35056

Condition Evaluation

Points	3	9	15	21	27	Score
Form	Poor	Moderate	Good	Very good	Specimen	15
Occurrence	Predominant	Common	Infrequent	Rare	Very Rare	15
Vigour/Vitality	Poor	Some	Good	Very good	Excellent	15
Function	Minor	Useful	Important	Significant	Major	15
Age (years)	10+	20+	40+	80+	100+	21
					Subtotal:	81

Amenity Evaluation

Points	3	9	15	21	27	Score
Stature (m)	3 to 8	9 to 14	15 to 20	21 to 26	27+	27
Visibility (km)	0.5	1	2	4	8	9
Proximity	Forest	Parkland	Group 10+	Group3+	Solitary	15
Role	Minor	Moderate	Important	Significant	Major	21
Climate	Minor	Moderate	Important	Significant	Major	15
	•	·		•	Subtotal:	87

Notability Evaluation

Points	3	9	15	21	27	Score
Feature	Local	District	Regional	National	International	0
Form	Local	District	Regional	National	International	0
Age 100+	Local	District	Regional	National	International	0
Association	Local	District	Regional	National	International	0
Commemoration	Local	District	Regional	National	International	0
Remnant	Local	District	Regional	National	International	0
Relict	Local	District	Regional	National	International	0
Source	Local	District	Regional	National	International	0
Rarity	Local	District	Regional	National	International	0
Endangered	Local	District	Regional	National	International	0
					Subtotal:	0

Total Points

168

Notability Comments:

Note: Only trees with particular values are awarded points under the notability evaluation criteria.

General	Comments

- Height (in metres): 33
- Canopy Spread (in metres): 10
- GBH (Girth at Breast Height in metres): 2.24



Picture Reference: 196



Tree Evaluation Score Sheet



Existing Tree Number: 197

Name of Tree: Property Address: Legal Description:	Quercus robur (Oak) Hohaia Street, Matamata PtB: XII & XXII Twn: MATAMATA
Assessment:	2863
Parcel:	15447

Condition Evaluation

Points	3	9	15	21	27	Score
Form	Poor	Moderate	Good	Very good	Specimen	15
Occurrence	Predominant	Common	Infrequent	Rare	Very Rare	9
Vigour/Vitality	Poor	Some	Good	Very good	Excellent	15
Function	Minor	Useful	Important	Significant	Major	15
Age (years)	10+	20+	40+	80+	100+	21
					Subtotal:	75

Amenity Evaluation

Points	3	9	15	21	27	Score
Stature (m)	3 to 8	9 to 14	15 to 20	21 to 26	27+	21
Visibility (km)	0.5	1	2	4	8	3
Proximity	Forest	Parkland	Group 10+	Group3+	Solitary	21
Role	Minor	Moderate	Important	Significant	Major	15
Climate	Minor	Moderate	Important	Significant	Major	9
					Subtotal:	69

Notability Evaluation

Points	3	9	15	21	27	Score
Feature	Local	District	Regional	National	International	0
Form	Local	District	Regional	National	International	0
Age 100+	Local	District	Regional	National	International	3
Association	Local	District	Regional	National	International	0
Commemoration	Local	District	Regional	National	International	9
Remnant	Local	District	Regional	National	International	0
Relict	Local	District	Regional	National	International	0
Source	Local	District	Regional	National	International	0
Rarity	Local	District	Regional	National	International	0
Endangered	Local	District	Regional	National	International	0
					Subtotal:	12

Total Points

18.7

156

Notability Comments:

Note: Only trees with particular values are awarded points under the notability evaluation criteria. Planted in 1917 to commemorate the first four locals to die at Gallipoli.

General Comments

- Height (in metres):
- Canopy Spread (in metres): 26 .
- GBH (Girth at Breast Height in metres): 3.44 •



Picture Reference: 197a





Tree Evaluation Score Sheet



Existing Tree Number: 197

Name of Tree: Property Address:	Quercus robur (Oak) Hohaia Street, Matamata
Legal Description:	PtB: XII & XXII Twn: MATAMATA
Assessment:	2863
Parcel:	15447

Condition Evaluation

Points	3	9	15	21	27	Score
Form	Poor	Moderate	Good	Very good	Specimen	15
Occurrence	Predominant	Common	Infrequent	Rare	Very Rare	9
Vigour/Vitality	Poor	Some	Good	Very good	Excellent	15
Function	Minor	Useful	Important	Significant	Major	15
Age (years)	10+	20+	40+	80+	100+	21
					Subtotal:	75

Amenity Evaluation

Points	3	9	15	21	27	Score
Stature (m)	3 to 8	9 to 14	15 to 20	21 to 26	27+	21
Visibility (km)	0.5	1	2	4	8	3
Proximity	Forest	Parkland	Group 10+	Group3+	Solitary	21
Role	Minor	Moderate	Important	Significant	Major	15
Climate	Minor	Moderate	Important	Significant	Major	9
	·			·	Subtotal:	69

Notability Evaluation

Points	3	9	15	21	27	Score
Feature	Local	District	Regional	National	International	0
Form	Local	District	Regional	National	International	0
Age 100+	Local	District	Regional	National	International	3
Association	Local	District	Regional	National	International	0
Commemoration	Local	District	Regional	National	International	9
Remnant	Local	District	Regional	National	International	0
Relict	Local	District	Regional	National	International	0
Source	Local	District	Regional	National	International	0
Rarity	Local	District	Regional	National	International	0
Endangered	Local	District	Regional	National	International	0
					Subtotal:	12

Total Points

16.7

156

Notability Comments:

Note: Only trees with particular values are awarded points under the notability evaluation criteria. Planted in 1917 to commemorate the first four locals to die at Gallipoli.

General Comments

- Height (in metres):
- Canopy Spread (in metres): 22 .
- GBH (Girth at Breast Height in metres): 3.27 •



Picture Reference: 197b



Tree Evaluation Score Sheet

5	
Name of Tree:	Dacrycarpus dacrydioides (Kahikatea)
Property Address:	434 Waharoa Road East, Waharoa
Legal Description:	Lot 1 DPS 69701
Assessment:	892
Parcel:	13476

200

Condition Evaluation

Existing Tree Number:

Points	3	9	15	21	27	Score
Form	Poor	Moderate	Good	Very good	Specimen	15
Occurrence	Predominant	Common	Infrequent	Rare	Very Rare	15
Vigour/Vitality	Poor	Some	Good	Very good	Excellent	15
Function	Minor	Useful	Important	Significant	Major	15
Age (years)	10+	20+	40+	80+	100+	21
					Subtotal:	81

Amenity Evaluation

Points	3	9	15	21	27	Score
Stature (m)	3 to 8	9 to 14	15 to 20	21 to 26	27+	27
Visibility (km)	0.5	1	2	4	8	9
Proximity	Forest	Parkland	Group 10+	Group3+	Solitary	15
Role	Minor	Moderate	Important	Significant	Major	15
Climate	Minor	Moderate	Important	Significant	Major	9
		•		•	Subtotal:	75

Notability Evaluation

Points	3	9	15	21	27	Score
Feature	Local	District	Regional	National	International	0
Form	Local	District	Regional	National	International	0
Age 100+	Local	District	Regional	National	International	0
Association	Local	District	Regional	National	International	0
Commemoration	Local	District	Regional	National	International	0
Remnant	Local	District	Regional	National	International	3
Relict	Local	District	Regional	National	International	0
Source	Local	District	Regional	National	International	0
Rarity	Local	District	Regional	National	International	0
Endangered	Local	District	Regional	National	International	0
					Subtotal:	3

Total Points

159

Notability Comments:

Note: Only trees with particular values are awarded points under the notability evaluation criteria.

General Comments

- Height (in metres): 28.6
- Canopy Spread (in metres): 12 •
- GBH (Girth at Breast Height in metres): 2.52 •





Picture Reference: 200





Tree Evaluation Score Sheet

Existing Tree Number:	201
-----------------------	-----



Name of Tree:	Quercus robur (Oak)
Property Address:	(immediately to North of number 49) Factory Road, Waharoa
Legal Description:	Lot 2 DP 387299
Assessment:	40495
Parcel:	40492

Condition Evaluation

Points	3	9	15	21	27	Score
Form	Poor	Moderate	Good	Very good	Specimen	9
Occurrence	Predominant	Common	Infrequent	Rare	Very Rare	9
Vigour/Vitality	Poor	Some	Good	Very good	Excellent	9
Function	Minor	Useful	Important	Significant	Major	9
Age (years)	10+	20+	40+	80+	100+	21
					Subtotal:	57

Amenity Evaluation

Points	3	9	15	21	27	Score
Stature (m)	3 to 8	9 to 14	15 to 20	21 to 26	27+	27
Visibility (km)	0.5	1	2	4	8	3
Proximity	Forest	Parkland	Group 10+	Group3+	Solitary	15
Role	Minor	Moderate	Important	Significant	Major	9
Climate	Minor	Moderate	Important	Significant	Major	9
	÷	÷	·	•	Subtotal:	63

Notability Evaluation

Points	3	9	15	21	27	Score
Feature	Local	District	Regional	National	International	0
Form	Local	District	Regional	National	International	0
Age 100+	Local	District	Regional	National	International	0
Association	Local	District	Regional	National	International	0
Commemoration	Local	District	Regional	National	International	0
Remnant	Local	District	Regional	National	International	0
Relict	Local	District	Regional	National	International	0
Source	Local	District	Regional	National	International	0
Rarity	Local	District	Regional	National	International	0
Endangered	Local	District	Regional	National	International	0
					Subtotal:	0

Total Points

28.7

120

Notability Comments:

Note: Only trees with particular values are awarded points under the notability evaluation criteria.

General Comments

- Height (in metres):
- Canopy Spread (in metres): 15 •
- GBH (Girth at Breast Height in metres): 2.77

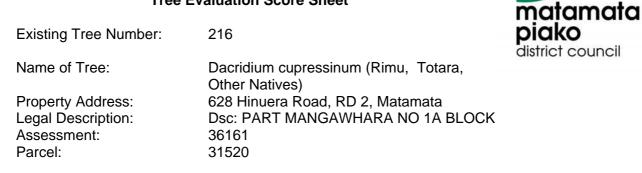


Picture Reference: 201





Tree Evaluation Score Sheet



Condition Evaluation

Points	3	9	15	21	27	Score
Form	Poor	Moderate	Good	Very good	Specimen	9
Occurrence	Predominant	Common	Infrequent	Rare	Very Rare	9
Vigour/Vitality	Poor	Some	Good	Very good	Excellent	15
Function	Minor	Useful	Important	Significant	Major	15
Age (years)	10+	20+	40+	80+	100+	15
					Subtotal:	63

Amenity Evaluation

Points	3	9	15	21	27	Score
Stature (m)	3 to 8	9 to 14	15 to 20	21 to 26	27+	27
Visibility (km)	0.5	1	2	4	8	9
Proximity	Forest	Parkland	Group 10+	Group3+	Solitary	15
Role	Minor	Moderate	Important	Significant	Major	15
Climate	Minor	Moderate	Important	Significant	Major	9
				·	Subtotal:	75

Notability Evaluation

Points	3	9	15	21	27	Score
Feature	Local	District	Regional	National	International	0
Form	Local	District	Regional	National	International	0
Age 100+	Local	District	Regional	National	International	0
Association	Local	District	Regional	National	International	0
Commemoration	Local	District	Regional	National	International	0
Remnant	Local	District	Regional	National	International	0
Relict	Local	District	Regional	National	International	0
Source	Local	District	Regional	National	International	0
Rarity	Local	District	Regional	National	International	0
Endangered	Local	District	Regional	National	International	0
					Subtotal:	0

Total Points

138

Notability Comments:

Note: Only trees with particular values are awarded points under the notability evaluation criteria.

General Comments	•	Height (i
	•	Canopy

(in metres): 22.9 Spread (in metres): 10

GBH (Girth at Breast Height in metres): 2.63



35 Kenrick Street - PO Box 266 - Te Aroha 3342 - www.mpdc.govt.nz Morrinsville & Te Aroha 07 884 0060 - Matamata 07 881 9050 - Fax 07 884 8865

ISO 9001

Picture Reference: 216





Tree Evaluation Score Sheet

Existing Tree Number: 2	33
Property Address:1Legal Description:LAssessment:8	Platanus hispanica (Plane) 43 Station Road, RD 2, Matamata ot 1 DPS 14362 336 3420

Condition Evaluation

Points	3	9	15	21	27	Score
Form	Poor	Moderate	Good	Very good	Specimen	15
Occurrence	Predominant	Common	Infrequent	Rare	Very Rare	9
Vigour/Vitality	Poor	Some	Good	Very good	Excellent	15
Function	Minor	Useful	Important	Significant	Major	9
Age (years)	10+	20+	40+	80+	100+	15
					Subtotal:	63

Amenity Evaluation

Points	3	9	15	21	27	Score
Stature (m)	3 to 8	9 to 14	15 to 20	21 to 26	27+	15
Visibility (km)	0.5	1	2	4	8	9
Proximity	Forest	Parkland	Group 10+	Group3+	Solitary	21
Role	Minor	Moderate	Important	Significant	Major	3
Climate	Minor	Moderate	Important	Significant	Major	9
	•			•	Subtotal:	57

Notability Evaluation

Points	3	9	15	21	27	Score
Feature	Local	District	Regional	National	International	0
Form	Local	District	Regional	National	International	0
Age 100+	Local	District	Regional	National	International	0
Association	Local	District	Regional	National	International	0
Commemoration	Local	District	Regional	National	International	0
Remnant	Local	District	Regional	National	International	0
Relict	Local	District	Regional	National	International	0
Source	Local	District	Regional	National	International	0
Rarity	Local	District	Regional	National	International	0
Endangered	Local	District	Regional	National	International	0
					Subtotal:	0

Total Points

20

20

120

matamata

district council

piako

Notability Comments:

Note: Only trees with particular values are awarded points under the notability evaluation criteria.

General Comments

- Height (in metres):
- Canopy Spread (in metres): .
- GBH (Girth at Breast Height in metres): 2.94 •



Tree Evaluation Score Sheet

Existing Tree Number: 2	33
Property Address:1Legal Description:LAssessment:8	Platanus hispanica (Plane) 43 Station Road, RD 2, Matamata ot 1 DPS 14362 336 3420

Condition Evaluation

Points	3	9	15	21	27	Score
Form	Poor	Moderate	Good	Very good	Specimen	15
Occurrence	Predominant	Common	Infrequent	Rare	Very Rare	9
Vigour/Vitality	Poor	Some	Good	Very good	Excellent	15
Function	Minor	Useful	Important	Significant	Major	9
Age (years)	10+	20+	40+	80+	100+	15
					Subtotal:	<mark>63</mark>

Amenity Evaluation

Points	3	9	15	21	27	Score
Stature (m)	3 to 8	9 to 14	15 to 20	21 to 26	27+	15
Visibility (km)	0.5	1	2	4	8	9
Proximity	Forest	Parkland	Group 10+	Group3+	Solitary	21
Role	Minor	Moderate	Important	Significant	Major	3
Climate	Minor	Moderate	Important	Significant	Major	9
	•	·			Subtotal:	57

Notability Evaluation

Points	3	9	15	21	27	Score
Feature	Local	District	Regional	National	International	0
Form	Local	District	Regional	National	International	0
Age 100+	Local	District	Regional	National	International	0
Association	Local	District	Regional	National	International	0
Commemoration	Local	District	Regional	National	International	0
Remnant	Local	District	Regional	National	International	0
Relict	Local	District	Regional	National	International	0
Source	Local	District	Regional	National	International	0
Rarity	Local	District	Regional	National	International	0
Endangered	Local	District	Regional	National	International	0
					Subtotal:	0

Total Points

19.8

120

Notability Comments:

Note: Only trees with particular values are awarded points under the notability evaluation criteria.

General Comments

- Height (in metres):
- Canopy Spread (in metres): 16 .
- GBH (Girth at Breast Height in metres): 3.4 •





Tree Evaluation Score Sheet

Existing Tree Number:	233
Name of Tree:	Salix babalonica (Willow)
Property Address:	143 Station Road, RD 2, Matamata
Legal Description:	Lot 1 DPS 14362
Assessment:	836
Parcel:	13420

Condition Evaluation

Points	3	9	15	21	27	Score
Form	Poor	Moderate	Good	Very good	Specimen	15
Occurrence	Predominant	Common	Infrequent	Rare	Very Rare	9
Vigour/Vitality	Poor	Some	Good	Very good	Excellent	15
Function	Minor	Useful	Important	Significant	Major	9
Age (years)	10+	20+	40+	80+	100+	15
					Subtotal:	63

Amenity Evaluation

Points	3	9	15	21	27	Score
Stature (m)	3 to 8	9 to 14	15 to 20	21 to 26	27+	15
Visibility (km)	0.5	1	2	4	8	9
Proximity	Forest	Parkland	Group 10+	Group3+	Solitary	21
Role	Minor	Moderate	Important	Significant	Major	3
Climate	Minor	Moderate	Important	Significant	Major	9
	•			•	Subtotal:	57

Notability Evaluation

Points	3	9	15	21	27	Score
Feature	Local	District	Regional	National	International	0
Form	Local	District	Regional	National	International	0
Age 100+	Local	District	Regional	National	International	0
Association	Local	District	Regional	National	International	0
Commemoration	Local	District	Regional	National	International	0
Remnant	Local	District	Regional	National	International	0
Relict	Local	District	Regional	National	International	0
Source	Local	District	Regional	National	International	0
Rarity	Local	District	Regional	National	International	0
Endangered	Local	District	Regional	National	International	0
					Subtotal:	0

Total Points

15

120

matamata

district council

piako

Notability Comments:

Note: Only trees with particular values are awarded points under the notability evaluation criteria.

General Comments

- Height (in metres):
- Canopy Spread (in metres): 16 .
- GBH (Girth at Breast Height in metres): 2.7 •



Tree Evaluation Score Sheet

Existing Tree Number:	234
-----------------------	-----

Name of Tree:	Quercus palustris (Oak)
Property Address:	127 Station Road, Matamata
Legal Description:	Lot 1 DPS 65481
Assessment:	12468
Parcel:	25052

Condition Evaluation

Points	3	9	15	21	27	Score
Form	Poor	Moderate	Good	Very good	Specimen	15
Occurrence	Predominant	Common	Infrequent	Rare	Very Rare	9
Vigour/Vitality	Poor	Some	Good	Very good	Excellent	15
Function	Minor	Useful	Important	Significant	Major	9
Age (years)	10+	20+	40+	80+	100+	15
					Subtotal:	63

Amenity Evaluation

Points	3	9	15	21	27	Score
Stature (m)	3 to 8	9 to 14	15 to 20	21 to 26	27+	21
Visibility (km)	0.5	1	2	4	8	3
Proximity	Forest	Parkland	Group 10+	Group3+	Solitary	21
Role	Minor	Moderate	Important	Significant	Major	15
Climate	Minor	Moderate	Important	Significant	Major	3
		•	•		Subtotal:	63

Subtotal:

Notability Evaluation

Points	3	9	15	21	27	Score
Feature	Local	District	Regional	National	International	0
Form	Local	District	Regional	National	International	0
Age 100+	Local	District	Regional	National	International	0
Association	Local	District	Regional	National	International	0
Commemoration	Local	District	Regional	National	International	0
Remnant	Local	District	Regional	National	International	0
Relict	Local	District	Regional	National	International	0
Source	Local	District	Regional	National	International	0
Rarity	Local	District	Regional	National	International	0
Endangered	Local	District	Regional	National	International	0
					Subtotal:	0

Total Points

14.3

126

matamata

district council

piako

Notability Comments:

Note: Only trees with particular values are awarded points under the notability evaluation criteria.

General Comments

- Height (in metres):
- Canopy Spread (in metres): 21 •
- GBH (Girth at Breast Height in metres): 3.22



Tree Evaluation Score Sheet

Existing Tree Number:	236
Name of Tree:	Quercus palustris (Pin Oak)
Property Address:	16 Jellicoe Road, Matamata
Legal Description:	Lot 2 DP 471184
Assessment:	42960
Parcel:	49393

Condition Evaluation

Points	3	9	15	21	27	Score
Form	Poor	Moderate	Good	Very good	Specimen	15
Occurrence	Predominant	Common	Infrequent	Rare	Very Rare	9
Vigour/Vitality	Poor	Some	Good	Very good	Excellent	15
Function	Minor	Useful	Important	Significant	Major	9
Age (years)	10+	20+	40+	80+	100+	15
			-		Subtotal:	63

Amenity Evaluation

Points	3	9	15	21	27	Score
Stature (m)	3 to 8	9 to 14	15 to 20	21 to 26	27+	15
Visibility (km)	0.5	1	2	4	8	3
Proximity	Forest	Parkland	Group 10+	Group3+	Solitary	21
Role	Minor	Moderate	Important	Significant	Major	9
Climate	Minor	Moderate	Important	Significant	Major	3
					Subtotal:	51

Notability Evaluation

Points	3	9	15	21	27	Score
Feature	Local	District	Regional	National	International	0
Form	Local	District	Regional	National	International	0
Age 100+	Local	District	Regional	National	International	0
Association	Local	District	Regional	National	International	0
Commemoration	Local	District	Regional	National	International	0
Remnant	Local	District	Regional	National	International	0
Relict	Local	District	Regional	National	International	0
Source	Local	District	Regional	National	International	0
Rarity	Local	District	Regional	National	International	0
Endangered	Local	District	Regional	National	International	0
					Subtotal:	0

Total Points

18.5

s 114

matamata

district council

piako

Notability Comments:


Note: Only trees with particular values are awarded points under the notability evaluation criteria.

General Comments

- Height (in metres):
- Canopy Spread (in metres): 12
- GBH (Girth at Breast Height in metres): 2.54



Picture Reference: 236a



2

Tree Evaluation Score Sheet

5	
Name of Tree:	Quercus palustris (Pin Oak)
Property Address:	16 Jellicoe Road, Matamata
Legal Description:	Lot 2 DP 471184
Assessment:	42960
Parcel:	49393

236

Condition Evaluation

Existing Tree Number:

Points	3	9	15	21	27	Score
Form	Poor	Moderate	Good	Very good	Specimen	15
Occurrence	Predominant	Common	Infrequent	Rare	Very Rare	9
Vigour/Vitality	Poor	Some	Good	Very good	Excellent	15
Function	Minor	Useful	Important	Significant	Major	9
Age (years)	10+	20+	40+	80+	100+	15
					Subtotal:	63

Amenity Evaluation

Points	3	9	15	21	27	Score
Stature (m)	3 to 8	9 to 14	15 to 20	21 to 26	27+	15
Visibility (km)	0.5	1	2	4	8	3
Proximity	Forest	Parkland	Group 10+	Group3+	Solitary	21
Role	Minor	Moderate	Important	Significant	Major	9
Climate	Minor	Moderate	Important	Significant	Major	3
					Subtotal:	51

Notability Evaluation

Points	3	9	15	21	27	Score
Feature	Local	District	Regional	National	International	0
Form	Local	District	Regional	National	International	0
Age 100+	Local	District	Regional	National	International	0
Association	Local	District	Regional	National	International	0
Commemoration	Local	District	Regional	National	International	0
Remnant	Local	District	Regional	National	International	0
Relict	Local	District	Regional	National	International	0
Source	Local	District	Regional	National	International	0
Rarity	Local	District	Regional	National	International	0
Endangered	Local	District	Regional	National	International	0
					Subtotal:	0

Total Points

19.4

114

matamata

district council

piako

Notability Comments:

Note: Only trees with particular values are awarded points under the notability evaluation criteria.

General Comments

•

- Height (in metres):
 - Canopy Spread (in metres): 14
- GBH (Girth at Breast Height in metres): 2.5 •



Picture Reference: 236b



2

Tree Evaluation Score Sheet

5	
Name of Tree:	Quercus palustris (Pin Oak)
Property Address:	16 Jellicoe Road, Matamata
Legal Description:	Lot 2 DP 471184
Assessment:	42960
Parcel:	49393

236

Condition Evaluation

Existing Tree Number:

Points	3	9	15	21	27	Score
Form	Poor	Moderate	Good	Very good	Specimen	15
Occurrence	Predominant	Common	Infrequent	Rare	Very Rare	9
Vigour/Vitality	Poor	Some	Good	Very good	Excellent	15
Function	Minor	Useful	Important	Significant	Major	9
Age (years)	10+	20+	40+	80+	100+	15
					Subtotal:	63

Amenity Evaluation

Points	3	9	15	21	27	Score
Stature (m)	3 to 8	9 to 14	15 to 20	21 to 26	27+	15
Visibility (km)	0.5	1	2	4	8	3
Proximity	Forest	Parkland	Group 10+	Group3+	Solitary	21
Role	Minor	Moderate	Important	Significant	Major	9
Climate	Minor	Moderate	Important	Significant	Major	3
					Subtotal:	51

Notability Evaluation

Points	3	9	15	21	27	Score
Feature	Local	District	Regional	National	International	0
Form	Local	District	Regional	National	International	0
Age 100+	Local	District	Regional	National	International	0
Association	Local	District	Regional	National	International	0
Commemoration	Local	District	Regional	National	International	0
Remnant	Local	District	Regional	National	International	0
Relict	Local	District	Regional	National	International	0
Source	Local	District	Regional	National	International	0
Rarity	Local	District	Regional	National	International	0
Endangered	Local	District	Regional	National	International	0
					Subtotal:	0

Total Points

114

matamata

district council

niako

Notability Comments:

Note: Only trees with particular values are awarded points under the notability evaluation criteria.

General Comments

- Height (in metres): 16.8
- Canopy Spread (in metres): 18 •
- GBH (Girth at Breast Height in metres): 2.36 •



Picture Reference: 236c



2

Tree Evaluation Score Sheet

Existing	Tree Number:	237
----------	--------------	-----

Name of Tree:	Quercus robur (Oak)
Property Address:	14 Beatty Road, Matamata
Legal Description:	Lot 1 DP 464394
Assessment:	42849
Parcel:	49053

Condition Evaluation

Points	3	9	15	21	27	Score
Form	Poor	Moderate	Good	Very good	Specimen	9
Occurrence	Predominant	Common	Infrequent	Rare	Very Rare	9
Vigour/Vitality	Poor	Some	Good	Very good	Excellent	15
Function	Minor	Useful	Important	Significant	Major	9
Age (years)	10+	20+	40+	80+	100+	15
					Subtotal:	57

Amenity Evaluation

Points	3	9	15	21	27	Score
Stature (m)	3 to 8	9 to 14	15 to 20	21 to 26	27+	15
Visibility (km)	0.5	1	2	4	8	9
Proximity	Forest	Parkland	Group 10+	Group3+	Solitary	21
Role	Minor	Moderate	Important	Significant	Major	9
Climate	Minor	Moderate	Important	Significant	Major	9
			•		Subtotal:	<mark>63</mark>

Notability Evaluation

Points	3	9	15	21	27	Score
Feature	Local	District	Regional	National	International	0
Form	Local	District	Regional	National	International	0
Age 100+	Local	District	Regional	National	International	0
Association	Local	District	Regional	National	International	0
Commemoration	Local	District	Regional	National	International	0
Remnant	Local	District	Regional	National	International	0
Relict	Local	District	Regional	National	International	0
Source	Local	District	Regional	National	International	0
Rarity	Local	District	Regional	National	International	0
Endangered	Local	District	Regional	National	International	0
					Subtotal:	0

Total Points

20.22

120

Notability Comments:

Note: Only trees with particular values are awarded points under the notability evaluation criteria.

General Comments

•

- Height (in metres):
 - Canopy Spread (in metres): 14
- GBH (Girth at Breast Height in metres): 3.3







Picture Reference: 237

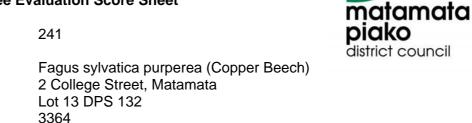


2

Tree Evaluation Score Sheet

15948

Existing	Tree	Number:	241
----------	------	---------	-----



Condition Evaluation

Name of Tree:

Parcel:

Property Address:

Legal Description: Assessment:

Points	3	9	15	21	27	Score
Form	Poor	Moderate	Good	Very good	Specimen	15
Occurrence	Predominant	Common	Infrequent	Rare	Very Rare	15
Vigour/Vitality	Poor	Some	Good	Very good	Excellent	15
Function	Minor	Useful	Important	Significant	Major	9
Age (years)	10+	20+	40+	80+	100+	15
					Subtotal:	69

Amenity Evaluation

Points	3	9	15	21	27	Score
Stature (m)	3 to 8	9 to 14	15 to 20	21 to 26	27+	15
Visibility (km)	0.5	1	2	4	8	9
Proximity	Forest	Parkland	Group 10+	Group3+	Solitary	15
Role	Minor	Moderate	Important	Significant	Major	15
Climate	Minor	Moderate	Important	Significant	Major	9
	•	<u> </u>		•	Subtotal:	63

Notability Evaluation

Points	3	9	15	21	27	Score
Feature	Local	District	Regional	National	International	0
Form	Local	District	Regional	National	International	0
Age 100+	Local	District	Regional	National	International	0
Association	Local	District	Regional	National	International	0
Commemoration	Local	District	Regional	National	International	0
Remnant	Local	District	Regional	National	International	0
Relict	Local	District	Regional	National	International	0
Source	Local	District	Regional	National	International	0
Rarity	Local	District	Regional	National	International	0
Endangered	Local	District	Regional	National	International	0
					Subtotal:	0

Total Points

17.8

132

Notability Comments:

Note: Only trees with particular values are awarded points under the notability evaluation criteria.

General Comments

- Height (in metres):
- Canopy Spread (in metres): 17
- GBH (Girth at Breast Height in metres): 3.74







Tree Evaluation Score Sheet

Existing Tree Number:	242
Name of Tree:	Quercus robur (English Oak)
Property Address:	2 Tower Road, Matamata
Legal Description:	Lot 26 DP 14540
Assessment:	2738
Parcel:	15322

~ . .

Condition Evaluation

. ..

-

...

Points	3	9	15	21	27	Score
Form	Poor	Moderate	Good	Very good	Specimen	15
Occurrence	Predominant	Common	Infrequent	Rare	Very Rare	9
Vigour/Vitality	Poor	Some	Good	Very good	Excellent	15
Function	Minor	Useful	Important	Significant	Major	9
Age (years)	10+	20+	40+	80+	100+	21
			-		Subtotal:	69

Amenity Evaluation

Points	3	9	15	21	27	Score
Stature (m)	3 to 8	9 to 14	15 to 20	21 to 26	27+	21
Visibility (km)	0.5	1	2	4	8	3
Proximity	Forest	Parkland	Group 10+	Group3+	Solitary	21
Role	Minor	Moderate	Important	Significant	Major	15
Climate	Minor	Moderate	Important	Significant	Major	9
					Subtotal:	69

Notability Evaluation

Points	3	9	15	21	27	Score
Feature	Local	District	Regional	National	International	0
Form	Local	District	Regional	National	International	0
Age 100+	Local	District	Regional	National	International	0
Association	Local	District	Regional	National	International	0
Commemoration	Local	District	Regional	National	International	0
Remnant	Local	District	Regional	National	International	0
Relict	Local	District	Regional	National	International	0
Source	Local	District	Regional	National	International	0
Rarity	Local	District	Regional	National	International	0
Endangered	Local	District	Regional	National	International	0
					Subtotal:	0

Total Points

138

Notability Comments:

Note: Only trees with particular values are awarded points under the notability evaluation criteria.

General Comments

- Height (in metres): 19.81
- Canopy Spread (in metres): 25 •
- GBH (Girth at Breast Height in metres): 4.1 •







Tree Evaluation Score Sheet

Existing Tree Number:	243
Name of Tree: Cypress)	Chamaecyparis Pisifera (Sawara
Property Address: Legal Description: Assessment: Parcel:	8 Hohaia Street, Matamata Sec 2 Blk XI Twn: MATAMATA 2802 30848

Condition Evaluation

Points	3	9	15	21	27	Score
Form	Poor	Moderate	Good	Very good	Specimen	15
Occurrence	Predominant	Common	Infrequent	Rare	Very Rare	15
Vigour/Vitality	Poor	Some	Good	Very good	Excellent	15
Function	Minor	Useful	Important	Significant	Major	3
Age (years)	10+	20+	40+	80+	100+	21
					Subtotal:	69

Amenity Evaluation

Points	3	9	15	21	27	Score
Stature (m)	3 to 8	9 to 14	15 to 20	21 to 26	27+	21
Visibility (km)	0.5	1	2	4	8	3
Proximity	Forest	Parkland	Group 10+	Group3+	Solitary	21
Role	Minor	Moderate	Important	Significant	Major	9
Climate	Minor	Moderate	Important	Significant	Major	3
					Subtotal:	57

Notability Evaluation

Points	3	9	15	21	27	Score
Feature	Local	District	Regional	National	International	0
Form	Local	District	Regional	National	International	0
Age 100+	Local	District	Regional	National	International	0
Association	Local	District	Regional	National	International	0
Commemoration	Local	District	Regional	National	International	0
Remnant	Local	District	Regional	National	International	0
Relict	Local	District	Regional	National	International	0
Source	Local	District	Regional	National	International	0
Rarity	Local	District	Regional	National	International	0
Endangered	Local	District	Regional	National	International	0
					Subtotal:	0

Total Points

126

Notability Comments:

Note: Only trees with particular values are awarded points under the notability evaluation criteria.

General Comments	•	H
	•	C

Height (in metres):21.3Canopy Spread (in metres):10

• GBH (Girth at Breast Height in metres): 3.68







Tree Evaluation Score Sheet

Existing Tree Number:	244
Name of Tree:	Ulmus procera (English Elm)
Property Address:	10 York Place, Matamata
Legal Description:	Lot 20 DPS 7582
Assessment:	2115
Parcel:	14699

Condition Evaluation

Points	3	9	15	21	27	Score
Form	Poor	Moderate	Good	Very good	Specimen	9
Occurrence	Predominant	Common	Infrequent	Rare	Very Rare	15
Vigour/Vitality	Poor	Some	Good	Very good	Excellent	15
Function	Minor	Useful	Important	Significant	Major	9
Age (years)	10+	20+	40+	80+	100+	15
					Subtotal:	63

Amenity Evaluation

Points	3	9	15	21	27	Score
Stature (m)	3 to 8	9 to 14	15 to 20	21 to 26	27+	15
Visibility (km)	0.5	1	2	4	8	3
Proximity	Forest	Parkland	Group 10+	Group3+	Solitary	21
Role	Minor	Moderate	Important	Significant	Major	15
Climate	Minor	Moderate	Important	Significant	Major	9
	•	•	•	•	Subtotal:	<mark>63</mark>

Notability Evaluation

Points	3	9	15	21	27	Score
Feature	Local	District	Regional	National	International	0
Form	Local	District	Regional	National	International	0
Age 100+	Local	District	Regional	National	International	0
Association	Local	District	Regional	National	International	0
Commemoration	Local	District	Regional	National	International	0
Remnant	Local	District	Regional	National	International	0
Relict	Local	District	Regional	National	International	0
Source	Local	District	Regional	National	International	0
Rarity	Local	District	Regional	National	International	0
Endangered	Local	District	Regional	National	International	0
					Subtotal:	0

Total Points

126

Notability Comments:

Note: Only trees with particular values are awarded points under the notability evaluation criteria.

General Comments

.

- Height (in metres): 13.3
- Canopy Spread (in metres): 17
 CPH (Citth at Propert Height in metros): 2 20
- GBH (Girth at Breast Height in metres): 3.39









Tree Evaluation Score Sheet



Existing Tree Number:	245
-----------------------	-----

Name of Tree:	Dacridium cupressinum (Rimu)
Property Address:	15 Waharoa Road East, Matamata
Legal Description:	Lot 6 DP 20193
Assessment:	34128
Parcel:	30817

Condition Evaluation

Points	3	9	15	21	27	Score
Form	Poor	Moderate	Good	Very good	Specimen	15
Occurrence	Predominant	Common	Infrequent	Rare	Very Rare	15
Vigour/Vitality	Poor	Some	Good	Very good	Excellent	15
Function	Minor	Useful	Important	Significant	Major	9
Age (years)	10+	20+	40+	80+	100+	15
					Subtotal:	69

Amenity Evaluation

Points	3	9	15	21	27	Score
Stature (m)	3 to 8	9 to 14	15 to 20	21 to 26	27+	15
Visibility (km)	0.5	1	2	4	8	3
Proximity	Forest	Parkland	Group 10+	Group3+	Solitary	15
Role	Minor	Moderate	Important	Significant	Major	9
Climate	Minor	Moderate	Important	Significant	Major	9
					Subtotal:	51

Notability Evaluation

Points	3	9	15	21	27	Score
Feature	Local	District	Regional	National	International	0
Form	Local	District	Regional	National	International	0
Age 100+	Local	District	Regional	National	International	0
Association	Local	District	Regional	National	International	0
Commemoration	Local	District	Regional	National	International	0
Remnant	Local	District	Regional	National	International	0
Relict	Local	District	Regional	National	International	0
Source	Local	District	Regional	National	International	0
Rarity	Local	District	Regional	National	International	0
Endangered	Local	District	Regional	National	International	0
					Subtotal:	0

Total Points

16.8

120

Notability Comments:

Note: Only trees with particular values are awarded points under the notability evaluation criteria.

General Comments

•

- Height (in metres):
- Canopy Spread (in metres): 12
- GBH (Girth at Breast Height in metres): 2.9





Tree Evaluation Score Sheet



Existing	Tree	Number:	246
----------	------	---------	-----

Name of Tree:	Ascelus hippocastenia (Horse Chestnut)
Property Address:	18 Elizabeth Street, Matamata
Legal Description:	Lot 2 DPS 78614
Assessment:	43003
Parcel:	16094

Condition Evaluation

Points	3	9	15	21	27	Score
Form	Poor	Moderate	Good	Very good	Specimen	9
Occurrence	Predominant	Common	Infrequent	Rare	Very Rare	15
Vigour/Vitality	Poor	Some	Good	Very good	Excellent	15
Function	Minor	Useful	Important	Significant	Major	9
Age (years)	10+	20+	40+	80+	100+	21
					Subtotal:	69

Amenity Evaluation

Points	3	9	15	21	27	Score
Stature (m)	3 to 8	9 to 14	15 to 20	21 to 26	27+	15
Visibility (km)	0.5	1	2	4	8	3
Proximity	Forest	Parkland	Group 10+	Group3+	Solitary	15
Role	Minor	Moderate	Important	Significant	Major	15
Climate	Minor	Moderate	Important	Significant	Major	9
	•	•		•	Subtotal:	57

Subtotal:

Notability Evaluation

Points	3	9	15	21	27	Score
Feature	Local	District	Regional	National	International	3
Form	Local	District	Regional	National	International	0
Age 100+	Local	District	Regional	National	International	0
Association	Local	District	Regional	National	International	0
Commemoration	Local	District	Regional	National	International	0
Remnant	Local	District	Regional	National	International	0
Relict	Local	District	Regional	National	International	0
Source	Local	District	Regional	National	International	0
Rarity	Local	District	Regional	National	International	0
Endangered	Local	District	Regional	National	International	0
					Subtotal:	3

Total Points

18

129

Notability Comments:

Note: Only trees with particular values are awarded points under the notability evaluation criteria.

General Comments

Height (in metres):

•

- Canopy Spread (in metres): 20
- GBH (Girth at Breast Height in metres): 6.42 @ 300mm



Tree Evaluation Score Sheet

Existing	Tree	Number:	247
----------	------	---------	-----

Name of Tree:	Juglands regia (Walnut)
Property Address:	18 Elizabeth Street, Matamata
Legal Description:	Lot 2 DPS 78614
Assessment:	43003
Parcel:	16094

Condition Evaluation

Points	3	9	15	21	27	Score
Form	Poor	Moderate	Good	Very good	Specimen	15
Occurrence	Predominant	Common	Infrequent	Rare	Very Rare	9
Vigour/Vitality	Poor	Some	Good	Very good	Excellent	15
Function	Minor	Useful	Important	Significant	Major	9
Age (years)	10+	20+	40+	80+	100+	15
					Subtotal:	63

Amenity Evaluation

Points	3	9	15	21	27	Score
Stature (m)	3 to 8	9 to 14	15 to 20	21 to 26	27+	9
Visibility (km)	0.5	1	2	4	8	3
Proximity	Forest	Parkland	Group 10+	Group3+	Solitary	15
Role	Minor	Moderate	Important	Significant	Major	9
Climate	Minor	Moderate	Important	Significant	Major	3
			•		Subtotal:	39

Notability Evaluation

Points	3	9	15	21	27	Score
Feature	Local	District	Regional	National	International	0
Form	Local	District	Regional	National	International	0
Age 100+	Local	District	Regional	National	International	0
Association	Local	District	Regional	National	International	0
Commemoration	Local	District	Regional	National	International	0
Remnant	Local	District	Regional	National	International	0
Relict	Local	District	Regional	National	International	0
Source	Local	District	Regional	National	International	0
Rarity	Local	District	Regional	National	International	0
Endangered	Local	District	Regional	National	International	0
					Subtotal:	0

Total Points

102

Notability Comments:

Note: Only trees with particular values are awarded points under the notability evaluation criteria.

General Comments

•

- Height (in metres): 10.8
- Canopy Spread (in metres): 14 •
- GBH (Girth at Breast Height in metres): 2.2





ISO 9001

Tree Evaluation Score Sheet



Existing	Tree	Number:	248
----------	------	---------	-----

Name of Tree: Property Address:	Fagus sylvatica purperea (Copper Beech) 26 Western Street, Matamata
Legal Description:	Lot 62 DP 13191
Assessment:	11921
Parcel:	38386

Condition Evaluation

Points	3	9	15	21	27	Score
Form	Poor	Moderate	Good	Very good	Specimen	15
Occurrence	Predominant	Common	Infrequent	Rare	Very Rare	15
Vigour/Vitality	Poor	Some	Good	Very good	Excellent	15
Function	Minor	Useful	Important	Significant	Major	9
Age (years)	10+	20+	40+	80+	100+	21
					Subtotal:	75

Amenity Evaluation

Points	3	9	15	21	27	Score
Stature (m)	3 to 8	9 to 14	15 to 20	21 to 26	27+	21
Visibility (km)	0.5	1	2	4	8	9
Proximity	Forest	Parkland	Group 10+	Group3+	Solitary	21
Role	Minor	Moderate	Important	Significant	Major	21
Climate	Minor	Moderate	Important	Significant	Major	9
					Subtotal:	81

Notability Evaluation

Points	3	9	15	21	27	Score
Feature	Local	District	Regional	National	International	0
Form	Local	District	Regional	National	International	0
Age 100+	Local	District	Regional	National	International	0
Association	Local	District	Regional	National	International	0
Commemoration	Local	District	Regional	National	International	0
Remnant	Local	District	Regional	National	International	0
Relict	Local	District	Regional	National	International	0
Source	Local	District	Regional	National	International	0
Rarity	Local	District	Regional	National	International	0
Endangered	Local	District	Regional	National	International	0
					Subtotal:	0

Total Points

21

156

Notability Comments:

Note: Only trees with particular values are awarded points under the notability evaluation criteria.

General Comments

Height (in metres):

•

- Canopy Spread (in metres): 21
- GBH (Girth at Breast Height in metres): 3.71





Tree Evaluation Score Sheet

Existing Tree Number:	249
Name of Tree:	Liriodendron tulipifra (Tulip Tree)
Property Address:	35 Elizabeth Street, Matamata
Legal Description:	Lot 81 DP 13191
Assessment:	3477
Parcel:	16061

Condition Evaluation

Points	3	9	15	21	27	Score
Form	Poor	Moderate	Good	Very good	Specimen	15
Occurrence	Predominant	Common	Infrequent	Rare	Very Rare	15
Vigour/Vitality	Poor	Some	Good	Very good	Excellent	15
Function	Minor	Useful	Important	Significant	Major	9
Age (years)	10+	20+	40+	80+	100+	15
					Subtotal:	69

Amenity Evaluation

Points	3	9	15	21	27	Score
Stature (m)	3 to 8	9 to 14	15 to 20	21 to 26	27+	21
Visibility (km)	0.5	1	2	4	8	9
Proximity	Forest	Parkland	Group 10+	Group3+	Solitary	21
Role	Minor	Moderate	Important	Significant	Major	15
Climate	Minor	Moderate	Important	Significant	Major	9
				·	Subtotal:	75

Notability Evaluation

Points	3	9	15	21	27	Score
Feature	Local	District	Regional	National	International	0
Form	Local	District	Regional	National	International	0
Age 100+	Local	District	Regional	National	International	0
Association	Local	District	Regional	National	International	0
Commemoration	Local	District	Regional	National	International	0
Remnant	Local	District	Regional	National	International	0
Relict	Local	District	Regional	National	International	0
Source	Local	District	Regional	National	International	0
Rarity	Local	District	Regional	National	International	0
Endangered	Local	District	Regional	National	International	0
					Subtotal:	0

Total Points

26.6

144

matamata

district council

piako

Notability Comments:

Note: Only trees with particular values are awarded points under the notability evaluation criteria.

General Comments

.

- Height (in metres):
- Canopy Spread (in metres): 20 .
- GBH (Girth at Breast Height in metres): 4.78 •





Tree Evaluation Score Sheet

Se
matamata piako
piako district council

Existing Tree Number:	250
-----------------------	-----

Name of Tree:	Fagus sylvatica (Beech)
Property Address:	40 Tamihana Street, Matamata
Legal Description:	Lot 1 DPS 12681
Assessment:	2907
Parcel:	15491

Condition Evaluation

Points	3	9	15	21	27	Score
Form	Poor	Moderate	Good	Very good	Specimen	15
Occurrence	Predominant	Common	Infrequent	Rare	Very Rare	15
Vigour/Vitality	Poor	Some	Good	Very good	Excellent	15
Function	Minor	Useful	Important	Significant	Major	9
Age (years)	10+	20+	40+	80+	100+	15
					Subtotal:	69

Amenity Evaluation

Points	3	9	15	21	27	Score
Stature (m)	3 to 8	9 to 14	15 to 20	21 to 26	27+	21
Visibility (km)	0.5	1	2	4	8	9
Proximity	Forest	Parkland	Group 10+	Group3+	Solitary	21
Role	Minor	Moderate	Important	Significant	Major	9
Climate	Minor	Moderate	Important	Significant	Major	9
	÷		-	•	Subtotal:	69

Notability Evaluation

Points	3	9	15	21	27	Score
Feature	Local	District	Regional	National	International	0
Form	Local	District	Regional	National	International	0
Age 100+	Local	District	Regional	National	International	0
Association	Local	District	Regional	National	International	0
Commemoration	Local	District	Regional	National	International	0
Remnant	Local	District	Regional	National	International	0
Relict	Local	District	Regional	National	International	0
Source	Local	District	Regional	National	International	0
Rarity	Local	District	Regional	National	International	0
Endangered	Local	District	Regional	National	International	0
					Subtotal:	0

Total Points

21.6

138

Notability Comments:

Note: Only trees with particular values are awarded points under the notability evaluation criteria.

General Comments

- Height (in metres):
 - Canopy Spread (in metres): 25
- GBH (Girth at Breast Height in metres): 3.8





Tree Evaluation Score Sheet

Existing Tree Number: 2	51
Property Address:63Legal Description:Legal Description:Assessment:21	equoia sempervirens (Redwood) 3 Station Road, Matamata ot 9 10 DPS 4107 104 4688-30704

Condition Evaluation

Points	3	9	15	21	27	Score
Form	Poor	Moderate	Good	Very good	Specimen	15
Occurrence	Predominant	Common	Infrequent	Rare	Very Rare	15
Vigour/Vitality	Poor	Some	Good	Very good	Excellent	15
Function	Minor	Useful	Important	Significant	Major	9
Age (years)	10+	20+	40+	80+	100+	21
					Subtotal:	75

Amenity Evaluation

Points	3	9	15	21	27	Score
Stature (m)	3 to 8	9 to 14	15 to 20	21 to 26	27+	27
Visibility (km)	0.5	1	2	4	8	9
Proximity	Forest	Parkland	Group 10+	Group3+	Solitary	27
Role	Minor	Moderate	Important	Significant	Major	21
Climate	Minor	Moderate	Important	Significant	Major	3
			•	•	Subtotal:	87

Notability Evaluation

Points	3	9	15	21	27	Score
Feature	Local	District	Regional	National	International	0
Form	Local	District	Regional	National	International	0
Age 100+	Local	District	Regional	National	International	0
Association	Local	District	Regional	National	International	0
Commemoration	Local	District	Regional	National	International	0
Remnant	Local	District	Regional	National	International	0
Relict	Local	District	Regional	National	International	0
Source	Local	District	Regional	National	International	0
Rarity	Local	District	Regional	National	International	0
Endangered	Local	District	Regional	National	International	0
					Subtotal:	0

Total Points

33.3

162

matamata

district council

niako

Notability Comments:

Note: Only trees with particular values are awarded points under the notability evaluation criteria.

General Comments

.

- Height (in metres):
- Canopy Spread (in metres): 15 .
- GBH (Girth at Breast Height in metres): 5.51





Tree Evaluation Score Sheet



Existing Tree Number: 255

Name of Tree:	Quercus robur (English Oak)
Property Address:	121 Firth Street, Matamata
Legal Description:	Part Section 79 Blk: II SD: TAPAPA Lot 2 DP 34755
Assessment:	3369
Parcel:	3072 5 3

Condition Evaluation

Points	3	9	15	21	27	Score
Form	Poor	Moderate	Good	Very good	Specimen	15
Occurrence	Predominant	Common	Infrequent	Rare	Very Rare	9
Vigour/Vitality	Poor	Some	Good	Very good	Excellent	15
Function	Minor	Useful	Important	Significant	Major	9
Age (years)	10+	20+	40+	80+	100+	21
					Subtotal:	69

Amenity Evaluation

Points	3	9	15	21	27	Score
Stature (m)	3 to 8	9 to 14	15 to 20	21 to 26	27+	27
Visibility (km)	0.5	1	2	4	8	9
Proximity	Forest	Parkland	Group 10+	Group3+	Solitary	15
Role	Minor	Moderate	Important	Significant	Major	15
Climate	Minor	Moderate	Important	Significant	Major	9
	•	·			Subtotal:	75

Subtotal:

Notability Evaluation

Points	3	9	15	21	27	Score
Feature	Local	District	Regional	National	International	0
Form	Local	District	Regional	National	International	0
Age 100+	Local	District	Regional	National	International	0
Association	Local	District	Regional	National	International	0
Commemoration	Local	District	Regional	National	International	0
Remnant	Local	District	Regional	National	International	0
Relict	Local	District	Regional	National	International	0
Source	Local	District	Regional	National	International	0
Rarity	Local	District	Regional	National	International	0
Endangered	Local	District	Regional	National	International	0
					Subtotal:	0

Total Points

22.9

144

Notability Comments:

Note: Only trees with particular values are awarded points under the notability evaluation criteria.

General Comments

- Height (in metres):
- Canopy Spread (in metres): 38 •
- GBH (Girth at Breast Height in metres): 5.07 •



Picture Reference: 255b



Tree Evaluation Score Sheet



Existing Tree Number: 255

	Clistifier
Name of Tree:	Quercus robur (English Oak)
Property Address:	121 Firth Street, Matamata
Legal Description:	Part Section 79 Blk: II SD: TAPAPA Lot 2 DP 34755
Assessment:	3369
Parcel:	3072 5 3

Condition Evaluation

Points	3	9	15	21	27	Score
Form	Poor	Moderate	Good	Very good	Specimen	15
Occurrence	Predominant	Common	Infrequent	Rare	Very Rare	9
Vigour/Vitality	Poor	Some	Good	Very good	Excellent	15
Function	Minor	Useful	Important	Significant	Major	15
Age (years)	10+	20+	40+	80+	100+	27
					Subtotal:	81

Amenity Evaluation

Points	3	9	15	21	27	Score
Stature (m)	3 to 8	9 to 14	15 to 20	21 to 26	27+	27
Visibility (km)	0.5	1	2	4	8	9
Proximity	Forest	Parkland	Group 10+	Group3+	Solitary	21
Role	Minor	Moderate	Important	Significant	Major	21
Climate	Minor	Moderate	Important	Significant	Major	9
	•			·	Subtotal:	87

Notability Evaluation

Points	3	9	15	21	27	Score
Feature	Local	District	Regional	National	International	9
Form	Local	District	Regional	National	International	0
Age 100+	Local	District	Regional	National	International	3
Association	Local	District	Regional	National	International	0
Commemoration	Local	District	Regional	National	International	0
Remnant	Local	District	Regional	National	International	0
Relict	Local	District	Regional	National	International	0
Source	Local	District	Regional	National	International	0
Rarity	Local	District	Regional	National	International	0
Endangered	Local	District	Regional	National	International	0
					Subtotal:	12

Total Points

25.3

180

Notability Comments:


Note: Only trees with particular values are awarded points under the notability evaluation criteria.

General Comments

- Height (in metres):
- Canopy Spread (in metres): 40 •
- GBH (Girth at Breast Height in metres): 7.07 •



Picture Reference: 255a



Tree Evaluation Score Sheet

98
matamata
piako district council

Existing Tree Number:	256
-----------------------	-----

Name of Tree:	Quercus palustris (Red Oak)
Property Address:	121 Firth Street, Matamata
Legal Description:	Part Section 79 Blk: II SD: TAPAPA
Assessment:	3369
Parcel:	30725

Condition Evaluation

Points	3	9	15	21	27	Score
Form	Poor	Moderate	Good	Very good	Specimen	9
Occurrence	Predominant	Common	Infrequent	Rare	Very Rare	9
Vigour/Vitality	Poor	Some	Good	Very good	Excellent	15
Function	Minor	Useful	Important	Significant	Major	9
Age (years)	10+	20+	40+	80+	100+	21
					Subtotal:	63

Amenity Evaluation

Points	3	9	15	21	27	Score
Stature (m)	3 to 8	9 to 14	15 to 20	21 to 26	27+	21
Visibility (km)	0.5	1	2	4	8	3
Proximity	Forest	Parkland	Group 10+	Group3+	Solitary	15
Role	Minor	Moderate	Important	Significant	Major	15
Climate	Minor	Moderate	Important	Significant	Major	3
					Subtotal:	57

Notability Evaluation

Points	3	9	15	21	27	Score
Feature	Local	District	Regional	National	International	0
Form	Local	District	Regional	National	International	0
Age 100+	Local	District	Regional	National	International	0
Association	Local	District	Regional	National	International	0
Commemoration	Local	District	Regional	National	International	0
Remnant	Local	District	Regional	National	International	0
Relict	Local	District	Regional	National	International	0
Source	Local	District	Regional	National	International	0
Rarity	Local	District	Regional	National	International	0
Endangered	Local	District	Regional	National	International	0
					Subtotal:	0

Total Points

120

Notability Comments:


Note: Only trees with particular values are awarded points under the notability evaluation criteria.

General Comments

.

- Height (in metres): 25.8
- Canopy Spread (in metres): 20 •
- GBH (Girth at Breast Height in metres): 3.75





Tree Evaluation Score Sheet

901
matamata
piako district council

Existing	Tree	Number:	257
----------	------	---------	-----

Name of Tree:	Platanus hispanica (Plane)
Property Address:	121 Firth Street, Matamata
Legal Description:	Part Section 79 Blk: II SD: TAPAPA
Assessment:	3369
Parcel:	30725

Condition Evaluation

Points	3	9	15	21	27	Score
Form	Poor	Moderate	Good	Very good	Specimen	15
Occurrence	Predominant	Common	Infrequent	Rare	Very Rare	9
Vigour/Vitality	Poor	Some	Good	Very good	Excellent	15
Function	Minor	Useful	Important	Significant	Major	9
Age (years)	10+	20+	40+	80+	100+	21
					Subtotal:	69

Amenity Evaluation

Points	3	9	15	21	27	Score
Stature (m)	3 to 8	9 to 14	15 to 20	21 to 26	27+	27
Visibility (km)	0.5	1	2	4	8	3
Proximity	Forest	Parkland	Group 10+	Group3+	Solitary	15
Role	Minor	Moderate	Important	Significant	Major	15
Climate	Minor	Moderate	Important	Significant	Major	9
					Subtotal:	69

Subtotal:

Notability Evaluation

Points	3	9	15	21	27	Score
Feature	Local	District	Regional	National	International	0
Form	Local	District	Regional	National	International	0
Age 100+	Local	District	Regional	National	International	0
Association	Local	District	Regional	National	International	0
Commemoration	Local	District	Regional	National	International	0
Remnant	Local	District	Regional	National	International	0
Relict	Local	District	Regional	National	International	0
Source	Local	District	Regional	National	International	0
Rarity	Local	District	Regional	National	International	0
Endangered	Local	District	Regional	National	International	0
					Subtotal:	0

Total Points

24.1

138

Notability Comments:

Note: Only trees with particular values are awarded points under the notability evaluation criteria.


General Comments

.

.

- Height (in metres):
- Canopy Spread (in metres): 27
- GBH (Girth at Breast Height in metres): 4.37 •





Tree Evaluation Score Sheet

Existing Tree Number:	258
Name of Tree:	Taxodium distichum (Swamp Cypress)
Property Address:	121 Firth Street, Matamata
Legal Description:	Part Section 79 Blk: II SD: TAPAPA
Assessment:	3369
Parcel:	30725

Condition Evaluation

Points	3	9	15	21	27	Score
Form	Poor	Moderate	Good	Very good	Specimen	9
Occurrence	Predominant	Common	Infrequent	Rare	Very Rare	15
Vigour/Vitality	Poor	Some	Good	Very good	Excellent	15
Function	Minor	Useful	Important	Significant	Major	9
Age (years)	10+	20+	40+	80+	100+	21
					Subtotal:	69

Amenity Evaluation

Points	3	9	15	21	27	Score
Stature (m)	3 to 8	9 to 14	15 to 20	21 to 26	27+	27
Visibility (km)	0.5	1	2	4	8	3
Proximity	Forest	Parkland	Group 10+	Group3+	Solitary	15
Role	Minor	Moderate	Important	Significant	Major	9
Climate	Minor	Moderate	Important	Significant	Major	3
	•	•		•	Subtotal:	57

Notability Evaluation

Points	3	9	15	21	27	Score
Feature	Local	District	Regional	National	International	0
Form	Local	District	Regional	National	International	0
Age 100+	Local	District	Regional	National	International	0
Association	Local	District	Regional	National	International	0
Commemoration	Local	District	Regional	National	International	0
Remnant	Local	District	Regional	National	International	0
Relict	Local	District	Regional	National	International	0
Source	Local	District	Regional	National	International	0
Rarity	Local	District	Regional	National	International	0
Endangered	Local	District	Regional	National	International	0
					Subtotal:	0

Total Points

126

Notability Comments:

Note: Only trees with particular values are awarded points under the notability evaluation criteria.

General Comments

.

- Height (in metres): 27.64
- Canopy Spread (in metres): 14 .
- GBH (Girth at Breast Height in metres): 3.92 •







Tree Evaluation Score Sheet



Existing Tree Number: 259

Name of Tree:	Quercus robur (English Oak)
Property Address:	7 Tainui Street, Matamata
Legal Description:	Part Section 9 Blk VII Twn: MATAMATA
Assessment:	37422
Parcel:	30874

Condition Evaluation

Points	3	9	15	21	27	Score
Form	Poor	Moderate	Good	Very good	Specimen	15
Occurrence	Predominant	Common	Infrequent	Rare	Very Rare	9
Vigour/Vitality	Poor	Some	Good	Very good	Excellent	15
Function	Minor	Useful	Important	Significant	Major	9
Age (years)	10+	20+	40+	80+	100+	21
					Subtotal:	69

Amenity Evaluation

Points	3	9	15	21	27	Score
Stature (m)	3 to 8	9 to 14	15 to 20	21 to 26	27+	27
Visibility (km)	0.5	1	2	4	8	9
Proximity	Forest	Parkland	Group 10+	Group3+	Solitary	27
Role	Minor	Moderate	Important	Significant	Major	21
Climate	Minor	Moderate	Important	Significant	Major	9
					Subtotal:	93

Notability Evaluation

Points	3	9	15	21	27	Score
Feature	Local	District	Regional	National	International	3
Form	Local	District	Regional	National	International	0
Age 100+	Local	District	Regional	National	International	0
Association	Local	District	Regional	National	International	0
Commemoration	Local	District	Regional	National	International	0
Remnant	Local	District	Regional	National	International	0
Relict	Local	District	Regional	National	International	0
Source	Local	District	Regional	National	International	0
Rarity	Local	District	Regional	National	International	0
Endangered	Local	District	Regional	National	International	0
					Subtotal:	3

Total Points

ints

165

Notability Comments:

Note: Only trees with particular values are awarded points under the notability evaluation criteria.

General Comments

Height (in metres): Canopy Spread (in metres):

- 20.75 29
- GBH (Girth at Breast Height in metres): 5.22 @ 300 mm







Tree Evaluation Score Sheet

Existing Tree Number:	260
Name of Tree: Property Address: Legal Description: Assessment: Parcel:	Platanus hispanica (Plane) Station Road, Matamata Part Lot 3 DP 15176 3225 15809

Condition Evaluation

Points	3	9	15	21	27	Score
Form	Poor	Moderate	Good	Very good	Specimen	15
Occurrence	Predominant	Common	Infrequent	Rare	Very Rare	9
Vigour/Vitality	Poor	Some	Good	Very good	Excellent	21
Function	Minor	Useful	Important	Significant	Major	9
Age (years)	10+	20+	40+	80+	100+	21
					Subtotal:	75

Amenity Evaluation

Points	3	9	15	21	27	Score
Stature (m)	3 to 8	9 to 14	15 to 20	21 to 26	27+	27
Visibility (km)	0.5	1	2	4	8	3
Proximity	Forest	Parkland	Group 10+	Group3+	Solitary	15
Role	Minor	Moderate	Important	Significant	Major	9
Climate	Minor	Moderate	Important	Significant	Major	9
			•		Subtotal:	63

Subtotal:

Notability Evaluation

Points	3	9	15	21	27	Score
Feature	Local	District	Regional	National	International	0
Form	Local	District	Regional	National	International	0
Age 100+	Local	District	Regional	National	International	0
Association	Local	District	Regional	National	International	0
Commemoration	Local	District	Regional	National	International	0
Remnant	Local	District	Regional	National	International	0
Relict	Local	District	Regional	National	International	0
Source	Local	District	Regional	National	International	0
Rarity	Local	District	Regional	National	International	0
Endangered	Local	District	Regional	National	International	0
					Subtotal:	0

Total Points

29.3

138

Notability Comments:

Note: Only trees with particular values are awarded points under the notability evaluation criteria.


General Comments

- Height (in metres):
- Canopy Spread (in metres): 28 •
- GBH (Girth at Breast Height in metres): 4.67 •





Picture Reference: 260b



Tree Evaluation Score Sheet

Existing Tree Number:	260
Name of Tree:	Platanus hispanica (Plane)
Property Address:	Station Road, Matamata
Legal Description:	Part Lot 3 DP 15176
Assessment:	3225
Parcel:	15809

Condition Evaluation

Points	3	9	15	21	27	Score
Form	Poor	Moderate	Good	Very good	Specimen	15
Occurrence	Predominant	Common	Infrequent	Rare	Very Rare	9
Vigour/Vitality	Poor	Some	Good	Very good	Excellent	21
Function	Minor	Useful	Important	Significant	Major	9
Age (years)	10+	20+	40+	80+	100+	21
					Subtotal:	75

Amenity Evaluation

Points	3	9	15	21	27	Score
Stature (m)	3 to 8	9 to 14	15 to 20	21 to 26	27+	27
Visibility (km)	0.5	1	2	4	8	3
Proximity	Forest	Parkland	Group 10+	Group3+	Solitary	15
Role	Minor	Moderate	Important	Significant	Major	9
Climate	Minor	Moderate	Important	Significant	Major	9
			•		Subtotal:	63

Notability Evaluation

Points	3	9	15	21	27	Score
Feature	Local	District	Regional	National	International	0
Form	Local	District	Regional	National	International	0
Age 100+	Local	District	Regional	National	International	0
Association	Local	District	Regional	National	International	0
Commemoration	Local	District	Regional	National	International	0
Remnant	Local	District	Regional	National	International	0
Relict	Local	District	Regional	National	International	0
Source	Local	District	Regional	National	International	0
Rarity	Local	District	Regional	National	International	0
Endangered	Local	District	Regional	National	International	0
					Subtotal:	0

Total Points

28.3

138

Notability Comments:

Note: Only trees with particular values are awarded points under the notability evaluation criteria.

General Comments


•

- Height (in metres):
- Canopy Spread (in metres): 25
- GBH (Girth at Breast Height in metres): 5.1 •





Picture Reference: 260c



Tree Evaluation Score Sheet

Existing Tree Number:	260
Name of Tree: Property Address: Legal Description: Assessment: Parcel:	Platanus hispanica (Plane) Station Road, Matamata Part Lot 3 DP 15176 3225 15809

Condition Evaluation

Points	3	9	15	21	27	Score
Form	Poor	Moderate	Good	Very good	Specimen	21
Occurrence	Predominant	Common	Infrequent	Rare	Very Rare	9
Vigour/Vitality	Poor	Some	Good	Very good	Excellent	21
Function	Minor	Useful	Important	Significant	Major	9
Age (years)	10+	20+	40+	80+	100+	21
					Subtotal:	81

Amenity Evaluation

Points	3	9	15	21	27	Score
Stature (m)	3 to 8	9 to 14	15 to 20	21 to 26	27+	27
Visibility (km)	0.5	1	2	4	8	3
Proximity	Forest	Parkland	Group 10+	Group3+	Solitary	15
Role	Minor	Moderate	Important	Significant	Major	9
Climate	Minor	Moderate	Important	Significant	Major	9
			•		Subtotal:	63

Subtotal:

Notability Evaluation

Points	3	9	15	21	27	Score
Feature	Local	District	Regional	National	International	0
Form	Local	District	Regional	National	International	0
Age 100+	Local	District	Regional	National	International	0
Association	Local	District	Regional	National	International	0
Commemoration	Local	District	Regional	National	International	0
Remnant	Local	District	Regional	National	International	0
Relict	Local	District	Regional	National	International	0
Source	Local	District	Regional	National	International	0
Rarity	Local	District	Regional	National	International	0
Endangered	Local	District	Regional	National	International	0
					Subtotal:	0

Total Points

31.2

144

Notability Comments:

Note: Only trees with particular values are awarded points under the notability evaluation criteria.


General Comments

- Height (in metres):
- Canopy Spread (in metres): 18 •
- GBH (Girth at Breast Height in metres): 3.97 •





Picture Reference: 260a





Tree Evaluation Score Sheet

Existing Tree Number:	262
Name of Tree:	Ginkgo bilboba (Ginkgo)
Property Address:	Station Road, Matamata
Legal Description:	Part Lot 3 DP 15176
Assessment:	3225
Parcel:	15809

Condition Evaluation

Points	3	9	15	21	27	Score
Form	Poor	Moderate	Good	Very good	Specimen	9
Occurrence	Predominant	Common	Infrequent	Rare	Very Rare	15
Vigour/Vitality	Poor	Some	Good	Very good	Excellent	15
Function	Minor	Useful	Important	Significant	Major	9
Age (years)	10+	20+	40+	80+	100+	15
					Subtotal:	63

Amenity Evaluation

Points	3	9	15	21	27	Score
Stature (m)	3 to 8	9 to 14	15 to 20	21 to 26	27+	21
Visibility (km)	0.5	1	2	4	8	3
Proximity	Forest	Parkland	Group 10+	Group3+	Solitary	21
Role	Minor	Moderate	Important	Significant	Major	15
Climate	Minor	Moderate	Important	Significant	Major	3
		•	•		Subtotal:	63

Subtotal:

Notability Evaluation

Points	3	9	15	21	27	Score
Feature	Local	District	Regional	National	International	0
Form	Local	District	Regional	National	International	0
Age 100+	Local	District	Regional	National	International	0
Association	Local	District	Regional	National	International	0
Commemoration	Local	District	Regional	National	International	0
Remnant	Local	District	Regional	National	International	0
Relict	Local	District	Regional	National	International	0
Source	Local	District	Regional	National	International	0
Rarity	Local	District	Regional	National	International	0
Endangered	Local	District	Regional	National	International	0
					Subtotal:	0

Total Points

126

Notability Comments:

Note: Only trees with particular values are awarded points under the notability evaluation criteria.

General Comments

- Height (in metres): 13.8
- Canopy Spread (in metres): 21
- GBH (Girth at Breast Height in metres): 3.95 •





Picture Reference: 262





Tree Evaluation Score Sheet

Existing Tree Number:	263
Name of Tree:	Quercus robur (English Oak)
Property Address:	Station Road, Matamata
Legal Description:	Part Lot 3 DP 15176
Assessment:	3225
Parcel:	15809

Condition Evaluation

Points	3	9	15	21	27	Score
Form	Poor	Moderate	Good	Very good	Specimen	9
Occurrence	Predominant	Common	Infrequent	Rare	Very Rare	9
Vigour/Vitality	Poor	Some	Good	Very good	Excellent	15
Function	Minor	Useful	Important	Significant	Major	9
Age (years)	10+	20+	40+	80+	100+	21
					Subtotal:	63

Amenity Evaluation

Points	3	9	15	21	27	Score
Stature (m)	3 to 8	9 to 14	15 to 20	21 to 26	27+	21
Visibility (km)	0.5	1	2	4	8	3
Proximity	Forest	Parkland	Group 10+	Group3+	Solitary	15
Role	Minor	Moderate	Important	Significant	Major	9
Climate	Minor	Moderate	Important	Significant	Major	9
	•	•	·	•	Subtotal:	57

Notability Evaluation

Points	3	9	15	21	27	Score
Feature	Local	District	Regional	National	International	0
Form	Local	District	Regional	National	International	0
Age 100+	Local	District	Regional	National	International	0
Association	Local	District	Regional	National	International	0
Commemoration	Local	District	Regional	National	International	0
Remnant	Local	District	Regional	National	International	0
Relict	Local	District	Regional	National	International	0
Source	Local	District	Regional	National	International	0
Rarity	Local	District	Regional	National	International	0
Endangered	Local	District	Regional	National	International	0
					Subtotal:	0

Total Points

21

120

Notability Comments:

Note: Only trees with particular values are awarded points under the notability evaluation criteria.

General Comments

.

- Height (in metres):
- Canopy Spread (in metres): 17
- GBH (Girth at Breast Height in metres): 3.78 •





Picture Reference: 263j





Tree Evaluation Score Sheet

Existing Tree Number:	263
Name of Tree:	Quercus robur (English Oak)
Property Address:	Station Road, Matamata
Legal Description:	Part Lot 3 DP 15176
Assessment:	3225
Parcel:	15809

Condition Evaluation

Points	3	9	15	21	27	Score
Form	Poor	Moderate	Good	Very good	Specimen	15
Occurrence	Predominant	Common	Infrequent	Rare	Very Rare	9
Vigour/Vitality	Poor	Some	Good	Very good	Excellent	15
Function	Minor	Useful	Important	Significant	Major	9
Age (years)	10+	20+	40+	80+	100+	21
					Subtotal:	69

Amenity Evaluation

Points	3	9	15	21	27	Score
Stature (m)	3 to 8	9 to 14	15 to 20	21 to 26	27+	27
Visibility (km)	0.5	1	2	4	8	3
Proximity	Forest	Parkland	Group 10+	Group3+	Solitary	15
Role	Minor	Moderate	Important	Significant	Major	15
Climate	Minor	Moderate	Important	Significant	Major	9
	•			•	Subtotal:	69

Notability Evaluation

Points	3	9	15	21	27	Score
Feature	Local	District	Regional	National	International	0
Form	Local	District	Regional	National	International	0
Age 100+	Local	District	Regional	National	International	0
Association	Local	District	Regional	National	International	0
Commemoration	Local	District	Regional	National	International	0
Remnant	Local	District	Regional	National	International	0
Relict	Local	District	Regional	National	International	0
Source	Local	District	Regional	National	International	0
Rarity	Local	District	Regional	National	International	0
Endangered	Local	District	Regional	National	International	0
					Subtotal:	0

Total Points

138

Notability Comments:

Note: Only trees with particular values are awarded points under the notability evaluation criteria.

General Comments

.

- Height (in metres): 18.68
- Canopy Spread (in metres): 32
- GBH (Girth at Breast Height in metres): 4.8 •







Picture Reference: 263e





Tree Evaluation Score Sheet

Existing Tree Number:	263
Name of Tree:	Platanus hispanica (Plane)
Property Address:	Station Road, Matamata
Legal Description:	Part Lot 3 DP 15176
Assessment:	3225
Parcel:	15809

Condition Evaluation

Points	3	9	15	21	27	Score
Form	Poor	Moderate	Good	Very good	Specimen	15
Occurrence	Predominant	Common	Infrequent	Rare	Very Rare	9
Vigour/Vitality	Poor	Some	Good	Very good	Excellent	15
Function	Minor	Useful	Important	Significant	Major	9
Age (years)	10+	20+	40+	80+	100+	21
					Subtotal:	69

Amenity Evaluation

Points	3	9	15	21	27	Score
Stature (m)	3 to 8	9 to 14	15 to 20	21 to 26	27+	27
Visibility (km)	0.5	1	2	4	8	3
Proximity	Forest	Parkland	Group 10+	Group3+	Solitary	15
Role	Minor	Moderate	Important	Significant	Major	15
Climate	Minor	Moderate	Important	Significant	Major	9
			•		Subtotal:	69

Subtotal:

Notability Evaluation

Points	3	9	15	21	27	Score
Feature	Local	District	Regional	National	International	0
Form	Local	District	Regional	National	International	0
Age 100+	Local	District	Regional	National	International	0
Association	Local	District	Regional	National	International	0
Commemoration	Local	District	Regional	National	International	0
Remnant	Local	District	Regional	National	International	0
Relict	Local	District	Regional	National	International	0
Source	Local	District	Regional	National	International	0
Rarity	Local	District	Regional	National	International	0
Endangered	Local	District	Regional	National	International	0
					Subtotal:	0

Total Points

138

Notability Comments:

Note: Only trees with particular values are awarded points under the notability evaluation criteria.

General Comments

.

- Height (in metres): 32.63
 - Canopy Spread (in metres): 29
- GBH (Girth at Breast Height in metres): 5.39





Picture Reference: 263a



Tree Evaluation Score Sheet

Existing Tree Number:	263
Name of Tree:	Platanus hispanica (Plane)
Property Address:	Station Road, Matamata
Legal Description:	Part Lot 3 DP 15176
Assessment:	3225
Parcel:	15809

Condition Evaluation

Points	3	9	15	21	27	Score
Form	Poor	Moderate	Good	Very good	Specimen	15
Occurrence	Predominant	Common	Infrequent	Rare	Very Rare	9
Vigour/Vitality	Poor	Some	Good	Very good	Excellent	15
Function	Minor	Useful	Important	Significant	Major	9
Age (years)	10+	20+	40+	80+	100+	21
					Subtotal:	69

Amenity Evaluation

Points	3	9	15	21	27	Score
Stature (m)	3 to 8	9 to 14	15 to 20	21 to 26	27+	27
Visibility (km)	0.5	1	2	4	8	3
Proximity	Forest	Parkland	Group 10+	Group3+	Solitary	15
Role	Minor	Moderate	Important	Significant	Major	15
Climate	Minor	Moderate	Important	Significant	Major	9
			•		Subtotal:	69

matamata

district council

piako

Notability Evaluation

Points	3	9	15	21	27	Score
Feature	Local	District	Regional	National	International	0
Form	Local	District	Regional	National	International	0
Age 100+	Local	District	Regional	National	International	0
Association	Local	District	Regional	National	International	0
Commemoration	Local	District	Regional	National	International	0
Remnant	Local	District	Regional	National	International	0
Relict	Local	District	Regional	National	International	0
Source	Local	District	Regional	National	International	0
Rarity	Local	District	Regional	National	International	0
Endangered	Local	District	Regional	National	International	0
					Subtotal:	0

Total Points

26

28

138

Notability Comments:

Note: Only trees with particular values are awarded points under the notability evaluation criteria.

General Comments


.

- Height (in metres):
- Canopy Spread (in metres):
- GBH (Girth at Breast Height in metres): 4.27





Picture Reference: 263b



Tree Evaluation Score Sheet

Existing Tree Number:	263
Name of Tree:	Platanus hispanica (Plane)
Property Address:	Station Road, Matamata
Legal Description:	Part Lot 3 DP 15176
Assessment:	3225
Parcel:	15809

Condition Evaluation

Points	3	9	15	21	27	Score
Form	Poor	Moderate	Good	Very good	Specimen	15
Occurrence	Predominant	Common	Infrequent	Rare	Very Rare	9
Vigour/Vitality	Poor	Some	Good	Very good	Excellent	15
Function	Minor	Useful	Important	Significant	Major	9
Age (years)	10+	20+	40+	80+	100+	21
					Subtotal:	69

Amenity Evaluation

Points	3	9	15	21	27	Score
Stature (m)	3 to 8	9 to 14	15 to 20	21 to 26	27+	27
Visibility (km)	0.5	1	2	4	8	3
Proximity	Forest	Parkland	Group 10+	Group3+	Solitary	15
Role	Minor	Moderate	Important	Significant	Major	15
Climate	Minor	Moderate	Important	Significant	Major	9
			•		Subtotal:	69

Subtotal:

Notability Evaluation

Points	3	9	15	21	27	Score
Feature	Local	District	Regional	National	International	0
Form	Local	District	Regional	National	International	0
Age 100+	Local	District	Regional	National	International	0
Association	Local	District	Regional	National	International	0
Commemoration	Local	District	Regional	National	International	0
Remnant	Local	District	Regional	National	International	0
Relict	Local	District	Regional	National	International	0
Source	Local	District	Regional	National	International	0
Rarity	Local	District	Regional	National	International	0
Endangered	Local	District	Regional	National	International	0
					Subtotal:	0

Total Points

25.5

138

matamata

district council

piako

Notability Comments:


Note: Only trees with particular values are awarded points under the notability evaluation criteria.

General Comments

- Height (in metres):
- Canopy Spread (in metres): 27 .
- GBH (Girth at Breast Height in metres): 3.64 •



Picture Reference: 263c



Tree Evaluation Score Sheet

Existing Tree Number:	263
Name of Tree: Property Address: Legal Description: Assessment: Parcel:	Platanus hispanica (Plane) Station Road, Matamata Part Lot 3 DP 15176 3225 15809
raiuti.	13009

Condition Evaluation

Points	3	9	15	21	27	Score
Form	Poor	Moderate	Good	Very good	Specimen	15
Occurrence	Predominant	Common	Infrequent	Rare	Very Rare	9
Vigour/Vitality	Poor	Some	Good	Very good	Excellent	15
Function	Minor	Useful	Important	Significant	Major	9
Age (years)	10+	20+	40+	80+	100+	21
					Subtotal:	69

Amenity Evaluation

Points	3	9	15	21	27	Score
Stature (m)	3 to 8	9 to 14	15 to 20	21 to 26	27+	27
Visibility (km)	0.5	1	2	4	8	3
Proximity	Forest	Parkland	Group 10+	Group3+	Solitary	15
Role	Minor	Moderate	Important	Significant	Major	15
Climate	Minor	Moderate	Important	Significant	Major	9
			•		Subtotal:	69

Notability Evaluation

Points	3	9	15	21	27	Score
Feature	Local	District	Regional	National	International	0
Form	Local	District	Regional	National	International	0
Age 100+	Local	District	Regional	National	International	0
Association	Local	District	Regional	National	International	0
Commemoration	Local	District	Regional	National	International	0
Remnant	Local	District	Regional	National	International	0
Relict	Local	District	Regional	National	International	0
Source	Local	District	Regional	National	International	0
Rarity	Local	District	Regional	National	International	0
Endangered	Local	District	Regional	National	International	0
					Subtotal:	0

Total Points

24.6

138

Notability Comments:

Note: Only trees with particular values are awarded points under the notability evaluation criteria.

General Comments


.

- Height (in metres):
- Canopy Spread (in metres): 28
- GBH (Girth at Breast Height in metres): 3.4 •





Picture Reference: 263d



Tree Evaluation Score Sheet

Existing Tree Number:	263
Name of Tree:	Platanus hispanica (Plane)
Property Address:	Station Road, Matamata
Legal Description:	Part Lot 3 DP 15176
Assessment:	3225
Parcel:	15809

Condition Evaluation

Points	3	9	15	21	27	Score
Form	Poor	Moderate	Good	Very good	Specimen	15
Occurrence	Predominant	Common	Infrequent	Rare	Very Rare	9
Vigour/Vitality	Poor	Some	Good	Very good	Excellent	15
Function	Minor	Useful	Important	Significant	Major	9
Age (years)	10+	20+	40+	80+	100+	21
					Subtotal:	69

Amenity Evaluation

Points	3	9	15	21	27	Score
Stature (m)	3 to 8	9 to 14	15 to 20	21 to 26	27+	27
Visibility (km)	0.5	1	2	4	8	3
Proximity	Forest	Parkland	Group 10+	Group3+	Solitary	15
Role	Minor	Moderate	Important	Significant	Major	15
Climate	Minor	Moderate	Important	Significant	Major	9
			•		Subtotal:	69

Subtotal:

Notability Evaluation

Points	3	9	15	21	27	Score
Feature	Local	District	Regional	National	International	0
Form	Local	District	Regional	National	International	0
Age 100+	Local	District	Regional	National	International	0
Association	Local	District	Regional	National	International	0
Commemoration	Local	District	Regional	National	International	0
Remnant	Local	District	Regional	National	International	0
Relict	Local	District	Regional	National	International	0
Source	Local	District	Regional	National	International	0
Rarity	Local	District	Regional	National	International	0
Endangered	Local	District	Regional	National	International	0
					Subtotal:	0

Total Points

28.6

138

matamata

district council

piako

Notability Comments:


Note: Only trees with particular values are awarded points under the notability evaluation criteria.

General Comments

- Height (in metres):
- Canopy Spread (in metres): 29 .
- GBH (Girth at Breast Height in metres): 4.88



Picture Reference: 263f



Tree Evaluation Score Sheet

Existing Tree Number:	263
Name of Tree:	Platanus hispanica (Plane)
Property Address:	Station Road, Matamata
Legal Description:	Part Lot 3 DP 15176
Assessment:	3225
Parcel:	15809

Condition Evaluation

Points	3	9	15	21	27	Score
Form	Poor	Moderate	Good	Very good	Specimen	15
Occurrence	Predominant	Common	Infrequent	Rare	Very Rare	9
Vigour/Vitality	Poor	Some	Good	Very good	Excellent	15
Function	Minor	Useful	Important	Significant	Major	9
Age (years)	10+	20+	40+	80+	100+	21
					Subtotal:	69

Amenity Evaluation

Points	3	9	15	21	27	Score
Stature (m)	3 to 8	9 to 14	15 to 20	21 to 26	27+	27
Visibility (km)	0.5	1	2	4	8	3
Proximity	Forest	Parkland	Group 10+	Group3+	Solitary	15
Role	Minor	Moderate	Important	Significant	Major	15
Climate	Minor	Moderate	Important	Significant	Major	9
			•		Subtotal:	69

Subtotal:

Notability Evaluation

Points	3	9	15	21	27	Score
Feature	Local	District	Regional	National	International	0
Form	Local	District	Regional	National	International	0
Age 100+	Local	District	Regional	National	International	0
Association	Local	District	Regional	National	International	0
Commemoration	Local	District	Regional	National	International	0
Remnant	Local	District	Regional	National	International	0
Relict	Local	District	Regional	National	International	0
Source	Local	District	Regional	National	International	0
Rarity	Local	District	Regional	National	International	0
Endangered	Local	District	Regional	National	International	0
					Subtotal:	0

Total Points

28.3

138

Notability Comments:


Note: Only trees with particular values are awarded points under the notability evaluation criteria.

General Comments

- Height (in metres):
- Canopy Spread (in metres): 28 .
- GBH (Girth at Breast Height in metres): 4.37 •



Picture Reference: 263g



Tree Evaluation Score Sheet

Existing Tree Number:	263
Name of Tree:	Platanus hispanica (Plane)
Property Address:	Station Road, Matamata
Legal Description:	Part Lot 3 DP 15176
Assessment:	3225
Parcel:	15809

Condition Evaluation

Points	3	9	15	21	27	Score
Form	Poor	Moderate	Good	Very good	Specimen	15
Occurrence	Predominant	Common	Infrequent	Rare	Very Rare	9
Vigour/Vitality	Poor	Some	Good	Very good	Excellent	15
Function	Minor	Useful	Important	Significant	Major	9
Age (years)	10+	20+	40+	80+	100+	21
					Subtotal:	69

Amenity Evaluation

Points	3	9	15	21	27	Score
Stature (m)	3 to 8	9 to 14	15 to 20	21 to 26	27+	27
Visibility (km)	0.5	1	2	4	8	3
Proximity	Forest	Parkland	Group 10+	Group3+	Solitary	15
Role	Minor	Moderate	Important	Significant	Major	15
Climate	Minor	Moderate	Important	Significant	Major	9
	•	•			Subtotal:	69

Subtotal:

Notability Evaluation

Points	3	9	15	21	27	Score
Feature	Local	District	Regional	National	International	0
Form	Local	District	Regional	National	International	0
Age 100+	Local	District	Regional	National	International	0
Association	Local	District	Regional	National	International	0
Commemoration	Local	District	Regional	National	International	0
Remnant	Local	District	Regional	National	International	0
Relict	Local	District	Regional	National	International	0
Source	Local	District	Regional	National	International	0
Rarity	Local	District	Regional	National	International	0
Endangered	Local	District	Regional	National	International	0
					Subtotal:	0

Total Points

28

28

138

Notability Comments:

Note: Only trees with particular values are awarded points under the notability evaluation criteria.

General Comments

- Height (in metres):
- Canopy Spread (in metres): .
- GBH (Girth at Breast Height in metres): 4.35 •





Picture Reference: 263h



Tree Evaluation Score Sheet

Existing Tree Number: 26	33
Property Address:StLegal Description:PaAssessment:32	atanus hispanica (Plane) ation Road, Matamata art Lot 3 DP 15176 225 5809

Condition Evaluation

Points	3	9	15	21	27	Score
Form	Poor	Moderate	Good	Very good	Specimen	15
Occurrence	Predominant	Common	Infrequent	Rare	Very Rare	9
Vigour/Vitality	Poor	Some	Good	Very good	Excellent	15
Function	Minor	Useful	Important	Significant	Major	9
Age (years)	10+	20+	40+	80+	100+	21
					Subtotal:	69

Amenity Evaluation

Points	3	9	15	21	27	Score
Stature (m)	3 to 8	9 to 14	15 to 20	21 to 26	27+	27
Visibility (km)	0.5	1	2	4	8	3
Proximity	Forest	Parkland	Group 10+	Group3+	Solitary	15
Role	Minor	Moderate	Important	Significant	Major	15
Climate	Minor	Moderate	Important	Significant	Major	9
	•			•	Subtotal:	69

matamata

district council

piako

Notability Evaluation

Points	3	9	15	21	27	Score
Feature	Local	District	Regional	National	International	0
Form	Local	District	Regional	National	International	0
Age 100+	Local	District	Regional	National	International	0
Association	Local	District	Regional	National	International	0
Commemoration	Local	District	Regional	National	International	0
Remnant	Local	District	Regional	National	International	0
Relict	Local	District	Regional	National	International	0
Source	Local	District	Regional	National	International	0
Rarity	Local	District	Regional	National	International	0
Endangered	Local	District	Regional	National	International	0
					Subtotal:	0

Total Points

31

138

Notability Comments:

Note: Only trees with particular values are awarded points under the notability evaluation criteria.

General Comments

- Height (in metres):
- Canopy Spread (in metres): 30 .
- GBH (Girth at Breast Height in metres): 4.1 •



Picture Reference: 263i



Tree Evaluation Score Sheet

Existing Tree Number:	183 Ma
Name of Tree:	Fagus sylvatica purperea (Copper Beech)
Property Address:	2 Burwood Road, Matamata
Legal Description:	Lot 2 DP 31194
Assessment:	2450
Parcel:	15034

Condition Evaluation

Points	3	9	15	21	27	Score
Form	Poor	Moderate	Good	Very good	Specimen	15
Occurrence	Predominant	Common	Infrequent	Rare	Very Rare	15
Vigour/Vitality	Poor	Some	Good	Very good	Excellent	15
Function	Minor	Useful	Important	Significant	Major	9
Age (years)	10+	20+	40+	80+	100+	15
					Subtotal:	69

Amenity Evaluation

Points	3	9	15	21	27	Score
Stature (m)	3 to 8	9 to 14	15 to 20	21 to 26	27+	21
Visibility (km)	0.5	1	2	4	8	3
Proximity	Forest	Parkland	Group 10+	Group3+	Solitary	21
Role	Minor	Moderate	Important	Significant	Major	15
Climate	Minor	Moderate	Important	Significant	Major	9
					Subtotal:	69

Notability Evaluation

Points	3	9	15	21	27	Score
Feature	Local	District	Regional	National	International	0
Form	Local	District	Regional	National	International	0
Age 100+	Local	District	Regional	National	International	0
Association	Local	District	Regional	National	International	0
Commemoration	Local	District	Regional	National	International	0
Remnant	Local	District	Regional	National	International	0
Relict	Local	District	Regional	National	International	0
Source	Local	District	Regional	National	International	0
Rarity	Local	District	Regional	National	International	0
Endangered	Local	District	Regional	National	International	0
					Subtotal:	0

Total Points

138

Notability Comments:

Note: Only trees with particular values are awarded points under the notability evaluation criteria.


General Comments

- Height (in metres): 20.24
- Canopy Spread (in metres): 21 .
- GBH (Girth at Breast Height in metres): 4.59





Picture Reference: 183



Tree Evaluation Score Sheet

Existing Tree Number:	184 Ma
Name of Tree:	Podocarpus totara (Totara)
Property Address:	6 Meura Street, mMatamata
Legal Description:	Blk: X Twn: MATAMATA
Assessment:	3033
Parcel:	30891

Condition Evaluation

Points	3	9	15	21	27	Score
Form	Poor	Moderate	Good	Very good	Specimen	9
Occurrence	Predominant	Common	Infrequent	Rare	Very Rare	9
Vigour/Vitality	Poor	Some	Good	Very good	Excellent	15
Function	Minor	Useful	Important	Significant	Major	9
Age (years)	10+	20+	40+	80+	100+	21
					Subtotal:	63

Amenity Evaluation

Points	3	9	15	21	27	Score
Stature (m)	3 to 8	9 to 14	15 to 20	21 to 26	27+	15
Visibility (km)	0.5	1	2	4	8	3
Proximity	Forest	Parkland	Group 10+	Group3+	Solitary	15
Role	Minor	Moderate	Important	Significant	Major	3
Climate	Minor	Moderate	Important	Significant	Major	9
					Subtotal:	45

Subtotal:

Notability Evaluation

Points	3	9	15	21	27	Score
Feature	Local	District	Regional	National	International	0
Form	Local	District	Regional	National	International	0
Age 100+	Local	District	Regional	National	International	0
Association	Local	District	Regional	National	International	0
Commemoration	Local	District	Regional	National	International	0
Remnant	Local	District	Regional	National	International	0
Relict	Local	District	Regional	National	International	0
Source	Local	District	Regional	National	International	0
Rarity	Local	District	Regional	National	International	0
Endangered	Local	District	Regional	National	International	0
					Subtotal:	0

Total Points

19.5

108

Notability Comments:

Note: Only trees with particular values are awarded points under the notability evaluation criteria.


General Comments

- Height (in metres):
- Canopy Spread (in metres): 17 •
- GBH (Girth at Breast Height in metres): 3.12 •





Picture Reference: 184b



Tree Evaluation Score Sheet

Liriodendron tulipifra (Tulip Tree)
6 Meura Street, m Matamata
Blk: XXI Twn: MATAMATA
3033
30892

184 Ma

Condition Evaluation

Existing Tree Number:

Points	3	9	15	21	27	Score
Form	Poor	Moderate	Good	Very good	Specimen	9
Occurrence	Predominant	Common	Infrequent	Rare	Very Rare	9
Vigour/Vitality	Poor	Some	Good	Very good	Excellent	15
Function	Minor	Useful	Important	Significant	Major	9
Age (years)	10+	20+	40+	80+	100+	21
					Subtotal:	63

Amenity Evaluation

Points	3	9	15	21	27	Score
Stature (m)	3 to 8	9 to 14	15 to 20	21 to 26	27+	27
Visibility (km)	0.5	1	2	4	8	3
Proximity	Forest	Parkland	Group 10+	Group3+	Solitary	15
Role	Minor	Moderate	Important	Significant	Major	15
Climate	Minor	Moderate	Important	Significant	Major	3
	•		•	•	Subtotal:	63

Subtotal:

Notability Evaluation

Points	3	9	15	21	27	Score
Feature	Local	District	Regional	National	International	0
Form	Local	District	Regional	National	International	0
Age 100+	Local	District	Regional	National	International	0
Association	Local	District	Regional	National	International	0
Commemoration	Local	District	Regional	National	International	0
Remnant	Local	District	Regional	National	International	0
Relict	Local	District	Regional	National	International	0
Source	Local	District	Regional	National	International	0
Rarity	Local	District	Regional	National	International	0
Endangered	Local	District	Regional	National	International	0
					Subtotal:	0

Total Points

27.3

126

Notability Comments:

Note: Only trees with particular values are awarded points under the notability evaluation criteria.


General Comments

- Height (in metres):
- Canopy Spread (in metres): 27 •
- GBH (Girth at Breast Height in metres): 3.43 •





Picture Reference: 184h



Tree Evaluation Score Sheet

Existing Tree Number:	184 Ma
Name of Tree:	Platanus hispanica (Planes)
Property Address:	6 Meura Street, mMatamata
Legal Description:	Blk: X Twn: MATAMATA
Assessment:	3033
Parcel:	30891

Condition Evaluation

Points	3	9	15	21	27	Score
Form	Poor	Moderate	Good	Very good	Specimen	15
Occurrence	Predominant	Common	Infrequent	Rare	Very Rare	9
Vigour/Vitality	Poor	Some	Good	Very good	Excellent	15
Function	Minor	Useful	Important	Significant	Major	9
Age (years)	10+	20+	40+	80+	100+	21
					Subtotal:	69

Amenity Evaluation

Points	3	9	15	21	27	Score
Stature (m)	3 to 8	9 to 14	15 to 20	21 to 26	27+	27
Visibility (km)	0.5	1	2	4	8	3
Proximity	Forest	Parkland	Group 10+	Group3+	Solitary	15
Role	Minor	Moderate	Important	Significant	Major	15
Climate	Minor	Moderate	Important	Significant	Major	3
		•	•	•	Subtotal:	63

Notability Evaluation

Points	3	9	15	21	27	Score
Feature	Local	District	Regional	National	International	0
Form	Local	District	Regional	National	International	0
Age 100+	Local	District	Regional	National	International	0
Association	Local	District	Regional	National	International	0
Commemoration	Local	District	Regional	National	International	0
Remnant	Local	District	Regional	National	International	0
Relict	Local	District	Regional	National	International	0
Source	Local	District	Regional	National	International	0
Rarity	Local	District	Regional	National	International	0
Endangered	Local	District	Regional	National	International	0
					Subtotal:	0

Total Points

132

Notability Comments:

Note: Only trees with particular values are awarded points under the notability evaluation criteria.


General Comments

- Height (in metres): 26.58
- Canopy Spread (in metres): 32
- GBH (Girth at Breast Height in metres): 4.73





Picture Reference: 184c



Tree Evaluation Score Sheet

Existing Tree Number:	184 Ma
Name of Tree:	Platanus hispanica (Planes)
Property Address:	6 Meura Street, m Matamata
Legal Description:	Blk: X Twn: MATAMATA
Assessment:	3033
Parcel:	30891

Condition Evaluation

Points	3	9	15	21	27	Score
Form	Poor	Moderate	Good	Very good	Specimen	15
Occurrence	Predominant	Common	Infrequent	Rare	Very Rare	9
Vigour/Vitality	Poor	Some	Good	Very good	Excellent	15
Function	Minor	Useful	Important	Significant	Major	9
Age (years)	10+	20+	40+	80+	100+	21
					Subtotal:	69

Amenity Evaluation

Points	3	9	15	21	27	Score
Stature (m)	3 to 8	9 to 14	15 to 20	21 to 26	27+	27
Visibility (km)	0.5	1	2	4	8	3
Proximity	Forest	Parkland	Group 10+	Group3+	Solitary	15
Role	Minor	Moderate	Important	Significant	Major	15
Climate	Minor	Moderate	Important	Significant	Major	3
		•	•	•	Subtotal:	63

Notability Evaluation

Points	3	9	15	21	27	Score
Feature	Local	District	Regional	National	International	0
Form	Local	District	Regional	National	International	0
Age 100+	Local	District	Regional	National	International	0
Association	Local	District	Regional	National	International	0
Commemoration	Local	District	Regional	National	International	0
Remnant	Local	District	Regional	National	International	0
Relict	Local	District	Regional	National	International	0
Source	Local	District	Regional	National	International	0
Rarity	Local	District	Regional	National	International	0
Endangered	Local	District	Regional	National	International	0
					Subtotal:	0

Total Points

29.3

132

Notability Comments:

Note: Only trees with particular values are awarded points under the notability evaluation criteria.

General Comments

•

- Height (in metres):
- Canopy Spread (in metres): 28
- GBH (Girth at Breast Height in metres): 3.3





Picture Reference: 184d



Tree Evaluation Score Sheet

Existing Tree Number:	184 Ma
Name of Tree:	Platanus hispanica (Planes)
Property Address:	6 Meura Street, m Matamata
Legal Description:	Blk: X Twn: MATAMATA
Assessment:	3033
Parcel:	30891

Condition Evaluation

Points	3	9	15	21	27	Score
Form	Poor	Moderate	Good	Very good	Specimen	15
Occurrence	Predominant	Common	Infrequent	Rare	Very Rare	9
Vigour/Vitality	Poor	Some	Good	Very good	Excellent	15
Function	Minor	Useful	Important	Significant	Major	9
Age (years)	10+	20+	40+	80+	100+	21
					Subtotal:	69

Amenity Evaluation

Points	3	9	15	21	27	Score
Stature (m)	3 to 8	9 to 14	15 to 20	21 to 26	27+	27
Visibility (km)	0.5	1	2	4	8	3
Proximity	Forest	Parkland	Group 10+	Group3+	Solitary	15
Role	Minor	Moderate	Important	Significant	Major	15
Climate	Minor	Moderate	Important	Significant	Major	3
	•		•	•	Subtotal:	63

Subtotal:

Notability Evaluation

Points	3	9	15	21	27	Score
Feature	Local	District	Regional	National	International	0
Form	Local	District	Regional	National	International	0
Age 100+	Local	District	Regional	National	International	0
Association	Local	District	Regional	National	International	0
Commemoration	Local	District	Regional	National	International	0
Remnant	Local	District	Regional	National	International	0
Relict	Local	District	Regional	National	International	0
Source	Local	District	Regional	National	International	0
Rarity	Local	District	Regional	National	International	0
Endangered	Local	District	Regional	National	International	0
					Subtotal:	0

Total Points

29.2

132

Notability Comments:

Note: Only trees with particular values are awarded points under the notability evaluation criteria.


General Comments

- Height (in metres):
- Canopy Spread (in metres): 27.5 •
- GBH (Girth at Breast Height in metres): 3.6 •





Picture Reference: 184e



Tree Evaluation Score Sheet

Existing Tree Number:	184 Ma
Name of Tree:	Platanus hispanica (Planes)
Property Address:	6 Meura Street, mMatamata
Legal Description:	Blk: XXI Twn: MATAMATA
Assessment:	3033
Parcel:	30892

Condition Evaluation

Points	3	9	15	21	27	Score
Form	Poor	Moderate	Good	Very good	Specimen	15
Occurrence	Predominant	Common	Infrequent	Rare	Very Rare	9
Vigour/Vitality	Poor	Some	Good	Very good	Excellent	15
Function	Minor	Useful	Important	Significant	Major	9
Age (years)	10+	20+	40+	80+	100+	21
					Subtotal:	69

Amenity Evaluation

Points	3	9	15	21	27	Score
Stature (m)	3 to 8	9 to 14	15 to 20	21 to 26	27+	27
Visibility (km)	0.5	1	2	4	8	3
Proximity	Forest	Parkland	Group 10+	Group3+	Solitary	15
Role	Minor	Moderate	Important	Significant	Major	15
Climate	Minor	Moderate	Important	Significant	Major	3
		•	•	•	Subtotal:	63

Notability Evaluation

Points	3	9	15	21	27	Score
Feature	Local	District	Regional	National	International	0
Form	Local	District	Regional	National	International	0
Age 100+	Local	District	Regional	National	International	0
Association	Local	District	Regional	National	International	0
Commemoration	Local	District	Regional	National	International	0
Remnant	Local	District	Regional	National	International	0
Relict	Local	District	Regional	National	International	0
Source	Local	District	Regional	National	International	0
Rarity	Local	District	Regional	National	International	0
Endangered	Local	District	Regional	National	International	0
					Subtotal:	0

Total Points

132

Notability Comments:

Note: Only trees with particular values are awarded points under the notability evaluation criteria.

General Comments

•

- Height (in metres): 25.74
 - Canopy Spread (in metres): 32
- GBH (Girth at Breast Height in metres): 4.54





Picture Reference: 184f





Tree Evaluation Score Sheet

Liriodendron tulipifra (Tulip Tree)
6 Meura Street, m Matamata
Blk: XXI Twn: MATAMATA
3033
30892

184 Ma

Condition Evaluation

Existing Tree Number:

Points	3	9	15	21	27	Score
Form	Poor	Moderate	Good	Very good	Specimen	15
Occurrence	Predominant	Common	Infrequent	Rare	Very Rare	9
Vigour/Vitality	Poor	Some	Good	Very good	Excellent	15
Function	Minor	Useful	Important	Significant	Major	9
Age (years)	10+	20+	40+	80+	100+	21
					Subtotal:	69

Amenity Evaluation

Points	3	9	15	21	27	Score
Stature (m)	3 to 8	9 to 14	15 to 20	21 to 26	27+	27
Visibility (km)	0.5	1	2	4	8	3
Proximity	Forest	Parkland	Group 10+	Group3+	Solitary	15
Role	Minor	Moderate	Important	Significant	Major	15
Climate	Minor	Moderate	Important	Significant	Major	3
			•	•	Subtotal:	63

Notability Evaluation

Points	3	9	15	21	27	Score
Feature	Local	District	Regional	National	International	0
Form	Local	District	Regional	National	International	0
Age 100+	Local	District	Regional	National	International	0
Association	Local	District	Regional	National	International	0
Commemoration	Local	District	Regional	National	International	0
Remnant	Local	District	Regional	National	International	0
Relict	Local	District	Regional	National	International	0
Source	Local	District	Regional	National	International	0
Rarity	Local	District	Regional	National	International	0
Endangered	Local	District	Regional	National	International	0
					Subtotal:	0

Total Points

132

matamata

district council

piako

Notability Comments:

Note: Only trees with particular values are awarded points under the notability evaluation criteria.

General Comments

- Height (in metres): 30.79
- Canopy Spread (in metres): 23.6 •
- GBH (Girth at Breast Height in metres): 5.39 •



Picture Reference: 184g



Tree Evaluation Score Sheet

184 Ma

6	
Name of Tree:	Dacrydium cupressinum (Rimu)
Property Address:	6 Meura Street, mMatamata
Legal Description:	Blk: X Twn: MATAMATA
Assessment:	3033
Parcel:	30891

Condition Evaluation

Existing Tree Number:

Points	3	9	15	21	27	Score
Form	Poor	Moderate	Good	Very good	Specimen	15
Occurrence	Predominant	Common	Infrequent	Rare	Very Rare	15
Vigour/Vitality	Poor	Some	Good	Very good	Excellent	21
Function	Minor	Useful	Important	Significant	Major	9
Age (years)	10+	20+	40+	80+	100+	15
					Subtotal:	75

Amenity Evaluation

Points	3	9	15	21	27	Score
Stature (m)	3 to 8	9 to 14	15 to 20	21 to 26	27+	21
Visibility (km)	0.5	1	2	4	8	3
Proximity	Forest	Parkland	Group 10+	Group3+	Solitary	15
Role	Minor	Moderate	Important	Significant	Major	15
Climate	Minor	Moderate	Important	Significant	Major	3
	÷		·	•	Subtotal:	57

Notability Evaluation

Points	3	9	15	21	27	Score
Feature	Local	District	Regional	National	International	0
Form	Local	District	Regional	National	International	0
Age 100+	Local	District	Regional	National	International	0
Association	Local	District	Regional	National	International	0
Commemoration	Local	District	Regional	National	International	0
Remnant	Local	District	Regional	National	International	0
Relict	Local	District	Regional	National	International	0
Source	Local	District	Regional	National	International	0
Rarity	Local	District	Regional	National	International	0
Endangered	Local	District	Regional	National	International	0
					Subtotal:	0

Total Points

132

Notability Comments:

Note: Only trees with particular values are awarded points under the notability evaluation criteria.

General Comments

•

•

- Height (in metres): Canopy Spread (in metres):
- 21.4 11
- GBH (Girth at Breast Height in metres): 3.1 @ 1m •





ISO 9001

Picture Reference: 184i



Tree Evaluation Score Sheet

184 Ma

-	
Name of Tree:	Quercus robur (Oak)
Property Address:	6 Meura Street, mMatamata
Legal Description:	Blk: X Twn: MATAMATA
Assessment:	3033
Parcel:	30891

Condition Evaluation

Existing Tree Number:

Points	3	9	15	21	27	Score
Form	Poor	Moderate	Good	Very good	Specimen	15
Occurrence	Predominant	Common	Infrequent	Rare	Very Rare	9
Vigour/Vitality	Poor	Some	Good	Very good	Excellent	15
Function	Minor	Useful	Important	Significant	Major	15
Age (years)	10+	20+	40+	80+	100+	21
					Subtotal:	75

Amenity Evaluation

Points	3	9	15	21	27	Score
Stature (m)	3 to 8	9 to 14	15 to 20	21 to 26	27+	27
Visibility (km)	0.5	1	2	4	8	3
Proximity	Forest	Parkland	Group 10+	Group3+	Solitary	15
Role	Minor	Moderate	Important	Significant	Major	15
Climate	Minor	Moderate	Important	Significant	Major	9
	•	•			Subtotal:	69

Subtotal:

Notability Evaluation

Points	3	9	15	21	27	Score
Feature	Local	District	Regional	National	International	0
Form	Local	District	Regional	National	International	0
Age 100+	Local	District	Regional	National	International	0
Association	Local	District	Regional	National	International	0
Commemoration	Local	District	Regional	National	International	0
Remnant	Local	District	Regional	National	International	0
Relict	Local	District	Regional	National	International	0
Source	Local	District	Regional	National	International	0
Rarity	Local	District	Regional	National	International	0
Endangered	Local	District	Regional	National	International	0
					Subtotal:	0

Total Points

21.2

144

Notability Comments:

Note: Only trees with particular values are awarded points under the notability evaluation criteria.

General Comments

- Height (in metres):
- Canopy Spread (in metres): 30 •
- GBH (Girth at Breast Height in metres): 4.47 •





Picture Reference: 184a



Tree Evaluation Score Sheet

87,87A

5	,
Name of Tree:	Liriodendron tulipifra (Tulip)
Property Address:	Mowbray Road, Waharoa
Legal Description:	Sec 10 Blk: X Twn: WAHAROA
Assessment:	26183
Parcel:	30629

Condition Evaluation

Existing Tree Number:

Points	3	9	15	21	27	Score
Form	Poor	Moderate	Good	Very good	Specimen	15
Occurrence	Predominant	Common	Infrequent	Rare	Very Rare	9
Vigour/Vitality	Poor	Some	Good	Very good	Excellent	15
Function	Minor	Useful	Important	Significant	Major	9
Age (years)	10+	20+	40+	80+	100+	21
					Subtotal:	69

Amenity Evaluation

Points	3	9	15	21	27	Score
Stature (m)	3 to 8	9 to 14	15 to 20	21 to 26	27+	27
Visibility (km)	0.5	1	2	4	8	9
Proximity	Forest	Parkland	Group 10+	Group3+	Solitary	21
Role	Minor	Moderate	Important	Significant	Major	15
Climate	Minor	Moderate	Important	Significant	Major	9
					Subtotal:	81

Notability Evaluation

Points	3	9	15	21	27	Score
Feature	Local	District	Regional	National	International	3
Form	Local	District	Regional	National	International	0
Age 100+	Local	District	Regional	National	International	0
Association	Local	District	Regional	National	International	0
Commemoration	Local	District	Regional	National	International	0
Remnant	Local	District	Regional	National	International	0
Relict	Local	District	Regional	National	International	0
Source	Local	District	Regional	National	International	0
Rarity	Local	District	Regional	National	International	0
Endangered	Local	District	Regional	National	International	0
					Subtotal:	3

Total Points

33.6

153

Notability Comments:

Note: Only trees with particular values are awarded points under the notability evaluation criteria.

General Comments


•

- Height (in metres):
- Canopy Spread (in metres): 32
- GBH (Girth at Breast Height in metres): 6.9 •





Picture Reference: 87a



Tree Evaluation Score Sheet

Existing Tree Number:	87,87A
Name of Tree:	Ulmus procera (Elm)
Property Address:	Mowbray Road, Waharoa
Legal Description:	Sec 10 Blk: X Twn: WAHAROA
Assessment:	26183
Parcel:	30629

Condition Evaluation

Points	3	9	15	21	27	Score
Form	Poor	Moderate	Good	Very good	Specimen	15
Occurrence	Predominant	Common	Infrequent	Rare	Very Rare	9
Vigour/Vitality	Poor	Some	Good	Very good	Excellent	15
Function	Minor	Useful	Important	Significant	Major	9
Age (years)	10+	20+	40+	80+	100+	21
					Subtotal:	69

Amenity Evaluation

Points	3	9	15	21	27	Score
Stature (m)	3 to 8	9 to 14	15 to 20	21 to 26	27+	27
Visibility (km)	0.5	1	2	4	8	9
Proximity	Forest	Parkland	Group 10+	Group3+	Solitary	21
Role	Minor	Moderate	Important	Significant	Major	15
Climate	Minor	Moderate	Important	Significant	Major	9
					Subtotal:	81

Subtotal:

Notability Evaluation

Points	3	9	15	21	27	Score
Feature	Local	District	Regional	National	International	3
Form	Local	District	Regional	National	International	0
Age 100+	Local	District	Regional	National	International	0
Association	Local	District	Regional	National	International	0
Commemoration	Local	District	Regional	National	International	0
Remnant	Local	District	Regional	National	International	0
Relict	Local	District	Regional	National	International	0
Source	Local	District	Regional	National	International	0
Rarity	Local	District	Regional	National	International	0
Endangered	Local	District	Regional	National	International	0
					Subtotal:	3

Total Points

33.3

153

matamata

district council

piako

Notability Comments:


Note: Only trees with particular values are awarded points under the notability evaluation criteria.

General Comments

- Height (in metres):
- Canopy Spread (in metres): 21 •
- GBH (Girth at Breast Height in metres): 4.9 •



Picture Reference: 87b



Tree Evaluation Score Sheet

Existing Tree Number:	108
-----------------------	-----



Name of Tree: Quercus robor (English Oak)

Property Address: Legal Description: Assessment: Parcel:

198 Taihoa South Road, RD 3, Matamata Lot 1 DP 14047 1156 13740

IPERSEDED **Condition Evaluation Points** 3 9 15 21 27 Score Form Moderate Good Specimen 15 Poor Very good Occurrence Predominant Common Infrequent Rare Very Rare 9 **Vigour/Vitality** Excellent 15 Poor Some Good Very good Function Minor Useful Important Significant Major 15 20+ Age (years) 10+ 40+ +08 100+ 15 69

Subtotal:

Amenity Evaluation

Points	3	9	15	21	27	Score
Stature (m)	3 to 8	9 to 14	15 to 20	21 to 26	27+	27
Visibility (km)	0.5	1	2	4	8	3
Proximity	Forest	Parkland	Group 10+	Group3+	Solitary	15
Role	Minor	Moderate	Important	Significant	Major	15
Climate	Minor	Moderate	Important	Significant	Major	9
		·	•	·	Subtotal:	69

Subtotal:

Notability Evaluation

Points	3	9	15	21	27	Score
Feature	Local	District	Regional	National	International	0
Form	Local	District	Regional	National	International	15
Age 100+	Local	District	Regional	National	International	0
Association	Local	District	Regional	National	International	0
Commemoration	Local	District	Regional	National	International	0
Remnant	Local	District	Regional	National	International	3
Relict	Local	District	Regional	National	International	0
Source	Local	District	Regional	National	International	0
Rarity	Local	District	Regional	National	International	0
Endangered	Local	District	Regional	National	International	0
					Subtotal:	141

Subtotal:

Total Points

Note: Only trees with particular values are awarded points under the **Notability Comments:** notability evaluation criteria.

The trees form an avenue where the original road was located.

General Comments

- NA Height (in metres): 20
- Canopy Spread (in metres):
- GBH (Girth at Breast Height in metres): 3.19



Picture Reference: 108



Tree Evaluation Score Sheet

Existing Tree Number:	108
Name of Tree:	Quercus robor (English Oak)
Property Address: Legal Description: Assessment: Parcel:	198 Taihoa South Road, RD 3, Matamata Lot 1 DP 14047 1156 13740

Condition Evaluation

Points	3	9	15	21	27	Score
Form	Poor	Moderate	Good	Very good	Specimen	15
Occurrence	Predominant	Common	Infrequent	Rare	Very Rare	9
Vigour/Vitality	Poor	Some	Good	Very good	Excellent	15
Function	Minor	Useful	Important	Significant	Major	15
Age (years)	10+	20+	40+	80+	100+	15
					Subtotal:	69

Amenity Evaluation

Points	3	9	15	21	27	Score
Stature (m)	3 to 8	9 to 14	15 to 20	21 to 26	27+	27
Visibility (km)	0.5	1	2	4	8	3
Proximity	Forest	Parkland	Group 10+	Group3+	Solitary	15
Role	Minor	Moderate	Important	Significant	Major	15
Climate	Minor	Moderate	Important	Significant	Major	9
	•	•	•		Subtotal:	69

Notability Evaluation

Points	3	9	15	21	27	Score
Feature	Local	District	Regional	National	International	0
Form	Local	District	Regional	National	International	0
Age 100+	Local	District	Regional	National	International	0
Association	Local	District	Regional	National	International	0
Commemoration	Local	District	Regional	National	International	0
Remnant	Local	District	Regional	National	International	3
Relict	Local	District	Regional	National	International	0
Source	Local	District	Regional	National	International	0
Rarity	Local	District	Regional	National	International	0
Endangered	Local	District	Regional	National	International	0
					Subtotal:	3

Subtota

Total Points

141

matamata

piako district council

Notability Comments: Note: Only trees with particular values are awarded points under the notability evaluation criteria. The trees form an avenue where the original road was located.

General Comments

- Height (in metres): NA • Canopy Spread (in metres): 20 •
- GBH (Girth at Breast Height in metres): 3.19 •



35 Kenrick Street - PO Box 266 - Te Aroha 3342 - www.mpdc.govt.nz Morrinsville & Te Aroha 07 884 0060 - Matamata 07 881 9050 - Fax 07 884 8865

Picture Reference: 108



Tree Evaluation Score Sheet

Existing Tree Number:	108A
-----------------------	------

Name of Tree: Quercus robur (English Oak)

Property Address: Legal Description: Assessment: Parcel:

366 Taihoa South Road, Matamata Lot 1 DP 370679 38491 SUPERSEDED 38459

Condition Evaluation

Points	3	9	15	21	27	Score
Form	Poor	Moderate	Good	Very good	Specimen	15
Occurrence	Predominant	Common	Infrequent	Rare	Very Rare	9
Vigour/Vitality	Poor	Some	Good	Very good	Excellent	15
Function	Minor	Useful	Important	Significant	Major	15
Age (years)	10+	20+	40+	80+	100+	15
					Subtotal:	69

Amenity Evaluation

Points	3	9	15	21	27	Score
Stature (m)	3 to 8	9 to 14	15 to 20	21 to 26	27+	27
Visibility (km)	0.5	1	2	4	8	3
Proximity	Forest	Parkland	Group 10+	Group3+	Solitary	15
Role	Minor	Moderate	Important	Significant	Major	15
Climate	Minor	Moderate	Important	Significant	Major	9
	·			•	Subtotal:	69

Notability Evaluation

Points	3	9	15	21	27	Score
Feature	Local	District	Regional	National	International	0
Form	Local	District	Regional	National	International	15
Age 100+	Local	District	Regional	National	International	0
Association	Local	District	Regional	National	International	0
Commemoration	Local	District	Regional	National	International	0
Remnant	Local	District	Regional	National	International	3
Relict	Local	District	Regional	National	International	0
Source	Local	District	Regional	National	International	0
Rarity	Local	District	Regional	National	International	0
Endangered	Local	District	Regional	National	International	0
					Subtotal:	141

Total Points

25

20

Note: Only trees with particular values are awarded points under the **Notability Comments:** notability evaluation criteria. The trees form an avenue where the original road was located.

General Comments

- Height (in metres):
- Canopy Spread (in metres): •
 - GBH (Girth at Breast Height in metres): 2.93





Picture Reference: 108a





Tree Evaluation Score Sheet

Existing Tree Number:	108A
Name of Tree:	Quercus robur (English Oak)
Property Address: Legal Description: Assessment: Parcel:	366 Taihoa South Road, Matamata Lot 1 DP 370679 38491 38459

Condition Evaluation

Points	3	9	15	21	27	Score
Form	Poor	Moderate	Good	Very good	Specimen	15
Occurrence	Predominant	Common	Infrequent	Rare	Very Rare	9
Vigour/Vitality	Poor	Some	Good	Very good	Excellent	15
Function	Minor	Useful	Important	Significant	Major	15
Age (years)	10+	20+	40+	80+	100+	15
					Subtotal:	<mark>69</mark>

Amenity Evaluation

Points	3	9	15	21	27	Score
Stature (m)	3 to 8	9 to 14	15 to 20	21 to 26	27+	27
Visibility (km)	0.5	1	2	4	8	3
Proximity	Forest	Parkland	Group 10+	Group3+	Solitary	15
Role	Minor	Moderate	Important	Significant	Major	15
Climate	Minor	Moderate	Important	Significant	Major	9
	•	•	•	•	Subtotal:	69

Notability Evaluation

Points	3	9	15	21	27	Score
Feature	Local	District	Regional	National	International	0
Form	Local	District	Regional	National	International	0
Age 100+	Local	District	Regional	National	International	0
Association	Local	District	Regional	National	International	0
Commemoration	Local	District	Regional	National	International	0
Remnant	Local	District	Regional	National	International	3
Relict	Local	District	Regional	National	International	0
Source	Local	District	Regional	National	International	0
Rarity	Local	District	Regional	National	International	0
Endangered	Local	District	Regional	National	International	0
					Subtotal:	3

Subtotal:

Total Points

141

matamata

district council

piako

Notability Comments: Note: Only trees with particular values are awarded points under the notability evaluation criteria. The trees form an avenue where the original road was located.

General Comments •

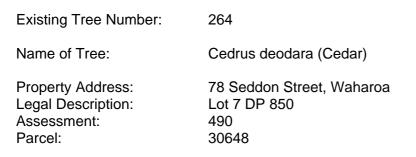
- Height (in metres): 25 20
- Canopy Spread (in metres): •
 - GBH (Girth at Breast Height in metres): 2.93 •



Picture Reference: 108a



Tree Evaluation Score Sheet



Condition Evaluation

Points	3	9	15	21	27	Score
Form	Poor	Moderate	Good	Very good	Specimen	9
Occurrence	Predominant	Common	Infrequent	Rare	Very Rare	9
Vigour/Vitality	Poor	Some	Good	Very good	Excellent	15
Function	Minor	Useful	Important	Significant	Major	9
Age (years)	10+	20+	40+	80+	100+	15
					Subtotal:	57

Amenity Evaluation

Points	3	9	15	21	27	Score
Stature (m)	3 to 8	9 to 14	15 to 20	21 to 26	27+	21
Visibility (km)	0.5	1	2	4	8	9
Proximity	Forest	Parkland	Group 10+	Group3+	Solitary	21
Role	Minor	Moderate	Important	Significant	Major	21
Climate	Minor	Moderate	Important	Significant	Major	9
					Subtotal:	81

Notability Evaluation

Points	3	9	15	21	27	Score
Feature	Local	District	Regional	National	International	3
Form	Local	District	Regional	National	International	0
Age 100+	Local	District	Regional	National	International	0
Association	Local	District	Regional	National	International	0
Commemoration	Local	District	Regional	National	International	0
Remnant	Local	District	Regional	National	International	0
Relict	Local	District	Regional	National	International	0
Source	Local	District	Regional	National	International	0
Rarity	Local	District	Regional	National	International	0
Endangered	Local	District	Regional	National	International	0
					Subtotal:	3

Total Points

23

141

Notability Comments:

Note: Only trees with particular values are awarded points under the notability evaluation criteria.

General Comments

- Height (in metres):Canopy Spread (in metres):
- Canopy Spread (in metres): 26
 GBH (Girth at Breast Height in metres): 3.9







Picture Reference: 264

