# Morrinsville

# **Tree Evaluation Score Sheet**

1

Existing Tree Number:



Name of Tree: Liquidambar styraciflua (Liquidamber) Property Address: Maungakawa Road, RD 4, Morrinsville 3374 Lot 2 DP 404660 Legal Description: Assessment: 41240 41236 Parcel:

# **Condition Evaluation**

Points	3	9	15	21	27	Score
Form	Poor	Moderate	Good	Very good	Specimen	15
Occurrence	Predominant	Common	Infrequent	Rare	Very Rare	9
Vigour/Vitality	Poor	Some	Good	Very good	Excellent	15
Function	Minor	Useful	Important	Significant	Major	9
Age (years)	10+	20+	40+	80+	100+	15
					Subtotal:	<b>63</b>

## **Amenity Evaluation**

Points	3	9	15	21	27	Score
Stature (m)	3 to 8	9 to 14	15 to 20	21 to 26	27+	21
Visibility (km)	0.5	1	2	4	8	9
Proximity	Forest	Parkland	Group 10+	Group3+	Solitary	15
Role	Minor	Moderate	Important	Significant	Major	9
Climate	Minor	Moderate	Important	Significant	Major	3
			•	·	Subtotal:	57

#### **Notability Evaluation**

Points	3	9	15	21	27	Score
Feature	Local	District	Regional	National	International	0
Form	Local	District	Regional	National	International	0
Age 100+	Local	District	Regional	National	International	0
Association	Local	District	Regional	National	International	0
Commemoration	Local	District	Regional	National	International	0
Remnant	Local	District	Regional	National	International	0
Relict	Local	District	Regional	National	International	0
Source	Local	District	Regional	National	International	0
Rarity	Local	District	Regional	National	International	0
Endangered	Local	District	Regional	National	International	0
					Subtotal:	0

**Total Points** 

21

**Notability Comments:** 

Note: Only trees with particular values are awarded points under the notability evaluation criteria.

**General Comments** 

•

- Height (in metres):
- Canopy Spread (in metres): 20
- GBH (Girth at Breast Height in metres): 3.6




120





Picture Reference: 1j



Page 264

2

# **Tree Evaluation Score Sheet**

1

Existing Tree Number:



Name of Tree: Phoenix canariensis (Phoenix Palm) Property Address: Maungakawa Road, RD 4, Morrinsville 3374 Lot 2 DP 404660 Legal Description: Assessment: 41241 41237 Parcel:

## **Condition Evaluation**

Points	3	9	15	21	27	Score
Form	Poor	Moderate	Good	Very good	Specimen	15
Occurrence	Predominant	Common	Infrequent	Rare	Very Rare	15
Vigour/Vitality	Poor	Some	Good	Very good	Excellent	15
Function	Minor	Useful	Important	Significant	Major	9
Age (years)	10+	20+	40+	80+	100+	21
					Subtotal:	75

#### **Amenity Evaluation**

Points	3	9	15	21	27	Score
Stature (m)	3 to 8	9 to 14	15 to 20	21 to 26	27+	15
Visibility (km)	0.5	1	2	4	8	9
Proximity	Forest	Parkland	Group 10+	Group3+	Solitary	15
Role	Minor	Moderate	Important	Significant	Major	9
Climate	Minor	Moderate	Important	Significant	Major	3
	•	·	•		Subtotal:	51

# Subtotal:

#### **Notability Evaluation**

Points	3	9	15	21	27	Score
Feature	Local	District	Regional	National	International	0
Form	Local	District	Regional	National	International	0
Age 100+	Local	District	Regional	National	International	0
Association	Local	District	Regional	National	International	0
Commemoration	Local	District	Regional	National	International	0
Remnant	Local	District	Regional	National	International	0
Relict	Local	District	Regional	National	International	0
Source	Local	District	Regional	National	International	0
Rarity	Local	District	Regional	National	International	0
Endangered	Local	District	Regional	National	International	0
					Subtotal:	0

**Total Points** 

**Notability Comments:** 

Note: Only trees with particular values are awarded points under the notability evaluation criteria.

**General Comments** 

•

- Height (in metres):
  - 18.5 8
- Canopy Spread (in metres): GBH (Girth at Breast Height in metres): 3.7



126





# Picture Reference: 1f



Page 266

2

# **Tree Evaluation Score Sheet**

1

Existing Tree Number:



Name of Tree: Abies alba (Silver Fir) Property Address: Maungakawa Road, RD 4, Morrinsville 3374 Lot 2 DP 404660 Legal Description: Assessment: 41240 41236 Parcel:

# **Condition Evaluation**

Points	3	9	15	21	27	Score
Form	Poor	Moderate	Good	Very good	Specimen	15
Occurrence	Predominant	Common	Infrequent	Rare	Very Rare	15
Vigour/Vitality	Poor	Some	Good	Very good	Excellent	15
Function	Minor	Useful	Important	Significant	Major	9
Age (years)	10+	20+	40+	80+	100+	21
					Subtotal:	75

## **Amenity Evaluation**

Points	3	9	15	21	27	Score
Stature (m)	3 to 8	9 to 14	15 to 20	21 to 26	27+	15
Visibility (km)	0.5	1	2	4	8	9
Proximity	Forest	Parkland	Group 10+	Group3+	Solitary	21
Role	Minor	Moderate	Important	Significant	Major	15
Climate	Minor	Moderate	Important	Significant	Major	3
		•	•	•	Subtotal:	<b>63</b>

## **Notability Evaluation**

Points	3	9	15	21	27	Score
Feature	Local	District	Regional	National	International	0
Form	Local	District	Regional	National	International	0
Age 100+	Local	District	Regional	National	International	0
Association	Local	District	Regional	National	International	0
Commemoration	Local	District	Regional	National	International	0
Remnant	Local	District	Regional	National	International	0
Relict	Local	District	Regional	National	International	0
Source	Local	District	Regional	National	International	0
Rarity	Local	District	Regional	National	International	0
Endangered	Local	District	Regional	National	International	0
					Subtotal:	0

**Total Points** 

19

19

138

**Notability Comments:** 

Note: Only trees with particular values are awarded points under the notability evaluation criteria.

**General Comments** 

•

- Height (in metres):
- Canopy Spread (in metres):
- GBH (Girth at Breast Height in metres): 3.05



Quality ISO 9001

# Picture Reference: 1i



# **Tree Evaluation Score Sheet**

1

Existing Tree Number:



Name of Tree: Castanea sativa (Sweet Chestnut) Property Address: Maungakawa Road, RD 4, Morrinsville 3374 Legal Description: Lot 2 DP 404660 Assessment: 41241 41237 Parcel:

# **Condition Evaluation**

Points	3	9	15	21	27	Score
Form	Poor	Moderate	Good	Very good	Specimen	9
Occurrence	Predominant	Common	Infrequent	Rare	Very Rare	9
Vigour/Vitality	Poor	Some	Good	Very good	Excellent	9
Function	Minor	Useful	Important	Significant	Major	9
Age (years)	10+	20+	40+	80+	100+	27
					Subtotal:	<b>63</b>

## **Amenity Evaluation**

Points	3	9	15	21	27	Score
Stature (m)	3 to 8	9 to 14	15 to 20	21 to 26	27+	21
Visibility (km)	0.5	1	2	4	8	9
Proximity	Forest	Parkland	Group 10+	Group3+	Solitary	15
Role	Minor	Moderate	Important	Significant	Major	15
Climate	Minor	Moderate	Important	Significant	Major	9
		•	•	·	Subtotal:	<b>69</b>

## **Notability Evaluation**

Points	3	9	15	21	27	Score
Feature	Local	District	Regional	National	International	0
Form	Local	District	Regional	National	International	0
Age 100+	Local	District	Regional	National	International	9
Association	Local	District	Regional	National	International	0
Commemoration	Local	District	Regional	National	International	0
Remnant	Local	District	Regional	National	International	0
Relict	Local	District	Regional	National	International	0
Source	Local	District	Regional	National	International	0
Rarity	Local	District	Regional	National	International	0
Endangered	Local	District	Regional	National	International	0
					Subtotal:	9

**Total Points** 

16

21

**Notability Comments:** 

Note: Only trees with particular values are awarded points under the notability evaluation criteria.

**General Comments** 

•

- Height (in metres):
- Canopy Spread (in metres):
- GBH (Girth at Breast Height in metres): 4.35



141





# Picture Reference: 1b



# **Tree Evaluation Score Sheet**

1

Existing Tree Number:



Name of Tree: Sequoia sempervirens (Redwoods) Property Address: Maungakawa Road, RD 4, Morrinsville 3374 Legal Description: Lot 2 DP 404660 Assessment: 41241 41237 Parcel:

# **Condition Evaluation**

Points	3	9	15	21	27	Score
Form	Poor	Moderate	Good	Very good	Specimen	15
Occurrence	Predominant	Common	Infrequent	Rare	Very Rare	15
Vigour/Vitality	Poor	Some	Good	Very good	Excellent	15
Function	Minor	Useful	Important	Significant	Major	9
Age (years)	10+	20+	40+	80+	100+	15
					Subtotal:	<b>69</b>

#### **Amenity Evaluation**

Points	3	9	15	21	27	Score
Stature (m)	3 to 8	9 to 14	15 to 20	21 to 26	27+	27
Visibility (km)	0.5	1	2	4	8	9
Proximity	Forest	Parkland	Group 10+	Group3+	Solitary	15
Role	Minor	Moderate	Important	Significant	Major	15
Climate	Minor	Moderate	Important	Significant	Major	9
		·			Subtotal:	75

## **Notability Evaluation**

Points	3	9	15	21	27	Score
Feature	Local	District	Regional	National	International	0
Form	Local	District	Regional	National	International	0
Age 100+	Local	District	Regional	National	International	0
Association	Local	District	Regional	National	International	0
Commemoration	Local	District	Regional	National	International	0
Remnant	Local	District	Regional	National	International	0
Relict	Local	District	Regional	National	International	0
Source	Local	District	Regional	National	International	0
Rarity	Local	District	Regional	National	International	0
Endangered	Local	District	Regional	National	International	0
					Subtotal:	0

**Total Points** 

39

144

**Notability Comments:** 

Note: Only trees with particular values are awarded points under the notability evaluation criteria.

**General Comments** 


•

- Height (in metres):
- Canopy Spread (in metres): 18
- GBH (Girth at Breast Height in metres): 4.7

Page 271



Picture Reference: 1c



Page 272

2

# **Tree Evaluation Score Sheet**

1

Existing Tree Number:



Name of Tree: Sequoia sempervirens (Redwoods) Property Address: Maungakawa Road, RD 4, Morrinsville 3374 Legal Description: Lot 2 DP 404660 Assessment: 41241 41237 Parcel:

# **Condition Evaluation**

Points	3	9	15	21	27	Score
Form	Poor	Moderate	Good	Very good	Specimen	15
Occurrence	Predominant	Common	Infrequent	Rare	Very Rare	15
Vigour/Vitality	Poor	Some	Good	Very good	Excellent	15
Function	Minor	Useful	Important	Significant	Major	9
Age (years)	10+	20+	40+	80+	100+	15
					Subtotal:	<b>69</b>

## **Amenity Evaluation**

Points	3	9	15	21	27	Score
Stature (m)	3 to 8	9 to 14	15 to 20	21 to 26	27+	27
Visibility (km)	0.5	1	2	4	8	9
Proximity	Forest	Parkland	Group 10+	Group3+	Solitary	15
Role	Minor	Moderate	Important	Significant	Major	15
Climate	Minor	Moderate	Important	Significant	Major	9
		·			Subtotal:	75

## **Notability Evaluation**

Points	3	9	15	21	27	Score
Feature	Local	District	Regional	National	International	0
Form	Local	District	Regional	National	International	0
Age 100+	Local	District	Regional	National	International	0
Association	Local	District	Regional	National	International	0
Commemoration	Local	District	Regional	National	International	0
Remnant	Local	District	Regional	National	International	0
Relict	Local	District	Regional	National	International	0
Source	Local	District	Regional	National	International	0
Rarity	Local	District	Regional	National	International	0
Endangered	Local	District	Regional	National	International	0
					Subtotal:	0

**Total Points** 

36

144

**Notability Comments:** 

Note: Only trees with particular values are awarded points under the notability evaluation criteria.

**General Comments** 


•

- Height (in metres):
- Canopy Spread (in metres): 16
- GBH (Girth at Breast Height in metres): 5.2



Quality

# Picture Reference: 1d



Page 274

2

# **Tree Evaluation Score Sheet**

1

Existing Tree Number:



Name of Tree: Sequoia sempervirens (Redwoods) Property Address: Maungakawa Road, RD 4, Morrinsville 3374 Legal Description: Lot 2 DP 404660 Assessment: 41241 41237 Parcel:

# **Condition Evaluation**

Points	3	9	15	21	27	Score
Form	Poor	Moderate	Good	Very good	Specimen	15
Occurrence	Predominant	Common	Infrequent	Rare	Very Rare	15
Vigour/Vitality	Poor	Some	Good	Very good	Excellent	15
Function	Minor	Useful	Important	Significant	Major	9
Age (years)	10+	20+	40+	80+	100+	15
					Subtotal:	<b>69</b>

## **Amenity Evaluation**

Points	3	9	15	21	27	Score
Stature (m)	3 to 8	9 to 14	15 to 20	21 to 26	27+	27
Visibility (km)	0.5	1	2	4	8	9
Proximity	Forest	Parkland	Group 10+	Group3+	Solitary	15
Role	Minor	Moderate	Important	Significant	Major	15
Climate	Minor	Moderate	Important	Significant	Major	9
		·			Subtotal:	75

## **Notability Evaluation**

Points	3	9	15	21	27	Score
Feature	Local	District	Regional	National	International	0
Form	Local	District	Regional	National	International	0
Age 100+	Local	District	Regional	National	International	0
Association	Local	District	Regional	National	International	0
Commemoration	Local	District	Regional	National	International	0
Remnant	Local	District	Regional	National	International	0
Relict	Local	District	Regional	National	International	0
Source	Local	District	Regional	National	International	0
Rarity	Local	District	Regional	National	International	0
Endangered	Local	District	Regional	National	International	0
					Subtotal:	0

**Total Points** 

36

16

144

**Notability Comments:** 

Note: Only trees with particular values are awarded points under the notability evaluation criteria.


**General Comments** 

•

- Height (in metres):
- Canopy Spread (in metres):
- GBH (Girth at Breast Height in metres): 4.22



Quality ISO 9001 Picture Reference: 1e



# **Tree Evaluation Score Sheet**

1

Existing Tree Number:



Name of Tree: Quercus robur (Oaks) Property Address: Maungakawa Road, RD 4, Morrinsville 3374 Legal Description: Lot 2 DP 404660 Assessment: 41240 Parcel: 41236

## **Condition Evaluation**

Points	3	9	15	21	27	Score
Form	Poor	Moderate	Good	Very good	Specimen	15
Occurrence	Predominant	Common	Infrequent	Rare	Very Rare	9
Vigour/Vitality	Poor	Some	Good	Very good	Excellent	15
Function	Minor	Useful	Important	Significant	Major	9
Age (years)	10+	20+	40+	80+	100+	27
					Subtotal:	75

## **Amenity Evaluation**

Points	3	9	15	21	27	Score
Stature (m)	3 to 8	9 to 14	15 to 20	21 to 26	27+	21
Visibility (km)	0.5	1	2	4	8	9
Proximity	Forest	Parkland	Group 10+	Group3+	Solitary	15
Role	Minor	Moderate	Important	Significant	Major	15
Climate	Minor	Moderate	Important	Significant	Major	9
		•	•		Subtotal:	<b>69</b>

#### **Notability Evaluation**

Points	3	9	15	21	27	Score
Feature	Local	District	Regional	National	International	0
Form	Local	District	Regional	National	International	0
Age 100+	Local	District	Regional	National	International	9
Association	Local	District	Regional	National	International	0
Commemoration	Local	District	Regional	National	International	0
Remnant	Local	District	Regional	National	International	0
Relict	Local	District	Regional	National	International	0
Source	Local	District	Regional	National	International	0
Rarity	Local	District	Regional	National	International	0
Endangered	Local	District	Regional	National	International	0
					Subtotal:	9

**Total Points** 

153

**Notability Comments:** 

•

Note: Only trees with particular values are awarded points under the notability evaluation criteria. House dates from late 1800s, tree also thought to have been planted at this time.

General Comments

- Height (in metres): 21
- Canopy Spread (in metres): 20 •
- GBH (Girth at Breast Height in metres): 3.7 •





Quality ISO 9001 Picture Reference: 1g



# **Tree Evaluation Score Sheet**

1

Existing Tree Number:



Name of Tree: Quercus robur (Oaks) Property Address: Maungakawa Road, RD 4, Morrinsville 3374 Legal Description: Lot 2 DP 404660 Assessment: 41240 Parcel: 41236

# **Condition Evaluation**

Points	3	9	15	21	27	Score
Form	Poor	Moderate	Good	Very good	Specimen	15
Occurrence	Predominant	Common	Infrequent	Rare	Very Rare	9
Vigour/Vitality	Poor	Some	Good	Very good	Excellent	15
Function	Minor	Useful	Important	Significant	Major	9
Age (years)	10+	20+	40+	80+	100+	27
					Subtotal:	75

## **Amenity Evaluation**

Points	3	9	15	21	27	Score
Stature (m)	3 to 8	9 to 14	15 to 20	21 to 26	27+	21
Visibility (km)	0.5	1	2	4	8	9
Proximity	Forest	Parkland	Group 10+	Group3+	Solitary	15
Role	Minor	Moderate	Important	Significant	Major	15
Climate	Minor	Moderate	Important	Significant	Major	9
		•	•		Subtotal:	<b>69</b>

#### **Notability Evaluation**

Points	3	9	15	21	27	Score
Feature	Local	District	Regional	National	International	0
Form	Local	District	Regional	National	International	0
Age 100+	Local	District	Regional	National	International	9
Association	Local	District	Regional	National	International	0
Commemoration	Local	District	Regional	National	International	0
Remnant	Local	District	Regional	National	International	0
Relict	Local	District	Regional	National	International	0
Source	Local	District	Regional	National	International	0
Rarity	Local	District	Regional	National	International	0
Endangered	Local	District	Regional	National	International	0
					Subtotal:	9

**Total Points** 153 **Notability Comments:** Note: Only trees with particular values are awarded points under the notability evaluation criteria. House dates from late 1800s, tree also thought to have been planted at this time.

General Comments

•

- Height (in metres): 21
- Canopy Spread (in metres): 20 •
- GBH (Girth at Breast Height in metres): 5.7 •







# Picture Reference: 1h



# **Tree Evaluation Score Sheet**

1

Existing Tree Number:



Name of Tree: Ginkgo biloba (Gingko) Property Address: Maungakawa Road, RD 4, Morrinsville 3374 Lot 2 DP 404660 Legal Description: Assessment: 41240 41236 Parcel:

## **Condition Evaluation**

Points	3	9	15	21	27	Score
Form	Poor	Moderate	Good	Very good	Specimen	15
Occurrence	Predominant	Common	Infrequent	Rare	Very Rare	15
Vigour/Vitality	Poor	Some	Good	Very good	Excellent	15
Function	Minor	Useful	Important	Significant	Major	9
Age (years)	10+	20+	40+	80+	100+	27
					Subtotal:	81

## **Amenity Evaluation**

Points	3	9	15	21	27	Score
Stature (m)	3 to 8	9 to 14	15 to 20	21 to 26	27+	21
Visibility (km)	0.5	1	2	4	8	9
Proximity	Forest	Parkland	Group 10+	Group3+	Solitary	15
Role	Minor	Moderate	Important	Significant	Major	15
Climate	Minor	Moderate	Important	Significant	Major	9
		•	•		Subtotal:	<b>69</b>

## **Notability Evaluation**

Points	3	9	15	21	27	Score
Feature	Local	District	Regional	National	International	9
Form	Local	District	Regional	National	International	
Age 100+	Local	District	Regional	National	International	9
Association	Local	District	Regional	National	International	0
Commemoration	Local	District	Regional	National	International	0
Remnant	Local	District	Regional	National	International	0
Relict	Local	District	Regional	National	International	0
Source	Local	District	Regional	National	International	0
Rarity	Local	District	Regional	National	International	0
Endangered	Local	District	Regional	National	International	0
					Subtotal:	18

**Total Points** 

19.1

168

**Notability Comments:** 

Note: Only trees with particular values are awarded points under the notability evaluation criteria.

**General Comments** 

•

- Height (in metres):
- Canopy Spread (in metres): 22
- GBH (Girth at Breast Height in metres): 4.54



Picture Reference: 1a



Page 282

2

# **Tree Evaluation Score Sheet**

2

Existing Tree Number:



Name of Tree:	Quercus suba (Cork Oak)
Property Address:	149A Maungakawa Road, RD 4, Morrinsville 3374
Legal Description:	Lot 5 DP 317860
Assessment:	38224
Parcel:	34677

## **Condition Evaluation**

Points	3	9	15	21	27	Score
Form	Poor	Moderate	Good	Very good	Specimen	15
Occurrence	Predominant	Common	Infrequent	Rare	Very Rare	15
Vigour/Vitality	Poor	Some	Good	Very good	Excellent	15
Function	Minor	Useful	Important	Significant	Major	9
Age (years)	10+	20+	40+	80+	100+	21
					Subtotal:	75

## **Amenity Evaluation**

Points	3	9	15	21	27	Score
Stature (m)	3 to 8	9 to 14	15 to 20	21 to 26	27+	27
Visibility (km)	0.5	1	2	4	8	9
Proximity	Forest	Parkland	Group 10+	Group3+	Solitary	21
Role	Minor	Moderate	Important	Significant	Major	15
Climate	Minor	Moderate	Important	Significant	Major	15
				•	Subtotal:	87

#### **Notability Evaluation**

Points	3	9	15	21	27	Score
Feature	Local	District	Regional	National	International	9
Form	Local	District	Regional	National	International	9
Age 100+	Local	District	Regional	National	International	0
Association	Local	District	Regional	National	International	0
Commemoration	Local	District	Regional	National	International	0
Remnant	Local	District	Regional	National	International	0
Relict	Local	District	Regional	National	International	0
Source	Local	District	Regional	National	International	0
Rarity	Local	District	Regional	National	International	0
Endangered	Local	District	Regional	National	International	0
					Subtotal:	18

**Total Points** 

15.6

180

**Notability Comments:** 

Note: Only trees with particular values are awarded points under the notability evaluation criteria.

**General Comments** 

•

- Height (in metres):
- Canopy Spread (in metres): 27
- GBH (Girth at Breast Height in metres): 4.42

Page 283





# Picture Reference: 2



# **Tree Evaluation Score Sheet**

Existing Tree Number: 25



Name of Tree:	Podocarpus totara, Dacrydium
cupressinum, Phylloclac	lus trichomanoides, Alectryon excelsus (Totara, Rimu, Tanekaha,
Karaka, titoki)	
Property Address:	2702 Tahuna-Ohinewai Road, RD 4, Ohinewai
Legal Description:	Part Lot 6 DP 8697
Assessment:	11834
Parcel:	35248

#### **Condition Evaluation**

Points	3	9	15	21	27	Score
Form	Poor	Moderate	Good	Very good	Specimen	15
Occurrence	Predominant	Common	Infrequent	Rare	Very Rare	9
Vigour/Vitality	Poor	Some	Good	Very good	Excellent	15
Function	Minor	Useful	Important	Significant	Major	15
Age (years)	10+	20+	40+	80+	100+	15
					Subtotal:	<b>69</b>

#### **Amenity Evaluation**

Points	3	9	15	21	27	Score
Stature (m)	3 to 8	9 to 14	15 to 20	21 to 26	27+	27
Visibility (km)	0.5	1	2	4	8	9
Proximity	Forest	Parkland	Group 10+	Group3+	Solitary	15
Role	Minor	Moderate	Important	Significant	Major	9
Climate	Minor	Moderate	Important	Significant	Major	15
	•	•	•	•	Subtotal:	75

## **Notability Evaluation**

Points	3	9	15	21	27	Score
Feature	Local	District	Regional	National	International	0
Form	Local	District	Regional	National	International	0
Age 100+	Local	District	Regional	National	International	0
Association	Local	District	Regional	National	International	0
Commemoration	Local	District	Regional	National	International	0
Remnant	Local	District	Regional	National	International	0
Relict	Local	District	Regional	National	International	0
Source	Local	District	Regional	National	International	0
Rarity	Local	District	Regional	National	International	0
Endangered	Local	District	Regional	National	International	0
					Subtotal:	0

Total Points

144

Notability Comments:

**Note**: Only trees with particular values are awarded points under the notability evaluation criteria.

General Comments

•

•

Height (in metres): Canopy Spread (in metres): 15.5 14

GBH (Girth at Breast Height in metres): 4.48 @ 300mm Page 285

35 Kenrick Street - PO Box 266 - Te Aroha 3342 - www.mpdc.govt.nz Morrinsville & Te Aroha 07 884 0060 - Matamata 07 881 9050 - Fax 07 884 8865



# Picture Reference: 25b



# **Tree Evaluation Score Sheet**

Existing Tree	e Number:	25
---------------	-----------	----



Name of Tree: Quercus robur (Oaks) Property Address: 2702 Tahuna-Ohinewai Road, RD 4, Ohinewai Part Lot 6 DP 8697 Legal Description: Assessment: 11834 Parcel: 35248

## **Condition Evaluation**

Points	3	9	15	21	27	Score
Form	Poor	Moderate	Good	Very good	Specimen	15
Occurrence	Predominant	Common	Infrequent	Rare	Very Rare	9
Vigour/Vitality	Poor	Some	Good	Very good	Excellent	15
Function	Minor	Useful	Important	Significant	Major	9
Age (years)	10+	20+	40+	80+	100+	21
					Subtotal:	<b>69</b>

## **Amenity Evaluation**

Points	3	9	15	21	27	Score
Stature (m)	3 to 8	9 to 14	15 to 20	21 to 26	27+	27
Visibility (km)	0.5	1	2	4	8	9
Proximity	Forest	Parkland	Group 10+	Group3+	Solitary	15
Role	Minor	Moderate	Important	Significant	Major	15
Climate	Minor	Moderate	Important	Significant	Major	9
		·			Subtotal:	75

## **Notability Evaluation**

Points	3	9	15	21	27	Score
Feature	Local	District	Regional	National	International	0
Form	Local	District	Regional	National	International	0
Age 100+	Local	District	Regional	National	International	0
Association	Local	District	Regional	National	International	0
Commemoration	Local	District	Regional	National	International	0
Remnant	Local	District	Regional	National	International	0
Relict	Local	District	Regional	National	International	0
Source	Local	District	Regional	National	International	0
Rarity	Local	District	Regional	National	International	0
Endangered	Local	District	Regional	National	International	0
					Subtotal:	0

**Total Points** 

19.47

144

**Notability Comments:** 

Note: Only trees with particular values are awarded points under the notability evaluation criteria.

**General Comments** 

•

- Height (in metres):
  - Canopy Spread (in metres): 30
- GBH (Girth at Breast Height in metres): 4.53





Quality ISO 9001

# Picture Reference: 25a



# **Tree Evaluation Score Sheet**

Existing Tree Number:	33
-----------------------	----

Name of Tree:	Quercus robur (Oaks)
Property Address:	No 4 Road, RD 1, Waitoa 3380
Legal Description:	Sec 30 Blk: XI SD: WAITOA
Assessment:	5221
Parcel:	17805

## **Condition Evaluation**

Points	3	9	15	21	27	Score
Form	Poor	Moderate	Good	Very good	Specimen	15
Occurrence	Predominant	Common	Infrequent	Rare	Very Rare	9
Vigour/Vitality	Poor	Some	Good	Very good	Excellent	15
Function	Minor	Useful	Important	Significant	Major	15
Age (years)	10+	20+	40+	80+	100+	15
					Subtotal:	69

## **Amenity Evaluation**

Points	3	9	15	21	27	Score
Stature (m)	3 to 8	9 to 14	15 to 20	21 to 26	27+	27
Visibility (km)	0.5	1	2	4	8	9
Proximity	Forest	Parkland	Group 10+	Group3+	Solitary	15
Role	Minor	Moderate	Important	Significant	Major	21
Climate	Minor	Moderate	Important	Significant	Major	15
		<u>.</u>			Subtotal:	87

## **Notability Evaluation**

Points	3	9	15	21	27	Score
Feature	Local	District	Regional	National	International	0
Form	Local	District	Regional	National	International	0
Age 100+	Local	District	Regional	National	International	0
Association	Local	District	Regional	National	International	0
Commemoration	Local	District	Regional	National	International	0
Remnant	Local	District	Regional	National	International	0
Relict	Local	District	Regional	National	International	0
Source	Local	District	Regional	National	International	0
Rarity	Local	District	Regional	National	International	0
Endangered	Local	District	Regional	National	International	0
					Subtotal:	0

**Total Points** 

25

21

**Notability Comments:** 

Note: Only trees with particular values are awarded points under the notability evaluation criteria.

**General Comments** 

Height (in metres):

•

- Canopy Spread (in metres):
- GBH (Girth at Breast Height in metres): 3.55



156

Quality ISO 9001



Picture Reference: 33



# **Tree Evaluation Score Sheet**

Existing Tree Number:	34
-----------------------	----

Name of Tree:	Quercus robur (Oak)
Property Address:	No 4 Road, RD 1, Waitoa 3380
Legal Description:	Part Lot 1 DP 16209
Assessment:	5236
Parcel:	28569

## **Condition Evaluation**

Points	3	9	15	21	27	Score
Form	Poor	Moderate	Good	Very good	Specimen	21
Occurrence	Predominant	Common	Infrequent	Rare	Very Rare	9
Vigour/Vitality	Poor	Some	Good	Very good	Excellent	15
Function	Minor	Useful	Important	Significant	Major	9
Age (years)	10+	20+	40+	80+	100+	15
					Subtotal:	69

## **Amenity Evaluation**

Points	3	9	15	21	27	Score
Stature (m)	3 to 8	9 to 14	15 to 20	21 to 26	27+	21
Visibility (km)	0.5	1	2	4	8	9
Proximity	Forest	Parkland	Group 10+	Group3+	Solitary	21
Role	Minor	Moderate	Important	Significant	Major	9
Climate	Minor	Moderate	Important	Significant	Major	9
					Subtotal:	<b>69</b>

## **Notability Evaluation**

Points	3	9	15	21	27	Score
Feature	Local	District	Regional	National	International	0
Form	Local	District	Regional	National	International	0
Age 100+	Local	District	Regional	National	International	0
Association	Local	District	Regional	National	International	0
Commemoration	Local	District	Regional	National	International	0
Remnant	Local	District	Regional	National	International	0
Relict	Local	District	Regional	National	International	0
Source	Local	District	Regional	National	International	0
Rarity	Local	District	Regional	National	International	0
Endangered	Local	District	Regional	National	International	0
					Subtotal:	0

**Total Points** 

21

26

**Notability Comments:** 

Note: Only trees with particular values are awarded points under the notability evaluation criteria.

**General Comments** 

Height (in metres):

•

- Canopy Spread (in metres):
- GBH (Girth at Breast Height in metres): 3.76

138



Quality



# Picture Reference: 34



# **Tree Evaluation Score Sheet**



Existing Tree Number: 58

Name of Tree: Property Address:	Liriodendron tulipifera (Tulip Tree) 942 Horrell Road, RD 4, Morrinville 3374
Legal Description:	Part Lot 1 DP 11816
Assessment:	5259
Parcel:	17843

# **Condition Evaluation**

Points	3	9	15	21	27	Score
Form	Poor	Moderate	Good	Very good	Specimen	21
Occurrence	Predominant	Common	Infrequent	Rare	Very Rare	9
Vigour/Vitality	Poor	Some	Good	Very good	Excellent	15
Function	Minor	Useful	Important	Significant	Major	9
Age (years)	10+	20+	40+	80+	100+	21
					Subtotal:	75

## **Amenity Evaluation**

Points	3	9	15	21	27	Score
Stature (m)	3 to 8	9 to 14	15 to 20	21 to 26	27+	27
Visibility (km)	0.5	1	2	4	8	15
Proximity	Forest	Parkland	Group 10+	Group3+	Solitary	21
Role	Minor	Moderate	Important	Significant	Major	21
Climate	Minor	Moderate	Important	Significant	Major	9
	÷	÷	-		Subtotal:	93

## **Notability Evaluation**

Points	3	9	15	21	27	Score
Feature	Local	District	Regional	National	International	15
Form	Local	District	Regional	National	International	0
Age 100+	Local	District	Regional	National	International	0
Association	Local	District	Regional	National	International	0
Commemoration	Local	District	Regional	National	International	0
Remnant	Local	District	Regional	National	International	0
Relict	Local	District	Regional	National	International	0
Source	Local	District	Regional	National	International	0
Rarity	Local	District	Regional	National	International	0
Endangered	Local	District	Regional	National	International	0
					Subtotal:	15

**Total Points** 

27

26

183

**Notability Comments:** 

Note: Only trees with particular values are awarded points under the notability evaluation criteria. Specimen has a very large trunk.

**General Comments** 

•

- Height (in metres):
- Canopy Spread (in metres):
- GBH (Girth at Breast Height in metres): 6.37







# **Tree Evaluation Score Sheet**

Existing	Tree	Number:	60
----------	------	---------	----

Name of Tree:	Quercus robur (Oaks)
Property Address:	State Highway 26, Tatuanui
Legal Description:	Railway
Assessment:	Railway
Parcel:	49147

## **Condition Evaluation**

Points	3	9	15	21	27	Score
Form	Poor	Moderate	Good	Very good	Specimen	9
Occurrence	Predominant	Common	Infrequent	Rare	Very Rare	9
Vigour/Vitality	Poor	Some	Good	Very good	Excellent	15
Function	Minor	Useful	Important	Significant	Major	15
Age (years)	10+	20+	40+	80+	100+	21
					Subtotal:	<b>69</b>

## **Amenity Evaluation**

Points	3	9	15	21	27	Score
Stature (m)	3 to 8	9 to 14	15 to 20	21 to 26	27+	27
Visibility (km)	0.5	1	2	4	8	9
Proximity	Forest	Parkland	Group 10+	Group3+	Solitary	15
Role	Minor	Moderate	Important	Significant	Major	21
Climate	Minor	Moderate	Important	Significant	Major	15
				•	Subtotal:	87

## **Notability Evaluation**

Points	3	9	15	21	27	Score
Feature	Local	District	Regional	National	International	0
Form	Local	District	Regional	National	International	0
Age 100+	Local	District	Regional	National	International	0
Association	Local	District	Regional	National	International	0
Commemoration	Local	District	Regional	National	International	0
Remnant	Local	District	Regional	National	International	0
Relict	Local	District	Regional	National	International	0
Source	Local	District	Regional	National	International	0
Rarity	Local	District	Regional	National	International	0
Endangered	Local	District	Regional	National	International	0
					Subtotal:	0

**Total Points** 

22.4

156

**Notability Comments:** 

Note: Only trees with particular values are awarded points under the notability evaluation criteria.

**General Comments** 

•

- Height (in metres):
  - Canopy Spread (in metres): 20
- GBH (Girth at Breast Height in metres): 4.1



Quality ISO 9001



Picture Reference: 60



## **Tree Evaluation Score Sheet**

Existing Tree Number: 62



Name of Tree: Quercus robur (Oaks) Property Address: 78A & B Horrell Road, RD 4, Morrinsville 3374 Legal Description: Lot 1 & 2 DP 319102 Assessment: 34642 & 5976 34638 & 34639 Parcel:

## **Condition Evaluation**

Points	3	9	15	21	27	Score
Form	Poor	Moderate	Good	Very good	Specimen	15
Occurrence	Predominant	Common	Infrequent	Rare	Very Rare	9
Vigour/Vitality	Poor	Some	Good	Very good	Excellent	15
Function	Minor	Useful	Important	Significant	Major	9
Age (years)	10+	20+	40+	80+	100+	21
					Subtotal:	69

#### **Amenity Evaluation**

Points	3	9	15	21	27	Score
Stature (m)	3 to 8	9 to 14	15 to 20	21 to 26	27+	27
Visibility (km)	0.5	1	2	4	8	9
Proximity	Forest	Parkland	Group 10+	Group3+	Solitary	15
Role	Minor	Moderate	Important	Significant	Major	21
Climate	Minor	Moderate	Important	Significant	Major	9
		•			Subtotal:	81

Subtotal:

#### **Notability Evaluation**

Points	3	9	15	21	27	Score
Feature	Local	District	Regional	National	International	0
Form	Local	District	Regional	National	International	0
Age 100+	Local	District	Regional	National	International	0
Association	Local	District	Regional	National	International	0
Commemoration	Local	District	Regional	National	International	0
Remnant	Local	District	Regional	National	International	0
Relict	Local	District	Regional	National	International	0
Source	Local	District	Regional	National	International	0
Rarity	Local	District	Regional	National	International	0
Endangered	Local	District	Regional	National	International	0
					Subtotal:	0

**Total Points** 

29.2

150

Page 297

Quality ISO 9001

**Notability Comments:** 

Note: Only trees with particular values are awarded points under the notability evaluation criteria.


**General Comments** 

•

- Height (in metres):
- Canopy Spread (in metres): 25
- GBH (Girth at Breast Height in metres): 2.85



## Picture Reference: 62



Page 298

2

## **Tree Evaluation Score Sheet**

Existing Tree Number:	68
Name of Tree: oak)	Quercus robur (London Plane and English
Property Address: Legal Description: Assessment: Parcel:	162 Studholme Street, Morrinsville Lot 2 DPS 87474 42881 49094

#### **Condition Evaluation**

Points	3	9	15	21	27	Score
Form	Poor	Moderate	Good	Very good	Specimen	15
Occurrence	Predominant	Common	Infrequent	Rare	Very Rare	9
Vigour/Vitality	Poor	Some	Good	Very good	Excellent	15
Function	Minor	Useful	Important	Significant	Major	9
Age (years)	10+	20+	40+	80+	100+	27
					Subtotal:	75

#### **Amenity Evaluation**

Points	3	9	15	21	27	Score
Stature (m)	3 to 8	9 to 14	15 to 20	21 to 26	27+	27
Visibility (km)	0.5	1	2	4	8	9
Proximity	Forest	Parkland	Group 10+	Group3+	Solitary	15
Role	Minor	Moderate	Important	Significant	Major	15
Climate	Minor	Moderate	Important	Significant	Major	9
	•	•	·		Subtotal:	75

#### **Notability Evaluation**

Points	3	9	15	21	27	Score
Feature	Local	District	Regional	National	International	3
Form	Local	District	Regional	National	International	0
Age 100+	Local	District	Regional	National	International	3
Association	Local	District	Regional	National	International	9
Commemoration	Local	District	Regional	National	International	0
Remnant	Local	District	Regional	National	International	0
Relict	Local	District	Regional	National	International	0
Source	Local	District	Regional	National	International	0
Rarity	Local	District	Regional	National	International	0
Endangered	Local	District	Regional	National	International	0
					Subtotal:	15

**Total Points** 

26

27

1**65** 

matamata

**piako** district council

**Notability Comments:** Note: Only trees with particular values are awarded points under the notability evaluation criteria. Trees planted by the Morrin brothers.

General Comments

- Height (in metres):
- Canopy Spread (in metres):
- GBH (Girth at Breast Height in metres): 4.4



Page 299



ISO 9001

## Picture Reference: 68



## **Tree Evaluation Score Sheet**

Existing Tree Number:	69
-----------------------	----

Name of Tree:	Quercus robur (Oak)
Property Address:	Eynon Road, Morrinsville
Legal Description:	Lot 1 DPS 61200
Assessment:	6203
Parcel:	18787

#### **Condition Evaluation**

Points	3	9	15	21	27	Score
Form	Poor	Moderate	Good	Very good	Specimen	15
Occurrence	Predominant	Common	Infrequent	Rare	Very Rare	9
Vigour/Vitality	Poor	Some	Good	Very good	Excellent	15
Function	Minor	Useful	Important	Significant	Major	15
Age (years)	10+	20+	40+	80+	100+	15
					Subtotal:	<b>69</b>

#### **Amenity Evaluation**

Points	3	9	15	21	27	Score
Stature (m)	3 to 8	9 to 14	15 to 20	21 to 26	27+	27
Visibility (km)	0.5	1	2	4	8	9
Proximity	Forest	Parkland	Group 10+	Group3+	Solitary	15
Role	Minor	Moderate	Important	Significant	Major	21
Climate	Minor	Moderate	Important	Significant	Major	9
				•	Subtotal:	81

#### **Notability Evaluation**

Points	3	9	15	21	27	Score
Feature	Local	District	Regional	National	International	0
Form	Local	District	Regional	National	International	0
Age 100+	Local	District	Regional	National	International	0
Association	Local	District	Regional	National	International	0
Commemoration	Local	District	Regional	National	International	0
Remnant	Local	District	Regional	National	International	0
Relict	Local	District	Regional	National	International	0
Source	Local	District	Regional	National	International	0
Rarity	Local	District	Regional	National	International	0
Endangered	Local	District	Regional	National	International	0
					Subtotal:	0

**Total Points** 

25.8

150

**Notability Comments:** 

Note: Only trees with particular values are awarded points under the notability evaluation criteria.

**General Comments** 

•

- Height (in metres):
  - Canopy Spread (in metres): 21
- GBH (Girth at Breast Height in metres): 4.4





Quality ISO 9001



Picture Reference: 69



## **Tree Evaluation Score Sheet**

<b>Existing Tree Number</b>	r: 73
-----------------------------	-------



Name of Tree: Quercus robur (Mainly European Oaks) Property Address: State Highway 26, RD 4, Morrinsville Section 4 & 5 Blk: II SD: MAUNGAKAWA Legal Description: Assessment: 5961 18545 & 27777 Parcel:

### **Condition Evaluation**

Points	3	9	15	21	27	Score
Form	Poor	Moderate	Good	Very good	Specimen	15
Occurrence	Predominant	Common	Infrequent	Rare	Very Rare	9
Vigour/Vitality	Poor	Some	Good	Very good	Excellent	15
Function	Minor	Useful	Important	Significant	Major	15
Age (years)	10+	20+	40+	80+	100+	21
					Subtotal:	75

#### **Amenity Evaluation**

Points	3	9	15	21	27	Score
Stature (m)	3 to 8	9 to 14	15 to 20	21 to 26	27+	27
Visibility (km)	0.5	1	2	4	8	9
Proximity	Forest	Parkland	Group 10+	Group3+	Solitary	3
Role	Minor	Moderate	Important	Significant	Major	21
Climate	Minor	Moderate	Important	Significant	Major	15
		·			Subtotal:	75

#### **Notability Evaluation**

Points	3	9	15	21	27	Score
Feature	Local	District	Regional	National	International	9
Form	Local	District	Regional	National	International	0
Age 100+	Local	District	Regional	National	International	0
Association	Local	District	Regional	National	International	0
Commemoration	Local	District	Regional	National	International	0
Remnant	Local	District	Regional	National	International	9
Relict	Local	District	Regional	National	International	0
Source	Local	District	Regional	National	International	0
Rarity	Local	District	Regional	National	International	0
Endangered	Local	District	Regional	National	International	0
					Subtotal:	18

**Total Points** 168 **Notability Comments:** Note: Only trees with particular values are awarded points under the notability evaluation criteria. Remnants of a stand of oaks planted by NZ Railways for carriage construction.

General C	Comments
-----------	----------

•

- 27.5 Height (in metres):
- Canopy Spread (in metres): n/a •
- GBH (Girth at Breast Height in metres): 3.9





ISO 9001

# Picture Reference: 73



## **Tree Evaluation Score Sheet**

Existing Tree Number: 75



Name of Tree: Quercus robur (Oak) Property Address: 779 Hutchinson Road, RD 1, Morrinsville PT 9B2NO2 TE AU O WAIKATO MAUNGATAPU Legal Description: Assessment: 6439 Parcel: 19023

### **Condition Evaluation**

Points	3	9	15	21	27	Score
Form	Poor	Moderate	Good	Very good	Specimen	15
Occurrence	Predominant	Common	Infrequent	Rare	Very Rare	9
Vigour/Vitality	Poor	Some	Good	Very good	Excellent	15
Function	Minor	Useful	Important	Significant	Major	9
Age (years)	10+	20+	40+	80+	100+	15
					Subtotal:	<b>63</b>

#### **Amenity Evaluation**

Points	3	9	15	21	27	Score
Stature (m)	3 to 8	9 to 14	15 to 20	21 to 26	27+	21
Visibility (km)	0.5	1	2	4	8	9
Proximity	Forest	Parkland	Group 10+	Group3+	Solitary	15
Role	Minor	Moderate	Important	Significant	Major	9
Climate	Minor	Moderate	Important	Significant	Major	3
	·	•		·	Subtotal:	57

#### **Notability Evaluation**

Points	3	9	15	21	27	Score
Feature	Local	District	Regional	National	International	0
Form	Local	District	Regional	National	International	0
Age 100+	Local	District	Regional	National	International	0
Association	Local	District	Regional	National	International	0
Commemoration	Local	District	Regional	National	International	0
Remnant	Local	District	Regional	National	International	0
Relict	Local	District	Regional	National	International	0
Source	Local	District	Regional	National	International	0
Rarity	Local	District	Regional	National	International	0
Endangered	Local	District	Regional	National	International	0
					Subtotal:	0

**Total Points** 

20.57

120

**Notability Comments:** 

Note: Only trees with particular values are awarded points under the notability evaluation criteria.

**General Comments** 

•

- Height (in metres):
  - Canopy Spread (in metres): 19
- GBH (Girth at Breast Height in metres): 2.75







Page 306

2

## **Tree Evaluation Score Sheet**

Existing Tree Number: 81

Name of Tree: Fagus sylvatica (European Beech) Property Address: 1015 Tahuroa Road, RD 1, Morrinsville Lot 1 DPS 35119 Legal Description: Assessment: 6468 Parcel: 19052

## **Condition Evaluation**

Points	3	9	15	21	27	Score
Form	Poor	Moderate	Good	Very good	Specimen	9
Occurrence	Predominant	Common	Infrequent	Rare	Very Rare	9
Vigour/Vitality	Poor	Some	Good	Very good	Excellent	15
Function	Minor	Useful	Important	Significant	Major	9
Age (years)	10+	20+	40+	80+	100+	21
					Subtotal:	63

#### **Amenity Evaluation**

Points	3	9	15	21	27	Score
Stature (m)	3 to 8	9 to 14	15 to 20	21 to 26	27+	21
Visibility (km)	0.5	1	2	4	8	3
Proximity	Forest	Parkland	Group 10+	Group3+	Solitary	15
Role	Minor	Moderate	Important	Significant	Major	9
Climate	Minor	Moderate	Important	Significant	Major	3
		·			Subtotal:	51

matamata

district council

piako

#### **Notability Evaluation**

Points	3	9	15	21	27	Score
Feature	Local	District	Regional	National	International	0
Form	Local	District	Regional	National	International	0
Age 100+	Local	District	Regional	National	International	0
Association	Local	District	Regional	National	International	0
Commemoration	Local	District	Regional	National	International	0
Remnant	Local	District	Regional	National	International	0
Relict	Local	District	Regional	National	International	0
Source	Local	District	Regional	National	International	0
Rarity	Local	District	Regional	National	International	0
Endangered	Local	District	Regional	National	International	0
					Subtotal:	0

**Total Points** 

25

**Notability Comments:** 

Note: Only trees with particular values are awarded points under the notability evaluation criteria.

**General Comments** 

•

- Height (in metres):
- Canopy Spread (in metres): 18
- GBH (Girth at Breast Height in metres): 2.9



114



## Picture Reference: 81a



## **Tree Evaluation Score Sheet**

Existing Tree Number: 81

Name of Tree: Fagus sylvatica (European Beech) Property Address: 1015 Tahuroa Road, RD 1, Morrinsville Lot 1 DPS 35119 Legal Description: Assessment: 6468 Parcel: 19052

## **Condition Evaluation**

Points	3	9	15	21	27	Score
Form	Poor	Moderate	Good	Very good	Specimen	9
Occurrence	Predominant	Common	Infrequent	Rare	Very Rare	9
Vigour/Vitality	Poor	Some	Good	Very good	Excellent	15
Function	Minor	Useful	Important	Significant	Major	9
Age (years)	10+	20+	40+	80+	100+	21
					Subtotal:	<b>63</b>

#### **Amenity Evaluation**

Points	3	9	15	21	27	Score
Stature (m)	3 to 8	9 to 14	15 to 20	21 to 26	27+	21
Visibility (km)	0.5	1	2	4	8	3
Proximity	Forest	Parkland	Group 10+	Group3+	Solitary	15
Role	Minor	Moderate	Important	Significant	Major	9
Climate	Minor	Moderate	Important	Significant	Major	3
		·			Subtotal:	51

matamata

district council

piako

#### **Notability Evaluation**

Points	3	9	15	21	27	Score
Feature	Local	District	Regional	National	International	0
Form	Local	District	Regional	National	International	0
Age 100+	Local	District	Regional	National	International	0
Association	Local	District	Regional	National	International	0
Commemoration	Local	District	Regional	National	International	0
Remnant	Local	District	Regional	National	International	0
Relict	Local	District	Regional	National	International	0
Source	Local	District	Regional	National	International	0
Rarity	Local	District	Regional	National	International	0
Endangered	Local	District	Regional	National	International	0
					Subtotal:	0

**Total Points** 

23

114

**Notability Comments:** 

Note: Only trees with particular values are awarded points under the notability evaluation criteria.

**General Comments** 

•

- Height (in metres):
- Canopy Spread (in metres): 19
- GBH (Girth at Breast Height in metres): 2.9





Quality ISO 9001 Picture Reference: 81b



## **Tree Evaluation Score Sheet**

Existing 7	Tree	Number:	81
------------	------	---------	----



Name of Tree: Quercus robur (Oak) Property Address: 1015 Tahuroa Road, RD 1, Morrinsville Lot 1 DPS 35119 Legal Description: Assessment: 6468 Parcel: 19052

### **Condition Evaluation**

Points	3	9	15	21	27	Score
Form	Poor	Moderate	Good	Very good	Specimen	9
Occurrence	Predominant	Common	Infrequent	Rare	Very Rare	9
Vigour/Vitality	Poor	Some	Good	Very good	Excellent	15
Function	Minor	Useful	Important	Significant	Major	9
Age (years)	10+	20+	40+	80+	100+	27
					Subtotal:	<b>69</b>

#### **Amenity Evaluation**

Points	3	9	15	21	27	Score
Stature (m)	3 to 8	9 to 14	15 to 20	21 to 26	27+	21
Visibility (km)	0.5	1	2	4	8	3
Proximity	Forest	Parkland	Group 10+	Group3+	Solitary	15
Role	Minor	Moderate	Important	Significant	Major	9
Climate	Minor	Moderate	Important	Significant	Major	3
				•	Subtotal:	51

#### **Notability Evaluation**

Points	3	9	15	21	27	Score
Feature	Local	District	Regional	National	International	0
Form	Local	District	Regional	National	International	0
Age 100+	Local	District	Regional	National	International	9
Association	Local	District	Regional	National	International	0
Commemoration	Local	District	Regional	National	International	0
Remnant	Local	District	Regional	National	International	
Relict	Local	District	Regional	National	International	0
Source	Local	District	Regional	National	International	0
Rarity	Local	District	Regional	National	International	0
Endangered	Local	District	Regional	National	International	0
					Subtotal:	9

**Total Points** 

26

**Notability Comments:** 

Note: Only trees with particular values are awarded points under the notability evaluation criteria.

**General Comments** 

•

- Height (in metres):
- Canopy Spread (in metres): 22
- GBH (Girth at Breast Height in metres): 4.6



129



Quality ISO 9001

## Picture Reference: 81c



## **Tree Evaluation Score Sheet**

Existing 7	Tree	Number:	81
------------	------	---------	----



Name of Tree: Quercus robur (Oak) Property Address: 1015 Tahuroa Road, RD 1, Morrinsville Lot 1 DPS 35119 Legal Description: Assessment: 6468 Parcel: 19052

### **Condition Evaluation**

Points	3	9	15	21	27	Score
Form	Poor	Moderate	Good	Very good	Specimen	15
Occurrence	Predominant	Common	Infrequent	Rare	Very Rare	9
Vigour/Vitality	Poor	Some	Good	Very good	Excellent	15
Function	Minor	Useful	Important	Significant	Major	15
Age (years)	10+	20+	40+	80+	100+	27
					Subtotal:	81

#### **Amenity Evaluation**

Points	3	9	15	21	27	Score
Stature (m)	3 to 8	9 to 14	15 to 20	21 to 26	27+	27
Visibility (km)	0.5	1	2	4	8	9
Proximity	Forest	Parkland	Group 10+	Group3+	Solitary	21
Role	Minor	Moderate	Important	Significant	Major	21
Climate	Minor	Moderate	Important	Significant	Major	9
				•	Subtotal:	87

#### **Notability Evaluation**

Points	3	9	15	21	27	Score
Feature	Local	District	Regional	National	International	3
Form	Local	District	Regional	National	International	0
Age 100+	Local	District	Regional	National	International	9
Association	Local	District	Regional	National	International	0
Commemoration	Local	District	Regional	National	International	0
Remnant	Local	District	Regional	National	International	0
Relict	Local	District	Regional	National	International	0
Source	Local	District	Regional	National	International	0
Rarity	Local	District	Regional	National	International	0
Endangered	Local	District	Regional	National	International	0
					Subtotal:	12

**Total Points** 

25

180

**Notability Comments:** 

Note: Only trees with particular values are awarded points under the notability evaluation criteria.

**General Comments** 

•

- Height (in metres):
- Canopy Spread (in metres): 28
- GBH (Girth at Breast Height in metres): 5.9





Quality ISO 9001

## Picture Reference: 81d



## **Tree Evaluation Score Sheet**



Existing Tree Number: 82

Name of Tree: Property Address:	Tilia x europaea (Linden Lime) 17 Chepmell Road, RD 1, Morrinsville 3371
Legal Description:	Sec 5 SO 466899
Assessment:	6554
Parcel:	19138

## **Condition Evaluation**

Points	3	9	15	21	27	Score
Form	Poor	Moderate	Good	Very good	Specimen	15
Occurrence	Predominant	Common	Infrequent	Rare	Very Rare	15
Vigour/Vitality	Poor	Some	Good	Very good	Excellent	15
Function	Minor	Useful	Important	Significant	Major	9
Age (years)	10+	20+	40+	80+	100+	21
					Subtotal:	75

#### **Amenity Evaluation**

Points	3	9	15	21	27	Score
Stature (m)	3 to 8	9 to 14	15 to 20	21 to 26	27+	15
Visibility (km)	0.5	1	2	4	8	9
Proximity	Forest	Parkland	Group 10+	Group3+	Solitary	21
Role	Minor	Moderate	Important	Significant	Major	15
Climate	Minor	Moderate	Important	Significant	Major	9
			·	•	Subtotal:	<b>69</b>

#### **Notability Evaluation**

Points	3	9	15	21	27	Score
Feature	Local	District	Regional	National	International	0
Form	Local	District	Regional	National	International	0
Age 100+	Local	District	Regional	National	International	0
Association	Local	District	Regional	National	International	0
Commemoration	Local	District	Regional	National	International	0
Remnant	Local	District	Regional	National	International	0
Relict	Local	District	Regional	National	International	0
Source	Local	District	Regional	National	International	0
Rarity	Local	District	Regional	National	International	0
Endangered	Local	District	Regional	National	International	0
					Subtotal:	0

**Total Points** 

14.7

**Notability Comments:** 

Note: Only trees with particular values are awarded points under the notability evaluation criteria.

**General Comments** 

•

- Height (in metres):
- Canopy Spread (in metres): 15
- GBH (Girth at Breast Height in metres): 2.57



144



ISO 9001

## Picture Reference: 82b



## **Tree Evaluation Score Sheet**



Existing Tree Number: 82

Name of Tree: Property Address:	Tilia x europaea (Linden Lime) 17 Chepmell Road, RD 1, Morrinsville 3371
Legal Description:	Sec 5 SO 466899
Assessment:	6554
Parcel:	19138

## **Condition Evaluation**

Points	3	9	15	21	27	Score
Form	Poor	Moderate	Good	Very good	Specimen	15
Occurrence	Predominant	Common	Infrequent	Rare	Very Rare	15
Vigour/Vitality	Poor	Some	Good	Very good	Excellent	15
Function	Minor	Useful	Important	Significant	Major	9
Age (years)	10+	20+	40+	80+	100+	21
					Subtotal:	75

#### **Amenity Evaluation**

Points	3	9	15	21	27	Score
Stature (m)	3 to 8	9 to 14	15 to 20	21 to 26	27+	15
Visibility (km)	0.5	1	2	4	8	9
Proximity	Forest	Parkland	Group 10+	Group3+	Solitary	21
Role	Minor	Moderate	Important	Significant	Major	15
Climate	Minor	Moderate	Important	Significant	Major	9
			·	•	Subtotal:	<b>69</b>

#### **Notability Evaluation**

Points	3	9	15	21	27	Score
Feature	Local	District	Regional	National	International	0
Form	Local	District	Regional	National	International	0
Age 100+	Local	District	Regional	National	International	0
Association	Local	District	Regional	National	International	0
Commemoration	Local	District	Regional	National	International	0
Remnant	Local	District	Regional	National	International	0
Relict	Local	District	Regional	National	International	0
Source	Local	District	Regional	National	International	0
Rarity	Local	District	Regional	National	International	0
Endangered	Local	District	Regional	National	International	0
					Subtotal:	0

**Total Points** 

15.22

144

Page 317

**Notability Comments:** 

Note: Only trees with particular values are awarded points under the notability evaluation criteria.

**General Comments** 


•

- Height (in metres):
  - Canopy Spread (in metres): 15
- GBH (Girth at Breast Height in metres): 2.05



ISO 9001

Picture Reference: 82c



## **Tree Evaluation Score Sheet**



Existing Tree Number: 82

Name of Tree: Property Address:	Tilia x europaea (Linden Lime) 17 Chepmell Road, RD 1, Morrinsville 3371
Legal Description:	Sec 5 SO 466899
Assessment:	6554
Parcel:	19138

## **Condition Evaluation**

Points	3	9	15	21	27	Score
Form	Poor	Moderate	Good	Very good	Specimen	21
Occurrence	Predominant	Common	Infrequent	Rare	Very Rare	15
Vigour/Vitality	Poor	Some	Good	Very good	Excellent	15
Function	Minor	Useful	Important	Significant	Major	9
Age (years)	10+	20+	40+	80+	100+	21
					Subtotal:	81

#### **Amenity Evaluation**

Points	3	9	15	21	27	Score
Stature (m)	3 to 8	9 to 14	15 to 20	21 to 26	27+	15
Visibility (km)	0.5	1	2	4	8	9
Proximity	Forest	Parkland	Group 10+	Group3+	Solitary	21
Role	Minor	Moderate	Important	Significant	Major	15
Climate	Minor	Moderate	Important	Significant	Major	9
			·	•	Subtotal:	<b>69</b>

#### **Notability Evaluation**

Points	3	9	15	21	27	Score
Feature	Local	District	Regional	National	International	0
Form	Local	District	Regional	National	International	0
Age 100+	Local	District	Regional	National	International	0
Association	Local	District	Regional	National	International	0
Commemoration	Local	District	Regional	National	International	0
Remnant	Local	District	Regional	National	International	0
Relict	Local	District	Regional	National	International	0
Source	Local	District	Regional	National	International	0
Rarity	Local	District	Regional	National	International	0
Endangered	Local	District	Regional	National	International	0
					Subtotal:	0

**Total Points** 

15.4

150

**Notability Comments:** 

Note: Only trees with particular values are awarded points under the notability evaluation criteria.

**General Comments** 

•

- Height (in metres):
- Canopy Spread (in metres): 15
- GBH (Girth at Breast Height in metres): 2.55

Quality ISO 9001

## Picture Reference: 82a



## **Tree Evaluation Score Sheet**

Existing Tree Number: 83



Name of Tree: Castanea sativa (Sweet Chestnut) Property Address: 86 Kiwitahi Station Road, RD 1, Morrinsville Legal Description: Lot 1 DPS 49714 Assessment: 11605 Parcel: 24189

## **Condition Evaluation**

Points	3	9	15	21	27	Score
Form	Poor	Moderate	Good	Very good	Specimen	21
Occurrence	Predominant	Common	Infrequent	Rare	Very Rare	15
Vigour/Vitality	Poor	Some	Good	Very good	Excellent	15
Function	Minor	Useful	Important	Significant	Major	9
Age (years)	10+	20+	40+	80+	100+	21
					Subtotal:	81

#### **Amenity Evaluation**

Points	3	9	15	21	27	Score
Stature (m)	3 to 8	9 to 14	15 to 20	21 to 26	27+	15
Visibility (km)	0.5	1	2	4	8	9
Proximity	Forest	Parkland	Group 10+	Group3+	Solitary	15
Role	Minor	Moderate	Important	Significant	Major	15
Climate	Minor	Moderate	Important	Significant	Major	9
	•	•	•		Subtotal:	63

#### **Notability Evaluation**

Points	3	9	15	21	27	Score
Feature	Local	District	Regional	National	International	0
Form	Local	District	Regional	National	International	0
Age 100+	Local	District	Regional	National	International	0
Association	Local	District	Regional	National	International	0
Commemoration	Local	District	Regional	National	International	0
Remnant	Local	District	Regional	National	International	0
Relict	Local	District	Regional	National	International	0
Source	Local	District	Regional	National	International	0
Rarity	Local	District	Regional	National	International	0
Endangered	Local	District	Regional	National	International	0
					Subtotal:	0

**Total Points** 

18.2

144

**Notability Comments:** 

Note: Only trees with particular values are awarded points under the notability evaluation criteria.

**General Comments** 

•

- Height (in metres):
- Canopy Spread (in metres): 25
- GBH (Girth at Breast Height in metres): 4.88

Page 321





ISO 9001

## Picture Reference: 83c



## **Tree Evaluation Score Sheet**

Existing Tree Number:	83
-----------------------	----



Name of Tree:	Quercus palustris (Pin Oak)
Property Address:	86 Kiwitahi Station Road, RD 1, Morrinsville
Legal Description:	Lot 1 DPS 49714
Assessment:	11605
Parcel:	24189

#### **Condition Evaluation**

Points	3	9	15	21	27	Score
Form	Poor	Moderate	Good	Very good	Specimen	15
Occurrence	Predominant	Common	Infrequent	Rare	Very Rare	9
Vigour/Vitality	Poor	Some	Good	Very good	Excellent	15
Function	Minor	Useful	Important	Significant	Major	9
Age (years)	10+	20+	40+	80+	100+	21
					Subtotal:	69

#### **Amenity Evaluation**

Points	3	9	15	21	27	Score
Stature (m)	3 to 8	9 to 14	15 to 20	21 to 26	27+	27
Visibility (km)	0.5	1	2	4	8	9
Proximity	Forest	Parkland	Group 10+	Group3+	Solitary	15
Role	Minor	Moderate	Important	Significant	Major	15
Climate	Minor	Moderate	Important	Significant	Major	9
				•	Subtotal:	75

#### **Notability Evaluation**

Points	3	9	15	21	27	Score
Feature	Local	District	Regional	National	International	0
Form	Local	District	Regional	National	International	0
Age 100+	Local	District	Regional	National	International	0
Association	Local	District	Regional	National	International	0
Commemoration	Local	District	Regional	National	International	0
Remnant	Local	District	Regional	National	International	0
Relict	Local	District	Regional	National	International	0
Source	Local	District	Regional	National	International	0
Rarity	Local	District	Regional	National	International	0
Endangered	Local	District	Regional	National	International	0
					Subtotal:	0

**Total Points** 

28

21

144

**Notability Comments:** 

Note: Only trees with particular values are awarded points under the notability evaluation criteria.

**General Comments** 

Height (in metres):


•

- Canopy Spread (in metres):
- GBH (Girth at Breast Height in metres): 2.79



ISO 9001

## Picture Reference: 83b



## **Tree Evaluation Score Sheet**

Existing Tree Number: 83	Existing	Tree Number:	83
--------------------------	----------	--------------	----



Name of Tree: Sequoia sempervirens (Redwood) Property Address: 86 Kiwitahi Station Road, RD 1, Morrinsville Legal Description: Lot 1 DPS 49714 Assessment: 11605 Parcel: 24189

#### **Condition Evaluation**

Points	3	9	15	21	27	Score
Form	Poor	Moderate	Good	Very good	Specimen	21
Occurrence	Predominant	Common	Infrequent	Rare	Very Rare	15
Vigour/Vitality	Poor	Some	Good	Very good	Excellent	15
Function	Minor	Useful	Important	Significant	Major	9
Age (years)	10+	20+	40+	80+	100+	21
					Subtotal:	81

#### **Amenity Evaluation**

Points	3	9	15	21	27	Score
Stature (m)	3 to 8	9 to 14	15 to 20	21 to 26	27+	27
Visibility (km)	0.5	1	2	4	8	9
Proximity	Forest	Parkland	Group 10+	Group3+	Solitary	15
Role	Minor	Moderate	Important	Significant	Major	15
Climate	Minor	Moderate	Important	Significant	Major	9
		·			Subtotal:	75

#### **Notability Evaluation**

Points	3	9	15	21	27	Score
Feature	Local	District	Regional	National	International	3
Form	Local	District	Regional	National	International	3
Age 100+	Local	District	Regional	National	International	0
Association	Local	District	Regional	National	International	0
Commemoration	Local	District	Regional	National	International	0
Remnant	Local	District	Regional	National	International	0
Relict	Local	District	Regional	National	International	0
Source	Local	District	Regional	National	International	0
Rarity	Local	District	Regional	National	International	0
Endangered	Local	District	Regional	National	International	0
					Subtotal:	6

**Total Points** 

31

20

162

**Notability Comments:** 

Note: Only trees with particular values are awarded points under the notability evaluation criteria.

**General Comments** 


•

- Height (in metres):
- Canopy Spread (in metres):
- GBH (Girth at Breast Height in metres): 6.38



ISO 9001

## Picture Reference: 83a



## **Tree Evaluation Score Sheet**

-	
Name of Tree:	Podocarpus totara (Totara)
Property Address:	22 George Street, Morrinsville
Legal Description:	Lot 1 DPS 2345
Assessment:	11318
Parcel:	23902

120

#### **Condition Evaluation**

Existing Tree Number:

Points	3	9	15	21	27	Score
Form	Poor	Moderate	Good	Very good	Specimen	15
Occurrence	Predominant	Common	Infrequent	Rare	Very Rare	9
Vigour/Vitality	Poor	Some	Good	Very good	Excellent	15
Function	Minor	Useful	Important	Significant	Major	15
Age (years)	10+	20+	40+	80+	100+	21
					Subtotal:	75

#### **Amenity Evaluation**

Points	3	9	15	21	27	Score
Stature (m)	3 to 8	9 to 14	15 to 20	21 to 26	27+	15
Visibility (km)	0.5	1	2	4	8	3
Proximity	Forest	Parkland	Group 10+	Group3+	Solitary	15
Role	Minor	Moderate	Important	Significant	Major	15
Climate	Minor	Moderate	Important	Significant	Major	3
				•	Subtotal:	51

#### **Notability Evaluation**

Points	3	9	15	21	27	Score
Feature	Local	District	Regional	National	International	0
Form	Local	District	Regional	National	International	0
Age 100+	Local	District	Regional	National	International	0
Association	Local	District	Regional	National	International	0
Commemoration	Local	District	Regional	National	International	0
Remnant	Local	District	Regional	National	International	0
Relict	Local	District	Regional	National	International	0
Source	Local	District	Regional	National	International	0
Rarity	Local	District	Regional	National	International	0
Endangered	Local	District	Regional	National	International	0
					Subtotal:	0

**Total Points** 

126

**Notability Comments:** 

Note: Only trees with particular values are awarded points under the notability evaluation criteria.

**General Comments** 

Height (in metres): Canopy Spread (in metres):

•

- 12.8 16
- GBH (Girth at Breast Height in metres): 5.15 @ 300mm






Quality ISO 9001



## Picture Reference: 120a



## **Tree Evaluation Score Sheet**

Existing Tree Number:	120
Name of Tree:	Quercus robur (Oak)
Property Address:	22 George Street, Morrinsville
Legal Description:	Lot 1 DPS 2345
Assessment:	11318
Parcel:	23902

### **Condition Evaluation**

Points	3	9	15	21	27	Score
Form	Poor	Moderate	Good	Very good	Specimen	9
Occurrence	Predominant	Common	Infrequent	Rare	Very Rare	9
Vigour/Vitality	Poor	Some	Good	Very good	Excellent	15
Function	Minor	Useful	Important	Significant	Major	15
Age (years)	10+	20+	40+	80+	100+	21
					Subtotal:	69

#### **Amenity Evaluation**

Points	3	9	15	21	27	Score
Stature (m)	3 to 8	9 to 14	15 to 20	21 to 26	27+	21
Visibility (km)	0.5	1	2	4	8	3
Proximity	Forest	Parkland	Group 10+	Group3+	Solitary	15
Role	Minor	Moderate	Important	Significant	Major	15
Climate	Minor	Moderate	Important	Significant	Major	9
	•	·		·	Subtotal:	<b>63</b>

#### **Notability Evaluation**

Points	3	9	15	21	27	Score
Feature	Local	District	Regional	National	International	0
Form	Local	District	Regional	National	International	0
Age 100+	Local	District	Regional	National	International	0
Association	Local	District	Regional	National	International	0
Commemoration	Local	District	Regional	National	International	0
Remnant	Local	District	Regional	National	International	0
Relict	Local	District	Regional	National	International	0
Source	Local	District	Regional	National	International	0
Rarity	Local	District	Regional	National	International	0
Endangered	Local	District	Regional	National	International	0
					Subtotal:	0

**Total Points** 

13

132

**Notability Comments:** 

Note: Only trees with particular values are awarded points under the notability evaluation criteria.

**General Comments** 

Height (in metres):

•

- Canopy Spread (in metres): 26
- GBH (Girth at Breast Height in metres): 4.80 @ 300mm



Quality ISO 9001



Picture Reference: 120b



## **Tree Evaluation Score Sheet**

	159
n	natamata
d	istrict council

Existing Tree Number: 121

Name of Tree:	Cedrus deodara (Cedar)
Property Address:	72 Coronation Road, Morrinsville
Legal Description:	Lot 48 DP 7445
Assessment:	11330
Parcel:	27581

#### **Condition Evaluation**

Points	3	9	15	21	27	Score
Form	Poor	Moderate	Good	Very good	Specimen	21
Occurrence	Predominant	Common	Infrequent	Rare	Very Rare	15
Vigour/Vitality	Poor	Some	Good	Very good	Excellent	15
Function	Minor	Useful	Important	Significant	Major	9
Age (years)	10+	20+	40+	80+	100+	15
					Subtotal:	75

#### **Amenity Evaluation**

Points	3	9	15	21	27	Score
Stature (m)	3 to 8	9 to 14	15 to 20	21 to 26	27+	21
Visibility (km)	0.5	1	2	4	8	3
Proximity	Forest	Parkland	Group 10+	Group3+	Solitary	21
Role	Minor	Moderate	Important	Significant	Major	15
Climate	Minor	Moderate	Important	Significant	Major	9
	·		·	•	Subtotal:	<b>69</b>

#### **Notability Evaluation**

Points	3	9	15	21	27	Score
Feature	Local	District	Regional	National	International	0
Form	Local	District	Regional	National	International	0
Age 100+	Local	District	Regional	National	International	0
Association	Local	District	Regional	National	International	0
Commemoration	Local	District	Regional	National	International	0
Remnant	Local	District	Regional	National	International	0
Relict	Local	District	Regional	National	International	0
Source	Local	District	Regional	National	International	0
Rarity	Local	District	Regional	National	International	0
Endangered	Local	District	Regional	National	International	0
					Subtotal:	0

**Total Points** 

23.01

144

**Notability Comments:** 

Note: Only trees with particular values are awarded points under the notability evaluation criteria.

**General Comments** 

•

- Height (in metres):
  - Canopy Spread (in metres): 20
- GBH (Girth at Breast Height in metres): 2.88





Picture Reference: 121a



# **Tree Evaluation Score Sheet**

	-	200	
į	na	tan	mata
0	distric	ct co	ouncil

Existing Tree Number: 121

Name of Tree:	Cedrus deodara (Cedar)
Property Address:	72 Coronation Road, Morrinsville
Legal Description:	Lot 48 DP 7445
Assessment:	11330
Parcel:	27581

## **Condition Evaluation**

Points	3	9	15	21	27	Score
Form	Poor	Moderate	Good	Very good	Specimen	15
Occurrence	Predominant	Common	Infrequent	Rare	Very Rare	15
Vigour/Vitality	Poor	Some	Good	Very good	Excellent	21
Function	Minor	Useful	Important	Significant	Major	9
Age (years)	10+	20+	40+	80+	100+	15
					Subtotal:	75

### **Amenity Evaluation**

Points	3	9	15	21	27	Score
Stature (m)	3 to 8	9 to 14	15 to 20	21 to 26	27+	21
Visibility (km)	0.5	1	2	4	8	3
Proximity	Forest	Parkland	Group 10+	Group3+	Solitary	21
Role	Minor	Moderate	Important	Significant	Major	15
Climate	Minor	Moderate	Important	Significant	Major	9
	·		·		Subtotal:	<b>69</b>

### **Notability Evaluation**

Points	3	9	15	21	27	Score
Feature	Local	District	Regional	National	International	0
Form	Local	District	Regional	National	International	0
Age 100+	Local	District	Regional	National	International	0
Association	Local	District	Regional	National	International	0
Commemoration	Local	District	Regional	National	International	0
Remnant	Local	District	Regional	National	International	0
Relict	Local	District	Regional	National	International	0
Source	Local	District	Regional	National	International	0
Rarity	Local	District	Regional	National	International	0
Endangered	Local	District	Regional	National	International	0
					Subtotal:	0

**Total Points** 

22.09

144

**Notability Comments:** 

Note: Only trees with particular values are awarded points under the notability evaluation criteria.

**General Comments** 

•

- Height (in metres):
  - Canopy Spread (in metres): 23
- GBH (Girth at Breast Height in metres): 4.1



# Picture Reference: 121b



# **Tree Evaluation Score Sheet**

Existing Tree Number:	125
Name of Tree:	Liquidambar styraciflua (Liquidamber)
Property Address:	49 Moorhouse Street, Morrinsville
Legal Description:	Lot 9 & 10 DP 17212
Assessment:	10744
Parcel:	27430 & 23328

## **Condition Evaluation**

Points	3	9	15	21	27	Score
Form	Poor	Moderate	Good	Very good	Specimen	21
Occurrence	Predominant	Common	Infrequent	Rare	Very Rare	9
Vigour/Vitality	Poor	Some	Good	Very good	Excellent	15
Function	Minor	Useful	Important	Significant	Major	9
Age (years)	10+	20+	40+	80+	100+	15
					Subtotal:	69

### **Amenity Evaluation**

Points	3	9	15	21	27	Score
Stature (m)	3 to 8	9 to 14	15 to 20	21 to 26	27+	27
Visibility (km)	0.5	1	2	4	8	9
Proximity	Forest	Parkland	Group 10+	Group3+	Solitary	21
Role	Minor	Moderate	Important	Significant	Major	15
Climate	Minor	Moderate	Important	Significant	Major	9
	•			•	Subtotal:	81

#### **Notability Evaluation**

Points	3	9	15	21	27	Score
Feature	Local	District	Regional	National	International	3
Form	Local	District	Regional	National	International	0
Age 100+	Local	District	Regional	National	International	0
Association	Local	District	Regional	National	International	0
Commemoration	Local	District	Regional	National	International	0
Remnant	Local	District	Regional	National	International	0
Relict	Local	District	Regional	National	International	0
Source	Local	District	Regional	National	International	0
Rarity	Local	District	Regional	National	International	0
Endangered	Local	District	Regional	National	International	0
					Subtotal:	3

**Total Points** 

21

28

**Notability Comments:** 

Note: Only trees with particular values are awarded points under the notability evaluation criteria.

**General Comments** 

Height (in metres):

•

- Canopy Spread (in metres):
- GBH (Girth at Breast Height in metres): 3.71



153







Picture Reference: 125a



# **Tree Evaluation Score Sheet**

Existing Tree Number:	125
Name of Tree:	Platanus hispanica (London Plane)
Property Address:	49 Moorhouse Street, Morrinsville
Legal Description:	Lot 9 & 10 DP 17212
Assessment:	10744
Parcel:	27430 & 23328

## **Condition Evaluation**

Points	3	9	15	21	27	Score
Form	Poor	Moderate	Good	Very good	Specimen	21
Occurrence	Predominant	Common	Infrequent	Rare	Very Rare	9
Vigour/Vitality	Poor	Some	Good	Very good	Excellent	15
Function	Minor	Useful	Important	Significant	Major	9
Age (years)	10+	20+	40+	80+	100+	21
					Subtotal:	75

### **Amenity Evaluation**

Points	3	9	15	21	27	Score
Stature (m)	3 to 8	9 to 14	15 to 20	21 to 26	27+	27
Visibility (km)	0.5	1	2	4	8	9
Proximity	Forest	Parkland	Group 10+	Group3+	Solitary	21
Role	Minor	Moderate	Important	Significant	Major	15
Climate	Minor	Moderate	Important	Significant	Major	9
	•			•	Subtotal:	81

### **Notability Evaluation**

Points	3	9	15	21	27	Score
Feature	Local	District	Regional	National	International	0
Form	Local	District	Regional	National	International	0
Age 100+	Local	District	Regional	National	International	0
Association	Local	District	Regional	National	International	0
Commemoration	Local	District	Regional	National	International	0
Remnant	Local	District	Regional	National	International	0
Relict	Local	District	Regional	National	International	0
Source	Local	District	Regional	National	International	0
Rarity	Local	District	Regional	National	International	0
Endangered	Local	District	Regional	National	International	0
					Subtotal:	0

**Total Points** 

24

27

**Notability Comments:** 

Note: Only trees with particular values are awarded points under the notability evaluation criteria.

**General Comments** 

Height (in metres):

•

- Canopy Spread (in metres):
- GBH (Girth at Breast Height in metres): 4.38

156





Picture Reference: 125b



# **Tree Evaluation Score Sheet**

	9	2	
m	ato	nr	nato
dist	rict of	D	Incil

Existing	Tree	Number:	126
----------	------	---------	-----

Name of Tree:	Magnolia grandiflora (Magnolia)
Property Address:	56 Moorhouse Street, Morrinsville
Legal Description:	RD 353
Assessment:	Road Reserve
Parcel:	Road Reserve

## **Condition Evaluation**

Points	3	9	15	21	27	Score
Form	Poor	Moderate	Good	Very good	Specimen	9
Occurrence	Predominant	Common	Infrequent	Rare	Very Rare	9
Vigour/Vitality	Poor	Some	Good	Very good	Excellent	9
Function	Minor	Useful	Important	Significant	Major	15
Age (years)	10+	20+	40+	80+	100+	21
					Subtotal:	63

### **Amenity Evaluation**

Points	3	9	15	21	27	Score
Stature (m)	3 to 8	9 to 14	15 to 20	21 to 26	27+	15
Visibility (km)	0.5	1	2	4	8	3
Proximity	Forest	Parkland	Group 10+	Group3+	Solitary	27
Role	Minor	Moderate	Important	Significant	Major	15
Climate	Minor	Moderate	Important	Significant	Major	9
				•	Subtotal:	54

Subtotal:

### **Notability Evaluation**

Points	3	9	15	21	27	Score
Feature	Local	District	Regional	National	International	0
Form	Local	District	Regional	National	International	0
Age 100+	Local	District	Regional	National	International	0
Association	Local	District	Regional	National	International	0
Commemoration	Local	District	Regional	National	International	0
Remnant	Local	District	Regional	National	International	0
Relict	Local	District	Regional	National	International	0
Source	Local	District	Regional	National	International	0
Rarity	Local	District	Regional	National	International	0
Endangered	Local	District	Regional	National	International	0
					Subtotal:	0

**Total Points** 

12.45

117

**Notability Comments:** 

Note: Only trees with particular values are awarded points under the notability evaluation criteria.

**General Comments** 

•

- Height (in metres):
  - Canopy Spread (in metres): 15
- GBH (Girth at Breast Height in metres): 3.77



Page 339



# **Tree Evaluation Score Sheet**

Existing Tree Number:	128
Name of Tree:	Phoenix canariensis (Phoenix Palm)
Property Address:	36 Moorhouse Street, Morrinsville
Legal Description:	Part Lot 107 DP 180
Assessment:	10933
Parcel:	23517

## **Condition Evaluation**

Points	3	9	15	21	27	Score
Form	Poor	Moderate	Good	Very good	Specimen	15
Occurrence	Predominant	Common	Infrequent	Rare	Very Rare	15
Vigour/Vitality	Poor	Some	Good	Very good	Excellent	15
Function	Minor	Useful	Important	Significant	Major	3
Age (years)	10+	20+	40+	80+	100+	21
					Subtotal:	<b>69</b>

### **Amenity Evaluation**

Points	3	9	15	21	27	Score
Stature (m)	3 to 8	9 to 14	15 to 20	21 to 26	27+	15
Visibility (km)	0.5	1	2	4	8	9
Proximity	Forest	Parkland	Group 10+	Group3+	Solitary	21
Role	Minor	Moderate	Important	Significant	Major	21
Climate	Minor	Moderate	Important	Significant	Major	3
				•	Subtotal:	<b>69</b>

### **Notability Evaluation**

Points	3	9	15	21	27	Score
Feature	Local	District	Regional	National	International	0
Form	Local	District	Regional	National	International	0
Age 100+	Local	District	Regional	National	International	0
Association	Local	District	Regional	National	International	0
Commemoration	Local	District	Regional	National	International	0
Remnant	Local	District	Regional	National	International	0
Relict	Local	District	Regional	National	International	0
Source	Local	District	Regional	National	International	0
Rarity	Local	District	Regional	National	International	0
Endangered	Local	District	Regional	National	International	0
					Subtotal:	0

**Total Points** 

138

**Notability Comments:** 

Note: Only trees with particular values are awarded points under the notability evaluation criteria.

**General Comments** 


•

- Height (in metres):
  - 18.19 8
- Canopy Spread (in metres): GBH (Girth at Breast Height in metres): 3.75

Page 341







# **Tree Evaluation Score Sheet**

	9	
n	nato	amata
p	ICK strict o	<b>D</b> council

Existing Tree Number:	136
-----------------------	-----

Name of Tree: Property Address:	Quercus robur (Oak) 61 Coronation Road, Morrinsville
Legal Description:	Lot 1 DPS 2244
Assessment:	10173
Parcel:	22757

## **Condition Evaluation**

Points	3	9	15	21	27	Score
Form	Poor	Moderate	Good	Very good	Specimen	15
Occurrence	Predominant	Common	Infrequent	Rare	Very Rare	9
Vigour/Vitality	Poor	Some	Good	Very good	Excellent	15
Function	Minor	Useful	Important	Significant	Major	9
Age (years)	10+	20+	40+	80+	100+	21
				-	Subtotal:	<b>69</b>

### **Amenity Evaluation**

Points	3	9	15	21	27	Score
Stature (m)	3 to 8	9 to 14	15 to 20	21 to 26	27+	21
Visibility (km)	0.5	1	2	4	8	3
Proximity	Forest	Parkland	Group 10+	Group3+	Solitary	21
Role	Minor	Moderate	Important	Significant	Major	21
Climate	Minor	Moderate	Important	Significant	Major	9
				•	Subtotal:	75

### **Notability Evaluation**

Points	3	9	15	21	27	Score
Feature	Local	District	Regional	National	International	0
Form	Local	District	Regional	National	International	0
Age 100+	Local	District	Regional	National	International	0
Association	Local	District	Regional	National	International	0
Commemoration	Local	District	Regional	National	International	0
Remnant	Local	District	Regional	National	International	0
Relict	Local	District	Regional	National	International	0
Source	Local	District	Regional	National	International	0
Rarity	Local	District	Regional	National	International	0
Endangered	Local	District	Regional	National	International	0
					Subtotal:	0

**Total Points** 

14.1

144

**Notability Comments:** 

Note: Only trees with particular values are awarded points under the notability evaluation criteria.

**General Comments** 

•

- Height (in metres):
- Canopy Spread (in metres): 25
- GBH (Girth at Breast Height in metres): 4.06





# **Tree Evaluation Score Sheet**

Existing Tree Number:	138
Name of Tree: Property Address: Legal Description: Assessment:	Quercus robur (Oak) 5 Elm Street, Morrinsville Lot 1 DPS 59997 12189
Parcel:	24773

### **Condition Evaluation**

Points	3	9	15	21	27	Score
Form	Poor	Moderate	Good	Very good	Specimen	15
Occurrence	Predominant	Common	Infrequent	Rare	Very Rare	9
Vigour/Vitality	Poor	Some	Good	Very good	Excellent	15
Function	Minor	Useful	Important	Significant	Major	15
Age (years)	10+	20+	40+	80+	100+	21
					Subtotal:	75

### **Amenity Evaluation**

Points	3	9	15	21	27	Score
Stature (m)	3 to 8	9 to 14	15 to 20	21 to 26	27+	27
Visibility (km)	0.5	1	2	4	8	9
Proximity	Forest	Parkland	Group 10+	Group3+	Solitary	15
Role	Minor	Moderate	Important	Significant	Major	21
Climate	Minor	Moderate	Important	Significant	Major	9
				•	Subtotal:	81

### **Notability Evaluation**

Points	3	9	15	21	27	Score
Feature	Local	District	Regional	National	International	3
Form	Local	District	Regional	National	International	0
Age 100+	Local	District	Regional	National	International	0
Association	Local	District	Regional	National	International	0
Commemoration	Local	District	Regional	National	International	0
Remnant	Local	District	Regional	National	International	0
Relict	Local	District	Regional	National	International	0
Source	Local	District	Regional	National	International	0
Rarity	Local	District	Regional	National	International	0
Endangered	Local	District	Regional	National	International	0
					Subtotal:	3

**Total Points** 

19.2

**Notability Comments:** 

Note: Only trees with particular values are awarded points under the notability evaluation criteria.

**General Comments** 

•

- Height (in metres):
- Canopy Spread (in metres): 29
- GBH (Girth at Breast Height in metres): 5.12

Page 345

159







# **Tree Evaluation Score Sheet**

Existing Tree Number:	146
Name of Tree:	Dacrydium cupressinum (Rimu)
Property Address:	11 Page Street, Morrinsville
Legal Description:	Lot 1 DP 28345
Assessment:	9749
Parcel:	22333

## **Condition Evaluation**

Points	3	9	15	21	27	Score
Form	Poor	Moderate	Good	Very good	Specimen	9
Occurrence	Predominant	Common	Infrequent	Rare	Very Rare	15
Vigour/Vitality	Poor	Some	Good	Very good	Excellent	15
Function	Minor	Useful	Important	Significant	Major	9
Age (years)	10+	20+	40+	80+	100+	15
					Subtotal:	63

### **Amenity Evaluation**

Points	3	9	15	21	27	Score
Stature (m)	3 to 8	9 to 14	15 to 20	21 to 26	27+	15
Visibility (km)	0.5	1	2	4	8	3
Proximity	Forest	Parkland	Group 10+	Group3+	Solitary	21
Role	Minor	Moderate	Important	Significant	Major	15
Climate	Minor	Moderate	Important	Significant	Major	3
	÷	·		·	Subtotal:	57

### **Notability Evaluation**

Points	3	9	15	21	27	Score
Feature	Local	District	Regional	National	International	0
Form	Local	District	Regional	National	International	0
Age 100+	Local	District	Regional	National	International	0
Association	Local	District	Regional	National	International	0
Commemoration	Local	District	Regional	National	International	0
Remnant	Local	District	Regional	National	International	0
Relict	Local	District	Regional	National	International	0
Source	Local	District	Regional	National	International	0
Rarity	Local	District	Regional	National	International	0
Endangered	Local	District	Regional	National	International	0
					Subtotal:	0

**Total Points** 

120

**Notability Comments:** 

Note: Only trees with particular values are awarded points under the notability evaluation criteria.

**General Comments** 

Height (in metres): Canopy Spread (in metres):

•

- 13.8 16
- GBH (Girth at Breast Height in metres): 4.2 @300mm







# **Tree Evaluation Score Sheet**

Existing Tree Number:	155
Name of Tree:	Casuarina cunninghamiana (Sheoke)
Property Address:	45 David Street, Morrinsville
Legal Description:	Part Lot 5 DP 24498
Assessment:	10212
Parcel:	27550

## **Condition Evaluation**

Points	3	9	15	21	27	Score
Form	Poor	Moderate	Good	Very good	Specimen	9
Occurrence	Predominant	Common	Infrequent	Rare	Very Rare	15
Vigour/Vitality	Poor	Some	Good	Very good	Excellent	15
Function	Minor	Useful	Important	Significant	Major	9
Age (years)	10+	20+	40+	80+	100+	15
					Subtotal:	63

### **Amenity Evaluation**

Points	3	9	15	21	27	Score
Stature (m)	3 to 8	9 to 14	15 to 20	21 to 26	27+	15
Visibility (km)	0.5	1	2	4	8	3
Proximity	Forest	Parkland	Group 10+	Group3+	Solitary	21
Role	Minor	Moderate	Important	Significant	Major	15
Climate	Minor	Moderate	Important	Significant	Major	9
				•	Subtotal:	48

## Notability Evaluation

Points	3	9	15	21	27	Score
Feature	Local	District	Regional	National	International	0
Form	Local	District	Regional	National	International	0
Age 100+	Local	District	Regional	National	International	0
Association	Local	District	Regional	National	International	0
Commemoration	Local	District	Regional	National	International	0
Remnant	Local	District	Regional	National	International	0
Relict	Local	District	Regional	National	International	0
Source	Local	District	Regional	National	International	0
Rarity	Local	District	Regional	National	International	0
Endangered	Local	District	Regional	National	International	0
					Subtotal:	0

Total Points

ints

**Notability Comments:** 

**Note**: Only trees with particular values are awarded points under the notability evaluation criteria.

**General Comments** 

Height (in metres):

•

- 17.15 14
- Canopy Spread (in metres): 14
  GBH (Girth at Breast Height in metres): 3.14 @ 300mm




111

ISO 9001



# Picture Reference: 155e



# **Tree Evaluation Score Sheet**

-	
Name of Tree:	Quercus palustris (Pin Oak)
Property Address:	45 David Street, Morrinsville
Legal Description:	Part Lot 5 DP 24498
Assessment:	10212
Parcel:	22796

155

## **Condition Evaluation**

Existing Tree Number:

Points	3	9	15	21	27	Score
Form	Poor	Moderate	Good	Very good	Specimen	9
Occurrence	Predominant	Common	Infrequent	Rare	Very Rare	9
Vigour/Vitality	Poor	Some	Good	Very good	Excellent	15
Function	Minor	Useful	Important	Significant	Major	9
Age (years)	10+	20+	40+	80+	100+	15
					Subtotal:	57

### **Amenity Evaluation**

Points	3	9	15	21	27	Score
Stature (m)	3 to 8	9 to 14	15 to 20	21 to 26	27+	21
Visibility (km)	0.5	1	2	4	8	3
Proximity	Forest	Parkland	Group 10+	Group3+	Solitary	15
Role	Minor	Moderate	Important	Significant	Major	15
Climate	Minor	Moderate	Important	Significant	Major	9
				•	Subtotal:	<b>63</b>

### **Notability Evaluation**

Points	3	9	15	21	27	Score
Feature	Local	District	Regional	National	International	0
Form	Local	District	Regional	National	International	0
Age 100+	Local	District	Regional	National	International	0
Association	Local	District	Regional	National	International	0
Commemoration	Local	District	Regional	National	International	0
Remnant	Local	District	Regional	National	International	0
Relict	Local	District	Regional	National	International	0
Source	Local	District	Regional	National	International	0
Rarity	Local	District	Regional	National	International	0
Endangered	Local	District	Regional	National	International	0
					Subtotal:	0

Total Points

20

24

oints

Notability Comments:

**Note**: Only trees with particular values are awarded points under the notability evaluation criteria.

**General Comments** 

•

- Height (in metres):
- Canopy Spread (in metres):
- GBH (Girth at Breast Height in metres): 2.77

Page 351

120





Picture Reference: 155d



# **Tree Evaluation Score Sheet**

Existing Tree Number:	155
Name of Tree:	Liquidambar styraciflua (Liquidamber)
Property Address:	45 David Street, Morrinsville
Legal Description:	Part Lot 5 DP 24498
Assessment:	10212
Parcel:	22796

## **Condition Evaluation**

Points	3	9	15	21	27	Score
Form	Poor	Moderate	Good	Very good	Specimen	9
Occurrence	Predominant	Common	Infrequent	Rare	Very Rare	9
Vigour/Vitality	Poor	Some	Good	Very good	Excellent	15
Function	Minor	Useful	Important	Significant	Major	9
Age (years)	10+	20+	40+	80+	100+	15
					Subtotal:	57

### **Amenity Evaluation**

Points	3	9	15	21	27	Score
Stature (m)	3 to 8	9 to 14	15 to 20	21 to 26	27+	21
Visibility (km)	0.5	1	2	4	8	3
Proximity	Forest	Parkland	Group 10+	Group3+	Solitary	15
Role	Minor	Moderate	Important	Significant	Major	15
Climate	Minor	Moderate	Important	Significant	Major	9
				•	Subtotal:	<b>63</b>

## **Notability Evaluation**

Points	3	9	15	21	27	Score
Feature	Local	District	Regional	National	International	0
Form	Local	District	Regional	National	International	0
Age 100+	Local	District	Regional	National	International	0
Association	Local	District	Regional	National	International	0
Commemoration	Local	District	Regional	National	International	0
Remnant	Local	District	Regional	National	International	0
Relict	Local	District	Regional	National	International	0
Source	Local	District	Regional	National	International	0
Rarity	Local	District	Regional	National	International	0
Endangered	Local	District	Regional	National	International	0
					Subtotal:	0

Total Points

16.6

oints

**Notability Comments:** 

**Note**: Only trees with particular values are awarded points under the notability evaluation criteria.

**General Comments** 

•

- Height (in metres):
- Canopy Spread (in metres): 22
- GBH (Girth at Breast Height in metres): 2.61



120

matamata


district council

piako





Picture Reference: 155c



# **Tree Evaluation Score Sheet**

-	
Name of Tree:	Quercus palustris (Pin Oak)
Property Address:	45 David Street, Morrinsville
Legal Description:	Part Lot 5 DP 24498
Assessment:	10212
Parcel:	22796

155

## **Condition Evaluation**

Existing Tree Number:

Points	3	9	15	21	27	Score
Form	Poor	Moderate	Good	Very good	Specimen	9
Occurrence	Predominant	Common	Infrequent	Rare	Very Rare	9
Vigour/Vitality	Poor	Some	Good	Very good	Excellent	15
Function	Minor	Useful	Important	Significant	Major	9
Age (years)	10+	20+	40+	80+	100+	15
					Subtotal:	57

### **Amenity Evaluation**

Points	3	9	15	21	27	Score
Stature (m)	3 to 8	9 to 14	15 to 20	21 to 26	27+	27
Visibility (km)	0.5	1	2	4	8	3
Proximity	Forest	Parkland	Group 10+	Group3+	Solitary	15
Role	Minor	Moderate	Important	Significant	Major	15
Climate	Minor	Moderate	Important	Significant	Major	9
	•	•		•	Subtotal:	<b>69</b>

### **Notability Evaluation**

Points	3	9	15	21	27	Score
Feature	Local	District	Regional	National	International	0
Form	Local	District	Regional	National	International	0
Age 100+	Local	District	Regional	National	International	0
Association	Local	District	Regional	National	International	0
Commemoration	Local	District	Regional	National	International	0
Remnant	Local	District	Regional	National	International	0
Relict	Local	District	Regional	National	International	0
Source	Local	District	Regional	National	International	0
Rarity	Local	District	Regional	National	International	0
Endangered	Local	District	Regional	National	International	0
					Subtotal:	0

**Total Points** 

21.6

126

**Notability Comments:** 

Note: Only trees with particular values are awarded points under the notability evaluation criteria.

**General Comments** 

•

- Height (in metres):
- Canopy Spread (in metres): 27
- GBH (Girth at Breast Height in metres): 3.51

Quality

ISO 9001



Picture Reference: 155a



# **Tree Evaluation Score Sheet**

Name of Tree:	Quercus rubrum (Red Oak)
Property Address:	45 David Street, Morrinsville
Legal Description:	Part Lot 5 DP 24498
Assessment:	10212
Parcel:	22796

155

## **Condition Evaluation**

Existing Tree Number:

Points	3	9	15	21	27	Score
Form	Poor	Moderate	Good	Very good	Specimen	15
Occurrence	Predominant	Common	Infrequent	Rare	Very Rare	9
Vigour/Vitality	Poor	Some	Good	Very good	Excellent	15
Function	Minor	Useful	Important	Significant	Major	9
Age (years)	10+	20+	40+	80+	100+	15
					Subtotal:	63

### **Amenity Evaluation**

Points	3	9	15	21	27	Score
Stature (m)	3 to 8	9 to 14	15 to 20	21 to 26	27+	27
Visibility (km)	0.5	1	2	4	8	3
Proximity	Forest	Parkland	Group 10+	Group3+	Solitary	15
Role	Minor	Moderate	Important	Significant	Major	15
Climate	Minor	Moderate	Important	Significant	Major	9
	•	•		•	Subtotal:	<b>69</b>

Subtotal:

### **Notability Evaluation**

Points	3	9	15	21	27	Score
Feature	Local	District	Regional	National	International	0
Form	Local	District	Regional	National	International	0
Age 100+	Local	District	Regional	National	International	0
Association	Local	District	Regional	National	International	0
Commemoration	Local	District	Regional	National	International	0
Remnant	Local	District	Regional	National	International	0
Relict	Local	District	Regional	National	International	0
Source	Local	District	Regional	National	International	0
Rarity	Local	District	Regional	National	International	0
Endangered	Local	District	Regional	National	International	0
					Subtotal:	0

**Total Points** 

19.1

132

**Notability Comments:** 

Note: Only trees with particular values are awarded points under the notability evaluation criteria.

**General Comments** 

•

- Height (in metres):
- Canopy Spread (in metres): 29
- GBH (Girth at Breast Height in metres): 4.4







Picture Reference: 155b



# **Tree Evaluation Score Sheet**

Existing Tree Number:	156
Name of Tree:	Castanea sativa (Sweet Chestnut)
Property Address:	39 Coronation Road, Morrinsville
Legal Description:	Part Lot 30 DP 7150
Assessment:	10160
Parcel:	22744

## **Condition Evaluation**

Points	3	9	15	21	27	Score
Form	Poor	Moderate	Good	Very good	Specimen	15
Occurrence	Predominant	Common	Infrequent	Rare	Very Rare	15
Vigour/Vitality	Poor	Some	Good	Very good	Excellent	15
Function	Minor	Useful	Important	Significant	Major	9
Age (years)	10+	20+	40+	80+	100+	21
					Subtotal:	75

### **Amenity Evaluation**

Points	3	9	15	21	27	Score
Stature (m)	3 to 8	9 to 14	15 to 20	21 to 26	27+	27
Visibility (km)	0.5	1	2	4	8	3
Proximity	Forest	Parkland	Group 10+	Group3+	Solitary	21
Role	Minor	Moderate	Important	Significant	Major	15
Climate	Minor	Moderate	Important	Significant	Major	3
		·			Subtotal:	<b>69</b>

# Notability Evaluation

Points	3	9	15	21	27	Score
Feature	Local	District	Regional	National	International	0
Form	Local	District	Regional	National	International	0
Age 100+	Local	District	Regional	National	International	0
Association	Local	District	Regional	National	International	0
Commemoration	Local	District	Regional	National	International	0
Remnant	Local	District	Regional	National	International	0
Relict	Local	District	Regional	National	International	0
Source	Local	District	Regional	National	International	0
Rarity	Local	District	Regional	National	International	0
Endangered	Local	District	Regional	National	International	0
					Subtotal:	0

Total Points

17.79

144

**Notability Comments:** 

**Note**: Only trees with particular values are awarded points under the notability evaluation criteria.

**General Comments** 

•

- Height (in metres):
  - Canopy Spread (in metres): 27
- GBH (Girth at Breast Height in metres): 5.77



Quality

ISO 9001





# **Tree Evaluation Score Sheet**

200
matamata piako
district council

Existing Tree Number: 157

Name of Tree: Property Address: Legal Description:	Quercus robur (Oak) 40 Coronation Road, Morrinsville Part Lot 21 DP 7150
Assessment:	10454
Parcel:	23038

## **Condition Evaluation**

Points	3	9	15	21	27	Score
Form	Poor	Moderate	Good	Very good	Specimen	15
Occurrence	Predominant	Common	Infrequent	Rare	Very Rare	9
Vigour/Vitality	Poor	Some	Good	Very good	Excellent	15
Function	Minor	Useful	Important	Significant	Major	9
Age (years)	10+	20+	40+	80+	100+	21
					Subtotal:	69

### **Amenity Evaluation**

Points	3	9	15	21	27	Score
Stature (m)	3 to 8	9 to 14	15 to 20	21 to 26	27+	21
Visibility (km)	0.5	1	2	4	8	3
Proximity	Forest	Parkland	Group 10+	Group3+	Solitary	21
Role	Minor	Moderate	Important	Significant	Major	15
Climate	Minor	Moderate	Important	Significant	Major	3
	÷	÷	-	•	Subtotal:	63

### **Notability Evaluation**

Points	3	9	15	21	27	Score
Feature	Local	District	Regional	National	International	0
Form	Local	District	Regional	National	International	0
Age 100+	Local	District	Regional	National	International	0
Association	Local	District	Regional	National	International	0
Commemoration	Local	District	Regional	National	International	0
Remnant	Local	District	Regional	National	International	0
Relict	Local	District	Regional	National	International	0
Source	Local	District	Regional	National	International	0
Rarity	Local	District	Regional	National	International	0
Endangered	Local	District	Regional	National	International	0
					Subtotal:	0

**Total Points** 

19.8

132

**Notability Comments:** 

Note: Only trees with particular values are awarded points under the notability evaluation criteria.

**General Comments** 

•

- Height (in metres):
- Canopy Spread (in metres): 25
- GBH (Girth at Breast Height in metres): 5.2







# **Tree Evaluation Score Sheet**

Existing Tree Number:	158
Name of Tree:	Quercus robur (Oak)
Property Address:	1 Bank Street, Morrinsville
Legal Description:	Lot 3 DP 13122
Assessment:	10571
Parcel:	23155

## **Condition Evaluation**

Points	3	9	15	21	27	Score
Form	Poor	Moderate	Good	Very good	Specimen	15
Occurrence	Predominant	Common	Infrequent	Rare	Very Rare	9
Vigour/Vitality	Poor	Some	Good	Very good	Excellent	15
Function	Minor	Useful	Important	Significant	Major	9
Age (years)	10+	20+	40+	80+	100+	21
					Subtotal:	69

### **Amenity Evaluation**

Points	3	9	15	21	27	Score
Stature (m)	3 to 8	9 to 14	15 to 20	21 to 26	27+	27
Visibility (km)	0.5	1	2	4	8	3
Proximity	Forest	Parkland	Group 10+	Group3+	Solitary	21
Role	Minor	Moderate	Important	Significant	Major	15
Climate	Minor	Moderate	Important	Significant	Major	3
				•	Subtotal:	<b>69</b>

### **Notability Evaluation**

Points	3	9	15	21	27	Score
Feature	Local	District	Regional	National	International	0
Form	Local	District	Regional	National	International	0
Age 100+	Local	District	Regional	National	International	0
Association	Local	District	Regional	National	International	0
Commemoration	Local	District	Regional	National	International	0
Remnant	Local	District	Regional	National	International	0
Relict	Local	District	Regional	National	International	0
Source	Local	District	Regional	National	International	0
Rarity	Local	District	Regional	National	International	0
Endangered	Local	District	Regional	National	International	0
					Subtotal:	0

**Total Points** 

16.89

138

**Notability Comments:** 

Note: Only trees with particular values are awarded points under the notability evaluation criteria.

**General Comments** 

•

- Height (in metres):
  - Canopy Spread (in metres): 31
- GBH (Girth at Breast Height in metres): 5.32







# **Tree Evaluation Score Sheet**

Existing Tree Number:

matamata piako district council

Name of Tree: Property Address: Legal Description: Assessment: Parcel:

Quercus robur (Oak)

6077 18661

212

171 Scott Road, Morrinsville

UPERSEDED

# **Condition Evaluation**

Points	3	9	15	21	27	Score
Form	Poor	Moderate	Good	Very good	Specimen	9
Occurrence	Predominant	Common	Infrequent	Rare	Very Rare	9
Vigour/Vitality	Poor	Some	Good	Very good	Excellent	15
Function	Minor	Useful	Important	Significant	Major	9
Age (years)	10+	20+	40+	80+	100+	21
					Subtotal:	63

## **Amenity Evaluation**

Points	3	9	15	21	27	Score
Stature (m)	3 to 8	9 to 14	15 to 20	21 to 26	27+	21
Visibility (km)	0.5	1	2	4	8	9
Proximity	Forest	Parkland	Group 10+	Group3+	Solitary	21
Role	Minor	Moderate	Important	Significant	Major	15
Climate	Minor	Moderate	Important	Significant	Major	3
	•	•		•	Subtotal:	<b>69</b>

## **Notability Evaluation**

Points	3	9	15	21	27	Score
Feature	Local	District	Regional	National	International	0
Form	Local	District	Regional	National	International	0
Age 100+	Local	District	Regional	National	International	0
Association	Local	District	Regional	National	International	0
Commemoration	Local	District	Regional	National	International	0
Remnant	Local	District	Regional	National	International	0
Relict	Local	District	Regional	National	International	0
Source	Local	District	Regional	National	International	0
Rarity	Local	District	Regional	National	International	0
Endangered	Local	District	Regional	National	International	0
					Subtotal:	0

**Total Points** 

16.6

132

**Notability Comments:** 

Note: Only trees with particular values are awarded points under the notability evaluation criteria.

**General Comments** 

•

- Height (in metres):
- Canopy Spread (in metres): 23
- GBH (Girth at Breast Height in metres): 4.46



Page 366

2

# **Tree Evaluation Score Sheet**

Existing Tree Number:

Name of Tree: Property Address: Legal Description: Assessment: Parcel:

Quercus robur (Oak) 171 Scott Road, Morrinsville

6077 18661

212

PERSEDED

# **Condition Evaluation**

Points	3	9	15	21	27	Score
Form	Poor	Moderate	Good	Very good	Specimen	15
Occurrence	Predominant	Common	Infrequent	Rare	Very Rare	9
Vigour/Vitality	Poor	Some	Good	Very good	Excellent	15
Function	Minor	Useful	Important	Significant	Major	9
Age (years)	10+	20+	40+	80+	100+	21
					Subtotal:	<b>69</b>

## **Amenity Evaluation**

Points	3	9	15	21	27	Score
Stature (m)	3 to 8	9 to 14	15 to 20	21 to 26	27+	21
Visibility (km)	0.5	1	2	4	8	9
Proximity	Forest	Parkland	Group 10+	Group3+	Solitary	21
Role	Minor	Moderate	Important	Significant	Major	15
Climate	Minor	Moderate	Important	Significant	Major	3
	•	•			Subtotal:	<b>69</b>

### **Notability Evaluation**

Points	3	9	15	21	27	Score
Feature	Local	District	Regional	National	International	0
Form	Local	District	Regional	National	International	0
Age 100+	Local	District	Regional	National	International	0
Association	Local	District	Regional	National	International	0
Commemoration	Local	District	Regional	National	International	0
Remnant	Local	District	Regional	National	International	0
Relict	Local	District	Regional	National	International	0
Source	Local	District	Regional	National	International	0
Rarity	Local	District	Regional	National	International	0
Endangered	Local	District	Regional	National	International	0
					Subtotal:	0

**Total Points** 

16

21

138

**Notability Comments:** 

Note: Only trees with particular values are awarded points under the notability evaluation criteria.

**General Comments** 

•

- Height (in metres):
- Canopy Spread (in metres):
- GBH (Girth at Breast Height in metres): 4.64





Page 368

2

# **Tree Evaluation Score Sheet**

212

Existing Tree Number:

Name of Tree: Property Address: Legal Description: Assessment: Parcel:

Quercus robur (Oak) 171 Scott Road, Morrinsville

6077 **JPERSEDED** 18661

**Condition Evaluation** 

Points	3	9	15	21	27	Score
Form	Poor	Moderate	Good	Very good	Specimen	15
Occurrence	Predominant	Common	Infrequent	Rare	Very Rare	9
Vigour/Vitality	Poor	Some	Good	Very good	Excellent	15
Function	Minor	Useful	Important	Significant	Major	9
Age (years)	10+	20+	40+	80+	100+	21
					Subtotal:	<b>69</b>

## **Amenity Evaluation**

Points	3	9	15	21	27	Score
Stature (m)	3 to 8	9 to 14	15 to 20	21 to 26	27+	21
Visibility (km)	0.5	1	2	4	8	9
Proximity	Forest	Parkland	Group 10+	Group3+	Solitary	21
Role	Minor	Moderate	Important	Significant	Major	15
Climate	Minor	Moderate	Important	Significant	Major	3
		·			Subtotal:	<b>69</b>

### **Notability Evaluation**

Points	3	9	15	21	27	Score
Feature	Local	District	Regional	National	International	0
Form	Local	District	Regional	National	International	0
Age 100+	Local	District	Regional	National	International	0
Association	Local	District	Regional	National	International	0
Commemoration	Local	District	Regional	National	International	0
Remnant	Local	District	Regional	National	International	0
Relict	Local	District	Regional	National	International	0
Source	Local	District	Regional	National	International	0
Rarity	Local	District	Regional	National	International	0
Endangered	Local	District	Regional	National	International	0
					Subtotal:	0

**Total Points** 

17.6

138

**Notability Comments:** 

Note: Only trees with particular values are awarded points under the notability evaluation criteria.

**General Comments** 

•

- Height (in metres):
- Canopy Spread (in metres): 25
- GBH (Girth at Breast Height in metres): 5.2





Quality ISO 9001



Page 370

2

# **Tree Evaluation Score Sheet**

Existing Tree Number:	212
Name of Tree: Property Address: Legal Description:	Quercus robur (Oak) 171 Scott Road, Morrinsville
Assessment:	6077
Parcel:	18661

## **Condition Evaluation**

Points	3	9	15	21	27	Score
Form	Poor	Moderate	Good	Very good	Specimen	9
Occurrence	Predominant	Common	Infrequent	Rare	Very Rare	9
Vigour/Vitality	Poor	Some	Good	Very good	Excellent	15
Function	Minor	Useful	Important	Significant	Major	9
Age (years)	10+	20+	40+	80+	100+	27
					Subtotal:	69

### **Amenity Evaluation**

Points	3	9	15	21	27	Score
Stature (m)	3 to 8	9 to 14	15 to 20	21 to 26	27+	21
Visibility (km)	0.5	1	2	4	8	9
Proximity	Forest	Parkland	Group 10+	Group3+	Solitary	21
Role	Minor	Moderate	Important	Significant	Major	15
Climate	Minor	Moderate	Important	Significant	Major	3
				•	Subtotal:	<b>69</b>

## **Notability Evaluation**

Points	3	9	15	21	27	Score
Feature	Local	District	Regional	National	International	0
Form	Local	District	Regional	National	International	0
Age 100+	Local	District	Regional	National	International	9
Association	Local	District	Regional	National	International	0
Commemoration	Local	District	Regional	National	International	0
Remnant	Local	District	Regional	National	International	0
Relict	Local	District	Regional	National	International	0
Source	Local	District	Regional	National	International	0
Rarity	Local	District	Regional	National	International	0
Endangered	Local	District	Regional	National	International	0
					Subtotal:	9

Total Points

16.6

ints

Notability Comments:

**Note**: Only trees with particular values are awarded points under the notability evaluation criteria.

**General Comments** 

•

- Height (in metres):
- Canopy Spread (in metres): 23
- GBH (Girth at Breast Height in metres): 4.46



147



matamata piako district council



Picture Reference: 212b



Page 372

2

# **Tree Evaluation Score Sheet**

Existing Tree Number:	212
Name of Tree: Property Address: Legal Description:	Quercus robur (Oak) 171 Scott Road, Morrinsville
Assessment:	6077
Parcel:	18661

## **Condition Evaluation**

Points	3	9	15	21	27	Score
Form	Poor	Moderate	Good	Very good	Specimen	15
Occurrence	Predominant	Common	Infrequent	Rare	Very Rare	9
Vigour/Vitality	Poor	Some	Good	Very good	Excellent	15
Function	Minor	Useful	Important	Significant	Major	9
Age (years)	10+	20+	40+	80+	100+	27
					Subtotal:	75

#### **Amenity Evaluation**

Points	3	9	15	21	27	Score
Stature (m)	3 to 8	9 to 14	15 to 20	21 to 26	27+	21
Visibility (km)	0.5	1	2	4	8	9
Proximity	Forest	Parkland	Group 10+	Group3+	Solitary	21
Role	Minor	Moderate	Important	Significant	Major	15
Climate	Minor	Moderate	Important	Significant	Major	3
				•	Subtotal:	<b>69</b>

### **Notability Evaluation**

Points	3	9	15	21	27	Score
Feature	Local	District	Regional	National	International	0
Form	Local	District	Regional	National	International	0
Age 100+	Local	District	Regional	National	International	9
Association	Local	District	Regional	National	International	0
Commemoration	Local	District	Regional	National	International	0
Remnant	Local	District	Regional	National	International	0
Relict	Local	District	Regional	National	International	0
Source	Local	District	Regional	National	International	0
Rarity	Local	District	Regional	National	International	0
Endangered	Local	District	Regional	National	International	0
					Subtotal:	9

Total Points

16

21

nts

**Notability Comments:** 

**Note**: Only trees with particular values are awarded points under the notability evaluation criteria.

**General Comments** 

•

- Height (in metres):
- Canopy Spread (in metres):
- GBH (Girth at Breast Height in metres): 4.64

Page 373

153



ISO 9001



Picture Reference: 212a



# **Tree Evaluation Score Sheet**

Existing Tree Number:	212
Name of Tree: Property Address: Legal Description:	Quercus robur (Oak) 171 Scott Road, Morrinsville
Assessment:	6077
Parcel:	18661

## **Condition Evaluation**

Points	3	9	15	21	27	Score
Form	Poor	Moderate	Good	Very good	Specimen	15
Occurrence	Predominant	Common	Infrequent	Rare	Very Rare	9
Vigour/Vitality	Poor	Some	Good	Very good	Excellent	15
Function	Minor	Useful	Important	Significant	Major	9
Age (years)	10+	20+	40+	80+	100+	27
					Subtotal:	75

### **Amenity Evaluation**

Points	3	9	15	21	27	Score
Stature (m)	3 to 8	9 to 14	15 to 20	21 to 26	27+	21
Visibility (km)	0.5	1	2	4	8	9
Proximity	Forest	Parkland	Group 10+	Group3+	Solitary	21
Role	Minor	Moderate	Important	Significant	Major	15
Climate	Minor	Moderate	Important	Significant	Major	3
				•	Subtotal:	<b>69</b>

### **Notability Evaluation**

Points	3	9	15	21	27	Score
Feature	Local	District	Regional	National	International	0
Form	Local	District	Regional	National	International	0
Age 100+	Local	District	Regional	National	International	9
Association	Local	District	Regional	National	International	0
Commemoration	Local	District	Regional	National	International	0
Remnant	Local	District	Regional	National	International	0
Relict	Local	District	Regional	National	International	0
Source	Local	District	Regional	National	International	0
Rarity	Local	District	Regional	National	International	0
Endangered	Local	District	Regional	National	International	0
					Subtotal:	9

Total Points

17.6

oints

**Notability Comments:** 

**Note**: Only trees with particular values are awarded points under the notability evaluation criteria.

**General Comments** 

•

- Height (in metres):
- Canopy Spread (in metres): 25
- GBH (Girth at Breast Height in metres): 5.2



153

matamata

district council

piako





ISO 9001

# Picture Reference: 212c



## **Tree Evaluation Score Sheet**



Existing Tree Number: 215

Name of Tree:	Fagus sylvatica (Common Beech)
Property Address:	2994 State Highway 26, RD 4, Morrinsville 3374
Legal Description:	Dsc: PT MAUNGATAPU
Assessment:	5977
Parcel:	18561

## **Condition Evaluation**

Points	3	9	15	21	27	Score
Form	Poor	Moderate	Good	Very good	Specimen	15
Occurrence	Predominant	Common	Infrequent	Rare	Very Rare	15
Vigour/Vitality	Poor	Some	Good	Very good	Excellent	15
Function	Minor	Useful	Important	Significant	Major	9
Age (years)	10+	20+	40+	80+	100+	21
					Subtotal:	75

### **Amenity Evaluation**

Points	3	9	15	21	27	Score
Stature (m)	3 to 8	9 to 14	15 to 20	21 to 26	27+	27
Visibility (km)	0.5	1	2	4	8	3
Proximity	Forest	Parkland	Group 10+	Group3+	Solitary	15
Role	Minor	Moderate	Important	Significant	Major	21
Climate	Minor	Moderate	Important	Significant	Major	9
	-	•			Subtotal:	75

### **Notability Evaluation**

Points	3	9	15	21	27	Score
Feature	Local	District	Regional	National	International	9
Form	Local	District	Regional	National	International	0
Age 100+	Local	District	Regional	National	International	0
Association	Local	District	Regional	National	International	0
Commemoration	Local	District	Regional	National	International	0
Remnant	Local	District	Regional	National	International	0
Relict	Local	District	Regional	National	International	0
Source	Local	District	Regional	National	International	0
Rarity	Local	District	Regional	National	International	0
Endangered	Local	District	Regional	National	International	0
					Subtotal:	9

**Total Points** 

27.7

159

**Notability Comments:** 


Note: Only trees with particular values are awarded points under the notability evaluation criteria.

**General Comments** 

•

- Height (in metres):
- Canopy Spread (in metres): 20
- GBH (Girth at Breast Height in metres): 3.88





# **Tree Evaluation Score Sheet**

Existing Tree Number:	219
Name of Tree: Property Address: Legal Description: Assessment: Parcel:	Liriodendron tulipifera (Tulip Tree) 32 David Street, Morrinsvill Lot 10 DPS 7450 10226 22810
Parcel:	22810

## **Condition Evaluation**

Points	3	9	15	21	27	Score
Form	Poor	Moderate	Good	Very good	Specimen	15
Occurrence	Predominant	Common	Infrequent	Rare	Very Rare	15
Vigour/Vitality	Poor	Some	Good	Very good	Excellent	15
Function	Minor	Useful	Important	Significant	Major	9
Age (years)	10+	20+	40+	80+	100+	21
					Subtotal:	75

### **Amenity Evaluation**

Points	3	9	15	21	27	Score
Stature (m)	3 to 8	9 to 14	15 to 20	21 to 26	27+	21
Visibility (km)	0.5	1	2	4	8	9
Proximity	Forest	Parkland	Group 10+	Group3+	Solitary	21
Role	Minor	Moderate	Important	Significant	Major	21
Climate	Minor	Moderate	Important	Significant	Major	9
		·		•	Subtotal:	81

### **Notability Evaluation**

Points	3	9	15	21	27	Score
Feature	Local	District	Regional	National	International	3
Form	Local	District	Regional	National	International	0
Age 100+	Local	District	Regional	National	International	0
Association	Local	District	Regional	National	International	0
Commemoration	Local	District	Regional	National	International	0
Remnant	Local	District	Regional	National	International	0
Relict	Local	District	Regional	National	International	0
Source	Local	District	Regional	National	International	0
Rarity	Local	District	Regional	National	International	0
Endangered	Local	District	Regional	National	International	0
					Subtotal:	3

**Total Points** 

22.6

159

**Notability Comments:** 

Note: Only trees with particular values are awarded points under the notability evaluation criteria.

**General Comments** 

•

- Height (in metres):
- Canopy Spread (in metres): 21
- GBH (Girth at Breast Height in metres): 4.96

Page 379



Quality ISO 9001



Picture Reference: 219



# **Tree Evaluation Score Sheet**

200
matamata
<b>piako</b> district council

Existing	Tree Number:	220
----------	--------------	-----

Name of Tree: Property Address:	Cupressus sempervirens (Italian Cypress) 303 Thames Street, Morrinsville
Legal Description:	Lot 2 DPS 12975
Assessment:	10624
Parcel:	23208

## **Condition Evaluation**

Points	3	9	15	21	27	Score
Form	Poor	Moderate	Good	Very good	Specimen	15
Occurrence	Predominant	Common	Infrequent	Rare	Very Rare	15
Vigour/Vitality	Poor	Some	Good	Very good	Excellent	15
Function	Minor	Useful	Important	Significant	Major	9
Age (years)	10+	20+	40+	80+	100+	21
					Subtotal:	75

### **Amenity Evaluation**

Points	3	9	15	21	27	Score
Stature (m)	3 to 8	9 to 14	15 to 20	21 to 26	27+	15
Visibility (km)	0.5	1	2	4	8	3
Proximity	Forest	Parkland	Group 10+	Group3+	Solitary	21
Role	Minor	Moderate	Important	Significant	Major	15
Climate	Minor	Moderate	Important	Significant	Major	3
					Subtotal:	57

### **Notability Evaluation**

Points	3	9	15	21	27	Score
Feature	Local	District	Regional	National	International	0
Form	Local	District	Regional	National	International	0
Age 100+	Local	District	Regional	National	International	0
Association	Local	District	Regional	National	International	0
Commemoration	Local	District	Regional	National	International	0
Remnant	Local	District	Regional	National	International	0
Relict	Local	District	Regional	National	International	0
Source	Local	District	Regional	National	International	0
Rarity	Local	District	Regional	National	International	0
Endangered	Local	District	Regional	National	International	0
					Subtotal:	0

**Total Points** 

132

**Notability Comments:** 

Note: Only trees with particular values are awarded points under the notability evaluation criteria.

**General Comments** 

Height (in metres):

•

- 15.6
- Canopy Spread (in metres):
- 4
- GBH (Girth at Breast Height in metres): 2.32 @300mm





Picture Reference: 220a



Page 382

2

# **Tree Evaluation Score Sheet**



Existing	Tree Number:	220
----------	--------------	-----

Name of Tree: Property Address:	Cupressus sempervirens (Italian Cypress) 303 Thames Street, Morrinsville
Legal Description:	Lot 2 DPS 12975
Assessment:	10624
Parcel:	23208

## **Condition Evaluation**

Points	3	9	15	21	27	Score
Form	Poor	Moderate	Good	Very good	Specimen	15
Occurrence	Predominant	Common	Infrequent	Rare	Very Rare	15
Vigour/Vitality	Poor	Some	Good	Very good	Excellent	15
Function	Minor	Useful	Important	Significant	Major	9
Age (years)	10+	20+	40+	80+	100+	15
					Subtotal:	<b>69</b>

### **Amenity Evaluation**

Points	3	9	15	21	27	Score
Stature (m)	3 to 8	9 to 14	15 to 20	21 to 26	27+	21
Visibility (km)	0.5	1	2	4	8	3
Proximity	Forest	Parkland	Group 10+	Group3+	Solitary	21
Role	Minor	Moderate	Important	Significant	Major	15
Climate	Minor	Moderate	Important	Significant	Major	3
					Subtotal:	63

### **Notability Evaluation**

Points	3	9	15	21	27	Score
Feature	Local	District	Regional	National	International	0
Form	Local	District	Regional	National	International	0
Age 100+	Local	District	Regional	National	International	0
Association	Local	District	Regional	National	International	0
Commemoration	Local	District	Regional	National	International	0
Remnant	Local	District	Regional	National	International	0
Relict	Local	District	Regional	National	International	0
Source	Local	District	Regional	National	International	0
Rarity	Local	District	Regional	National	International	0
Endangered	Local	District	Regional	National	International	0
					Subtotal:	0

**Total Points** 

132

**Notability Comments:** 

Note: Only trees with particular values are awarded points under the notability evaluation criteria.

**General Comments** 

Height (in metres):

•


- 21.6
- Canopy Spread (in metres):
- 4
- GBH (Girth at Breast Height in metres): 2.6 @300 mm







# Picture Reference: 220b



# **Tree Evaluation Score Sheet**

Name of Tree:	Quercus rubrum (Red Oak)
Property Address:	349 Thames Street, Morrinsville
Legal Description:	Dsc PT 2 MOTUMAOHO
Assessment:	11131
Parcel:	23715

221

### **Condition Evaluation**

Existing Tree Number:

Points	3	9	15	21	27	Score
Form	Poor	Moderate	Good	Very good	Specimen	9
Occurrence	Predominant	Common	Infrequent	Rare	Very Rare	15
Vigour/Vitality	Poor	Some	Good	Very good	Excellent	15
Function	Minor	Useful	Important	Significant	Major	9
Age (years)	10+	20+	40+	80+	100+	15
					Subtotal:	63

### **Amenity Evaluation**

Points	3	9	15	21	27	Score
Stature (m)	3 to 8	9 to 14	15 to 20	21 to 26	27+	21
Visibility (km)	0.5	1	2	4	8	3
Proximity	Forest	Parkland	Group 10+	Group3+	Solitary	15
Role	Minor	Moderate	Important	Significant	Major	9
Climate	Minor	Moderate	Important	Significant	Major	9
					Subtotal:	57

# **Notability Evaluation**

Points	3	9	15	21	27	Score
Feature	Local	District	Regional	National	International	0
Form	Local	District	Regional	National	International	0
Age 100+	Local	District	Regional	National	International	0
Association	Local	District	Regional	National	International	0
Commemoration	Local	District	Regional	National	International	0
Remnant	Local	District	Regional	National	International	0
Relict	Local	District	Regional	National	International	0
Source	Local	District	Regional	National	International	0
Rarity	Local	District	Regional	National	International	0
Endangered	Local	District	Regional	National	International	0
					Subtotal:	0

**Total Points** 

23.2

120

**Notability Comments:** 

Note: Only trees with particular values are awarded points under the notability evaluation criteria.

**General Comments** 

•

- Height (in metres):
- Canopy Spread (in metres): 24
- GBH (Girth at Breast Height in metres): 3.77






ISO 9001



# Picture Reference: 221a



# **Tree Evaluation Score Sheet**

Name of Tree:	Quercus rubrum (Red Oak)
Property Address:	349 Thames Street, Morrinsville
Legal Description:	Dsc PT 2 MOTUMAOHO
Assessment:	11131
Parcel:	23715

221

## **Condition Evaluation**

Existing Tree Number:

Points	3	9	15	21	27	Score
Form	Poor	Moderate	Good	Very good	Specimen	9
Occurrence	Predominant	Common	Infrequent	Rare	Very Rare	15
Vigour/Vitality	Poor	Some	Good	Very good	Excellent	15
Function	Minor	Useful	Important	Significant	Major	9
Age (years)	10+	20+	40+	80+	100+	15
					Subtotal:	63

### **Amenity Evaluation**

Points	3	9	15	21	27	Score
Stature (m)	3 to 8	9 to 14	15 to 20	21 to 26	27+	21
Visibility (km)	0.5	1	2	4	8	3
Proximity	Forest	Parkland	Group 10+	Group3+	Solitary	15
Role	Minor	Moderate	Important	Significant	Major	9
Climate	Minor	Moderate	Important	Significant	Major	9
					Subtotal:	57

# Notability Evaluation

Points	3	9	15	21	27	Score
Feature	Local	District	Regional	National	International	0
Form	Local	District	Regional	National	International	0
Age 100+	Local	District	Regional	National	International	0
Association	Local	District	Regional	National	International	0
Commemoration	Local	District	Regional	National	International	0
Remnant	Local	District	Regional	National	International	0
Relict	Local	District	Regional	National	International	0
Source	Local	District	Regional	National	International	0
Rarity	Local	District	Regional	National	International	0
Endangered	Local	District	Regional	National	International	0
					Subtotal:	0

Total Points

24

26

Points

**Notability Comments:** 

**Note**: Only trees with particular values are awarded points under the notability evaluation criteria.

**General Comments** 

•

- Height (in metres):
- Canopy Spread (in metres):
- GBH (Girth at Breast Height in metres): 3.28

120




Quality

ISO 9001



Picture Reference: 221b



Page 388

2

# **Tree Evaluation Score Sheet**

-	
Name of Tree:	Quercus rubrum (Red Oak)
Property Address:	349 Thames Street, Morrinsville
Legal Description:	Dsc PT 2 MOTUMAOHO
Assessment:	11131
Parcel:	23715

221

## **Condition Evaluation**

Existing Tree Number:

Points	3	9	15	21	27	Score
Form	Poor	Moderate	Good	Very good	Specimen	9
Occurrence	Predominant	Common	Infrequent	Rare	Very Rare	15
Vigour/Vitality	Poor	Some	Good	Very good	Excellent	15
Function	Minor	Useful	Important	Significant	Major	9
Age (years)	10+	20+	40+	80+	100+	15
					Subtotal:	63

### **Amenity Evaluation**

Points	3	9	15	21	27	Score
Stature (m)	3 to 8	9 to 14	15 to 20	21 to 26	27+	21
Visibility (km)	0.5	1	2	4	8	3
Proximity	Forest	Parkland	Group 10+	Group3+	Solitary	15
Role	Minor	Moderate	Important	Significant	Major	9
Climate	Minor	Moderate	Important	Significant	Major	9
					Subtotal:	57

# Notability Evaluation

Points	3	9	15	21	27	Score
Feature	Local	District	Regional	National	International	0
Form	Local	District	Regional	National	International	0
Age 100+	Local	District	Regional	National	International	0
Association	Local	District	Regional	National	International	0
Commemoration	Local	District	Regional	National	International	0
Remnant	Local	District	Regional	National	International	0
Relict	Local	District	Regional	National	International	0
Source	Local	District	Regional	National	International	0
Rarity	Local	District	Regional	National	International	0
Endangered	Local	District	Regional	National	International	0
					Subtotal:	0

Total Points

24

25

oints

**Notability Comments:** 

**Note**: Only trees with particular values are awarded points under the notability evaluation criteria.

**General Comments** 

•

- Height (in metres):
- Canopy Spread (in metres):
- GBH (Girth at Breast Height in metres): 3.53




120



ISO 9001



Picture Reference: 221c



# **Tree Evaluation Score Sheet**

Name of Tree:	Quercus rubrum (Red Oak)
Property Address:	349 Thames Street, Morrinsville
Legal Description:	Dsc PT 2 MOTUMAOHO
Assessment:	11131
Parcel:	23715

221

## **Condition Evaluation**

Existing Tree Number:

Points	3	9	15	21	27	Score
Form	Poor	Moderate	Good	Very good	Specimen	9
Occurrence	Predominant	Common	Infrequent	Rare	Very Rare	15
Vigour/Vitality	Poor	Some	Good	Very good	Excellent	15
Function	Minor	Useful	Important	Significant	Major	9
Age (years)	10+	20+	40+	80+	100+	15
					Subtotal:	63

### **Amenity Evaluation**

Points	3	9	15	21	27	Score
Stature (m)	3 to 8	9 to 14	15 to 20	21 to 26	27+	21
Visibility (km)	0.5	1	2	4	8	3
Proximity	Forest	Parkland	Group 10+	Group3+	Solitary	15
Role	Minor	Moderate	Important	Significant	Major	9
Climate	Minor	Moderate	Important	Significant	Major	9
					Subtotal:	57

# Notability Evaluation

Points	3	9	15	21	27	Score
Feature	Local	District	Regional	National	International	0
Form	Local	District	Regional	National	International	0
Age 100+	Local	District	Regional	National	International	0
Association	Local	District	Regional	National	International	0
Commemoration	Local	District	Regional	National	International	0
Remnant	Local	District	Regional	National	International	0
Relict	Local	District	Regional	National	International	0
Source	Local	District	Regional	National	International	0
Rarity	Local	District	Regional	National	International	0
Endangered	Local	District	Regional	National	International	0
					Subtotal:	0

Total Points

24

oints

120

Page 391

**Notability Comments:** 

**Note**: Only trees with particular values are awarded points under the notability evaluation criteria.

**General Comments** 

Height (in metres):

•

- Canopy Spread (in metres): 25
- GBH (Girth at Breast Height in metres): 470 @ 500 mm



matamata piako district council



Picture Reference: 221d



# **Tree Evaluation Score Sheet**



Existing	Tree	Number:	222
----------	------	---------	-----

Name of Tree: Property Address:	Fagus sylvatica Purpurea (Copper Beech) 18 Alexandra Ave, Morrinsville
Legal Description:	Dsc: PT 2 MOTUMAOHO
Assessment:	11034
Parcel:	23618

## **Condition Evaluation**

Points	3	9	15	21	27	Score
Form	Poor	Moderate	Good	Very good	Specimen	15
Occurrence	Predominant	Common	Infrequent	Rare	Very Rare	9
Vigour/Vitality	Poor	Some	Good	Very good	Excellent	15
Function	Minor	Useful	Important	Significant	Major	9
Age (years)	10+	20+	40+	80+	100+	15
					Subtotal:	<b>63</b>

### **Amenity Evaluation**

Points	3	9	15	21	27	Score
Stature (m)	3 to 8	9 to 14	15 to 20	21 to 26	27+	15
Visibility (km)	0.5	1	2	4	8	3
Proximity	Forest	Parkland	Group 10+	Group3+	Solitary	15
Role	Minor	Moderate	Important	Significant	Major	9
Climate	Minor	Moderate	Important	Significant	Major	3
			·	•	Subtotal:	45

### **Notability Evaluation**

Points	3	9	15	21	27	Score
Feature	Local	District	Regional	National	International	0
Form	Local	District	Regional	National	International	0
Age 100+	Local	District	Regional	National	International	0
Association	Local	District	Regional	National	International	0
Commemoration	Local	District	Regional	National	International	0
Remnant	Local	District	Regional	National	International	0
Relict	Local	District	Regional	National	International	0
Source	Local	District	Regional	National	International	0
Rarity	Local	District	Regional	National	International	0
Endangered	Local	District	Regional	National	International	0
					Subtotal:	0

**Total Points** 

15.6

108

**Notability Comments:** 

Note: Only trees with particular values are awarded points under the notability evaluation criteria.

**General Comments** 

Height (in metres):

•

- Canopy Spread (in metres): 19
- GBH (Girth at Breast Height in metres): 3.78 @ 500mm



Quality ISO 9001 Picture Reference: 222



# **Tree Evaluation Score Sheet**

-	
Name of Tree:	Cedrus deodara (Cedar)
Property Address:	18 Alexandra Ave, Morrinsville
Legal Description:	Dsc: PT 2 MOTUMAOHO
Assessment:	11034
Parcel:	23618

223

## **Condition Evaluation**

Existing Tree Number:

Points	3	9	15	21	27	Score
Form	Poor	Moderate	Good	Very good	Specimen	21
Occurrence	Predominant	Common	Infrequent	Rare	Very Rare	9
Vigour/Vitality	Poor	Some	Good	Very good	Excellent	15
Function	Minor	Useful	Important	Significant	Major	9
Age (years)	10+	20+	40+	80+	100+	15
					Subtotal:	69

### **Amenity Evaluation**

Points	3	9	15	21	27	Score
Stature (m)	3 to 8	9 to 14	15 to 20	21 to 26	27+	15
Visibility (km)	0.5	1	2	4	8	3
Proximity	Forest	Parkland	Group 10+	Group3+	Solitary	15
Role	Minor	Moderate	Important	Significant	Major	9
Climate	Minor	Moderate	Important	Significant	Major	3
	•	·		·	Subtotal:	45

### **Notability Evaluation**

Points	3	9	15	21	27	Score
Feature	Local	District	Regional	National	International	0
Form	Local	District	Regional	National	International	0
Age 100+	Local	District	Regional	National	International	0
Association	Local	District	Regional	National	International	0
Commemoration	Local	District	Regional	National	International	0
Remnant	Local	District	Regional	National	International	0
Relict	Local	District	Regional	National	International	0
Source	Local	District	Regional	National	International	0
Rarity	Local	District	Regional	National	International	0
Endangered	Local	District	Regional	National	International	0
					Subtotal:	0

**Total Points** 

19.8

114

**Notability Comments:** 

Note: Only trees with particular values are awarded points under the notability evaluation criteria.

**General Comments** 

•

- Height (in metres):
- Canopy Spread (in metres): 19
- GBH (Girth at Breast Height in metres): 3.01





Quality ISO 9001

# Picture Reference: 223



# **Tree Evaluation Score Sheet**

dambar styraciflua (Liquidamber)
lexandra Ave, Morrinsville
PT 2 MOTUMAOHO
4
1

224

## **Condition Evaluation**

Existing Tree Number:

Points	3	9	15	21	27	Score
Form	Poor	Moderate	Good	Very good	Specimen	15
Occurrence	Predominant	Common	Infrequent	Rare	Very Rare	9
Vigour/Vitality	Poor	Some	Good	Very good	Excellent	15
Function	Minor	Useful	Important	Significant	Major	9
Age (years)	10+	20+	40+	80+	100+	15
					Subtotal:	63

### **Amenity Evaluation**

Points	3	9	15	21	27	Score
Stature (m)	3 to 8	9 to 14	15 to 20	21 to 26	27+	15
Visibility (km)	0.5	1	2	4	8	3
Proximity	Forest	Parkland	Group 10+	Group3+	Solitary	15
Role	Minor	Moderate	Important	Significant	Major	3
Climate	Minor	Moderate	Important	Significant	Major	3
				•	Subtotal:	39

# Notability Evaluation

Points	3	9	15	21	27	Score
Feature	Local	District	Regional	National	International	0
Form	Local	District	Regional	National	International	0
Age 100+	Local	District	Regional	National	International	0
Association	Local	District	Regional	National	International	0
Commemoration	Local	District	Regional	National	International	0
Remnant	Local	District	Regional	National	International	0
Relict	Local	District	Regional	National	International	0
Source	Local	District	Regional	National	International	0
Rarity	Local	District	Regional	National	International	0
Endangered	Local	District	Regional	National	International	0
					Subtotal:	0

Total Points

16.55

ints

Notability Comments:

**Note**: Only trees with particular values are awarded points under the notability evaluation criteria.

**General Comments** 

•

- Height (in metres):
  - Canopy Spread (in metres): 19
- GBH (Girth at Breast Height in metres): 1.95

102

TELARC REGISTERE



Quality

Picture Reference: 224a



Page 398

2

# **Tree Evaluation Score Sheet**

-	
Name of Tree:	Quercus palustris (Pin Oak)
Property Address:	18 Alexandra Ave, Morrinsville
Legal Description:	Dsc: PT 2 MOTUMAOHO
Assessment:	11034
Parcel:	27591

224

## **Condition Evaluation**

Existing Tree Number:

Points	3	9	15	21	27	Score
Form	Poor	Moderate	Good	Very good	Specimen	15
Occurrence	Predominant	Common	Infrequent	Rare	Very Rare	9
Vigour/Vitality	Poor	Some	Good	Very good	Excellent	15
Function	Minor	Useful	Important	Significant	Major	9
Age (years)	10+	20+	40+	80+	100+	15
					Subtotal:	63

### **Amenity Evaluation**

Points	3	9	15	21	27	Score
Stature (m)	3 to 8	9 to 14	15 to 20	21 to 26	27+	21
Visibility (km)	0.5	1	2	4	8	3
Proximity	Forest	Parkland	Group 10+	Group3+	Solitary	15
Role	Minor	Moderate	Important	Significant	Major	9
Climate	Minor	Moderate	Important	Significant	Major	3
				•	Subtotal:	51

### **Notability Evaluation**

Points	3	9	15	21	27	Score
Feature	Local	District	Regional	National	International	0
Form	Local	District	Regional	National	International	0
Age 100+	Local	District	Regional	National	International	0
Association	Local	District	Regional	National	International	0
Commemoration	Local	District	Regional	National	International	0
Remnant	Local	District	Regional	National	International	0
Relict	Local	District	Regional	National	International	0
Source	Local	District	Regional	National	International	0
Rarity	Local	District	Regional	National	International	0
Endangered	Local	District	Regional	National	International	0
					Subtotal:	0

**Total Points** 

22.9

**Notability Comments:** 

Note: Only trees with particular values are awarded points under the notability evaluation criteria.

**General Comments** 

•

- Height (in metres):
- Canopy Spread (in metres): 24
- GBH (Girth at Breast Height in metres): 3.3

114

Quality



ISO 9001

# Picture Reference: 224d



# **Tree Evaluation Score Sheet**

Name of Tree:	Platanus hispanica (Plane)
Property Address:	18 Alexandra Ave, Morrinsville
Legal Description:	Dsc: PT 2 MOTUMAOHO
Assessment:	11034
Parcel:	27591

224

## **Condition Evaluation**

Existing Tree Number:

Points	3	9	15	21	27	Score
Form	Poor	Moderate	Good	Very good	Specimen	15
Occurrence	Predominant	Common	Infrequent	Rare	Very Rare	9
Vigour/Vitality	Poor	Some	Good	Very good	Excellent	15
Function	Minor	Useful	Important	Significant	Major	9
Age (years)	10+	20+	40+	80+	100+	15
					Subtotal:	63

### **Amenity Evaluation**

Points	3	9	15	21	27	Score
Stature (m)	3 to 8	9 to 14	15 to 20	21 to 26	27+	21
Visibility (km)	0.5	1	2	4	8	3
Proximity	Forest	Parkland	Group 10+	Group3+	Solitary	15
Role	Minor	Moderate	Important	Significant	Major	9
Climate	Minor	Moderate	Important	Significant	Major	3
				•	Subtotal:	51

### **Notability Evaluation**

Points	3	9	15	21	27	Score
Feature	Local	District	Regional	National	International	0
Form	Local	District	Regional	National	International	0
Age 100+	Local	District	Regional	National	International	0
Association	Local	District	Regional	National	International	0
Commemoration	Local	District	Regional	National	International	0
Remnant	Local	District	Regional	National	International	0
Relict	Local	District	Regional	National	International	0
Source	Local	District	Regional	National	International	0
Rarity	Local	District	Regional	National	International	0
Endangered	Local	District	Regional	National	International	0
					Subtotal:	0

**Total Points** 

114

Page 401

**Notability Comments:** 

Note: Only trees with particular values are awarded points under the notability evaluation criteria.

**General Comments** 

Height (in metres):

•

- 23.27 23
- Canopy Spread (in metres): GBH (Girth at Breast Height in metres): 3.51 @500mm



matamata piako district council



Page 402

2

# **Tree Evaluation Score Sheet**

Existing Tree Number:	224
Name of Tree:	Liriodendron tulipifera (Tulip Tree)
Property Address:	18 Alexandra Ave, Morrinsville
Legal Description:	Dsc: PT 2 MOTUMAOHO
Assessment:	11034
Parcel:	27591

## **Condition Evaluation**

Points	3	9	15	21	27	Score
Form	Poor	Moderate	Good	Very good	Specimen	15
Occurrence	Predominant	Common	Infrequent	Rare	Very Rare	15
Vigour/Vitality	Poor	Some	Good	Very good	Excellent	15
Function	Minor	Useful	Important	Significant	Major	9
Age (years)	10+	20+	40+	80+	100+	15
					Subtotal:	<b>69</b>

### **Amenity Evaluation**

Points	3	9	15	21	27	Score
Stature (m)	3 to 8	9 to 14	15 to 20	21 to 26	27+	21
Visibility (km)	0.5	1	2	4	8	3
Proximity	Forest	Parkland	Group 10+	Group3+	Solitary	15
Role	Minor	Moderate	Important	Significant	Major	9
Climate	Minor	Moderate	Important	Significant	Major	3
				•	Subtotal:	51

### **Notability Evaluation**

Points	3	9	15	21	27	Score
Feature	Local	District	Regional	National	International	0
Form	Local	District	Regional	National	International	0
Age 100+	Local	District	Regional	National	International	0
Association	Local	District	Regional	National	International	0
Commemoration	Local	District	Regional	National	International	0
Remnant	Local	District	Regional	National	International	0
Relict	Local	District	Regional	National	International	0
Source	Local	District	Regional	National	International	0
Rarity	Local	District	Regional	National	International	0
Endangered	Local	District	Regional	National	International	0
					Subtotal:	0

**Total Points** 

21.2

120

**Notability Comments:** 

Note: Only trees with particular values are awarded points under the notability evaluation criteria.

**General Comments** 

•

- Height (in metres):
- Canopy Spread (in metres): 26
- GBH (Girth at Breast Height in metres): 4.08





Quality ISO 9001



Picture Reference: 224b



Page 404

2

## **Tree Evaluation Score Sheet**

Existing Tree Number:	224
Name of Tree: Property Address:	Fagus sylvatica (Beech) 18 Alexandra Ave, Morrinsville
Legal Description:	Dsc: PT 2 MOTUMAOHO
Assessment:	11034
Parcel:	27591

### **Condition Evaluation**

Points	3	9	15	21	27	Score
Form	Poor	Moderate	Good	Very good	Specimen	15
Occurrence	Predominant	Common	Infrequent	Rare	Very Rare	15
Vigour/Vitality	Poor	Some	Good	Very good	Excellent	15
Function	Minor	Useful	Important	Significant	Major	9
Age (years)	10+	20+	40+	80+	100+	15
					Subtotal:	69

#### **Amenity Evaluation**

Points	3	9	15	21	27	Score
Stature (m)	3 to 8	9 to 14	15 to 20	21 to 26	27+	21
Visibility (km)	0.5	1	2	4	8	3
Proximity	Forest	Parkland	Group 10+	Group3+	Solitary	15
Role	Minor	Moderate	Important	Significant	Major	9
Climate	Minor	Moderate	Important	Significant	Major	3
				•	Subtotal:	51

#### **Notability Evaluation**

Points	3	9	15	21	27	Score
Feature	Local	District	Regional	National	International	0
Form	Local	District	Regional	National	International	0
Age 100+	Local	District	Regional	National	International	0
Association	Local	District	Regional	National	International	0
Commemoration	Local	District	Regional	National	International	0
Remnant	Local	District	Regional	National	International	0
Relict	Local	District	Regional	National	International	0
Source	Local	District	Regional	National	International	0
Rarity	Local	District	Regional	National	International	0
Endangered	Local	District	Regional	National	International	0
					Subtotal:	0

**Total Points** 

**Notability Comments:** 

Note: Only trees with particular values are awarded points under the notability evaluation criteria.

**General Comments** 

•

- Height (in metres):
- 21.68 Canopy Spread (in metres): 21
- GBH (Girth at Breast Height in metres): 4.9

Page 405

120



Quality

ISO 9001

Picture Reference: 224c



Page 406

## **Tree Evaluation Score Sheet**

Existing Tree Number:	224
Name of Tree:	Fagus sylvatica (Beech)
Property Address:	18 Alexandra Ave, Morrinsville
Legal Description:	Dsc: PT 2 MOTUMAOHO
Assessment:	11034
Parcel:	27591

### **Condition Evaluation**

Points	3	9	15	21	27	Score
Form	Poor	Moderate	Good	Very good	Specimen	15
Occurrence	Predominant	Common	Infrequent	Rare	Very Rare	15
Vigour/Vitality	Poor	Some	Good	Very good	Excellent	15
Function	Minor	Useful	Important	Significant	Major	9
Age (years)	10+	20+	40+	80+	100+	15
					Subtotal:	<b>69</b>

#### **Amenity Evaluation**

Points	3	9	15	21	27	Score
Stature (m)	3 to 8	9 to 14	15 to 20	21 to 26	27+	21
Visibility (km)	0.5	1	2	4	8	3
Proximity	Forest	Parkland	Group 10+	Group3+	Solitary	15
Role	Minor	Moderate	Important	Significant	Major	9
Climate	Minor	Moderate	Important	Significant	Major	3
				•	Subtotal:	51

#### **Notability Evaluation**

Points	3	9	15	21	27	Score
Feature	Local	District	Regional	National	International	0
Form	Local	District	Regional	National	International	0
Age 100+	Local	District	Regional	National	International	0
Association	Local	District	Regional	National	International	0
Commemoration	Local	District	Regional	National	International	0
Remnant	Local	District	Regional	National	International	0
Relict	Local	District	Regional	National	International	0
Source	Local	District	Regional	National	International	0
Rarity	Local	District	Regional	National	International	0
Endangered	Local	District	Regional	National	International	0
					Subtotal:	0

**Total Points** 

120

**Notability Comments:** 

Note: Only trees with particular values are awarded points under the notability evaluation criteria.

**General Comments** 

Height (in metres):

•

- 23.66 24
- Canopy Spread (in metres): GBH (Girth at Breast Height in metres): 4.4 @500mm







Page 408

## **Tree Evaluation Score Sheet**

225

Existing Tree Number:

Name of Tree: Property Address: Legal Description: Assessment: Parcel:

Quercus robur (English Oaks) 18 Alexandra Ave, Morrinsville Dsc: PT 2 MOTUMAOHO 11034 23618

**SUPERSEDED** 

### **Condition Evaluation**

Points	3	9	15	21	27	Score
Form	Poor	Moderate	Good	Very good	Specimen	15
Occurrence	Predominant	Common	Infrequent	Rare	Very Rare	9
Vigour/Vitality	Poor	Some	Good	Very good	Excellent	15
Function	Minor	Useful	Important	Significant	Major	9
Age (years)	10+	20+	40+	80+	100+	15
			-	-	Subtotal:	<b>63</b>

#### **Amenity Evaluation**

Points	3	9	15	21	27	Score
Stature (m)	3 to 8	9 to 14	15 to 20	21 to 26	27+	21
Visibility (km)	0.5	1	2	4	8	3
Proximity	Forest	Parkland	Group 10+	Group3+	Solitary	21
Role	Minor	Moderate	Important	Significant	Major	9
Climate	Minor	Moderate	Important	Significant	Major	3
			•	•	Subtotal:	57

#### **Notability Evaluation**

Points	3	9	15	21	27	Score
Feature	Local	District	Regional	National	International	0
Form	Local	District	Regional	National	International	0
Age 100+	Local	District	Regional	National	International	0
Association	Local	District	Regional	National	International	3
Commemoration	Local	District	Regional	National	International	0
Remnant	Local	District	Regional	National	International	0
Relict	Local	District	Regional	National	International	0
Source	Local	District	Regional	National	International	0
Rarity	Local	District	Regional	National	International	0
Endangered	Local	District	Regional	National	International	0
					Subtotal:	

**Total Points** 

16

123

**Notability Comments:** Note: Only trees with particular values are awarded points under the notability evaluation criteria. Planted by the Headmaster Mr L Pole in 1943.

General Comments

•

- Height (in metres):
- Canopy Spread (in metres): 23
- GBH (Girth at Breast Height in metres): 2.81



Quality

ISO 9001





## **Tree Evaluation Score Sheet**

•	
Name of Tree:	Quercus robur (English Oaks)
Property Address:	18 Alexandra Ave, Morrinsville
Legal Description:	Dsc: PT 2 MOTUMAOHO
Assessment:	11034
Parcel:	23618

225

#### **Condition Evaluation**

Existing Tree Number:

Points	3	9	15	21	27	Score
Form	Poor	Moderate	Good	Very good	Specimen	15
Occurrence	Predominant	Common	Infrequent	Rare	Very Rare	9
Vigour/Vitality	Poor	Some	Good	Very good	Excellent	15
Function	Minor	Useful	Important	Significant	Major	9
Age (years)	10+	20+	40+	80+	100+	15
					Subtotal:	<b>63</b>

#### **Amenity Evaluation**

Points	3	9	15	21	27	Score
Stature (m)	3 to 8	9 to 14	15 to 20	21 to 26	27+	21
Visibility (km)	0.5	1	2	4	8	3
Proximity	Forest	Parkland	Group 10+	Group3+	Solitary	21
Role	Minor	Moderate	Important	Significant	Major	9
Climate	Minor	Moderate	Important	Significant	Major	3
	•	•	•	•	Subtotal:	57

16

#### **Notability Evaluation**

Points	3	9	15	21	27	Score
Feature	Local	District	Regional	National	International	0
Form	Local	District	Regional	National	International	0
Age 100+	Local	District	Regional	National	International	0
Association	Local	District	Regional	National	International	3
Commemoration	Local	District	Regional	National	International	0
Remnant	Local	District	Regional	National	International	0
Relict	Local	District	Regional	National	International	0
Source	Local	District	Regional	National	International	0
Rarity	Local	District	Regional	National	International	0
Endangered	Local	District	Regional	National	International	0
					Subtotal:	3

**Total Points** 123 Note: Only trees with particular values are awarded points under the **Notability Comments:** notability evaluation criteria. Planted by the Headmaster Mr L Pole in 1943.

**General Comments** 

•


- Height (in metres):
- Canopy Spread (in metres): 23
- GBH (Girth at Breast Height in metres): 2.81







## Picture Reference: 225b



## **Tree Evaluation Score Sheet**

•	
Name of Tree:	Quercus robur (English Oaks)
Property Address:	18 Alexandra Ave, Morrinsville
Legal Description:	Dsc: PT 2 MOTUMAOHO
Assessment:	11034
Parcel:	23618

225

#### **Condition Evaluation**

Existing Tree Number:

Points	3	9	15	21	27	Score
Form	Poor	Moderate	Good	Very good	Specimen	15
Occurrence	Predominant	Common	Infrequent	Rare	Very Rare	9
Vigour/Vitality	Poor	Some	Good	Very good	Excellent	15
Function	Minor	Useful	Important	Significant	Major	9
Age (years)	10+	20+	40+	80+	100+	15
					Subtotal:	<b>63</b>

#### **Amenity Evaluation**

Points	3	9	15	21	27	Score
Stature (m)	3 to 8	9 to 14	15 to 20	21 to 26	27+	21
Visibility (km)	0.5	1	2	4	8	3
Proximity	Forest	Parkland	Group 10+	Group3+	Solitary	21
Role	Minor	Moderate	Important	Significant	Major	9
Climate	Minor	Moderate	Important	Significant	Major	3
	•	•	•	•	Subtotal:	57

17.4

matamata

district council

oiako

#### **Notability Evaluation**

Points	3	9	15	21	27	Score
Feature	Local	District	Regional	National	International	0
Form	Local	District	Regional	National	International	0
Age 100+	Local	District	Regional	National	International	0
Association	Local	District	Regional	National	International	3
Commemoration	Local	District	Regional	National	International	0
Remnant	Local	District	Regional	National	International	0
Relict	Local	District	Regional	National	International	0
Source	Local	District	Regional	National	International	0
Rarity	Local	District	Regional	National	International	0
Endangered	Local	District	Regional	National	International	0
					Subtotal:	3

**Total Points** 123 **Notability Comments:** Note: Only trees with particular values are awarded points under the notability evaluation criteria. Planted by the Headmaster Mr L Pole in 1943.

**General Comments** 

•


- Height (in metres):
- Canopy Spread (in metres): 23
- GBH (Girth at Breast Height in metres): 3.13







Picture Reference: 225c



Page 414

## **Tree Evaluation Score Sheet**

•	
Name of Tree:	Quercus robur (English Oaks)
Property Address:	18 Alexandra Ave, Morrinsville
Legal Description:	Dsc: PT 2 MOTUMAOHO
Assessment:	11034
Parcel:	23618

225

#### **Condition Evaluation**

Existing Tree Number:

Points	3	9	15	21	27	Score
Form	Poor	Moderate	Good	Very good	Specimen	15
Occurrence	Predominant	Common	Infrequent	Rare	Very Rare	9
Vigour/Vitality	Poor	Some	Good	Very good	Excellent	15
Function	Minor	Useful	Important	Significant	Major	9
Age (years)	10+	20+	40+	80+	100+	15
					Subtotal:	<b>63</b>

#### **Amenity Evaluation**

Points	3	9	15	21	27	Score
Stature (m)	3 to 8	9 to 14	15 to 20	21 to 26	27+	21
Visibility (km)	0.5	1	2	4	8	3
Proximity	Forest	Parkland	Group 10+	Group3+	Solitary	21
Role	Minor	Moderate	Important	Significant	Major	9
Climate	Minor	Moderate	Important	Significant	Major	3
	•	•	•	•	Subtotal:	57

#### **Notability Evaluation**

Points	3	9	15	21	27	Score
Feature	Local	District	Regional	National	International	0
Form	Local	District	Regional	National	International	0
Age 100+	Local	District	Regional	National	International	0
Association	Local	District	Regional	National	International	3
Commemoration	Local	District	Regional	National	International	0
Remnant	Local	District	Regional	National	International	0
Relict	Local	District	Regional	National	International	0
Source	Local	District	Regional	National	International	0
Rarity	Local	District	Regional	National	International	0
Endangered	Local	District	Regional	National	International	0
					Subtotal:	3

**Total Points** 123 **Notability Comments:** Note: Only trees with particular values are awarded points under the notability evaluation criteria. Planted by the Headmaster Mr L Pole in 1943.

**General Comments** 

•


- Height (in metres): 16.2
- Canopy Spread (in metres): 23
- GBH (Girth at Breast Height in metres): 2.8





ISO 9001

## Picture Reference: 225d



## **Tree Evaluation Score Sheet**

•	
Name of Tree:	Quercus robur (English Oaks)
Property Address:	18 Alexandra Ave, Morrinsville
Legal Description:	Dsc: PT 2 MOTUMAOHO
Assessment:	11034
Parcel:	23618

225

#### **Condition Evaluation**

Existing Tree Number:

Points	3	9	15	21	27	Score
Form	Poor	Moderate	Good	Very good	Specimen	15
Occurrence	Predominant	Common	Infrequent	Rare	Very Rare	9
Vigour/Vitality	Poor	Some	Good	Very good	Excellent	15
Function	Minor	Useful	Important	Significant	Major	9
Age (years)	10+	20+	40+	80+	100+	15
					Subtotal:	<b>63</b>

#### **Amenity Evaluation**

Points	3	9	15	21	27	Score
Stature (m)	3 to 8	9 to 14	15 to 20	21 to 26	27+	21
Visibility (km)	0.5	1	2	4	8	3
Proximity	Forest	Parkland	Group 10+	Group3+	Solitary	21
Role	Minor	Moderate	Important	Significant	Major	9
Climate	Minor	Moderate	Important	Significant	Major	3
	•	•	•	•	Subtotal:	57

16

#### **Notability Evaluation**

Points	3	9	15	21	27	Score
Feature	Local	District	Regional	National	International	0
Form	Local	District	Regional	National	International	0
Age 100+	Local	District	Regional	National	International	0
Association	Local	District	Regional	National	International	3
Commemoration	Local	District	Regional	National	International	0
Remnant	Local	District	Regional	National	International	0
Relict	Local	District	Regional	National	International	0
Source	Local	District	Regional	National	International	0
Rarity	Local	District	Regional	National	International	0
Endangered	Local	District	Regional	National	International	0
					Subtotal:	3

**Total Points** 123 Note: Only trees with particular values are awarded points under the **Notability Comments:** notability evaluation criteria. Planted by the Headmaster Mr L Pole in 1943.


**General Comments** 

•

- Height (in metres):
- Canopy Spread (in metres): 23
- GBH (Girth at Breast Height in metres): 2.35



## Picture Reference: 225e



## **Tree Evaluation Score Sheet**

•	
Name of Tree:	Quercus robur (English Oaks)
Property Address:	18 Alexandra Ave, Morrinsville
Legal Description:	Dsc: PT 2 MOTUMAOHO
Assessment:	11034
Parcel:	23618

225

#### **Condition Evaluation**

Existing Tree Number:

Points	3	9	15	21	27	Score
Form	Poor	Moderate	Good	Very good	Specimen	15
Occurrence	Predominant	Common	Infrequent	Rare	Very Rare	9
Vigour/Vitality	Poor	Some	Good	Very good	Excellent	15
Function	Minor	Useful	Important	Significant	Major	9
Age (years)	10+	20+	40+	80+	100+	15
					Subtotal:	63

#### **Amenity Evaluation**

Points	3	9	15	21	27	Score
Stature (m)	3 to 8	9 to 14	15 to 20	21 to 26	27+	27
Visibility (km)	0.5	1	2	4	8	3
Proximity	Forest	Parkland	Group 10+	Group3+	Solitary	21
Role	Minor	Moderate	Important	Significant	Major	9
Climate	Minor	Moderate	Important	Significant	Major	3
	·				Subtotal:	<b>63</b>

# Notability Evaluation

Points	3	9	15	21	27	Score
Feature	Local	District	Regional	National	International	0
Form	Local	District	Regional	National	International	0
Age 100+	Local	District	Regional	National	International	0
Association	Local	District	Regional	National	International	3
Commemoration	Local	District	Regional	National	International	0
Remnant	Local	District	Regional	National	International	0
Relict	Local	District	Regional	National	International	0
Source	Local	District	Regional	National	International	0
Rarity	Local	District	Regional	National	International	0
Endangered	Local	District	Regional	National	International	0
					Subtotal:	3

	Total Points	129
Notability Comments:	<b>Note</b> : Only trees with particular values are awarded points un notability evaluation criteria. Planted by the Headmaster Mr L Pole in 1943.	nder the

**General Comments** 

•

- Height (in metres):
- Canopy Spread (in metres): 30
- GBH (Girth at Breast Height in metres): 3.69

18

A P



ISO 9001



Picture Reference: 225a



## **Tree Evaluation Score Sheet**

Platanus hispanica (London Plane)
18 Alexandra Ave, Morrinsville
Dsc: PT 2 MOTUMAOHO
11034
27591

226

### **Condition Evaluation**

Existing Tree Number:

Points	3	9	15	21	27	Score
Form	Poor	Moderate	Good	Very good	Specimen	21
Occurrence	Predominant	Common	Infrequent	Rare	Very Rare	9
Vigour/Vitality	Poor	Some	Good	Very good	Excellent	15
Function	Minor	Useful	Important	Significant	Major	9
Age (years)	10+	20+	40+	80+	100+	15
					Subtotal:	69

#### **Amenity Evaluation**

Points	3	9	15	21	27	Score
Stature (m)	3 to 8	9 to 14	15 to 20	21 to 26	27+	15
Visibility (km)	0.5	1	2	4	8	3
Proximity	Forest	Parkland	Group 10+	Group3+	Solitary	21
Role	Minor	Moderate	Important	Significant	Major	9
Climate	Minor	Moderate	Important	Significant	Major	3
				•	Subtotal:	51

#### **Notability Evaluation**

Points	3	9	15	21	27	Score
Feature	Local	District	Regional	National	International	0
Form	Local	District	Regional	National	International	0
Age 100+	Local	District	Regional	National	International	0
Association	Local	District	Regional	National	International	0
Commemoration	Local	District	Regional	National	International	0
Remnant	Local	District	Regional	National	International	0
Relict	Local	District	Regional	National	International	0
Source	Local	District	Regional	National	International	0
Rarity	Local	District	Regional	National	International	0
Endangered	Local	District	Regional	National	International	0
					Subtotal:	0

**Total Points** 

18.94

120

**Notability Comments:** 

Note: Only trees with particular values are awarded points under the notability evaluation criteria.

**General Comments** 

•

- Height (in metres):
  - Canopy Spread (in metres): 20
- GBH (Girth at Breast Height in metres): 2.13



matamata


district council

piako





Picture Reference: 226a



## **Tree Evaluation Score Sheet**

Platanus hispanica (London Plane)
18 Alexandra Ave, Morrinsville
Dsc: PT 2 MOTUMAOHO
11034
27591

226

### **Condition Evaluation**

Existing Tree Number:

Points	3	9	15	21	27	Score
Form	Poor	Moderate	Good	Very good	Specimen	15
Occurrence	Predominant	Common	Infrequent	Rare	Very Rare	9
Vigour/Vitality	Poor	Some	Good	Very good	Excellent	15
Function	Minor	Useful	Important	Significant	Major	9
Age (years)	10+	20+	40+	80+	100+	15
					Subtotal:	63

#### **Amenity Evaluation**

Points	3	9	15	21	27	Score
Stature (m)	3 to 8	9 to 14	15 to 20	21 to 26	27+	21
Visibility (km)	0.5	1	2	4	8	3
Proximity	Forest	Parkland	Group 10+	Group3+	Solitary	21
Role	Minor	Moderate	Important	Significant	Major	9
Climate	Minor	Moderate	Important	Significant	Major	3
		•		•	Subtotal:	57

## Notability Evaluation

Points	3	9	15	21	27	Score
Feature	Local	District	Regional	National	International	0
Form	Local	District	Regional	National	International	0
Age 100+	Local	District	Regional	National	International	0
Association	Local	District	Regional	National	International	0
Commemoration	Local	District	Regional	National	International	0
Remnant	Local	District	Regional	National	International	0
Relict	Local	District	Regional	National	International	0
Source	Local	District	Regional	National	International	0
Rarity	Local	District	Regional	National	International	0
Endangered	Local	District	Regional	National	International	0
					Subtotal:	0

Total Points

22.23

120

Notability Comments:

**Note**: Only trees with particular values are awarded points under the notability evaluation criteria.

**General Comments** 

•

- Height (in metres):
  - Canopy Spread (in metres): 21
- GBH (Girth at Breast Height in metres): 2.97




**A** 



ISO 9001



Picture Reference: 226b



## **Tree Evaluation Score Sheet**

5	
Name of Tree:	Platanus hispanica (London Plane)
Property Address:	18 Alexandra Ave, Morrinsville
Legal Description:	Dsc: PT 2 MOTUMAOHO
Assessment:	11034
Parcel:	27591

226

#### **Condition Evaluation**

Existing Tree Number:

Points	3	9	15	21	27	Score
Form	Poor	Moderate	Good	Very good	Specimen	15
Occurrence	Predominant	Common	Infrequent	Rare	Very Rare	9
Vigour/Vitality	Poor	Some	Good	Very good	Excellent	15
Function	Minor	Useful	Important	Significant	Major	9
Age (years)	10+	20+	40+	80+	100+	15
					Subtotal:	<b>63</b>

#### **Amenity Evaluation**

Points	3	9	15	21	27	Score
Stature (m)	3 to 8	9 to 14	15 to 20	21 to 26	27+	21
Visibility (km)	0.5	1	2	4	8	3
Proximity	Forest	Parkland	Group 10+	Group3+	Solitary	21
Role	Minor	Moderate	Important	Significant	Major	9
Climate	Minor	Moderate	Important	Significant	Major	3
				•	Subtotal:	57

## Notability Evaluation

Points	3	9	15	21	27	Score
Feature	Local	District	Regional	National	International	0
Form	Local	District	Regional	National	International	0
Age 100+	Local	District	Regional	National	International	0
Association	Local	District	Regional	National	International	0
Commemoration	Local	District	Regional	National	International	0
Remnant	Local	District	Regional	National	International	0
Relict	Local	District	Regional	National	International	0
Source	Local	District	Regional	National	International	0
Rarity	Local	District	Regional	National	International	0
Endangered	Local	District	Regional	National	International	0
					Subtotal:	0

Total Points

21.3

120

**Notability Comments:** 

**Note**: Only trees with particular values are awarded points under the notability evaluation criteria.

**General Comments** 


•

- Height (in metres):
- Canopy Spread (in metres): 21
- GBH (Girth at Breast Height in metres): 2.97





Picture Reference: 226c



Page 426

## **Tree Evaluation Score Sheet**

5	
Name of Tree:	Platanus hispanica (London Plane)
Property Address:	18 Alexandra Ave, Morrinsville
Legal Description:	Dsc: PT 2 MOTUMAOHO
Assessment:	11034
Parcel:	27591

226

### **Condition Evaluation**

Existing Tree Number:

Points	3	9	15	21	27	Score
Form	Poor	Moderate	Good	Very good	Specimen	15
Occurrence	Predominant	Common	Infrequent	Rare	Very Rare	9
Vigour/Vitality	Poor	Some	Good	Very good	Excellent	15
Function	Minor	Useful	Important	Significant	Major	9
Age (years)	10+	20+	40+	80+	100+	15
					Subtotal:	63

#### **Amenity Evaluation**

Points	3	9	15	21	27	Score
Stature (m)	3 to 8	9 to 14	15 to 20	21 to 26	27+	21
Visibility (km)	0.5	1	2	4	8	3
Proximity	Forest	Parkland	Group 10+	Group3+	Solitary	21
Role	Minor	Moderate	Important	Significant	Major	9
Climate	Minor	Moderate	Important	Significant	Major	3
				•	Subtotal:	57

# Notability Evaluation

Points	3	9	15	21	27	Score
Feature	Local	District	Regional	National	International	0
Form	Local	District	Regional	National	International	0
Age 100+	Local	District	Regional	National	International	0
Association	Local	District	Regional	National	International	0
Commemoration	Local	District	Regional	National	International	0
Remnant	Local	District	Regional	National	International	0
Relict	Local	District	Regional	National	International	0
Source	Local	District	Regional	National	International	0
Rarity	Local	District	Regional	National	International	0
Endangered	Local	District	Regional	National	International	0
					Subtotal:	0

Total Points

23

ints

**Notability Comments:** 

**Note**: Only trees with particular values are awarded points under the notability evaluation criteria.

**General Comments** 

•


- Height (in metres):
- Canopy Spread (in metres): 21
- GBH (Girth at Breast Height in metres): 2.8



120



Picture Reference: 226d



## **Tree Evaluation Score Sheet**

5	
Name of Tree:	Platanus hispanica (London Plane)
Property Address:	18 Alexandra Ave, Morrinsville
Legal Description:	Dsc: PT 2 MOTUMAOHO
Assessment:	11034
Parcel:	27591

226

#### **Condition Evaluation**

Existing Tree Number:

Points	3	9	15	21	27	Score
Form	Poor	Moderate	Good	Very good	Specimen	15
Occurrence	Predominant	Common	Infrequent	Rare	Very Rare	9
Vigour/Vitality	Poor	Some	Good	Very good	Excellent	15
Function	Minor	Useful	Important	Significant	Major	9
Age (years)	10+	20+	40+	80+	100+	15
					Subtotal:	<b>63</b>

#### **Amenity Evaluation**

Points	3	9	15	21	27	Score
Stature (m)	3 to 8	9 to 14	15 to 20	21 to 26	27+	21
Visibility (km)	0.5	1	2	4	8	3
Proximity	Forest	Parkland	Group 10+	Group3+	Solitary	21
Role	Minor	Moderate	Important	Significant	Major	9
Climate	Minor	Moderate	Important	Significant	Major	3
				•	Subtotal:	57

## Notability Evaluation

Points	3	9	15	21	27	Score
Feature	Local	District	Regional	National	International	0
Form	Local	District	Regional	National	International	0
Age 100+	Local	District	Regional	National	International	0
Association	Local	District	Regional	National	International	0
Commemoration	Local	District	Regional	National	International	0
Remnant	Local	District	Regional	National	International	0
Relict	Local	District	Regional	National	International	0
Source	Local	District	Regional	National	International	0
Rarity	Local	District	Regional	National	International	0
Endangered	Local	District	Regional	National	International	0
					Subtotal:	0

Total Points

20.5

oints

Notability Comments:

**Note**: Only trees with particular values are awarded points under the notability evaluation criteria.

**General Comments** 

•

- Height (in metres):
- Canopy Spread (in metres): 22
- GBH (Girth at Breast Height in metres): 2.82




120



TELARC REGISTERE



Picture Reference: 226f



Page 430

## **Tree Evaluation Score Sheet**

Platanus hispanica (London Plane)
18 Alexandra Ave, Morrinsville
Dsc: PT 2 MOTUMAOHO
11034
27591

226

### **Condition Evaluation**

Existing Tree Number:

Points	3	9	15	21	27	Score
Form	Poor	Moderate	Good	Very good	Specimen	21
Occurrence	Predominant	Common	Infrequent	Rare	Very Rare	9
Vigour/Vitality	Poor	Some	Good	Very good	Excellent	15
Function	Minor	Useful	Important	Significant	Major	9
Age (years)	10+	20+	40+	80+	100+	15
					Subtotal:	69

#### **Amenity Evaluation**

Points	3	9	15	21	27	Score
Stature (m)	3 to 8	9 to 14	15 to 20	21 to 26	27+	21
Visibility (km)	0.5	1	2	4	8	3
Proximity	Forest	Parkland	Group 10+	Group3+	Solitary	21
Role	Minor	Moderate	Important	Significant	Major	9
Climate	Minor	Moderate	Important	Significant	Major	3
				•	Subtotal:	57

# Notability Evaluation

Points	3	9	15	21	27	Score
Feature	Local	District	Regional	National	International	0
Form	Local	District	Regional	National	International	0
Age 100+	Local	District	Regional	National	International	0
Association	Local	District	Regional	National	International	0
Commemoration	Local	District	Regional	National	International	0
Remnant	Local	District	Regional	National	International	0
Relict	Local	District	Regional	National	International	0
Source	Local	District	Regional	National	International	0
Rarity	Local	District	Regional	National	International	0
Endangered	Local	District	Regional	National	International	0
					Subtotal:	0

Total Points

21.55

pints

**Notability Comments:** 

**Note**: Only trees with particular values are awarded points under the notability evaluation criteria.

**General Comments** 

•

- Height (in metres):
  - Canopy Spread (in metres): 21
- GBH (Girth at Breast Height in metres): 2.5




126





## Picture Reference: 226e



Page 432

## **Tree Evaluation Score Sheet**

)
lle

227

#### **Condition Evaluation**

Existing Tree Number:

Points	3	9	15	21	27	Score
Form	Poor	Moderate	Good	Very good	Specimen	15
Occurrence	Predominant	Common	Infrequent	Rare	Very Rare	9
Vigour/Vitality	Poor	Some	Good	Very good	Excellent	15
Function	Minor	Useful	Important	Significant	Major	9
Age (years)	10+	20+	40+	80+	100+	15
					Subtotal:	63

#### **Amenity Evaluation**

Points	3	9	15	21	27	Score
Stature (m)	3 to 8	9 to 14	15 to 20	21 to 26	27+	15
Visibility (km)	0.5	1	2	4	8	3
Proximity	Forest	Parkland	Group 10+	Group3+	Solitary	21
Role	Minor	Moderate	Important	Significant	Major	9
Climate	Minor	Moderate	Important	Significant	Major	3
				•	Subtotal:	51

#### **Notability Evaluation**

Points	3	9	15	21	27	Score
Feature	Local	District	Regional	National	International	0
Form	Local	District	Regional	National	International	0
Age 100+	Local	District	Regional	National	International	0
Association	Local	District	Regional	National	International	0
Commemoration	Local	District	Regional	National	International	0
Remnant	Local	District	Regional	National	International	0
Relict	Local	District	Regional	National	International	0
Source	Local	District	Regional	National	International	0
Rarity	Local	District	Regional	National	International	0
Endangered	Local	District	Regional	National	International	0
					Subtotal:	0

Total Points

18

oints

Notability Comments:

**Note**: Only trees with particular values are awarded points under the notability evaluation criteria.

**General Comments** 

•

- Height (in metres):
- Canopy Spread (in metres): 20
- GBH (Girth at Breast Height in metres): 3.4


114



TELAR( REGISTERE



Picture Reference: 227b



Page 434

## **Tree Evaluation Score Sheet**

Name of Tree:	Quercus robur (English Oak)
Property Address:	18 Alexandra Ave, Morrinsville
Legal Description:	Dsc: PT 2 MOTUMAOHO
Assessment:	11034
Parcel:	27591

227

#### **Condition Evaluation**

Existing Tree Number:

Points	3	9	15	21	27	Score
Form	Poor	Moderate	Good	Very good	Specimen	15
Occurrence	Predominant	Common	Infrequent	Rare	Very Rare	9
Vigour/Vitality	Poor	Some	Good	Very good	Excellent	15
Function	Minor	Useful	Important	Significant	Major	9
Age (years)	10+	20+	40+	80+	100+	15
					Subtotal:	<b>63</b>

#### **Amenity Evaluation**

Points	3	9	15	21	27	Score
Stature (m)	3 to 8	9 to 14	15 to 20	21 to 26	27+	27
Visibility (km)	0.5	1	2	4	8	3
Proximity	Forest	Parkland	Group 10+	Group3+	Solitary	21
Role	Minor	Moderate	Important	Significant	Major	9
Climate	Minor	Moderate	Important	Significant	Major	3
	·				Subtotal:	<b>63</b>

#### **Notability Evaluation**

Points	3	9	15	21	27	Score
Feature	Local	District	Regional	National	International	0
Form	Local	District	Regional	National	International	0
Age 100+	Local	District	Regional	National	International	0
Association	Local	District	Regional	National	International	0
Commemoration	Local	District	Regional	National	International	0
Remnant	Local	District	Regional	National	International	0
Relict	Local	District	Regional	National	International	0
Source	Local	District	Regional	National	International	0
Rarity	Local	District	Regional	National	International	0
Endangered	Local	District	Regional	National	International	0
					Subtotal:	0

Total Points

17.3

126

**Notability Comments:** 

**Note**: Only trees with particular values are awarded points under the notability evaluation criteria.

**General Comments** 

•

- Height (in metres): Canopy Spread (in metres):
- 31
- GBH (Girth at Breast Height in metres): 3.78 @ 1m



TELARC REGISTERE



Picture Reference: 227a



## **Tree Evaluation Score Sheet**

Existing Tree Number:	228
Name of Tree:	Cedrus deodara (Cedar)
Property Address:	Elizabeth Avenue, Morrinsville
Legal Description:	Part Lot 7 DP 7445
Assessment:	11342
Parcel:	23926

#### **Condition Evaluation**

Points	3	9	15	21	27	Score
Form	Poor	Moderate	Good	Very good	Specimen	15
Occurrence	Predominant	Common	Infrequent	Rare	Very Rare	15
Vigour/Vitality	Poor	Some	Good	Very good	Excellent	15
Function	Minor	Useful	Important	Significant	Major	9
Age (years)	10+	20+	40+	80+	100+	15
					Subtotal:	<b>69</b>

#### **Amenity Evaluation**

Points	3	9	15	21	27	Score
Stature (m)	3 to 8	9 to 14	15 to 20	21 to 26	27+	15
Visibility (km)	0.5	1	2	4	8	9
Proximity	Forest	Parkland	Group 10+	Group3+	Solitary	21
Role	Minor	Moderate	Important	Significant	Major	9
Climate	Minor	Moderate	Important	Significant	Major	3
	÷	·		·	Subtotal:	57

#### **Notability Evaluation**

Points	3	9	15	21	27	Score
Feature	Local	District	Regional	National	International	0
Form	Local	District	Regional	National	International	0
Age 100+	Local	District	Regional	National	International	0
Association	Local	District	Regional	National	International	0
Commemoration	Local	District	Regional	National	International	0
Remnant	Local	District	Regional	National	International	0
Relict	Local	District	Regional	National	International	0
Source	Local	District	Regional	National	International	0
Rarity	Local	District	Regional	National	International	0
Endangered	Local	District	Regional	National	International	0
					Subtotal:	0

**Total Points** 

17.7

126

**Notability Comments:** 

Note: Only trees with particular values are awarded points under the notability evaluation criteria.

**General Comments** 

•

- Height (in metres):
- Canopy Spread (in metres): 13
- GBH (Girth at Breast Height in metres): 2.19

Quality

ISO 9001



Page 438

## **Tree Evaluation Score Sheet**

Existing Tree Number:	228
Name of Tree:	Cedrus deodara (Cedar)
Property Address:	Elizabeth Avenue, Morrinsville
Legal Description:	Part Lot 7 DP 7445
Assessment:	11342
Parcel:	23926

### **Condition Evaluation**

Points	3	9	15	21	27	Score
Form	Poor	Moderate	Good	Very good	Specimen	15
Occurrence	Predominant	Common	Infrequent	Rare	Very Rare	15
Vigour/Vitality	Poor	Some	Good	Very good	Excellent	15
Function	Minor	Useful	Important	Significant	Major	9
Age (years)	10+	20+	40+	80+	100+	15
					Subtotal:	69

#### **Amenity Evaluation**

Points	3	9	15	21	27	Score
Stature (m)	3 to 8	9 to 14	15 to 20	21 to 26	27+	15
Visibility (km)	0.5	1	2	4	8	9
Proximity	Forest	Parkland	Group 10+	Group3+	Solitary	21
Role	Minor	Moderate	Important	Significant	Major	9
Climate	Minor	Moderate	Important	Significant	Major	3
	•	<u> </u>		·	Subtotal:	57

## **Notability Evaluation**

Points	3	9	15	21	27	Score
Feature	Local	District	Regional	National	International	0
Form	Local	District	Regional	National	International	0
Age 100+	Local	District	Regional	National	International	0
Association	Local	District	Regional	National	International	0
Commemoration	Local	District	Regional	National	International	0
Remnant	Local	District	Regional	National	International	0
Relict	Local	District	Regional	National	International	0
Source	Local	District	Regional	National	International	0
Rarity	Local	District	Regional	National	International	0
Endangered	Local	District	Regional	National	International	0
					Subtotal:	0

**Total Points** 

17.4

126

**Notability Comments:** 

Note: Only trees with particular values are awarded points under the notability evaluation criteria.

**General Comments** 

•

- Height (in metres):
- Canopy Spread (in metres): 14
- GBH (Girth at Breast Height in metres): 2.98



matamata

district council

piako



ISO 9001



Page 440

## **Tree Evaluation Score Sheet**

Existing Tree Number:	228
Name of Tree:	Liriodendron tulipifera (Tulip Tree)
Property Address:	Elizabeth Avenue, Morrinsville
Legal Description:	Part Lot 7 DP 7445
Assessment:	11342
Parcel:	23926

### **Condition Evaluation**

Points	3	9	15	21	27	Score
Form	Poor	Moderate	Good	Very good	Specimen	15
Occurrence	Predominant	Common	Infrequent	Rare	Very Rare	15
Vigour/Vitality	Poor	Some	Good	Very good	Excellent	21
Function	Minor	Useful	Important	Significant	Major	9
Age (years)	10+	20+	40+	80+	100+	15
					Subtotal:	75

#### **Amenity Evaluation**

Points	3	9	15	21	27	Score
Stature (m)	3 to 8	9 to 14	15 to 20	21 to 26	27+	21
Visibility (km)	0.5	1	2	4	8	9
Proximity	Forest	Parkland	Group 10+	Group3+	Solitary	21
Role	Minor	Moderate	Important	Significant	Major	15
Climate	Minor	Moderate	Important	Significant	Major	3
				•	Subtotal:	<b>69</b>

## Notability Evaluation

Points	3	9	15	21	27	Score
Feature	Local	District	Regional	National	International	0
Form	Local	District	Regional	National	International	0
Age 100+	Local	District	Regional	National	International	0
Association	Local	District	Regional	National	International	0
Commemoration	Local	District	Regional	National	International	0
Remnant	Local	District	Regional	National	International	0
Relict	Local	District	Regional	National	International	0
Source	Local	District	Regional	National	International	0
Rarity	Local	District	Regional	National	International	0
Endangered	Local	District	Regional	National	International	0
					Subtotal:	0

Total Points

21.9

nts

**Notability Comments:** 

**Note**: Only trees with particular values are awarded points under the notability evaluation criteria.

**General Comments** 

•

- Height (in metres):
- Canopy Spread (in metres): 20
- GBH (Girth at Breast Height in metres): 3.62

Page 441

144



TELARC REGISTERE



Picture Reference: 228a



## **Tree Evaluation Score Sheet**

6	
Name of Tree:	Quercus robur (English Oak)
Property Address:	62 Canada Street, Morrinsville
Legal Description:	Lot 1 DP 8452
Assessment:	10908
Parcel:	23492

229

### **Condition Evaluation**

Existing Tree Number:

Points	3	9	15	21	27	Score
Form	Poor	Moderate	Good	Very good	Specimen	21
Occurrence	Predominant	Common	Infrequent	Rare	Very Rare	9
Vigour/Vitality	Poor	Some	Good	Very good	Excellent	15
Function	Minor	Useful	Important	Significant	Major	9
Age (years)	10+	20+	40+	80+	100+	15
					Subtotal:	69

#### **Amenity Evaluation**

Points	3	9	15	21	27	Score
Stature (m)	3 to 8	9 to 14	15 to 20	21 to 26	27+	27
Visibility (km)	0.5	1	2	4	8	3
Proximity	Forest	Parkland	Group 10+	Group3+	Solitary	15
Role	Minor	Moderate	Important	Significant	Major	15
Climate	Minor	Moderate	Important	Significant	Major	9
	•			•	Subtotal:	<b>69</b>

## Notability Evaluation

Points	3	9	15	21	27	Score
Feature	Local	District	Regional	National	International	0
Form	Local	District	Regional	National	International	0
Age 100+	Local	District	Regional	National	International	0
Association	Local	District	Regional	National	International	0
Commemoration	Local	District	Regional	National	International	0
Remnant	Local	District	Regional	National	International	0
Relict	Local	District	Regional	National	International	0
Source	Local	District	Regional	National	International	0
Rarity	Local	District	Regional	National	International	0
Endangered	Local	District	Regional	National	International	0
					Subtotal:	0

Total Points

17.2

138

matamata

district council

piako

**Notability Comments:** 

**Note**: Only trees with particular values are awarded points under the notability evaluation criteria.

**General Comments** 

Height (in metres): Canopy Spread (in metres):

•

- 27
- GBH (Girth at Breast Height in metres): 3.30 @ 1m





ISO 9001

## Picture Reference 229



## **Tree Evaluation Score Sheet**

Existing Tree Number:	230
Name of Tree:	Quercus palustris (Pin Oak)
Property Address:	222 Studholme Street, Morrinsville
Legal Description:	Lot 1 DPS 524
Assessment:	10126
Parcel:	22710

## **Condition Evaluation**

Points	3	9	15	21	27	Score
Form	Poor	Moderate	Good	Very good	Specimen	15
Occurrence	Predominant	Common	Infrequent	Rare	Very Rare	9
Vigour/Vitality	Poor	Some	Good	Very good	Excellent	15
Function	Minor	Useful	Important	Significant	Major	9
Age (years)	10+	20+	40+	80+	100+	15
					Subtotal:	48

#### **Amenity Evaluation**

Points	3	9	15	21	27	Score
Stature (m)	3 to 8	9 to 14	15 to 20	21 to 26	27+	21
Visibility (km)	0.5	1	2	4	8	3
Proximity	Forest	Parkland	Group 10+	Group3+	Solitary	15
Role	Minor	Moderate	Important	Significant	Major	9
Climate	Minor	Moderate	Important	Significant	Major	3
				•	Subtotal:	51

### **Notability Evaluation**

Points	3	9	15	21	27	Score
Feature	Local	District	Regional	National	International	0
Form	Local	District	Regional	National	International	0
Age 100+	Local	District	Regional	National	International	0
Association	Local	District	Regional	National	International	0
Commemoration	Local	District	Regional	National	International	0
Remnant	Local	District	Regional	National	International	0
Relict	Local	District	Regional	National	International	0
Source	Local	District	Regional	National	International	0
Rarity	Local	District	Regional	National	International	0
Endangered	Local	District	Regional	National	International	0
					Subtotal:	0

Total Points

18.7

s 99

**Notability Comments:** 

**Note**: Only trees with particular values are awarded points under the notability evaluation criteria.

**General Comments** 

•

- Height (in metres):
- Canopy Spread (in metres): 22
- GBH (Girth at Breast Height in metres): 2.44



ISO 9001



## Picture Reference: 230h



Page 446

## **Tree Evaluation Score Sheet**

Existing Tree Number:	230
Name of Tree: Property Address: Legal Description: Assessment: Parcel:	Ginkgo biloba (Gingko) 222 Studholme Street, Morrinsville Lot 1 DPS 524 10126 22710

~~~

### **Condition Evaluation**

1.11

-

...

| Points          | 3           | 9        | 15         | 21          | 27        | Score |
|-----------------|-------------|----------|------------|-------------|-----------|-------|
| Form            | Poor        | Moderate | Good       | Very good   | Specimen  | 9     |
| Occurrence      | Predominant | Common   | Infrequent | Rare        | Very Rare | 15    |
| Vigour/Vitality | Poor        | Some     | Good       | Very good   | Excellent | 15    |
| Function        | Minor       | Useful   | Important  | Significant | Major     | 9     |
| Age (years)     | 10+         | 20+      | 40+        | 80+         | 100+      | 15    |
|                 |             |          |            |             | Subtotal: | 63    |

#### **Amenity Evaluation**

| Points          | 3      | 9        | 15        | 21          | 27        | Score |
|-----------------|--------|----------|-----------|-------------|-----------|-------|
| Stature (m)     | 3 to 8 | 9 to 14  | 15 to 20  | 21 to 26    | 27+       | 9     |
| Visibility (km) | 0.5    | 1        | 2         | 4           | 8         | 3     |
| Proximity       | Forest | Parkland | Group 10+ | Group3+     | Solitary  | 15    |
| Role            | Minor  | Moderate | Important | Significant | Major     | 15    |
| Climate         | Minor  | Moderate | Important | Significant | Major     | 3     |
|                 | ÷      | ·        |           | ·           | Subtotal: | 45    |

#### **Notability Evaluation**

| Points        | 3     | 9        | 15       | 21       | 27            | Score |
|---------------|-------|----------|----------|----------|---------------|-------|
| Feature       | Local | District | Regional | National | International | 0     |
| Form          | Local | District | Regional | National | International | 0     |
| Age 100+      | Local | District | Regional | National | International | 0     |
| Association   | Local | District | Regional | National | International | 0     |
| Commemoration | Local | District | Regional | National | International | 0     |
| Remnant       | Local | District | Regional | National | International | 0     |
| Relict        | Local | District | Regional | National | International | 0     |
| Source        | Local | District | Regional | National | International | 0     |
| Rarity        | Local | District | Regional | National | International | 0     |
| Endangered    | Local | District | Regional | National | International | 0     |
|               |       |          |          |          | Subtotal:     | 0     |

**Total Points** 

108

matamata

district council

piako

**Notability Comments:** 

Note: Only trees with particular values are awarded points under the notability evaluation criteria.

**General Comments** 

Height (in metres): Canopy Spread (in metres):

•


- 14.5 11
- GBH (Girth at Breast Height in metres): 2.27 @ 1.7m

Page 447



ISO 9001

Picture Reference: 230a



Page 448

## **Tree Evaluation Score Sheet**

| Existing Tree Number: | 230                                |
|-----------------------|------------------------------------|
| Name of Tree:         | Ginkgo biloba (Gingko)             |
| Property Address:     | 222 Studholme Street, Morrinsville |
| Legal Description:    | Lot 1 DPS 524                      |
| Assessment:           | 10126                              |
| Parcel:               | 22710                              |

### **Condition Evaluation**

| Points          | 3           | 9        | 15         | 21          | 27        | Score |
|-----------------|-------------|----------|------------|-------------|-----------|-------|
| Form            | Poor        | Moderate | Good       | Very good   | Specimen  | 9     |
| Occurrence      | Predominant | Common   | Infrequent | Rare        | Very Rare | 15    |
| Vigour/Vitality | Poor        | Some     | Good       | Very good   | Excellent | 15    |
| Function        | Minor       | Useful   | Important  | Significant | Major     | 9     |
| Age (years)     | 10+         | 20+      | 40+        | 80+         | 100+      | 15    |
|                 |             |          |            |             | Subtotal: | 63    |

#### **Amenity Evaluation**

| Points          | 3      | 9        | 15        | 21          | 27        | Score |
|-----------------|--------|----------|-----------|-------------|-----------|-------|
| Stature (m)     | 3 to 8 | 9 to 14  | 15 to 20  | 21 to 26    | 27+       | 9     |
| Visibility (km) | 0.5    | 1        | 2         | 4           | 8         | 3     |
| Proximity       | Forest | Parkland | Group 10+ | Group3+     | Solitary  | 15    |
| Role            | Minor  | Moderate | Important | Significant | Major     | 15    |
| Climate         | Minor  | Moderate | Important | Significant | Major     | 3     |
|                 | ÷      | ·        |           | ·           | Subtotal: | 45    |

#### **Notability Evaluation**

| Points        | 3     | 9        | 15       | 21       | 27            | Score |
|---------------|-------|----------|----------|----------|---------------|-------|
| Feature       | Local | District | Regional | National | International | 0     |
| Form          | Local | District | Regional | National | International | 0     |
| Age 100+      | Local | District | Regional | National | International | 0     |
| Association   | Local | District | Regional | National | International | 0     |
| Commemoration | Local | District | Regional | National | International | 0     |
| Remnant       | Local | District | Regional | National | International | 0     |
| Relict        | Local | District | Regional | National | International | 0     |
| Source        | Local | District | Regional | National | International | 0     |
| Rarity        | Local | District | Regional | National | International | 0     |
| Endangered    | Local | District | Regional | National | International | 0     |
|               |       |          |          |          | Subtotal:     | 0     |

**Total Points** 

14

10

108

**Notability Comments:** 

Note: Only trees with particular values are awarded points under the notability evaluation criteria.

**General Comments** 

•

- Height (in metres):
  - Canopy Spread (in metres):
- GBH (Girth at Breast Height in metres): 2.02 @ 1m



Page 449



ISO 9001



Picture Reference: 230c



Page 450

## **Tree Evaluation Score Sheet**

| Existing Tree Number: | 230                                |
|-----------------------|------------------------------------|
| Name of Tree:         | Cedrus deodara (Cedar)             |
| Property Address:     | 222 Studholme Street, Morrinsville |
| Legal Description:    | Lot 1 DPS 524                      |
| Assessment:           | 10126                              |
| Parcel:               | 22710                              |

### **Condition Evaluation**

| Points          | 3           | 9        | 15         | 21          | 27        | Score     |
|-----------------|-------------|----------|------------|-------------|-----------|-----------|
| Form            | Poor        | Moderate | Good       | Very good   | Specimen  | 15        |
| Occurrence      | Predominant | Common   | Infrequent | Rare        | Very Rare | 15        |
| Vigour/Vitality | Poor        | Some     | Good       | Very good   | Excellent | 15        |
| Function        | Minor       | Useful   | Important  | Significant | Major     | 9         |
| Age (years)     | 10+         | 20+      | 40+        | 80+         | 100+      | 15        |
|                 |             |          |            |             | Subtotal: | <b>69</b> |

#### **Amenity Evaluation**

| Points          | 3      | 9        | 15        | 21          | 27        | Score |
|-----------------|--------|----------|-----------|-------------|-----------|-------|
| Stature (m)     | 3 to 8 | 9 to 14  | 15 to 20  | 21 to 26    | 27+       | 9     |
| Visibility (km) | 0.5    | 1        | 2         | 4           | 8         | 3     |
| Proximity       | Forest | Parkland | Group 10+ | Group3+     | Solitary  | 15    |
| Role            | Minor  | Moderate | Important | Significant | Major     | 9     |
| Climate         | Minor  | Moderate | Important | Significant | Major     | 3     |
|                 |        |          |           | •           | Subtotal: | 39    |

# Notability Evaluation

| Points        | 3     | 9        | 15       | 21       | 27            | Score |
|---------------|-------|----------|----------|----------|---------------|-------|
| Feature       | Local | District | Regional | National | International | 0     |
| Form          | Local | District | Regional | National | International | 0     |
| Age 100+      | Local | District | Regional | National | International | 0     |
| Association   | Local | District | Regional | National | International | 0     |
| Commemoration | Local | District | Regional | National | International | 0     |
| Remnant       | Local | District | Regional | National | International | 0     |
| Relict        | Local | District | Regional | National | International | 0     |
| Source        | Local | District | Regional | National | International | 0     |
| Rarity        | Local | District | Regional | National | International | 0     |
| Endangered    | Local | District | Regional | National | International | 0     |
|               |       |          |          |          | Subtotal:     | 0     |

Total Points

16.68

ints

**Notability Comments:** 

**Note**: Only trees with particular values are awarded points under the notability evaluation criteria.

**General Comments** 

•

- Height (in metres):
  - Canopy Spread (in metres): 20
- GBH (Girth at Breast Height in metres): 2.54

Page 451


108



TELARO Registere



## Picture Reference: 230d



Page 452

## **Tree Evaluation Score Sheet**

| Existing Tree Number: | 230                                |
|-----------------------|------------------------------------|
| Name of Tree:         | Cedrus deodara (Cedar)             |
| Property Address:     | 222 Studholme Street, Morrinsville |
| Legal Description:    | Lot 1 DPS 524                      |
| Assessment:           | 10126                              |
| Parcel:               | 22710                              |

### **Condition Evaluation**

| Points          | 3           | 9        | 15         | 21          | 27        | Score     |
|-----------------|-------------|----------|------------|-------------|-----------|-----------|
| Form            | Poor        | Moderate | Good       | Very good   | Specimen  | 15        |
| Occurrence      | Predominant | Common   | Infrequent | Rare        | Very Rare | 15        |
| Vigour/Vitality | Poor        | Some     | Good       | Very good   | Excellent | 15        |
| Function        | Minor       | Useful   | Important  | Significant | Major     | 9         |
| Age (years)     | 10+         | 20+      | 40+        | 80+         | 100+      | 15        |
|                 |             |          |            |             | Subtotal: | <b>69</b> |

#### **Amenity Evaluation**

| Points          | 3      | 9        | 15        | 21          | 27        | Score |
|-----------------|--------|----------|-----------|-------------|-----------|-------|
| Stature (m)     | 3 to 8 | 9 to 14  | 15 to 20  | 21 to 26    | 27+       | 9     |
| Visibility (km) | 0.5    | 1        | 2         | 4           | 8         | 3     |
| Proximity       | Forest | Parkland | Group 10+ | Group3+     | Solitary  | 15    |
| Role            | Minor  | Moderate | Important | Significant | Major     | 9     |
| Climate         | Minor  | Moderate | Important | Significant | Major     | 3     |
|                 |        |          |           | •           | Subtotal: | 39    |

# Notability Evaluation

| Points        | 3     | 9        | 15       | 21       | 27            | Score |
|---------------|-------|----------|----------|----------|---------------|-------|
| Feature       | Local | District | Regional | National | International | 0     |
| Form          | Local | District | Regional | National | International | 0     |
| Age 100+      | Local | District | Regional | National | International | 0     |
| Association   | Local | District | Regional | National | International | 0     |
| Commemoration | Local | District | Regional | National | International | 0     |
| Remnant       | Local | District | Regional | National | International | 0     |
| Relict        | Local | District | Regional | National | International | 0     |
| Source        | Local | District | Regional | National | International | 0     |
| Rarity        | Local | District | Regional | National | International | 0     |
| Endangered    | Local | District | Regional | National | International | 0     |
|               |       |          |          |          | Subtotal:     | 0     |

Total Points

ints

108

**Notability Comments:** 

**Note**: Only trees with particular values are awarded points under the notability evaluation criteria.

**General Comments** 

•

- Height (in metres):
  - Canopy Spread (in metres): 19
- GBH (Girth at Breast Height in metres): 2.61

14.39





## Picture Reference: 230e



Page 454

## **Tree Evaluation Score Sheet**

| Existing Tree Number: | 230                                |
|-----------------------|------------------------------------|
| Name of Tree:         | Quercus palustris (Pin Oak)        |
| Property Address:     | 222 Studholme Street, Morrinsville |
| Legal Description:    | Lot 1 DPS 524                      |
| Assessment:           | 10126                              |
| Parcel:               | 22710                              |

#### **Condition Evaluation**

| Points          | 3           | 9        | 15         | 21          | 27        | Score |
|-----------------|-------------|----------|------------|-------------|-----------|-------|
| Form            | Poor        | Moderate | Good       | Very good   | Specimen  | 9     |
| Occurrence      | Predominant | Common   | Infrequent | Rare        | Very Rare | 9     |
| Vigour/Vitality | Poor        | Some     | Good       | Very good   | Excellent | 15    |
| Function        | Minor       | Useful   | Important  | Significant | Major     | 9     |
| Age (years)     | 10+         | 20+      | 40+        | 80+         | 100+      | 15    |
|                 |             |          |            |             | Subtotal: | 57    |

#### **Amenity Evaluation**

| Points          | 3      | 9        | 15        | 21          | 27        | Score |
|-----------------|--------|----------|-----------|-------------|-----------|-------|
| Stature (m)     | 3 to 8 | 9 to 14  | 15 to 20  | 21 to 26    | 27+       | 21    |
| Visibility (km) | 0.5    | 1        | 2         | 4           | 8         | 3     |
| Proximity       | Forest | Parkland | Group 10+ | Group3+     | Solitary  | 15    |
| Role            | Minor  | Moderate | Important | Significant | Major     | 9     |
| Climate         | Minor  | Moderate | Important | Significant | Major     | 3     |
|                 |        |          |           | •           | Subtotal: | 51    |

#### **Notability Evaluation**

| Points        | 3     | 9        | 15       | 21       | 27            | Score |
|---------------|-------|----------|----------|----------|---------------|-------|
| Feature       | Local | District | Regional | National | International | 0     |
| Form          | Local | District | Regional | National | International | 0     |
| Age 100+      | Local | District | Regional | National | International | 0     |
| Association   | Local | District | Regional | National | International | 0     |
| Commemoration | Local | District | Regional | National | International | 0     |
| Remnant       | Local | District | Regional | National | International | 0     |
| Relict        | Local | District | Regional | National | International | 0     |
| Source        | Local | District | Regional | National | International | 0     |
| Rarity        | Local | District | Regional | National | International | 0     |
| Endangered    | Local | District | Regional | National | International | 0     |
|               |       |          |          |          | Subtotal:     | 0     |

**Total Points** 

17.7

108

**Notability Comments:** 

Note: Only trees with particular values are awarded points under the notability evaluation criteria.

**General Comments** 

•

- Height (in metres):
- Canopy Spread (in metres): 26
- GBH (Girth at Breast Height in metres): 3.26

Quality

ISO 9001



## Picture Reference: 230i



## **Tree Evaluation Score Sheet**

| Existing Tree Number: | 230                                |
|-----------------------|------------------------------------|
| Name of Tree:         | Quercus palustris (Pin Oak)        |
| Property Address:     | 222 Studholme Street, Morrinsville |
| Legal Description:    | Lot 1 DPS 524                      |
| Assessment:           | 10126                              |
| Parcel:               | 22710                              |

### **Condition Evaluation**

| Points          | 3           | 9        | 15         | 21          | 27        | Score |
|-----------------|-------------|----------|------------|-------------|-----------|-------|
| Form            | Poor        | Moderate | Good       | Very good   | Specimen  | 15    |
| Occurrence      | Predominant | Common   | Infrequent | Rare        | Very Rare | 9     |
| Vigour/Vitality | Poor        | Some     | Good       | Very good   | Excellent | 15    |
| Function        | Minor       | Useful   | Important  | Significant | Major     | 9     |
| Age (years)     | 10+         | 20+      | 40+        | 80+         | 100+      | 15    |
|                 |             |          |            |             | Subtotal: | 63    |

#### **Amenity Evaluation**

| Points          | 3      | 9        | 15        | 21          | 27        | Score |
|-----------------|--------|----------|-----------|-------------|-----------|-------|
| Stature (m)     | 3 to 8 | 9 to 14  | 15 to 20  | 21 to 26    | 27+       | 15    |
| Visibility (km) | 0.5    | 1        | 2         | 4           | 8         | 3     |
| Proximity       | Forest | Parkland | Group 10+ | Group3+     | Solitary  | 15    |
| Role            | Minor  | Moderate | Important | Significant | Major     | 9     |
| Climate         | Minor  | Moderate | Important | Significant | Major     | 3     |
|                 | •      |          |           | •           | Subtotal: | 45    |

#### **Notability Evaluation**

| Points        | 3     | 9        | 15       | 21       | 27            | Score |
|---------------|-------|----------|----------|----------|---------------|-------|
| Feature       | Local | District | Regional | National | International | 0     |
| Form          | Local | District | Regional | National | International | 0     |
| Age 100+      | Local | District | Regional | National | International | 0     |
| Association   | Local | District | Regional | National | International | 0     |
| Commemoration | Local | District | Regional | National | International | 0     |
| Remnant       | Local | District | Regional | National | International | 0     |
| Relict        | Local | District | Regional | National | International | 0     |
| Source        | Local | District | Regional | National | International | 0     |
| Rarity        | Local | District | Regional | National | International | 0     |
| Endangered    | Local | District | Regional | National | International | 0     |
|               |       |          |          |          | Subtotal:     | 0     |

**Total Points** 

17

15

108

**Notability Comments:** 

Note: Only trees with particular values are awarded points under the notability evaluation criteria.

**General Comments** 

•

- Height (in metres):
- Canopy Spread (in metres):
- GBH (Girth at Breast Height in metres): 1.98







Picture Reference: 230j



Page 458

## **Tree Evaluation Score Sheet**

| Existing Tree Number:                                                              | 230                                                                                             |
|------------------------------------------------------------------------------------|-------------------------------------------------------------------------------------------------|
| Name of Tree:<br>Property Address:<br>Legal Description:<br>Assessment:<br>Parcel: | Ginkgo biloba (Gingko)<br>222 Studholme Street, Morrinsville<br>Lot 1 DPS 524<br>10126<br>22710 |
|                                                                                    | -                                                                                               |

~~~

### **Condition Evaluation**

1.11

-

...

Points	3	9	15	21	27	Score
Form	Poor	Moderate	Good	Very good	Specimen	15
Occurrence	Predominant	Common	Infrequent	Rare	Very Rare	15
Vigour/Vitality	Poor	Some	Good	Very good	Excellent	15
Function	Minor	Useful	Important	Significant	Major	9
Age (years)	10+	20+	40+	80+	100+	15
					Subtotal:	<b>69</b>

#### **Amenity Evaluation**

Points	3	9	15	21	27	Score
Stature (m)	3 to 8	9 to 14	15 to 20	21 to 26	27+	9
Visibility (km)	0.5	1	2	4	8	3
Proximity	Forest	Parkland	Group 10+	Group3+	Solitary	15
Role	Minor	Moderate	Important	Significant	Major	15
Climate	Minor	Moderate	Important	Significant	Major	3
	•	<u> </u>		•	Subtotal:	45

## Notability Evaluation

Points	3	9	15	21	27	Score
Feature	Local	District	Regional	National	International	0
Form	Local	District	Regional	National	International	0
Age 100+	Local	District	Regional	National	International	0
Association	Local	District	Regional	National	International	0
Commemoration	Local	District	Regional	National	International	0
Remnant	Local	District	Regional	National	International	0
Relict	Local	District	Regional	National	International	0
Source	Local	District	Regional	National	International	0
Rarity	Local	District	Regional	National	International	0
Endangered	Local	District	Regional	National	International	0
					Subtotal:	0

Total Points

nts 114

Notability Comments:

**Note**: Only trees with particular values are awarded points under the notability evaluation criteria.

**General Comments** 

Height (in metres): Canopy Spread (in metres):

•

- 14.8 11
- GBH (Girth at Breast Height in metres): e22.07 @ 1m


Page 459



ISO 9001



## Picture Reference: 230b



Page 460

## **Tree Evaluation Score Sheet**

Existing Tree Number:	230
Name of Tree:	Fraxinus oxycarpa 'Raywood' (Ash)
Property Address:	222 Studholme Street, Morrinsville
Legal Description:	Lot 1 DPS 524
Assessment:	10126
Parcel:	22710

### **Condition Evaluation**

Points	3	9	15	21	27	Score
Form	Poor	Moderate	Good	Very good	Specimen	9
Occurrence	Predominant	Common	Infrequent	Rare	Very Rare	15
Vigour/Vitality	Poor	Some	Good	Very good	Excellent	15
Function	Minor	Useful	Important	Significant	Major	9
Age (years)	10+	20+	40+	80+	100+	15
					Subtotal:	63

#### **Amenity Evaluation**

Points	3	9	15	21	27	Score
Stature (m)	3 to 8	9 to 14	15 to 20	21 to 26	27+	21
Visibility (km)	0.5	1	2	4	8	3
Proximity	Forest	Parkland	Group 10+	Group3+	Solitary	15
Role	Minor	Moderate	Important	Significant	Major	9
Climate	Minor	Moderate	Important	Significant	Major	3
				•	Subtotal:	51

#### **Notability Evaluation**

Points	3	9	15	21	27	Score
Feature	Local	District	Regional	National	International	0
Form	Local	District	Regional	National	International	0
Age 100+	Local	District	Regional	National	International	0
Association	Local	District	Regional	National	International	0
Commemoration	Local	District	Regional	National	International	0
Remnant	Local	District	Regional	National	International	0
Relict	Local	District	Regional	National	International	0
Source	Local	District	Regional	National	International	0
Rarity	Local	District	Regional	National	International	0
Endangered	Local	District	Regional	National	International	0
					Subtotal:	0

**Total Points** 

12.6

**Notability Comments:** 

Note: Only trees with particular values are awarded points under the notability evaluation criteria.

**General Comments** 

•

- Height (in metres):
- Canopy Spread (in metres): 22
- GBH (Girth at Breast Height in metres): 2.80









Picture Reference: 230g



## **Tree Evaluation Score Sheet**

Existing Tree Number:	230
Name of Tree:	Fraxinus oxycarpa 'Raywood' (Ash)
Property Address:	222 Studholme Street, Morrinsville
Legal Description:	Lot 1 DPS 524
Assessment:	10126
Parcel:	22710

### **Condition Evaluation**

Points	3	9	15	21	27	Score
Form	Poor	Moderate	Good	Very good	Specimen	15
Occurrence	Predominant	Common	Infrequent	Rare	Very Rare	15
Vigour/Vitality	Poor	Some	Good	Very good	Excellent	15
Function	Minor	Useful	Important	Significant	Major	9
Age (years)	10+	20+	40+	80+	100+	15
					Subtotal:	69

#### **Amenity Evaluation**

Points	3	9	15	21	27	Score
Stature (m)	3 to 8	9 to 14	15 to 20	21 to 26	27+	21
Visibility (km)	0.5	1	2	4	8	3
Proximity	Forest	Parkland	Group 10+	Group3+	Solitary	15
Role	Minor	Moderate	Important	Significant	Major	9
Climate	Minor	Moderate	Important	Significant	Major	3
				•	Subtotal:	51

matamata

district council

oiako

#### **Notability Evaluation**

Points	3	9	15	21	27	Score
Feature	Local	District	Regional	National	International	0
Form	Local	District	Regional	National	International	0
Age 100+	Local	District	Regional	National	International	0
Association	Local	District	Regional	National	International	0
Commemoration	Local	District	Regional	National	International	0
Remnant	Local	District	Regional	National	International	0
Relict	Local	District	Regional	National	International	0
Source	Local	District	Regional	National	International	0
Rarity	Local	District	Regional	National	International	0
Endangered	Local	District	Regional	National	International	0
					Subtotal:	0

**Total Points** 

12.2

**Notability Comments:** 

Note: Only trees with particular values are awarded points under the notability evaluation criteria.

**General Comments** 

•

- Height (in metres):
- Canopy Spread (in metres): 24
- GBH (Girth at Breast Height in metres): 2.32

Page 463



## Picture Reference: 230f



Page 464

## **Tree Evaluation Score Sheet**

Quercus robur (English Oak)
11 Lindon Street, Morrinsville
Part Lot 17 DP 15095
10625
23209

240

### **Condition Evaluation**

Existing Tree Number:

Points	3	9	15	21	27	Score
Form	Poor	Moderate	Good	Very good	Specimen	15
Occurrence	Predominant	Common	Infrequent	Rare	Very Rare	9
Vigour/Vitality	Poor	Some	Good	Very good	Excellent	15
Function	Minor	Useful	Important	Significant	Major	9
Age (years)	10+	20+	40+	80+	100+	15
					Subtotal:	33

#### **Amenity Evaluation**

Points	3	9	15	21	27	Score
Stature (m)	3 to 8	9 to 14	15 to 20	21 to 26	27+	21
Visibility (km)	0.5	1	2	4	8	3
Proximity	Forest	Parkland	Group 10+	Group3+	Solitary	21
Role	Minor	Moderate	Important	Significant	Major	15
Climate	Minor	Moderate	Important	Significant	Major	9
					Subtotal:	<b>69</b>

### **Notability Evaluation**

Points	3	9	15	21	27	Score
Feature	Local	District	Regional	National	International	0
Form	Local	District	Regional	National	International	0
Age 100+	Local	District	Regional	National	International	0
Association	Local	District	Regional	National	International	0
Commemoration	Local	District	Regional	National	International	0
Remnant	Local	District	Regional	National	International	0
Relict	Local	District	Regional	National	International	0
Source	Local	District	Regional	National	International	0
Rarity	Local	District	Regional	National	International	0
Endangered	Local	District	Regional	National	International	0
					Subtotal:	0

Total Points

16.6

s 102

Notability Comments:

**Note**: Only trees with particular values are awarded points under the notability evaluation criteria.

**General Comments** 

•

- Height (in metres):
- Canopy Spread (in metres): 26
- GBH (Girth at Breast Height in metres): 3.94

Page 465



Page 465



ISO 9001



Page 466

## **Tree Evaluation Score Sheet**

5	
Name of Tree:	Quercus robur (English Oak)
Property Address:	11 Lindon Street, Morrinsville
Legal Description:	Part Lot 17 DP 15095
Assessment:	10625
Parcel:	23209

240

### **Condition Evaluation**

Existing Tree Number:

Points	3	9	15	21	27	Score
Form	Poor	Moderate	Good	Very good	Specimen	15
Occurrence	Predominant	Common	Infrequent	Rare	Very Rare	9
Vigour/Vitality	Poor	Some	Good	Very good	Excellent	15
Function	Minor	Useful	Important	Significant	Major	9
Age (years)	10+	20+	40+	80+	100+	15
					Subtotal:	33

#### **Amenity Evaluation**

Points	3	9	15	21	27	Score
Stature (m)	3 to 8	9 to 14	15 to 20	21 to 26	27+	27
Visibility (km)	0.5	1	2	4	8	3
Proximity	Forest	Parkland	Group 10+	Group3+	Solitary	21
Role	Minor	Moderate	Important	Significant	Major	15
Climate	Minor	Moderate	Important	Significant	Major	9
				•	Subtotal:	75

## Notability Evaluation

Points	3	9	15	21	27	Score
Feature	Local	District	Regional	National	International	0
Form	Local	District	Regional	National	International	0
Age 100+	Local	District	Regional	National	International	0
Association	Local	District	Regional	National	International	0
Commemoration	Local	District	Regional	National	International	0
Remnant	Local	District	Regional	National	International	0
Relict	Local	District	Regional	National	International	0
Source	Local	District	Regional	National	International	0
Rarity	Local	District	Regional	National	International	0
Endangered	Local	District	Regional	National	International	0
					Subtotal:	0

Total Points

18.3

108

Notability Comments:

**Note**: Only trees with particular values are awarded points under the notability evaluation criteria.

**General Comments** 

•

- Height (in metres):
- Canopy Spread (in metres): 27
- GBH (Girth at Breast Height in metres): 3.39



TEL KEGIS



Page 468

## **Tree Evaluation Score Sheet**

Quercus robur (English Oak)
11 Lindon Street, Morrinsville
Part Lot 17 DP 15095
10625
23209

240

### **Condition Evaluation**

Existing Tree Number:

Points	3	9	15	21	27	Score
Form	Poor	Moderate	Good	Very good	Specimen	9
Occurrence	Predominant	Common	Infrequent	Rare	Very Rare	9
Vigour/Vitality	Poor	Some	Good	Very good	Excellent	15
Function	Minor	Useful	Important	Significant	Major	9
Age (years)	10+	20+	40+	80+	100+	15
					Subtotal:	42

#### **Amenity Evaluation**

Points	3	9	15	21	27	Score
Stature (m)	3 to 8	9 to 14	15 to 20	21 to 26	27+	21
Visibility (km)	0.5	1	2	4	8	3
Proximity	Forest	Parkland	Group 10+	Group3+	Solitary	21
Role	Minor	Moderate	Important	Significant	Major	15
Climate	Minor	Moderate	Important	Significant	Major	9
					Subtotal:	<b>69</b>

### **Notability Evaluation**

Points	3	9	15	21	27	Score
Feature	Local	District	Regional	National	International	0
Form	Local	District	Regional	National	International	0
Age 100+	Local	District	Regional	National	International	0
Association	Local	District	Regional	National	International	0
Commemoration	Local	District	Regional	National	International	0
Remnant	Local	District	Regional	National	International	0
Relict	Local	District	Regional	National	International	0
Source	Local	District	Regional	National	International	0
Rarity	Local	District	Regional	National	International	0
Endangered	Local	District	Regional	National	International	0
					Subtotal:	0

Total Points

18.8

ints

**Notability Comments:** 

**Note**: Only trees with particular values are awarded points under the notability evaluation criteria.

**General Comments** 

•

- Height (in metres):
- Canopy Spread (in metres): 26
- GBH (Girth at Breast Height in metres): 3.17

111





Page 470

## **Tree Evaluation Score Sheet**

5	
Name of Tree:	Quercus robur (English Oak)
Property Address:	11 Lindon Street, Morrinsville
Legal Description:	Part Lot 17 DP 15095
Assessment:	10625
Parcel:	23209

240

### **Condition Evaluation**

Existing Tree Number:

Points	3	9	15	21	27	Score
Form	Poor	Moderate	Good	Very good	Specimen	9
Occurrence	Predominant	Common	Infrequent	Rare	Very Rare	9
Vigour/Vitality	Poor	Some	Good	Very good	Excellent	15
Function	Minor	Useful	Important	Significant	Major	9
Age (years)	10+	20+	40+	80+	100+	15
			-		Subtotal:	42

#### **Amenity Evaluation**

Points	3	9	15	21	27	Score
Stature (m)	3 to 8	9 to 14	15 to 20	21 to 26	27+	21
Visibility (km)	0.5	1	2	4	8	3
Proximity	Forest	Parkland	Group 10+	Group3+	Solitary	21
Role	Minor	Moderate	Important	Significant	Major	15
Climate	Minor	Moderate	Important	Significant	Major	9
					Subtotal:	<b>69</b>

### Notability Evaluation

Points	3	9	15	21	27	Score
Feature	Local	District	Regional	National	International	0
Form	Local	District	Regional	National	International	0
Age 100+	Local	District	Regional	National	International	0
Association	Local	District	Regional	National	International	0
Commemoration	Local	District	Regional	National	International	0
Remnant	Local	District	Regional	National	International	0
Relict	Local	District	Regional	National	International	0
Source	Local	District	Regional	National	International	0
Rarity	Local	District	Regional	National	International	0
Endangered	Local	District	Regional	National	International	0
					Subtotal:	0

Total Points

16.6

nts 111

**Notability Comments:** 

**Note**: Only trees with particular values are awarded points under the notability evaluation criteria.

**General Comments** 

•

- Height (in metres):
  - Canopy Spread (in metres): 25
- GBH (Girth at Breast Height in metres): 3.18 @ Im





Page 472

## **Tree Evaluation Score Sheet**

5	
Name of Tree:	Quercus robur (English Oak)
Property Address:	11 Lindon Street, Morrinsville
Legal Description:	Part Lot 17 DP 15095
Assessment:	10625
Parcel:	23209

240

### **Condition Evaluation**

Existing Tree Number:

Points	3	9	15	21	27	Score
Form	Poor	Moderate	Good	Very good	Specimen	9
Occurrence	Predominant	Common	Infrequent	Rare	Very Rare	9
Vigour/Vitality	Poor	Some	Good	Very good	Excellent	15
Function	Minor	Useful	Important	Significant	Major	9
Age (years)	10+	20+	40+	80+	100+	15
					Subtotal:	42

#### **Amenity Evaluation**

Points	3	9	15	21	27	Score
Stature (m)	3 to 8	9 to 14	15 to 20	21 to 26	27+	21
Visibility (km)	0.5	1	2	4	8	3
Proximity	Forest	Parkland	Group 10+	Group3+	Solitary	21
Role	Minor	Moderate	Important	Significant	Major	15
Climate	Minor	Moderate	Important	Significant	Major	9
					Subtotal:	<b>69</b>

### **Notability Evaluation**

Points	3	9	15	21	27	Score
Feature	Local	District	Regional	National	International	0
Form	Local	District	Regional	National	International	0
Age 100+	Local	District	Regional	National	International	0
Association	Local	District	Regional	National	International	0
Commemoration	Local	District	Regional	National	International	0
Remnant	Local	District	Regional	National	International	0
Relict	Local	District	Regional	National	International	0
Source	Local	District	Regional	National	International	0
Rarity	Local	District	Regional	National	International	0
Endangered	Local	District	Regional	National	International	0
					Subtotal:	0

Total Points

17.7

ints

**Notability Comments:** 

**Note**: Only trees with particular values are awarded points under the notability evaluation criteria.

**General Comments** 

•

- Height (in metres):
- Canopy Spread (in metres): 26
- GBH (Girth at Breast Height in metres): 3.01



111





Page 474

## **Tree Evaluation Score Sheet**

5	
Name of Tree:	Quercus robur (English Oak)
Property Address:	11 Lindon Street, Morrinsville
Legal Description:	Part Lot 17 DP 15095
Assessment:	10625
Parcel:	23209

240

### **Condition Evaluation**

Existing Tree Number:

Points	3	9	15	21	27	Score
Form	Poor	Moderate	Good	Very good	Specimen	9
Occurrence	Predominant	Common	Infrequent	Rare	Very Rare	9
Vigour/Vitality	Poor	Some	Good	Very good	Excellent	15
Function	Minor	Useful	Important	Significant	Major	9
Age (years)	10+	20+	40+	80+	100+	15
					Subtotal:	42

#### **Amenity Evaluation**

Points	3	9	15	21	27	Score
Stature (m)	3 to 8	9 to 14	15 to 20	21 to 26	27+	21
Visibility (km)	0.5	1	2	4	8	3
Proximity	Forest	Parkland	Group 10+	Group3+	Solitary	21
Role	Minor	Moderate	Important	Significant	Major	15
Climate	Minor	Moderate	Important	Significant	Major	9
					Subtotal:	<b>69</b>

### Notability Evaluation

Points	3	9	15	21	27	Score
Feature	Local	District	Regional	National	International	0
Form	Local	District	Regional	National	International	0
Age 100+	Local	District	Regional	National	International	0
Association	Local	District	Regional	National	International	0
Commemoration	Local	District	Regional	National	International	0
Remnant	Local	District	Regional	National	International	0
Relict	Local	District	Regional	National	International	0
Source	Local	District	Regional	National	International	0
Rarity	Local	District	Regional	National	International	0
Endangered	Local	District	Regional	National	International	0
					Subtotal:	0

Total Points

14.8

nts

Notability Comments:

**Note**: Only trees with particular values are awarded points under the notability evaluation criteria.

**General Comments** 

•

- Height (in metres):
  - Canopy Spread (in metres): 26
- GBH (Girth at Breast Height in metres): 2.6 @ Im



111

matamata

district council

piako



Page 476

## **Tree Evaluation Score Sheet**

5	
Name of Tree:	Quercus robur (English Oak)
Property Address:	11 Lindon Street, Morrinsville
Legal Description:	Part Lot 17 DP 15095
Assessment:	10625
Parcel:	23209

240

### **Condition Evaluation**

Existing Tree Number:

Points	3	9	15	21	27	Score
Form	Poor	Moderate	Good	Very good	Specimen	9
Occurrence	Predominant	Common	Infrequent	Rare	Very Rare	9
Vigour/Vitality	Poor	Some	Good	Very good	Excellent	15
Function	Minor	Useful	Important	Significant	Major	9
Age (years)	10+	20+	40+	80+	100+	15
					Subtotal:	42

#### **Amenity Evaluation**

Points	3	9	15	21	27	Score
Stature (m)	3 to 8	9 to 14	15 to 20	21 to 26	27+	27
Visibility (km)	0.5	1	2	4	8	3
Proximity	Forest	Parkland	Group 10+	Group3+	Solitary	21
Role	Minor	Moderate	Important	Significant	Major	15
Climate	Minor	Moderate	Important	Significant	Major	9
				•	Subtotal:	75

## Notability Evaluation

Points	3	9	15	21	27	Score
Feature	Local	District	Regional	National	International	0
Form	Local	District	Regional	National	International	0
Age 100+	Local	District	Regional	National	International	0
Association	Local	District	Regional	National	International	0
Commemoration	Local	District	Regional	National	International	0
Remnant	Local	District	Regional	National	International	0
Relict	Local	District	Regional	National	International	0
Source	Local	District	Regional	National	International	0
Rarity	Local	District	Regional	National	International	0
Endangered	Local	District	Regional	National	International	0
					Subtotal:	0

Total Points

18.5

oints

**Notability Comments:** 

**Note**: Only trees with particular values are awarded points under the notability evaluation criteria.

**General Comments** 

•

- Height (in metres):
- Canopy Spread (in metres): 27
- GBH (Girth at Breast Height in metres): 3.2

117



l ugo n





Page 478

## **Tree Evaluation Score Sheet**

67/1/C

3	
Name of Tree:	Quercus robur (Oaks)
Property Address:	2101 State Highway 26, RD 2, Morrinsville
Legal Description:	Part Lot 4 DP 7238
Assessment:	6018
Parcel:	27821

### **Condition Evaluation**

Existing Tree Number:

Points	3	9	15	21	27	Score
Form	Poor	Moderate	Good	Very good	Specimen	15
Occurrence	Predominant	Common	Infrequent	Rare	Very Rare	9
Vigour/Vitality	Poor	Some	Good	Very good	Excellent	15
Function	Minor	Useful	Important	Significant	Major	9
Age (years)	10+	20+	40+	80+	100+	21
					Subtotal:	69

#### **Amenity Evaluation**

Points	3	9	15	21	27	Score
Stature (m)	3 to 8	9 to 14	15 to 20	21 to 26	27+	21
Visibility (km)	0.5	1	2	4	8	3
Proximity	Forest	Parkland	Group 10+	Group3+	Solitary	21
Role	Minor	Moderate	Important	Significant	Major	15
Climate	Minor	Moderate	Important	Significant	Major	9
					Subtotal:	<b>69</b>

#### **Notability Evaluation**

Points	3	9	15	21	27	Score
Feature	Local	District	Regional	National	International	0
Form	Local	District	Regional	National	International	0
Age 100+	Local	District	Regional	National	International	0
Association	Local	District	Regional	National	International	0
Commemoration	Local	District	Regional	National	International	0
Remnant	Local	District	Regional	National	International	0
Relict	Local	District	Regional	National	International	0
Source	Local	District	Regional	National	International	0
Rarity	Local	District	Regional	National	International	0
Endangered	Local	District	Regional	National	International	0
					Subtotal:	0

**Total Points** 

18.5

138

**Notability Comments:** 

Note: Only trees with particular values are awarded points under the notability evaluation criteria.

**General Comments** 

•

- Height (in metres):
- Canopy Spread (in metres): 23
- GBH (Girth at Breast Height in metres): 3.63





ISO 9001



Picture Reference: 67c



## **Tree Evaluation Score Sheet**

Existing Tree Number:	67/1/C
Name of Tree:	Quercus robur (Oaks)
Property Address:	2101 State Highway 26, RD 2, Morrinsville
Legal Description:	Part Lot 4 DP 7238
Assessment:	6018
Parcel:	27821

### **Condition Evaluation**

Points	3	9	15	21	27	Score
Form	Poor	Moderate	Good	Very good	Specimen	15
Occurrence	Predominant	Common	Infrequent	Rare	Very Rare	9
Vigour/Vitality	Poor	Some	Good	Very good	Excellent	15
Function	Minor	Useful	Important	Significant	Major	9
Age (years)	10+	20+	40+	80+	100+	21
					Subtotal:	69

#### **Amenity Evaluation**

Points	3	9	15	21	27	Score
Stature (m)	3 to 8	9 to 14	15 to 20	21 to 26	27+	21
Visibility (km)	0.5	1	2	4	8	3
Proximity	Forest	Parkland	Group 10+	Group3+	Solitary	21
Role	Minor	Moderate	Important	Significant	Major	21
Climate	Minor	Moderate	Important	Significant	Major	9
					Subtotal:	75

Subtotal:

#### **Notability Evaluation**

Points	3	9	15	21	27	Score
Feature	Local	District	Regional	National	International	0
Form	Local	District	Regional	National	International	0
Age 100+	Local	District	Regional	National	International	0
Association	Local	District	Regional	National	International	0
Commemoration	Local	District	Regional	National	International	0
Remnant	Local	District	Regional	National	International	0
Relict	Local	District	Regional	National	International	0
Source	Local	District	Regional	National	International	0
Rarity	Local	District	Regional	National	International	0
Endangered	Local	District	Regional	National	International	0
					Subtotal:	0

**Total Points** 

18

22

**Notability Comments:** 

Note: Only trees with particular values are awarded points under the notability evaluation criteria.

**General Comments** 

•

- Height (in metres):
- Canopy Spread (in metres):
- GBH (Girth at Breast Height in metres): 3.64



144





## Picture Reference: 67a



## **Tree Evaluation Score Sheet**

Existing Tree Number:	67/1/C
Name of Tree: Property Address: Legal Description: Assessment: Parcel:	Quercus robur (Oaks) 2101 State Highway 26, RD 2, Morrinsville Part Lot 4 DP 7238 6018 27821

### **Condition Evaluation**

Points	3	9	15	21	27	Score
Form	Poor	Moderate	Good	Very good	Specimen	21
Occurrence	Predominant	Common	Infrequent	Rare	Very Rare	9
Vigour/Vitality	Poor	Some	Good	Very good	Excellent	15
Function	Minor	Useful	Important	Significant	Major	9
Age (years)	10+	20+	40+	80+	100+	21
					Subtotal:	75

#### **Amenity Evaluation**

Points	3	9	15	21	27	Score
Stature (m)	3 to 8	9 to 14	15 to 20	21 to 26	27+	21
Visibility (km)	0.5	1	2	4	8	3
Proximity	Forest	Parkland	Group 10+	Group3+	Solitary	21
Role	Minor	Moderate	Important	Significant	Major	15
Climate	Minor	Moderate	Important	Significant	Major	9
				•	Subtotal:	<b>69</b>

## **Notability Evaluation**

Points	3	9	15	21	27	Score
Feature	Local	District	Regional	National	International	0
Form	Local	District	Regional	National	International	0
Age 100+	Local	District	Regional	National	International	0
Association	Local	District	Regional	National	International	0
Commemoration	Local	District	Regional	National	International	0
Remnant	Local	District	Regional	National	International	0
Relict	Local	District	Regional	National	International	0
Source	Local	District	Regional	National	International	0
Rarity	Local	District	Regional	National	International	0
Endangered	Local	District	Regional	National	International	0
					Subtotal:	0

**Total Points** 

19.6

**Notability Comments:** 

Note: Only trees with particular values are awarded points under the notability evaluation criteria.

**General Comments** 

•

- Height (in metres):
- Canopy Spread (in metres): 21
- GBH (Girth at Breast Height in metres): 3.45

144



ISO 9001



## Picture Reference: 67b



## **Tree Evaluation Score Sheet**



Existing Tree Number:	67/2
-----------------------	------

Name of Tree: Cedrus deodara (Golden Cedar) Property Address: 2101 State Highway 26, RD 2, Morrinsville Part Lot 4 DP 7238 Legal Description: Assessment: 6018 Parcel: 27821

### **Condition Evaluation**

Points	3	9	15	21	27	Score
Form	Poor	Moderate	Good	Very good	Specimen	21
Occurrence	Predominant	Common	Infrequent	Rare	Very Rare	15
Vigour/Vitality	Poor	Some	Good	Very good	Excellent	15
Function	Minor	Useful	Important	Significant	Major	9
Age (years)	10+	20+	40+	80+	100+	15
					Subtotal:	75

#### **Amenity Evaluation**

Points	3	9	15	21	27	Score
Stature (m)	3 to 8	9 to 14	15 to 20	21 to 26	27+	15
Visibility (km)	0.5	1	2	4	8	3
Proximity	Forest	Parkland	Group 10+	Group3+	Solitary	21
Role	Minor	Moderate	Important	Significant	Major	15
Climate	Minor	Moderate	Important	Significant	Major	9
			·		Subtotal:	<b>63</b>

#### **Notability Evaluation**

Points	3	9	15	21	27	Score
Feature	Local	District	Regional	National	International	0
Form	Local	District	Regional	National	International	0
Age 100+	Local	District	Regional	National	International	
Association	Local	District	Regional	National	International	
Commemoration	Local	District	Regional	National	International	3
Remnant	Local	District	Regional	National	International	
Relict	Local	District	Regional	National	International	0
Source	Local	District	Regional	National	International	0
Rarity	Local	District	Regional	National	International	0
Endangered	Local	District	Regional	National	International	0
					Subtotal:	3

**Total Points** 

19.7

141

**Notability Comments:** Note: Only trees with particular values are awarded points under the notability evaluation criteria. Planted in 1962 to comerate the school's Golden Jubilee

**General Comments** 

•

- Height (in metres):
- Canopy Spread (in metres): 19
- GBH (Girth at Breast Height in metres): 2.83



## Picture Reference: 67d



Page 486